

SAN LUIS OBISPO SANTA BARBARA VENTURA

SOUTHERN CALIFORNIA

ORANGE

LOS ANGELES

SAN DIEGO DUMP STATIONS NORTH BAY

WEST BAY

NORTHERN CALIFORNIA

SOUTH BAY NORTH DELTA SOUTH DELTA

MONTEREY DUMP STATIONS

RESOURCES

TABLE OF CONTENTS

INTRODUCTION	3
Purpose	3
Key Partners	
Key Objectives	3
Pump Types	4
Pumpout System Types	5
Dump Station Systems Types	6
Maintenance Recommendations	7
Why Monitor?	9
Monitoring Range & Frequency	9
Ensuring Access	9
Monitoring Parameters	10
Pumpout Nav App	11
Methodology	12
Region Details	13
EXECUTIVE SUMMARY	14
SOUTHERN CALIFORNIA	15
SOUTHERN CALIFORNIASAN LUIS OBISPO COUNTY	15 16
SOUTHERN CALIFORNIA	15 16
SOUTHERN CALIFORNIASAN LUIS OBISPO COUNTY	
SOUTHERN CALIFORNIA. SAN LUIS OBISPO COUNTY Morro Bay Harbor	151617
SOUTHERN CALIFORNIASAN LUIS OBISPO COUNTY	151617
SOUTHERN CALIFORNIA. SAN LUIS OBISPO COUNTY Morro Bay Harbor SANTA BARBARA COUNTY Santa Barbara Harbor	151718
SOUTHERN CALIFORNIA SAN LUIS OBISPO COUNTY	15171819
SOUTHERN CALIFORNIA SAN LUIS OBISPO COUNTY Morro Bay Harbor SANTA BARBARA COUNTY Santa Barbara Harbor VENTURA COUNTY Ventura Harbor	15171819
SOUTHERN CALIFORNIA SAN LUIS OBISPO COUNTY	15171819
SOUTHERN CALIFORNIA SAN LUIS OBISPO COUNTY Morro Bay Harbor SANTA BARBARA COUNTY Santa Barbara Harbor VENTURA COUNTY Ventura Harbor	151718192021
SOUTHERN CALIFORNIA SAN LUIS OBISPO COUNTY Morro Bay Harbor SANTA BARBARA COUNTY Santa Barbara Harbor VENTURA COUNTY Ventura Harbor Channel Islands Harbor	151718192021
SOUTHERN CALIFORNIA SAN LUIS OBISPO COUNTY Morro Bay Harbor SANTA BARBARA COUNTY Santa Barbara Harbor VENTURA COUNTY Ventura Harbor Channel Islands Harbor LOS ANGELES COUNTY	151718202121

Port of Long Beach/Los Alamitos28	
DRANGE COUNTY29	
Huntington Harbour30	
Newport Harbor31	
Dana Point Harbor32	
SAN DIEGO COUNTY33	
Oceanside Harbor34	
Mission Bay35	
San Diego Bay/Shelter & Harbor Islands36	
San Diego Bay/Glorietta Bay & South San Diego37	
SOUTHERN CALIFORNIA 2023 DUMP STATION	
PERATIONAL STATUS38	
NORTHERN CALIFORNIA39	
SAN FRANCISCO North Bay40	
SAN FRANCISCO East Bay42	
SAN FRANCISCO East Bay42 SAN FRANCISCO West Bay44	
SAN FRANCISCO East Bay42 SAN FRANCISCO West Bay44 SAN FRANCISCO South Bay46	
SAN FRANCISCO East Bay	
SAN FRANCISCO East Bay	
SAN FRANCISCO East Bay	
SAN FRANCISCO North Bay	

Front cover image: Morning Light in Dana Point Harbor Design by Yuju Yeo, All My Sisters

SOUTHERN CALIFORNIA
INTRODUCTION EXEC SUMMARY RESOURCES

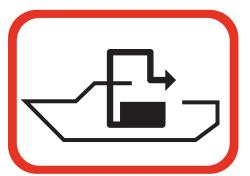
SAN DIEGO DUMP STATIONS NORTH BAY



PURPOSE

This California Clean Vessel Act Pumpout and Dump Station Performance Report highlights findings on the condition and operational status of pumpout and dump stations during 2023. Discharging sewage overboard creates environmental and human health problems, especially in California, a state with more than four million recreational boaters. To reduce the negative impacts of discharging sewage overboard, all boaters are encouraged to use sewage management facilities such as pumpout stations, dump stations, floating restrooms, and mobile pumpout services.

SAN LUIS OBISPO SANTA BARBARA VENTURA







Dump station unit logo

KEY PARTNERS

NORTHERN CALIFORNIA



LOS ANGELES

San Francisco Estuary Partnership (SFEP), a National Estuary Program, has monitored pumpout stations and dump stations throughout the San Francisco Bay, Sacramento-San Joaquin River Delta, and Monterey Bay regions since 2008.

www.sfestuary.org/boating / (415) 778-6687

SOUTHERN CALIFORNIA







The Bay Foundation (TBF), a 501(c)3 non-profit organization has monitored pumpout stations and dump stations from Santa Barbara to San Diego County since 2008. Morro Bay National Estuary Program (MBNEP) has monitored pumpout units in San Luis Obispo County since 2019. www.santamonicabay.org / (888) 301-2527

The Santa Monica Bay National Estuary Program (SMBNEP) is one of the United States Environmental Protection Agency's 28 National Estuary Programs, dedicated to protecting and restoring water quality and the ecological integrity of estuaries of national significance. This report furthers the objectives and goals of the SMBNEP's Comprehensive Conservation and Management Plan. www.smbnep.org.

FUNDING

SOUTH BAY

WEST BAY



NORTH DELTA

SOUTH DELTA

MONTEREY

DUMP STATIONS

Funding for this project is provided by a grant from California State Parks Division of Boating and Waterways (DBW) through the federal Clean Vessel Act (CVA) grant program. This program provides grants to both public and private boating facilities for up to 75 percent of the construction, renovation, operation, and maintenance of pumpout and dump stations to service recreational vessels. It is funded by the Sport Fish Restoration and Boating Trust Fund, and administered by the U.S. Fish and Wildlife Service. For more information, visit dbw.parks.ca.gov, call (888) 326-2822, or contact: California State Parks Division of Boating and Waterways P.O. Box 942896, Sacramento, CA 94296.

KEY OBJECTIVES

DBW annually awards two geographically bound Clean Vessel Act Education and Outreach Grants, focused on educating recreational boaters on boat sewage and its proper disposal.

The objectives of the education and outreach program are to inform recreational boating communities about sewage-related issues and impacts, available resources, proper vessel sewage disposal practices that encourage the use of pumpout stations, dump stations, and mobile pumpout services, and educate boating facility operators about the availability of DBW grants to install and maintain publicly-accessible pumpout and dump stations on site. An additional objective of the CVA Education and Outreach Grant Program is to assist DBW in determining the operational status, repair needs, and usage of pumpout and dump stations via triannual monitoring.

Awardees SFEP and TBF accomplish these goals and objectives through direct outreach, collaboration, and technical support.

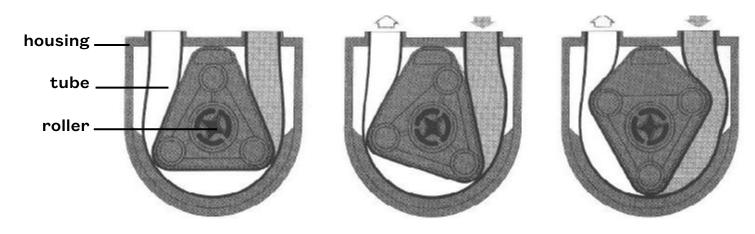
PUMP TYPES

There are three primary types of pumps used in a sewage pumpout system.

SAN LUIS OBISPO SANTA BARBARA VENTURA

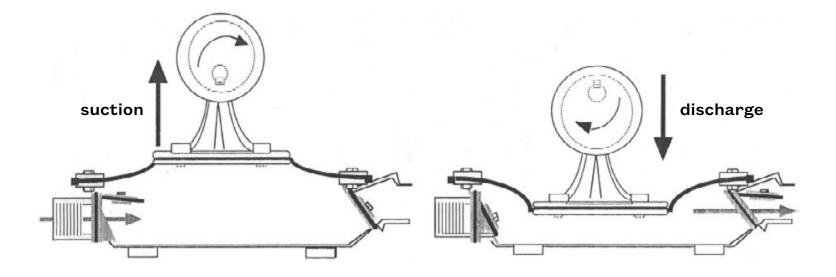
PERISTALTIC

Peristaltic pumps work by displacement, alternating compression and relaxation on a tube, drawing contents into the tube and creating suction. The tube is located in an enclosed housing and is compressed by a roller.



DIAPHRAGM

Diaphragm pumps work by displacement. They use the backward and forward motion of a diaphragm (or membrane) to fill and empty a chamber with the contents being pumped, creating a suction. This pump works like a plunger.

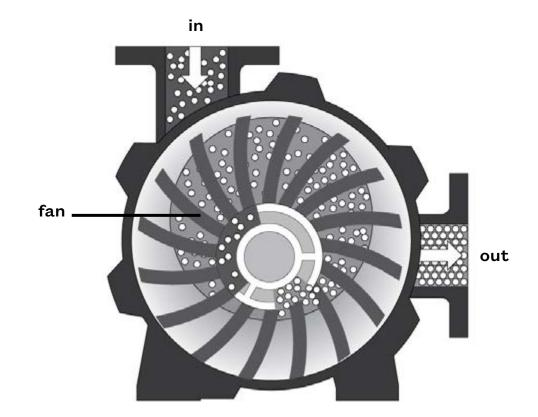


VACUUM

ORANGE

LOS ANGELES

Vacuum pumps work by creating a pressure difference, usually with the use of a fan. The fan forces contents forward, increasing pressure in front of, and decreasing pressure behind the fan, creating suction that allows contents to move through the lines.





MONTEREY

DUMP STATIONS

SOUTH DELTA

RESOURCES

Peristaltic pump Photo by TBF

SOUTH BAY

NORTH DELTA

WEST BAY

ORANGE

LOS ANGELES

NORTH DELTA

SOUTH BAY

WEST BAY

RESOURCES

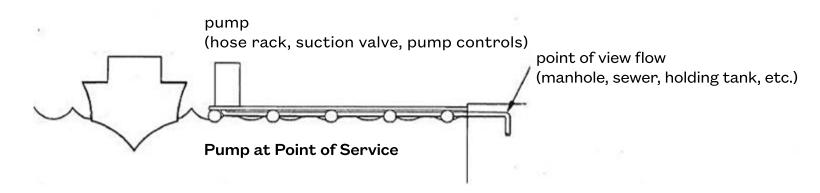


PUMPOUT SYSTEM TYPES

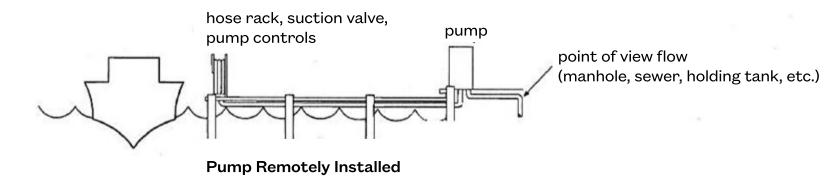
STATIONARY PUMPOUT

Pumpout systems are typically found as a stand-alone feature within a marina. They are located dockside where there is sufficient space for a boater to dock and not affect others around them. There are several configurations for these systems:

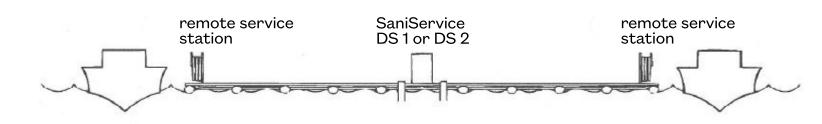
SAN LUIS OBISPO SANTA BARBARA VENTURA



This diagram shows the pump system (hose rack and pump) as one unit, at the point of service.



This diagram shows the pump as two separate entities. The hose rack is at the point of service while the pump is set apart, either at the end of the dock or it can be located landside.



This diagram shows the layout with multiple hose stations connected to a single pump. This allows two or more users of a pump and may be set up to allow for remote operation. Careful design of this configuration is needed for optimal performance.

IN-SLIP PUMPOUT

Another option available to marinas includes in-slip pumpout systems. There are several variations to this type of system. However, this system allows a boater to empty the sewage holding tank without leaving the slip. Variations include:

SAN DIEGO DUMP STATIONS NORTH BAY

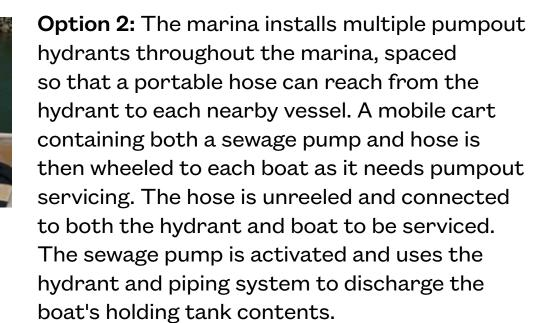


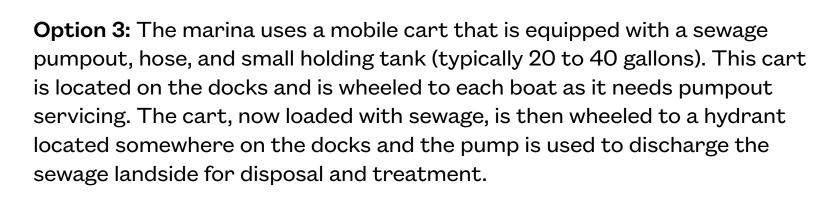
In-slip hose cart at Westpoint Harbor Photo by SFEP

In-slip pumpout tank at Oyster Cove Marina

Photo by SFEP

Option 1: The marina installs a centralized pumpout station with multiple pumpout hydrants located throughout the marina, and spaced (approximately 40 feet to 60 feet apart) so that a portable hose can reach from the hydrant, located on the dock, to each nearby vessel. The pumpout hose is mounted on a mobile cart. The cart with the hose is wheeled to each boat as it needs pumpout servicing. The hose is unreeled and connected to both the hydrant and boat to be serviced. Wireless transmitters are available that allow convenient on-off operation without the need for someone to run back to the pump each time it needs activating.





MOBILE PUMPOUT

In many areas of California, boaters can have their boat sewage removed by a <u>mobile service</u>. Mobile service vessels are retrofitted to hold a large quantity of sewage and can typically pump out dozens of vessels before having to discharge into a dockside pumpout system. This service can be managed by a contractor or provided by the marina itself, or simply allowed on premises as a boater-solicited service.

SOUTH DELTA



Mobile pumpout service in Marina del Rey Harbor Photo by TBF

There are benefits and drawbacks to each of these setups, but the benefits of mobile pumpouts are very clear. Boaters value the convenience of mobile pumpouts as a means of sewage disposal, and are highly satisfied with mobile pumpout services. Mobile pumpouts are a great solution as they can be arranged when boaters are not at the marina. This hands free option is relatively inexpensive and can be a very attractive addition to a marina's compendium of services.

LOS ANGELES

RESOURCES

DUMP STATION SYSTEM TYPES

SAN LUIS OBISPO SANTA BARBARA VENTURA

GRAVITY-DRAINED DUMP STATION



Gravity-drained dump station in Santa Barbara Harbor Photo by TBF

Some portable toilet dump stations are installed as stand-alone systems without a connection to a motor. These units are gravity-drained, also known as "gravity-fed", and function through the force of gravity which pushes and drains sewage into an underground holding tank, which is often without sewer utility connections.

MOTORIZED DUMP STATION

Dump stations can also be connected to a motor. A connection to a motor allows for the disposal unit to move sewage to its final sewer or septic destination, away from the immediate vicinity. Depending on the unit and the way it is installed, motorized dump stations can connect to either onshore sewer lines, septic systems, or to storage tanks for the disposal of waste.



Dump station (right) installed at the point of service Photo by TBF



Dump station installed remotely from point of service Photo by TBF

Most motorized dump stations are directly connected to pumpout stations' sewer lines, infrastructure, and motor, providing the mechanics to pump waste for its disposal. Motors directly connected to dump stations can be operated either through an 'On' and 'Off' button installed on the dump station unit or through the neighboring and connected pumpout stations' 'On' and 'Off' buttons. Similar to pumpout units, dump stations powered by these shared motors can be installed either at the point of service or remotely, depending on the make and model.

SAN DIEGO DUMP STATIONS NORTH BAY



Motorized dump station Photo by TBF

There are several models of motorized dump stations that include electric parts in various degrees (such as 'On' and 'Off' switches, ejector pumps, auto-risers, electric ball valves, and sensory systems, etc.), and they can be connected to and powered by the pumpout station's motor in a range of ways.

WEST BAY

SOUTH BAY

NORTH DELTA

SOUTH DELTA

MONTEREY



VARIATIONS OF MOTORIZED DUMP STATION CONNECTION TO PUMPOUT INFRASTRUCTURE



A gravity-drained dump station manually connected to a pumpout unit's infrastructure by attaching the pumpout unit's hose to the dump station waste fitting Photo by SFEP

Some dump stations are not directly connected to pumpout sewer lines or a motor but are still used in tandem with pumpout systems.

To ensure contents are properly disposed of, these dump stations must be manually connected to a pumpout station's infrastructure. The dump station's contents are pumped out using a pumpout station's parts and power. To accomplish this pumpout unit's suction hose is connected to the dump station's waste piping ball check valve to provide vacuum power and to pump out waste.

In some cases, a motorized dump station's connection to a sewer line must be manually opened by utilizing a ball valve. This allows for pressure to enter the unit from the shared motor and for it to function remotely or at point of service.



Motorized dump station requiring the manual opening of its ball valve for drainage Photo by TBF

PUMPOUT WAND ATTACHMENT

Although not technically a dump station, a pumpout wand functions to provide the same service that a dump station provides to boaters. Rather than installing a dump station, some marinas opt to retrofit their pre-existing pumpout units with a suction wand attachment. To do this, the pumpout unit's nozzle is removed from the hose's coupler and a suction wand is inserted in its place.



Pumpout wand attachment and supporting parts
Photo by KECO Pump & Equipment



Pumpout unit retrofitted with a port-a-potty wand attachment Photo by TBF



MAINTENANCE RECOMMENDATIONS

PUMPOUT STATIONS

Preventative maintenance is the best solution for avoiding problems. Marina operators should inspect the pump and pump enclosure on a weekly basis and, when possible, daily. These inspections should check for leaks, cracks, unusual wear and missing equipment.






























HOSE

Look for damage that could affect performance of the system, like tears or a collapsed hose wall. To keep repair costs down, sections of hose can be repaired rather than replacing the entire hose. The number of repairs on one hose should be limited as performance will degrade over time.

SIGHT GLASS

Look for cracks and make sure the movement of effluent is visible through the sight glass.

NOZZLE

Look for signs of wear, including cracks and tears. Ensure that the tip has not been cut off and there is a backflow flap in place.

BALL VALVE

Check that handles are not broken and can be easily rotated.

HOUR COUNTER

Ensure that the hour counter is not broken and functions properly.

ON/OFF BUTTON

Make sure that on and off buttons are easy to find and labeled accordingly.

SIGNAGE

Ensure there is adequate signage and it is legible. Signage should include the pumpout symbol, funding credit, instructions, hours of operation, pumpout cost, and contact number for problems.

7



UNUSUAL NOISES

Turn the pump on and listen for unusual noises including squeaking, rattling, and grinding. Also listen for air leaks especially around threaded connections.

Photos by TBF and SFEP

ORANGE

LOS ANGELES

SOUTH BAY



DUMP STATIONS

Dump station maintenance is also key for ensuring consistent operation. These units are often connected to the same motor as a pumpout machine, so any issue seen with a dump station can be indicative of a larger problem. Marina operators should regularly inspect the hose connections and internal housing for wear and tear on the machine.





SAN LUIS OBISPO SANTA BARBARA VENTURA





SAN DIEGO DUMP STATIONS NORTH BAY



WEST BAY





RESOURCES




HOUSING

The housing of the machinery should be intact, structurally sound, and clean. Make sure the encasing around the machine is not dented, punctured, or broken in a way that would damage the mechanisms inside. Also, ensure that there is no debris or garbage inside of the dump station.



LID

Make sure that the lid closes completely, can be secured, and is not broken or damaged. A lid that does not close could allow sewage to be expelled out while the machine is running



HINGES Ensure that the hinges connecting the lid to the housing are not rusty, broken, or missing.



BALL VALVE Check that handles are not broken and can be easily rotated.



RINSE HOSE Check that the rinse hose is

available and can be used to clear out lingering sewage from the inside of the dump station after boaters are finished using it.



ON/OFF BUTTON

Make sure that on and off buttons are easy to find and labeled accordingly.

SIGNAGE

Ensure there is adequate signage and it is legible. Signage should include the dump station symbol, funding credit, instructions, hours of operation, cost, and contact number for problems.

8



UNUSUAL NOISES

Turn the machine on and listen for unusual noises including squeaking, rattling, and grinding. Also, listen for air leaks especially around threaded connections.

Photos by TBF and SFEP

SOUTHERN CALIFORNIA

INTRODUCTION EXEC SUMMARY
SAN LUIS OBISPO SANTA BARBARA VENTURA LOS ANGELES ORANGE SAN DIEGO DUMP STATIONS NORTH BAY EAST BAY WEST BAY SOUTH BAY NORTH DELTA SOUTH DELTA MONTEREY DUMP STATIONS



WHY MONITOR?

The goals of sewage pumpout station and dump station monitoring are to decrease sewage discharged into waterways by ensuring California's pumpout and dump station network is operational, well-maintained, accessible, and available to recreational boaters.

Pumpout and dump station monitoring allows Morro Bay National Estuary Program, San Francisco Estuary Partnership, and The Bay Foundation to:

- ensure stationary pumpout and dump station equipment is operational at all times and provide sewage pollution prevention services to California recreational boaters;
- track the general condition and evaluate performance of pumpout stations;
- track the general condition of dump stations;
- update the Pumpout Nav app accordingly so units status is accurate;
- assist facilities that do not meet Division of Boating and Waterway's (DBW) grant requirements by offering a reliable source of technical assistance and resources;
- promote the installation and proper maintenance of pumpout and dump stations by informing facilities of DBW grant opportunities;
- maintain contact with recipients of DBW's grant funding for recreational boaters; and
- provide additional sewage management resources to recreational boaters.

MONITORING RANGE & FREQUENCY

SOUTHERN CALIFORNIA

The Bay Foundation and Morro Bay National Estuary Program monitor 73 publicly accessible pumpout stations in 14 Southern California harbors from Morro Bay to San Diego.

NORTHERN CALIFORNIA

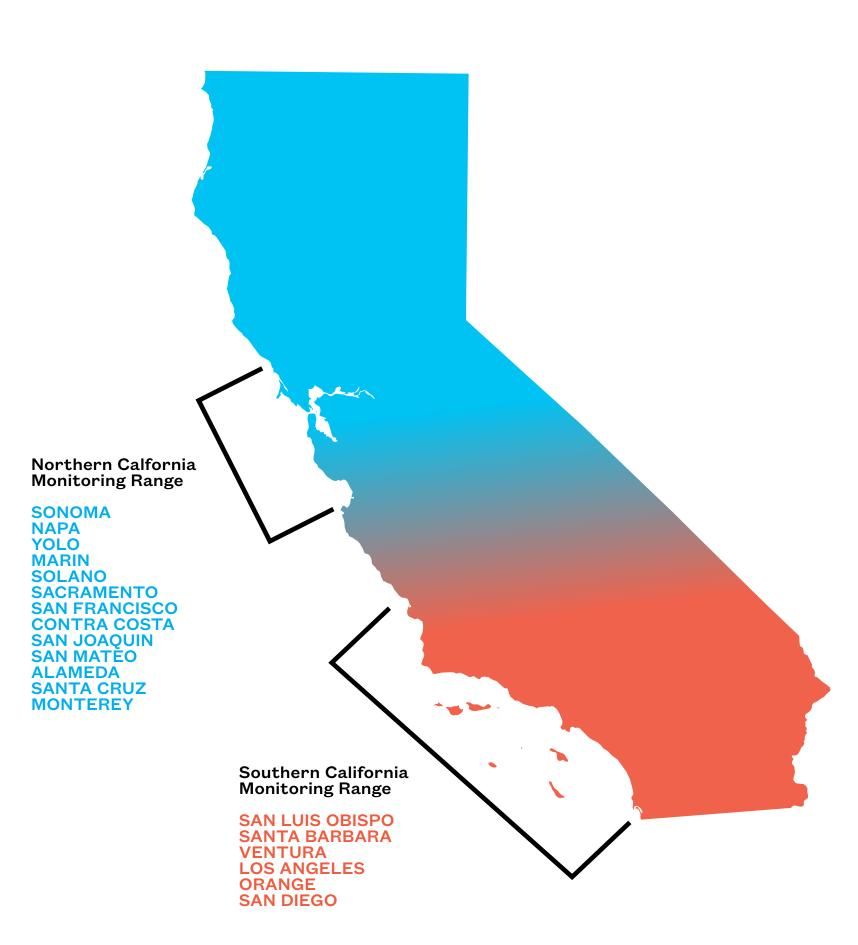
San Francisco Estuary Partnership monitors 80 publicly accessible pumpout stations in 64 Northern California marinas throughout the San Francisco Bay and Delta and Monterey Bay.

All units were monitored triannually. Because monitoring is only conducted three times per year, the analysis presented in this report is a snapshot of how units performed during limited on-site visits.

ENSURING ACCESS

It is important to note that DBW recommends a pumpout unit ratio of no more than 250 boats sized 25 feet or longer per one pumpout. DBW also recommends that there be one pumpout in subregions where there are 50 or more slips sized 25 feet or longer in order to accommodate the sewage disposal needs of vessels without providing resources in areas where they will be underutilized.

In addition, DBW recommends a dump station unit ratio of no more than 500 boats less than 25 feet in length per one dump station. They also recommend having one dump station unit in subregions where there are 50 or more slips less than 25 feet, in order to accommodate the sewage needs of smaller vessels without providing resources in areas where they will be underutilized (California Vessel Waste Disposal Plan, 2020).



LOS ANGELES

RESOURCES



MONITORING PARAMETERS

The free Pumpout Nav app is used by the monitoring teams as a surveying tool to standardize data collection, improve efficiency, and reduce error. All monitoring results get emailed directly to participating facility managers through the Pumpout Nav app. Additional follow-up with facility managers is initiated via email or phone if staff noticed issues of concern during monitoring visits. The monitoring effort and follow-up allow staff to work collaboratively with facility managers to resolve any problems that may arise.

PUMPOUT STATIONS



Signage in Balboa Yacht Basin Photo by TBF



Hour counter Photo by TBF

The monitoring teams, Morro Bay National Estuary Program, San Francisco Estuary Partnership, and The Bay Foundation, note the presence or absence of the following signage:

SAN LUIS OBISPO SANTA BARBARA VENTURA

- Pumpout station symbol
- Funding credit
- Instructions for pumpout station operation
- Hours of operation
- Cost
- Contact number for problems
- On/off buttons

Specific pumpout parts rated by Morro Bay National Estuary Program, San Francisco Estuary Partnership, and The Bay Foundation include:

- Hose
- Nozzle
- Sight glass
- Pedestal
- On/off buttons
- Motor unit
- Ball valve
- Nozzle's backflow flap

The condition of parts are rated as follows: 0 = absent, 1 = needs repair, 2 = worn, 3 = excellent Each motor unit should be equipped with an hour counter meter. During site visits, a reading from the meter is recorded. The meter is activated by the motor once it is engaged and counts the number of hours that the motor runs. However, due to the immense variation in pumpout type, process technique, and the use of "delay" switches, determining an accurate quantity of sewage pumped from the hour counter is not feasible.




ORANGE

Vacuum pressure Photo by MBNEP

Vacuum pressure is an indication of how well the unit operates and is measured during each monitoring event, in inches of mercury (inHg). By attaching a vacuum gauge to the end of a pumpout hose or nozzle, a reading is taken after a one minute adjustment period has elapsed. Vacuum pressure varies from 0 to 30 in Hg. According to equipment manufacturers, the optimum vacuum pressure is 22 inHg.







Vacuum time is another indication of how well the unit operates. During each monitoring event, this is measured by timing how long it takes a pumpout to evacuate five gallons of water. The optimum vacuum time is less than 10 seconds.

As a courtesy, Morro Bay National Estuary Program, San Francisco Estuary Partnership, and The Bay Foundation offer complimentary dye tablet testing. This test can help identify leaks in the plumbing of a sewage pumpout system. The results of this test are not presented in this report.

Other parameters recorded during site visits include: make and model of pumpout, pump type, approximate distance from pump to hose stand, and any notable recent developments.

Although vacuum pressure and vacuum time tests are used as an indication of how well a unit works, they are not directly comparable to how quickly the unit will empty

sewage from a boat's holding tank. These measurements, along with other data collected, are used collaboratively to determine the overall condition of a pumpout station and offer assistance and recommendations to facility operators when needed.

It is important that Morro Bay National Estuary Program, San Francisco Estuary Partnership, The Bay Foundation, and California State Parks Division of Boating and Waterways keep in close contact with facility managers that operate both dump stations and pumpout stations. These organizations are available for questions, clarification on monitoring, and a reliable source for technical assistance.

DUMP STATIONS

Dump stations are monitored for many of the same parameters as pumpout stations, however due to the simplicity of these units, usability scores are not calculated.

The monitoring teams note the presence or absence of the following signage:

- Dump station symbol
- Funding credit
- Instructions for dump station operation
- Hours of operation
- Cost
- Contact number for problems
- On/off buttons

Specific dump station parts inspected (not rated) by the monitoring teams include:

- Housing
- Lid
- Hinges
- Ball valve
- Rinse hose
- On/off buttons

Other parameters recorded during site visits include: make and model of dump station, presence and motor type of each unit, the operability status of each unit, and any notable recent developments.

Documenting baseline information about dump stations, such as their motor type and operational status, helps to provide a reliable directory of regionspecific dump stations to boaters with portable toilets.

SAN DIEGO DUMP STATIONS NORTH BAY

PUMPOUT NAV APP

Pumpout Nav, a free iOS and Android app, is designed for boater use on-the-go and aboard the vessel. It helps boaters find participating sewage pumpout stations, dump stations, and floating restrooms closest to their current location. Pumpout Nav automatically finds the boater's location and suggests the closest sewage disposal unit on a map or as a list. The app displays each facility's operational status, cost, hours, and detailed location within the marina or harbor. It also provides instructions on how to use a pumpout station and information about the environmental risks and applicable regulations regarding sewage discharge. Demarcation for federally designated No Discharge Zones (NDZ) are present in the app for two states: California and Washington. Additional personalized features allow boaters to create a list of their favorite sewage disposal units, log their pumpouts, and choose their boating region. Pumpout Nav additionally includes participating units in the states of Oregon, Washington, Florida, Rhode Island, and the Lake Champlain shorelines in New York, Vermont, and Quebec.

SAN LUIS OBISPO SANTA BARBARA VENTURA

Pumpout Nav is equipped with a crowdsourcing function that allows any user to flag non-functional sewage disposal units throughout California. If boaters find a Non-Operational unit, they can report the issue directly through the app and submit photos. When a boater reports a problem, the facility manager and the local Clean Vessel Act Program staff are notified via email. The email alert will let facilities know their disposal unit could be down and should be inspected. The local Clean Vessel Act Program staff can follow up with facility managers to apply for Clean Vessel Act funding to address the issue, if needed.

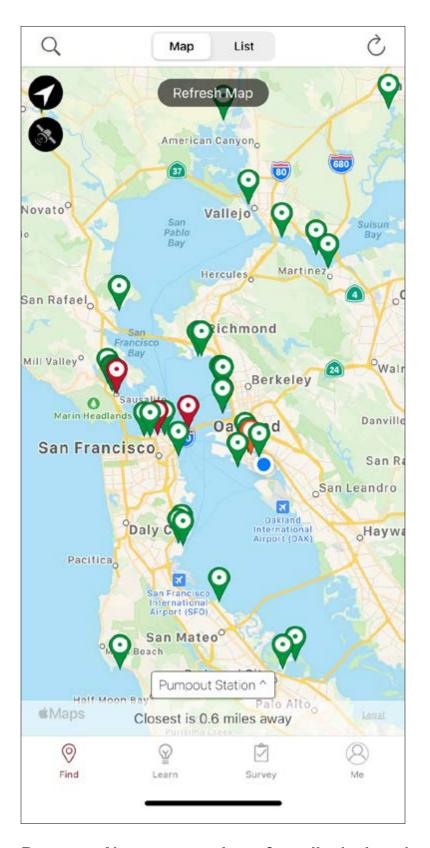
Pumpout Nav also has a monitoring feature that allows Morro Bay National Estuary Program, San Francisco Estuary Partnership, and The Bay Foundation to record monitoring data while in the field. The app is used to standardize data collection, improve efficiency, and reduce error. Once the data is entered and submitted through the app, an automated email is sent to the facility manager summarizing the results of that monitoring effort.



LOS ANGELES

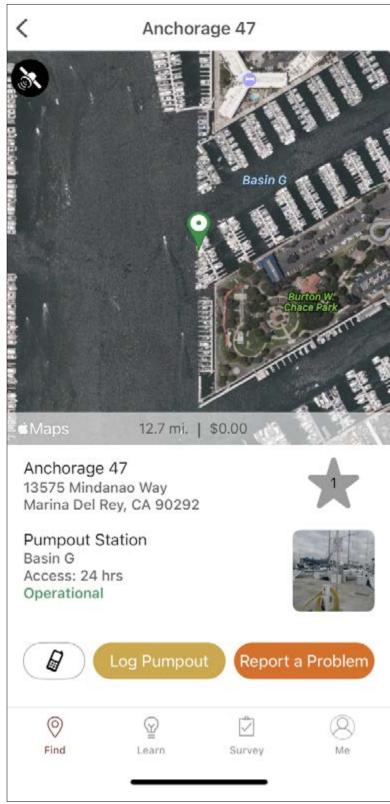
ORANGE

Pumpout Nav app logo



WEST BAY

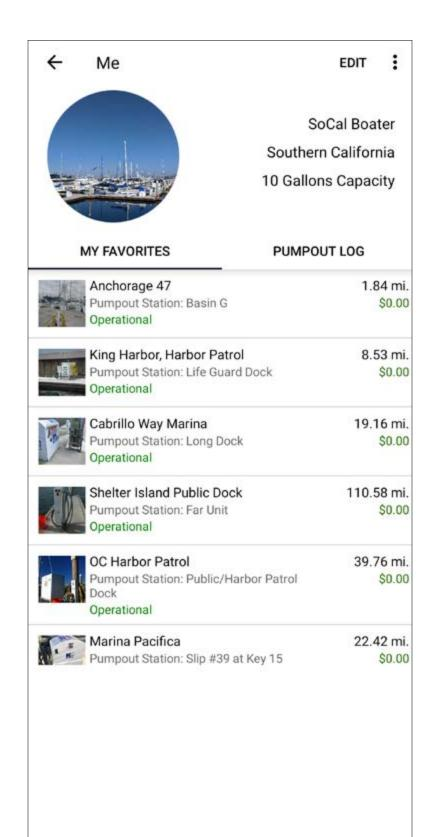
SOUTH BAY



NORTH DELTA

SOUTH DELTA

MONTEREY



DUMP STATIONS

Pumpout Nav app user interface displaying closest pumpout units

SAN DIEGO DUMP STATIONS NORTH BAY

METHODOLOGY

PUMPOUT STATIONS

PERCENTAGE	DESCRIPTION	
90-100	EXCELLENT	
80-89	GOOD	
70-79	FAIR	
60-69	POOR	
0-59	VERY POOR	

In order to standardize the analysis throughout the state for direct comparisons, three parameters are used to determine percentages: vacuum pressure, vacuum time, and condition of parts (specifically hose and nozzle). These three parameters are considered equally important and therefore each parameter represents 33.33% of the total percentages.

SAN LUIS OBISPO SANTA BARBARA VENTURA

LOS ANGELES

ORANGE

The vacuum pressure is calculated as a percentage. The reading is divided by 22, the optimum pressure according to equipment manufacturers. For example, a reading of 21 divided by 22 is 0.9545, which equals 95.45% for vacuum pressure.

The vacuum time is calculated as a percentage. Vacuum time is grouped into 5 second increments from 0 to 60 and assigned a number:

0	to <	5	seconds = 12
5	to <	10	seconds = 11
10	to <	15	seconds = 10
15	to <	20	seconds = 9
20	to <	25	seconds = 8
25	to <	30	seconds = 7
30	to <	35	seconds = 6
35	to <	40	seconds = 5
40	to <	45	seconds = 4
45	to <	50	seconds = 3
50	to <	55	seconds = 2
55	to <	60	seconds = 1
60	and	grea	ater = 0

The assigned number is divided by 12, to develop a percentage based on the assigned number from 0-12 as shown in the list.

For example, a vacuum time of 9.95 seconds is assigned an 11, divided by 12 is 0.9166, which equals 91.66% for vacuum time.

The assigned number is divided by 12, to develop a percentage based on the assigned number from 0-12 as shown in the list. For example, a vacuum time of 9.95 seconds is assigned an 11, divided by 12 is 0.9166, which equals 91.66% for vacuum time.

WEST BAY

NORTH DELTA

SOUTH DELTA

SOUTH BAY

The condition of parts is calculated as a percentage. The hose and nozzle are rated on a scale of 0 to 3: 0 absent, 1 needs repair, 2 worn, 3 excellent. The two readings are averaged and divided by 3. For example, if the nozzle was rated as a 2 and the hose rated as a 3, the average is 2.5 divided by 3 is 0.8333, which equals 83.33% for condition of parts.

The three percentages from vacuum pressure, vacuum time, and condition of parts are then averaged together. For example, the average of the three percentages above is 90.15%. This percentage indicates the likelihood that a boater will have a successful experience at the pump. We will define this concept as "usability snapshot" in the tables to follow.



DUMP STATIONS

MONTEREY

MBNEP staff filling 5-gallon bucket in order to test vacuum time Photo by MBNEP

WEST BAY

RESOURCES SOUTH BAY NORTH DELTA SOUTH DELTA MONTEREY **DUMP STATIONS**

REGION DETAILS

This report analyzes the data from the three monitoring efforts in 2023.

SAN LUIS OBISPO SANTA BARBARA VENTURA

LOS ANGELES

This report compiles information about pumpout stations from regions of Northern and Southern California and is separated by County, Harbor, Port, Bay, or Delta Region. Each section includes a corresponding map, and a "2023 Pumpout Usability Snapshot and Operational Status" table. Units that were monitored for at least one of the three monitoring events were included in the report. When a unit was no longer monitored during the reporting period, the note "Stopped Monitoring" was added.


The "2023 Pumpout Usability Snapshot and Operational Status" table includes facility information, pump types, triannual usability percentage snapshots (as calculated on pg. 12), and triannual unit-specific operational statuses.

Under the "Spring", "Summer", and "Fall" columns lie "Usability Snapshot (%)" and "Operational Status" subcolumns. In certain instances, under the "Usability Snapshot (%)" subcolumn, the "-" symbol is used to show that "Non-Accessible" units have no usability percentage. Under the "Operational Status" column an "Operational" status indicates that the unit was operational and accessible. A "Non-Operational" status indicates that the unit was not in operation.

"Non-Operational" units are identified with 'Out of Order' signs or warning tape, and are recognized as Non-Operational due to hardware issues such as a broken motor or nonexistent vacuum pressure. A "Non-Accessible" unit status indicates a unit that could not be physically reached or tested by monitoring staff. This inaccessibility was due to marina closures, units being stored away due to health and safety concerns, or building projects (among other reasons).

In addition, each region in the report contains a corresponding dump station-specific page including a "2023 Dump Station Operational Status" table. The "2023 Dump Station Operational Status" table includes facility information, motor type, and triannual unit-specific operational statuses. Units are either labeled as "Non-Accessible" and "Non-Operational" under the season they were monitored in. Similarly to pumpout stations, an "Operational" status indicates that the unit was operational. A "Non-Operational" status indicates that the unit was not in operation.

Monitoring and marina staff followed guidance from public health officials including the United States Centers for Disease Control and Prevention, the California Department of Public Health, and local county health officials when conducting surveys.



Port of Los Angeles, Angels Gate Photo by John Hollenbeck

NORTHERN CALIFORNIA **SOUTHERN CALIFORNIA** INTRODUCTION EXEC SUMMARY

SAN LUIS OBISPO SANTA BARBARA VENTURA LOS ANGELES ORANGE SAN DIEGO DUMP STATIONS NORTH BAY

RESOURCES



2023 EXECUTIVE REPORT SUMMARY

SOUTHERN CALIFORNIA HIGHLIGHTS

TBF and MBNEP monitored **73** publicly accessible pumpout stations and 7 dump stations in 14 Southern **California harbors** during the Spring, Summer, and Fall of 2023.

- In the Spring season, 83% of pumpout stations and 100% of dump stations were operational and accessible. On average, operational and accessible pumpout stations in the region received a usability score of 81%, meaning there was a 'Good' likelihood that a boater will have a successful experience at the pump.
- **In the Summer season**, **83%** of pumpout stations and 100% of dump stations were operational and accessible. On average, operational and accessible pumpout stations in the region received a usability score of 76%, meaning there was a 'Good' likelihood that a boater will have a successful experience at the pump.
- In the Fall season, 91% of pumpout stations and 86% of dump stations were operational and accessible. On average, operational and accessible pumpout stations in the region received a usability score of 80%, meaning there was a 'Good' likelihood that a boater will have a successful experience at the pump.
- 6 replacement pumpout and/or dump station units were installed in the region using Clean Vessel Act (CVA) Installation Grant Funds.

NORTHERN CALIFORNIA HIGHLIGHTS

SFEP monitored **80** publicly accessible pumpout stations and 8 dump stations in 64 Northern California marinas during the Spring, Summer, and Fall of 2023.

- In the Spring season, 85% of pumpout stations and 80% of dump stations were operational and accessible. On average, operational and accessible pumpout stations in the region received a usability score of 84%, meaning there was a 'Good' likelihood that a boater will have a successful experience at the pump.
- In the Summer season, 89% of pumpout stations and 86% of dump stations were operational and accessible. On average, operational and accessible pumpout stations in the region received a usability score of 87%, meaning there was a 'Good' likelihood that a boater will have a successful experience at the pump.
- In the Fall season, 89% of pumpout stations and 71% of dump stations were operational and accessible. On average, operational and accessible pumpout stations in the region received a usability score of 85%, meaning there was a 'Good' likelihood that a boater will have a successful experience at the pump.
- **1** new pumpout unit and/or dump station was funded for maintenance in the region using CVA Operations & Maintenance Grant funds.

CVA GRANTS PROGRAM

DBW strives to deploy an adequate, accessible, and well-maintained network of vessel waste disposal facilities (pumpouts, dump stations, and floating restrooms) through its CVA grant programs, and to proactively educate the California boating community about sewage-related issues, impacts, resources, and proper management.

In 1992, Congress passed the CVA to help reduce water pollution from vessel sewage discharges into U.S. waters. The grant program established by the CVA funds the construction, renovation, operation, and maintenance of pumpout and dump stations for use by recreational boaters. Funding comes from the federal Sport Fish Restoration and Boating Trust Fund. DBW serves as the Grant Coordinator for the state, and accepts grant applications on an on-going basis.

Are you eligible? CVA grant funds are available to both public and private marina facility operators. This includes all local governmental entities and private businesses that own and operate boating facilities open to the general public.

There are two types of grants:

- Pumpout and Dump Station Installation Grant can reimburse recipients for up to 75% of the installation cost of pumpout and/or dump stations.
- Pumpout and Dump Station Operations and Maintenance (O&M) Grant - can reimburse recipients for up to 75% of the eligible costs of pumpout parts and labor to maintain an existing pumpout.

INTERESTED IN APPLYING?

Learn more and find applications and additional information by scanning the code or visiting http://www.dbw.ca.gov/cvagrants



Should you need further assistance, please contact grant specialist **Ethan Tratner** at (916) 902-8823 or ethan.tratner@parks.ca.gov.











Please refer to report page 12 for further information on how scores were designated.

SOUTHERN CALIFORNIA





A lovely sunset by the water's edge featuring Morro Bay moorings Photo by TBF

INTRODUCTION EXEC SUMMARY SOUTHERN CALIFORNIA RESOURCES

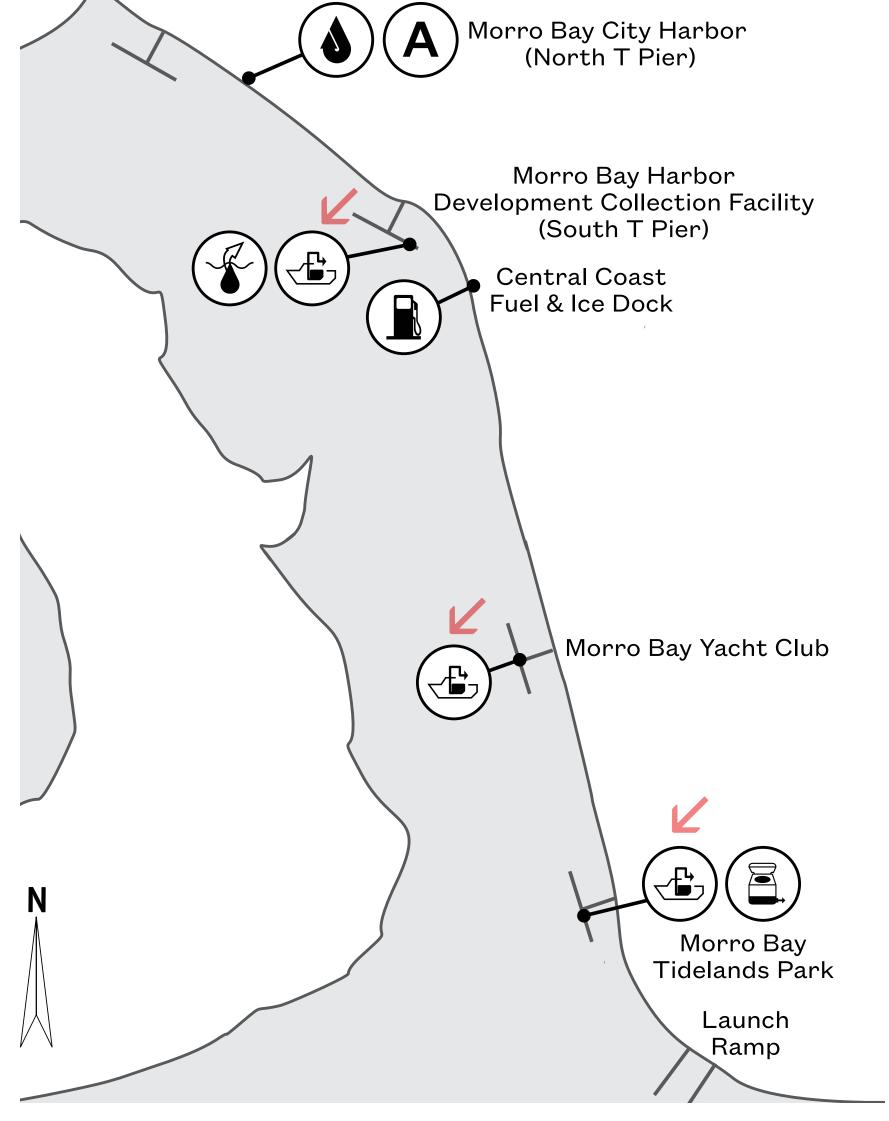
SAN DIEGO DUMP STATIONS NORTH BAY



SAN LUIS OBISPO SANTA BARBARA VENTURA

LOS ANGELES

SAN LUIS OBISPO — MORRO BAY HARBOR



2023 PUMPOUT USABILITY SNAPSHOT AND OPERATIONAL STATUS


WEST BAY

		SF	PRING	SUMMER FALI			FALL
FACILITY	PUMP TYPE	USABILITY SNAPSHOT (%)	OPERATIONAL STATUS	USABILITY SNAPSHOT (%)	OPERATIONAL STATUS	USABILITY SNAPSHOT (%)	OPERATIONAL STATUS
Morro Bay Yacht Club	Peristaltic	85	Operational	84	Operational	81	Operational
South T Pier	Diaphragm	52	Operational	44	Operational	89	Operational
Tidelands Park	Peristaltic	62	Operational	78	Operational	62	Operational

SOUTH DELTA

MONTEREY DUMP STATIONS

NORTH DELTA





Foggy Mountain Views in Santa Barbara Harbor Photo by TBF

LOS ANGELES SAN LUIS OBISPO SANTA BARBARA VENTURA

SAN DIEGO DUMP STATIONS NORTH BAY

WEST BAY

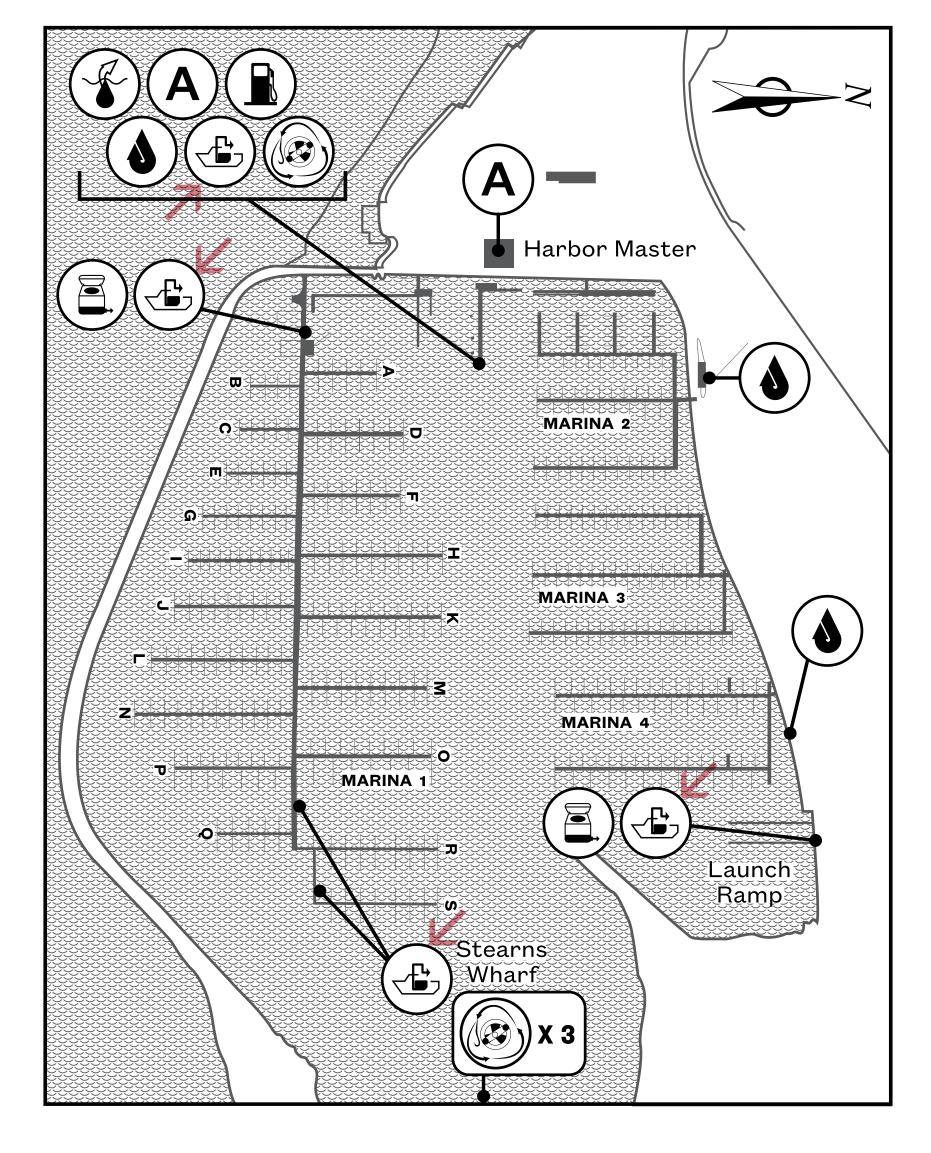
NORTH DELTA SOUTH DELTA

MONTEREY

DUMP STATIONS




SANTA BARBARA — SANTA BARBARA HARBOR



2023 PUMPOUT USABILITY SNAPSHOT AND OPERATIONAL STATUS

		SF	PRING	SU	MMER		FALL
FACILITY	PUMP TYPE	USABILITY SNAPSHOT (%)	OPERATIONAL STATUS	USABILITY SNAPSHOT (%)	OPERATIONAL STATUS	USABILITY SNAPSHOT (%)	OPERATIONAL STATUS
Boat Launch	Peristaltic	97	Operational	89	Operational	86	Operational
Fuel Dock	Peristaltic	86	Operational	84	Operational	81	Operational
Marina One, Far unit, RS finger	Peristaltic	76	Operational	65	Operational	62	Operational
Marina One, Mid unit, PQ finger	Peristaltic	96	Operational	75	Operational	83	Operational
Marina One, Near unit, west of A finger	Peristaltic	85	Operational	83	Operational	81	Operational





Ventura County, Channel Islands Harbor Beach Photo by TBF

NORTHERN CALIFORNIA SOUTHERN CALIFORNIA RESOURCES INTRODUCTION EXEC SUMMARY LOS ANGELES



SAN LUIS OBISPO SANTA BARBARA VENTURA

SAN DIEGO DUMP STATIONS NORTH BAY

WEST BAY

NORTH DELTA

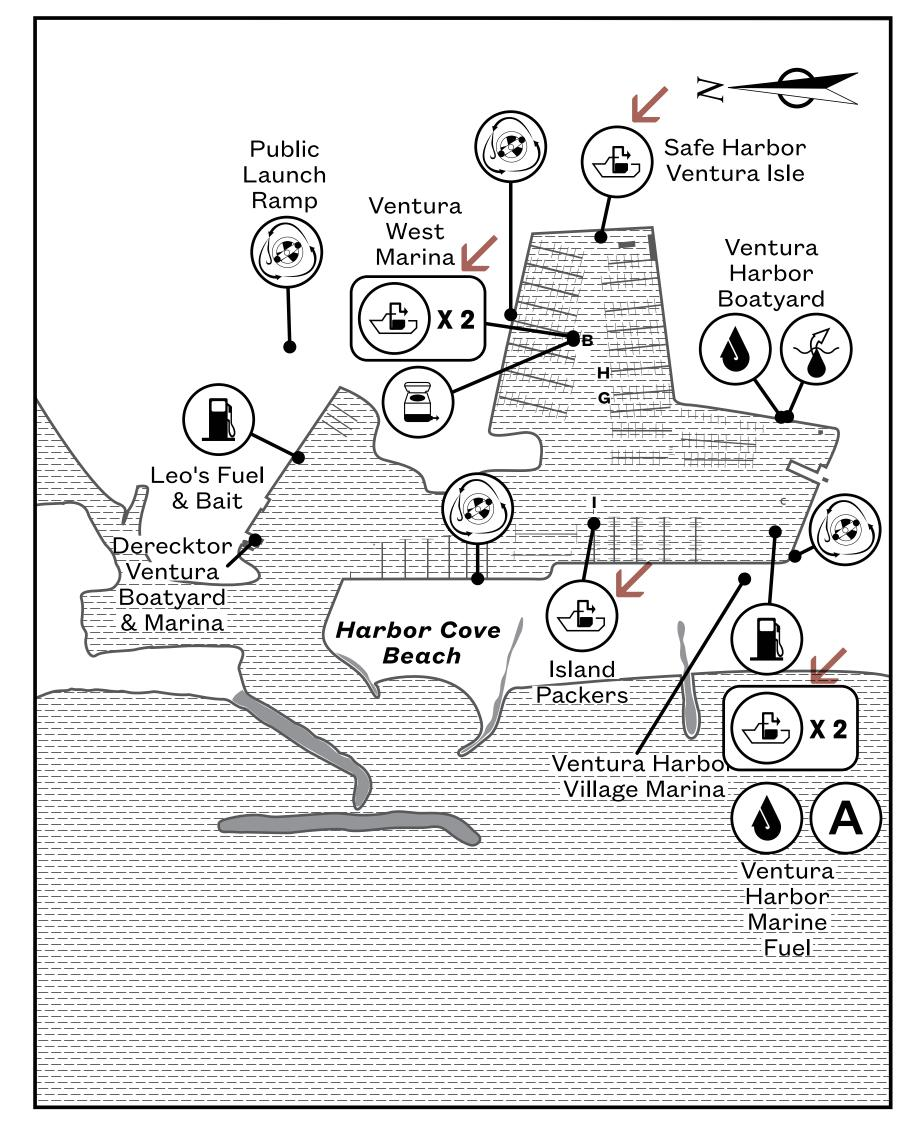
SOUTH DELTA

MONTEREY

DUMP STATIONS



VENTURA — **VENTURA HARBOR**



2023 PUMPOUT USABILITY SNAPSHOT AND OPERATIONAL STATUS

		S	PRING	sı	JMMER		FALL
FACILITY	PUMP TYPE	USABILITY SNAPSHOT (%)	OPERATIONAL STATUS	USABILITY SNAPSHOT (%)	OPERATIONAL STATUS	USABILITY SNAPSHOT (%)	OPERATIONAL STATUS
Ventura Harbor Island Packers	Peristaltic	80	Operational	83	Operational	80	Operational
Ventura Harbor Marine Fuel, far	Diaphragm	28	Non-Operational	28	Non-Operational	28	Non-Operational
Ventura Harbor Marine Fuel, near	Diaphragm	28	Non-Operational	22	Non-Operational	0	Non-Operational
Ventura Isle Marina, N Dock	Diaphragm	78	Operational	33	Non-Operational	94	Operational
Ventura West Marina, B dock left/east	Diaphragm	87	Operational	66	Operational	78	Operational
Ventura West Marina, B dock right/west	Diaphragm	90	Operational	86	Operational	92	Operational



SAN DIEGO DUMP STATIONS NORTH BAY



VENTURA — CHANNEL ISLANDS HARBOR

SAN LUIS OBISPO SANTA BARBARA VENTURA

Shopping Center (at Seabridge Marina) FISHERMAN'S CHANNEL ISLAND BLVD. Small Boat Marina Commercial Fishing — Marina — BELLPORT MARINE - ANCHORS WAY MARINE CHANNEL ISLANDS LANDING/ DRY STORAGE Chanderly Building HARBOR PATROL BAHIA CABRILLO, MARINA - U.S. Coast Guard KIDDIE BEACH HOLLYWOOD BEACH HOBIE BEACH

2023 PUMPOUT USABILITY SNAPSHOT AND OPERATIONAL STATUS

SOUTH DELTA

NORTH DELTA

DUMP STATIONS

MONTEREY

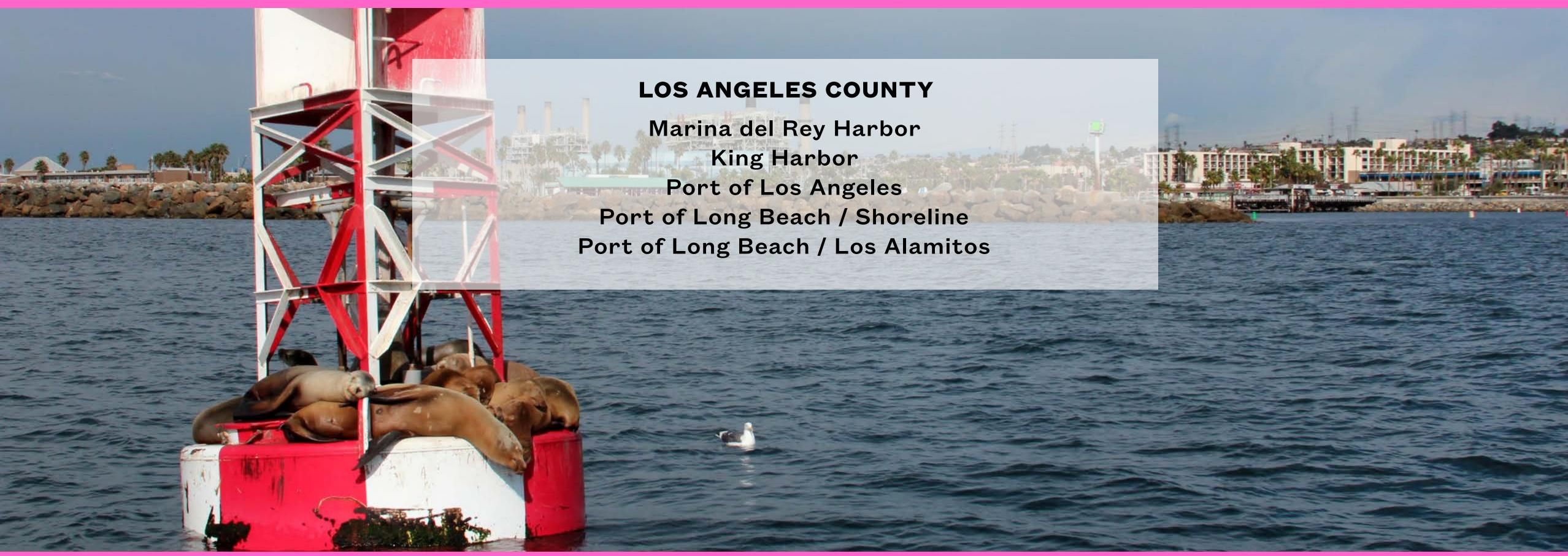
WEST BAY

		S	PRING	SU	IMMER		FALL
FACILITY	PUMP TYPE	USABILITY SNAPSHOT (%)	OPERATIONAL STATUS	USABILITY SNAPSHOT (%)	OPERATIONAL STATUS	USABILITY SNAPSHOT (%)	OPERATIONAL STATUS
East Bank Guest Dock, far	Peristaltic	83	Operational	92	Operational	89	Operational
East Bank Guest Dock, near	Peristaltic	94	Operational	73	Operational	28	Operational
Peninsula Park, County Guest Dock	Peristaltic	81	Operational	93	Operational	80	Operational
Harbor Patrol Dock	Peristaltic	81	Operational	83	Operational	86	Operational
Seabridge Marina, F dock	Peristaltic	33	Non-Operational	92	Operational	89	Operational



SOUTHERN CALIFORNIA

INTRODUCTION EXEC SUMMARY
SAN LUIS OBISPO SANTA BARBARA VENTURA LOS ANGELES ORANGE SAN DIEGO DUMP STATIONS NORTH BAY EAST BAY WEST BAY SOUTH BAY NORTH DELTA SOUTH DELTA MONTEREY DUMP STATIONS



Sea lions rest on a buoy just outside King Harbor Photo by John Hollenbeck

SOUTHERN CALIFORNIA NORTHERN CALIFORNIA RESOURCES INTRODUCTION EXEC SUMMARY

LOS ANGELES

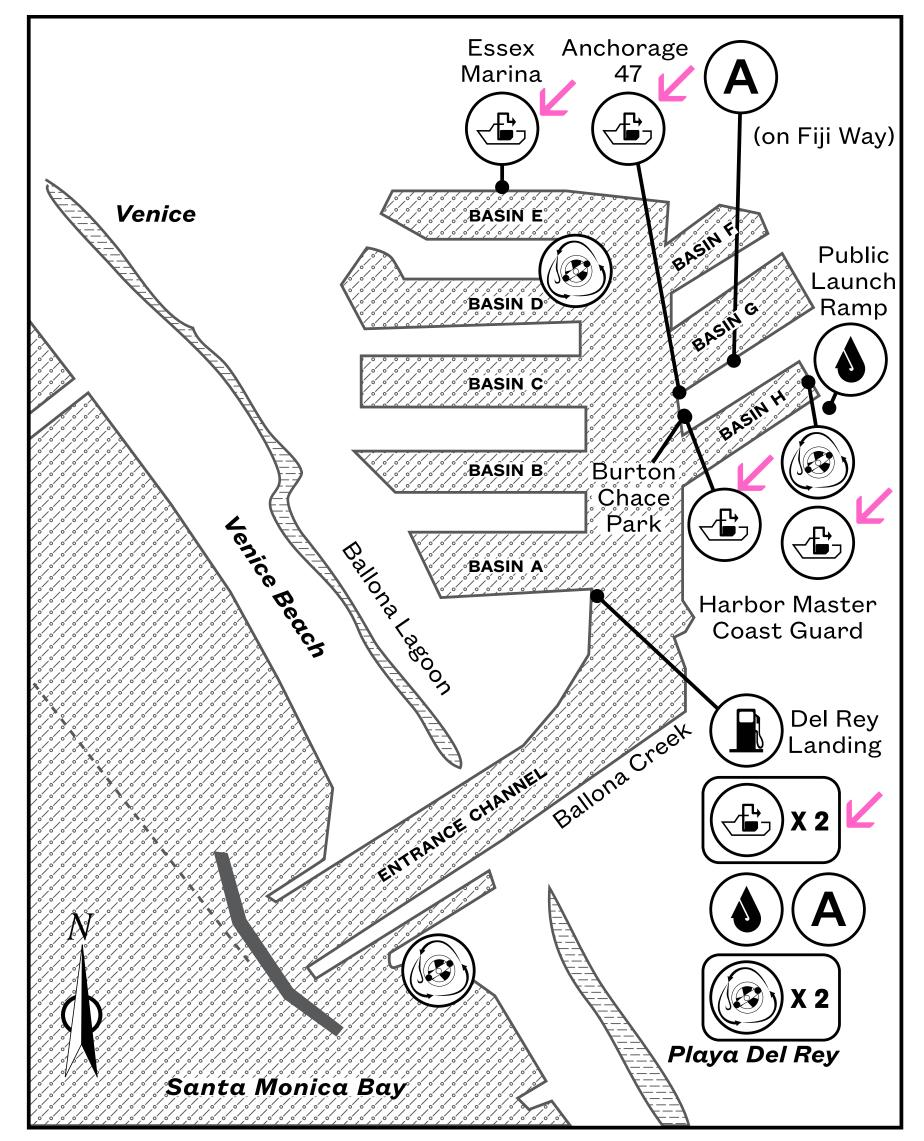
SAN DIEGO DUMP STATIONS NORTH BAY

NORTH DELTA SOUTH DELTA

DUMP STATIONS



LA – MARINA DEL REY HARBOR



SAN LUIS OBISPO SANTA BARBARA VENTURA

2023 PUMPOUT USABILITY SNAPSHOT AND OPERATIONAL STATUS

		SF	PRING	SU	JMMER		FALL
FACILITY	PUMP TYPE	USABILITY SNAPSHOT (%)	OPERATIONAL STATUS	USABILITY SNAPSHOT (%)	OPERATIONAL STATUS	USABILITY SNAPSHOT (%)	OPERATIONAL STATUS
Wayfarer Apartments + Marina	Peristaltic	Not yet monitored	Not yet monitored	Not yet monitored	Not yet monitored	92	Operational
Wayfarer Apartments + Marina	Peristaltic	Not yet monitored	Not yet monitored	Not yet monitored	Not yet monitored	81	Operational
Anchorage 47	Peristaltic	87	Operational	90	Operational	84	Operational
Burton Chace Park	Peristaltic	97	Operational	89	Operational	84	Operational
Del Rey Landing, far	Peristaltic	53	Operational	44	Operational	80	Operational
Del Rey Landing, near	Peristaltic	78	Operational	67	Operational	50	Operational
Launch Ramp	Peristaltic	75	Operational	-	Non-Accessible	82	Operational



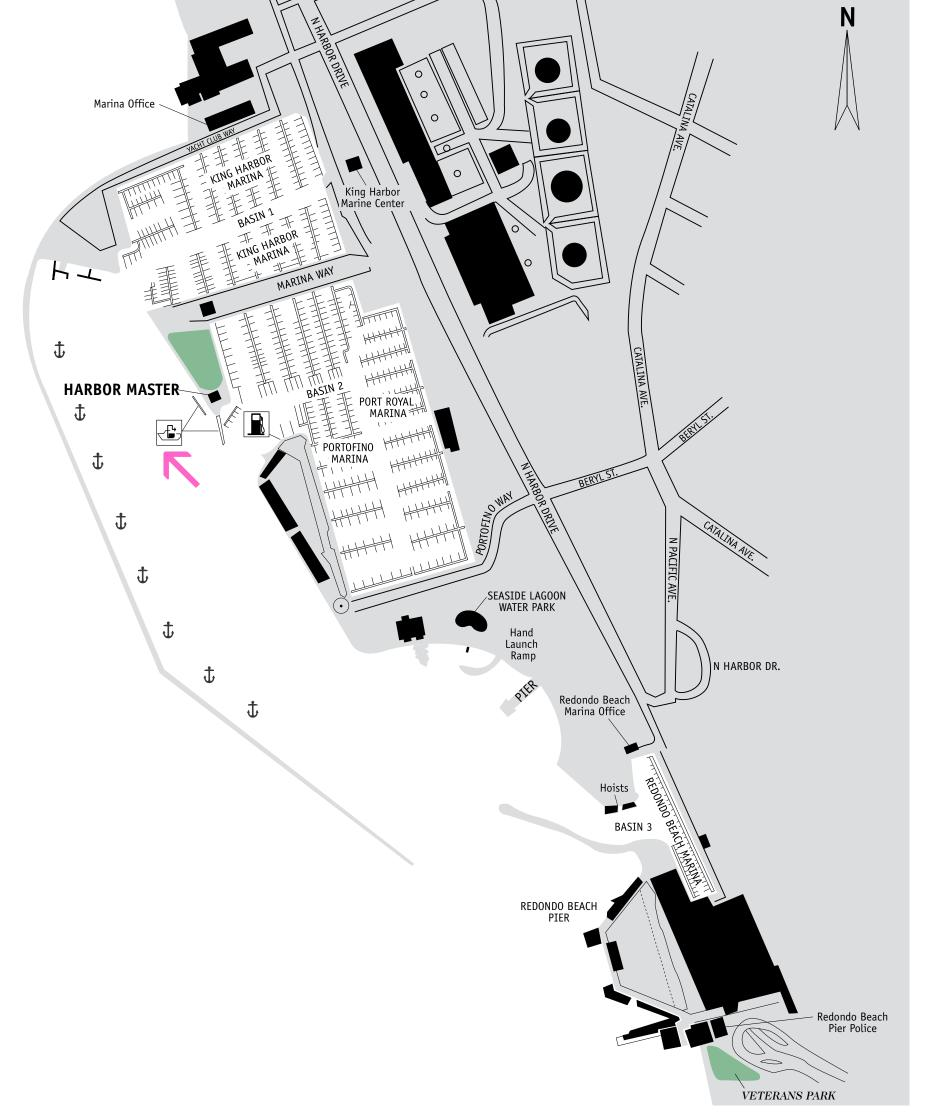
SOUTHERN CALIFORNIA

INTRODUCTION EXEC SUMMARY
SAN LUIS OBISPO SANTA BARBARA VENTURA LOS ANGELES ORANGE SAN DIEGO DUMP STATIONS NORTH BAY EAST BAY WEST BAY SOUTH BAY NORTH DELTA SOUTH DELTA MONTEREY DUMP STATIONS

RESOURCES



LA - KING HARBOR



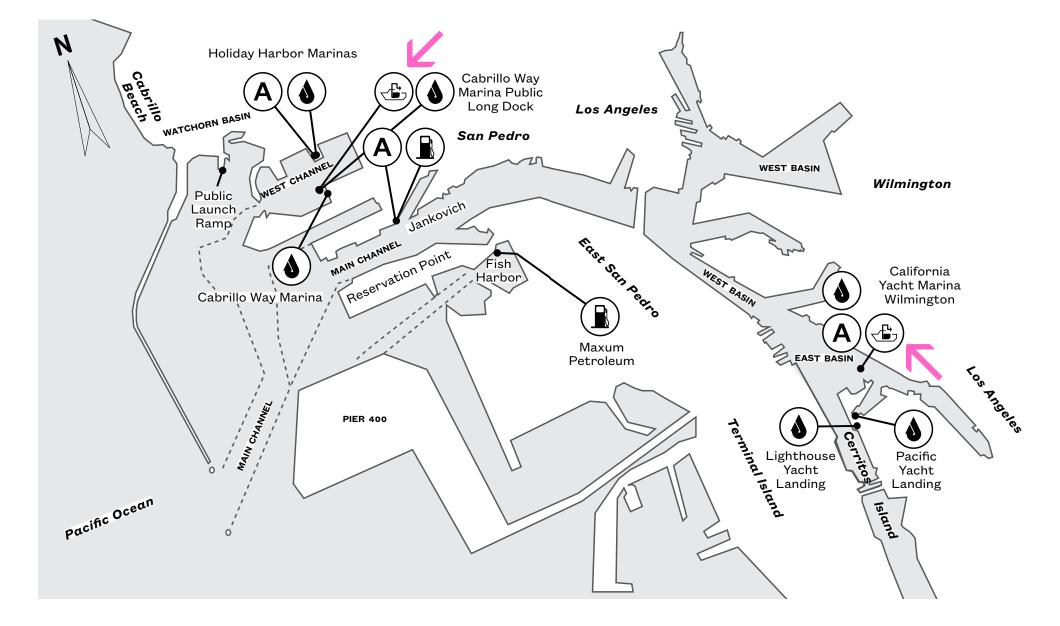
2023 PUMPOUT USABILITY SNAPSHOT AND OPERATIONAL STATUS

		SF	PRING	SU	JMMER		FALL
FACILITY	PUMP TYPE	USABILITY SNAPSHOT (%)	OPERATIONAL STATUS	USABILITY SNAPSHOT (%)	OPERATIONAL STATUS	USABILITY SNAPSHOT (%)	OPERATIONAL STATUS
Harbor Patrol	Peristaltic	90	Operational	-	Non-Accessible	-	Non-Accessible





LA – PORT OF LOS ANGELES



2023 PUMPOUT USABILITY SNAPSHOT AND OPERATIONAL STATUS

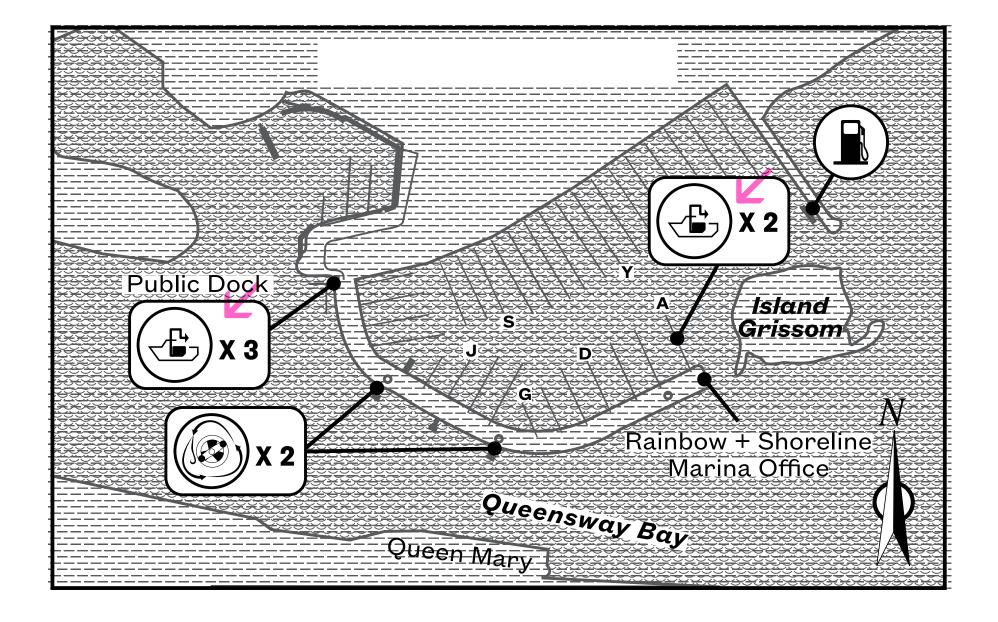
		S	PRING	SU	IMMER	F	FALL
FACILITY	PUMP TYPE	USABILITY SNAPSHOT (%)	OPERATIONAL STATUS	USABILITY SNAPSHOT (%)	OPERATIONAL STATUS	USABILITY SNAPSHOT (%)	OPERATIONAL STATUS
Cabrillo Way Marina	Diaphragm	96	Operational	97	Operational	97	Operational
California Yacht Marina, Wilmington, F Dock	Peristaltic	64	Operational	54	Operational	49	Operational



SAN DIEGO DUMP STATIONS NORTH BAY



LA - PORT OF LONG BEACH / Shoreline



SAN LUIS OBISPO SANTA BARBARA VENTURA

2023 PUMPOUT USABILITY SNAPSHOT AND OPERATIONAL STATUS

		S	PRING	Sl	JMMER		FALL
FACILITY	PUMP TYPE	USABILITY SNAPSHOT (%)	OPERATIONAL STATUS	USABILITY SNAPSHOT (%)	OPERATIONAL STATUS	USABILITY SNAPSHOT (%)	OPERATIONAL STATUS
Shoreline Marina Office, A dock far	Peristaltic	94	Operational	86	Operational	69	Operational
Shoreline Marina Office, A dock near	Peristaltic	92	Operational	75	Operational	89	Operational
Shoreline Marina, Public Dock, far	Peristaltic	62	Operational	22	Non-Operational	69	Operational
Shoreline Marina, Public Dock, mid	Peristaltic	0	Non-Operational	31	Operational	79	Operational
Shoreline Marina, Public Dock, near	Peristaltic	0	Non-Operational	28	Non-Operational	0	Non-Operational

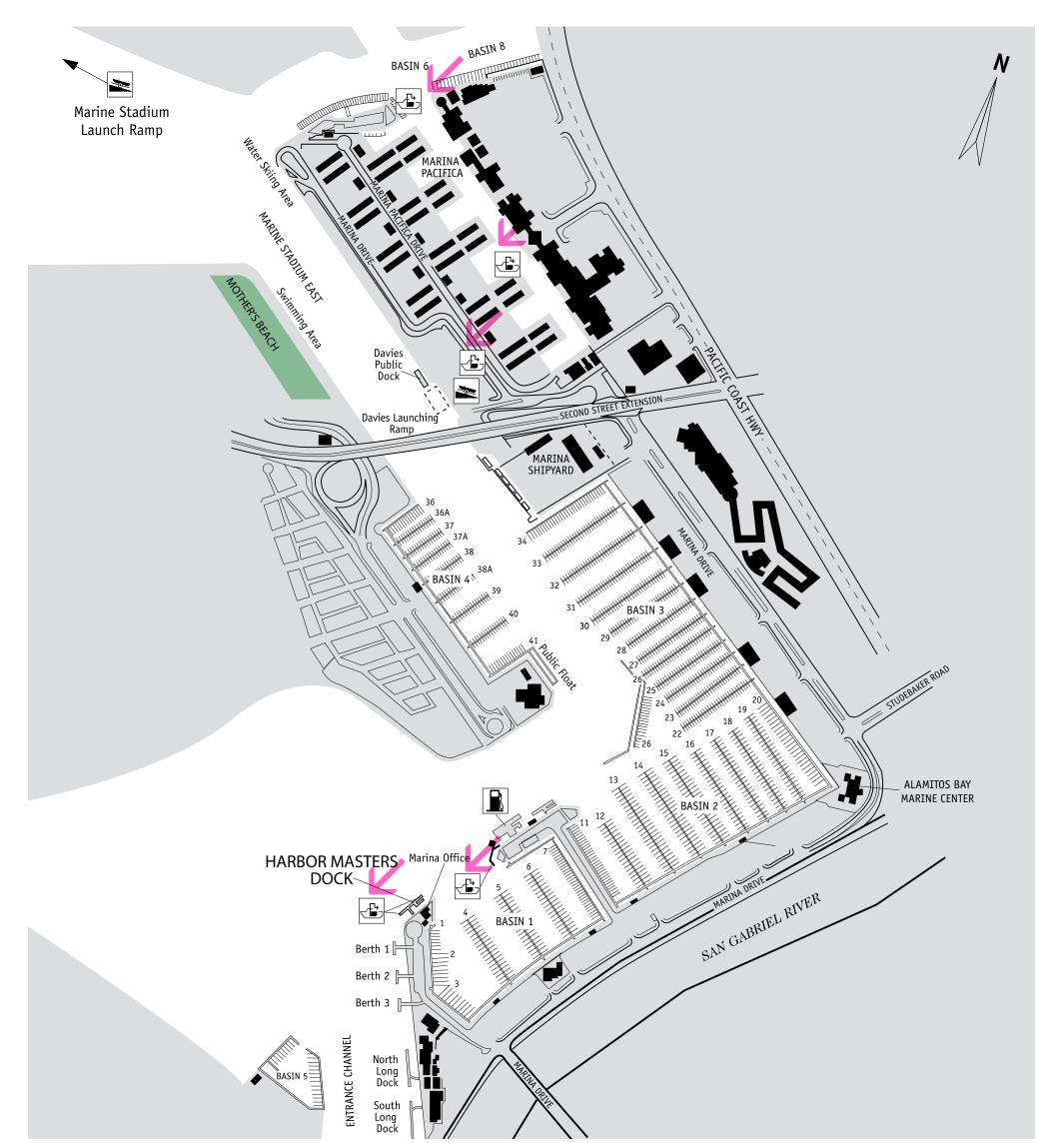


LA – PORT OF LONG BEACH / Los Alamitos

2023 PUMPOUT USABILITY SNAPSHOT AND OPERATIONAL STATUS

NORTH DELTA

DUMP STATIONS



SAN LUIS OBISPO SANTA BARBARA VENTURA

		SI	SPRING		SUMMER		FALL
FACILITY	PUMP TYPE	USABILITY SNAPSHOT (%)	OPERATIONAL STATUS	USABILITY SNAPSHOT (%)	OPERATIONAL STATUS	USABILITY SNAPSHOT (%)	OPERATIONAL STATUS
Los Alamitos Davies Launching Ramp	Peristaltic	69	Operational	56	Operational	56	Operational
Los Alamitos Fire Department, Marine Station	Peristaltic	89	Operational	89	Operational	87	Operational
Los Alamitos Harbor Master Dock, near	Peristaltic	83	Operational	75	Operational	86	Operational
Los Alamitos Harbor Master Dock, far	Peristaltic	53	Operational	89	Operational	86	Operational
Marina Pacifica, Slip #039 at Key 15	Peristaltic	94	Operational	94	Operational	94	Operational
Marina Pacifica, Slip #165 at Key 1	Peristaltic	59	Operational	81	Operational	81	Operational

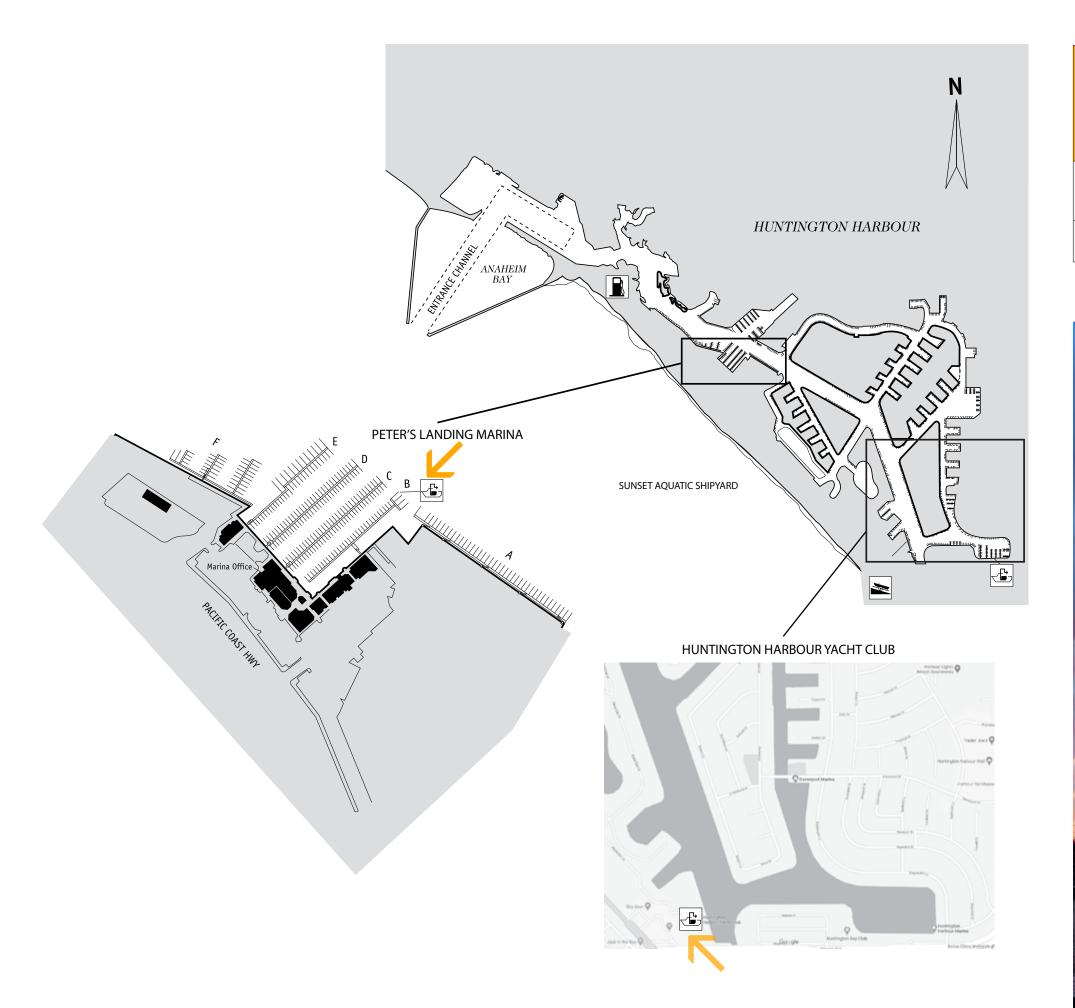




Newport Harbor offers picturesque views Photo by Christopher Chen on Unsplash

LOS ANGELES


ORANGE — HUNTINGTON HARBOUR



SAN LUIS OBISPO SANTA BARBARA VENTURA

2023 PUMPOUT USABILITY SNAPSHOT AND OPERATIONAL STATUS

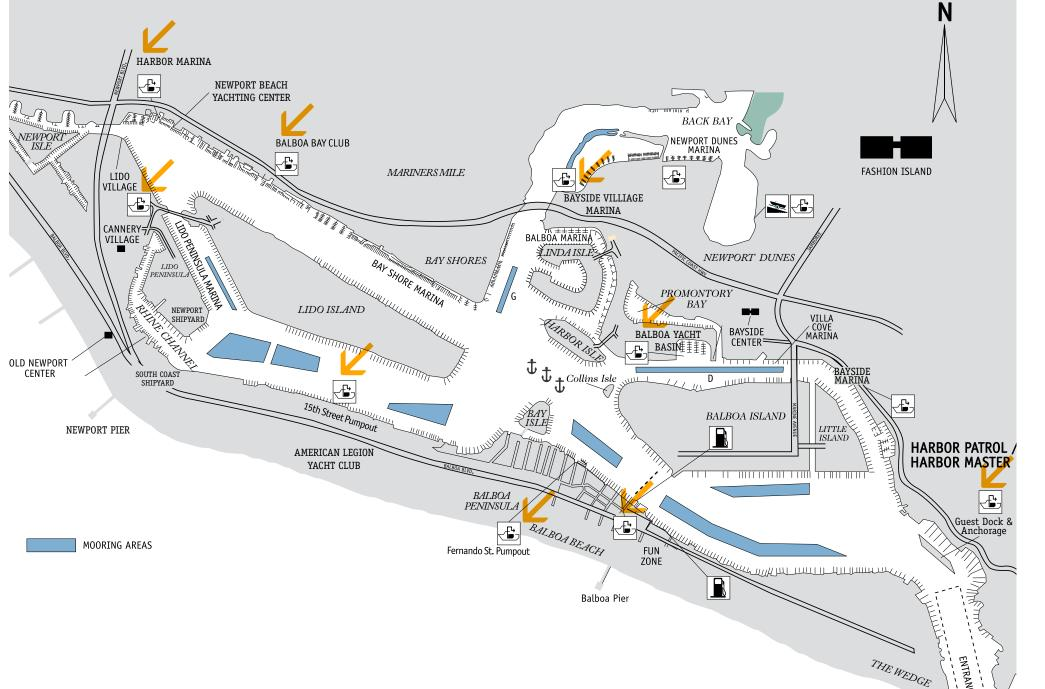
		SPRING			SUMMER		FALL	
FACILITY	PUMP TYPE	USABILITY SNAPSHOT (%)	OPERATIONAL STATUS	USABILITY SNAPSHOT (%)	OPERATIONAL STATUS	USABILITY SNAPSHOT (%)	OPERATIONAL STATUS	
Huntington Harbour Yacht Club, Fire Department	Diaphragm	97	Operational	97	Operational	94	Operational	
Peter's Landing Marina, B Dock	Peristaltic	73	Operational	62	Operational	52	Operational	



SAN DIEGO DUMP STATIONS NORTH BAY



ORANGE — **NEWPORT HARBOR**



2023 PUMPOUT USABILITY SNAPSHOT AND OPERATIONAL STATUS

WEST BAY

SOUTH BAY

NORTH DELTA

SOUTH DELTA

		SI	PRING	SUMMER		FALL	
FACILITY	PUMP TYPE	USABILITY SNAPSHOT (%)	OPERATIONAL STATUS	USABILITY SNAPSHOT (%)	OPERATIONAL STATUS	USABILITY SNAPSHOT (%)	OPERATIONAL STATUS
15th Street, far	Diaphragm	94	Operational	89	Operational	94	Operational
15th Street, near	Peristaltic	97	Operational	91	Operational	83	Operational
Balboa Bay Club	Peristaltic	96	Operational	93	Operational	84	Operational
Balboa Fun Zone	Peristaltic	93	Operational	94	Operational	94	Operational
Balboa Yacht Basin	Peristaltic	83	Operational	58	Operational	84	Operational
Bayside Village Marina	Peristaltic	83	Operational	84	Operational	92	Operational
Fernando Street	Peristaltic	94	Operational	97	Operational	80	Operational
Lido Marina Village	Peristaltic	76	Operational	70	Operational	28	Non-Operational
Newport Beach Harbor Patrol	Peristaltic	57	Non-Operational	89	Operational	81	Operational



RESOURCES

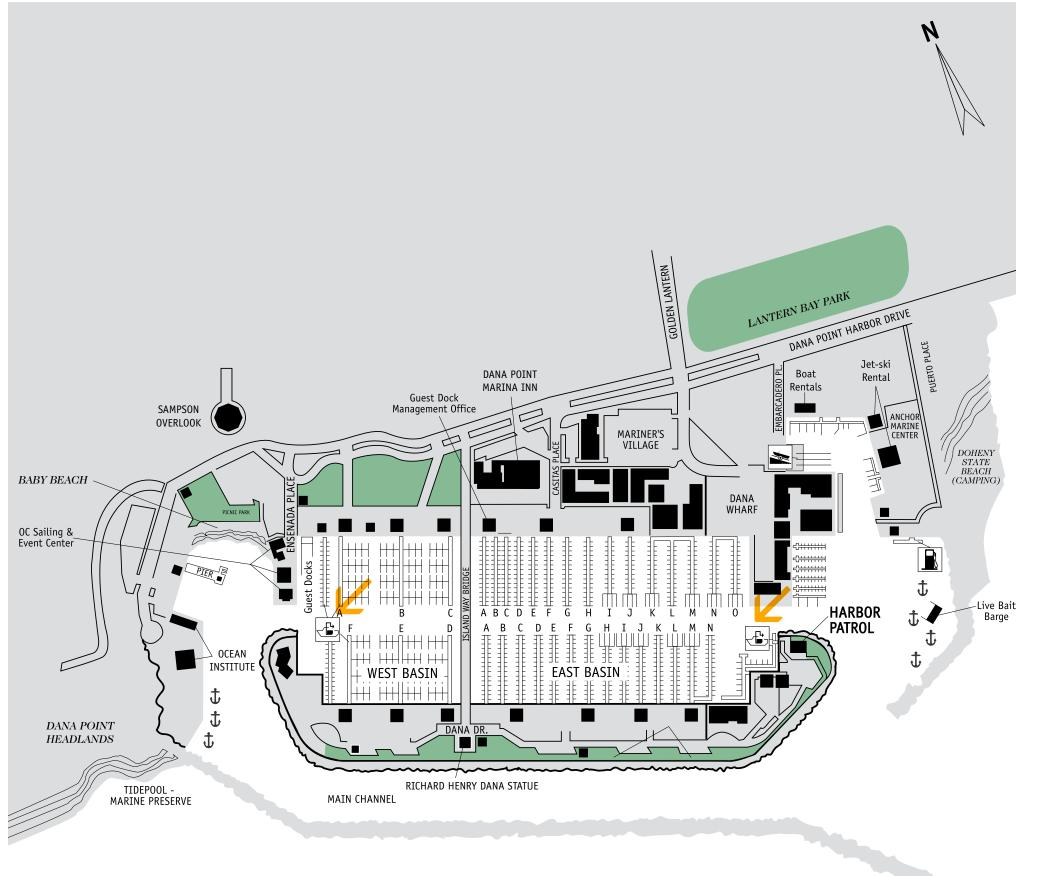
DUMP STATIONS

MONTEREY



LOS ANGELES





SAN LUIS OBISPO SANTA BARBARA VENTURA

2023 PUMPOUT USABILITY SNAPSHOT AND OPERATIONAL STATUS

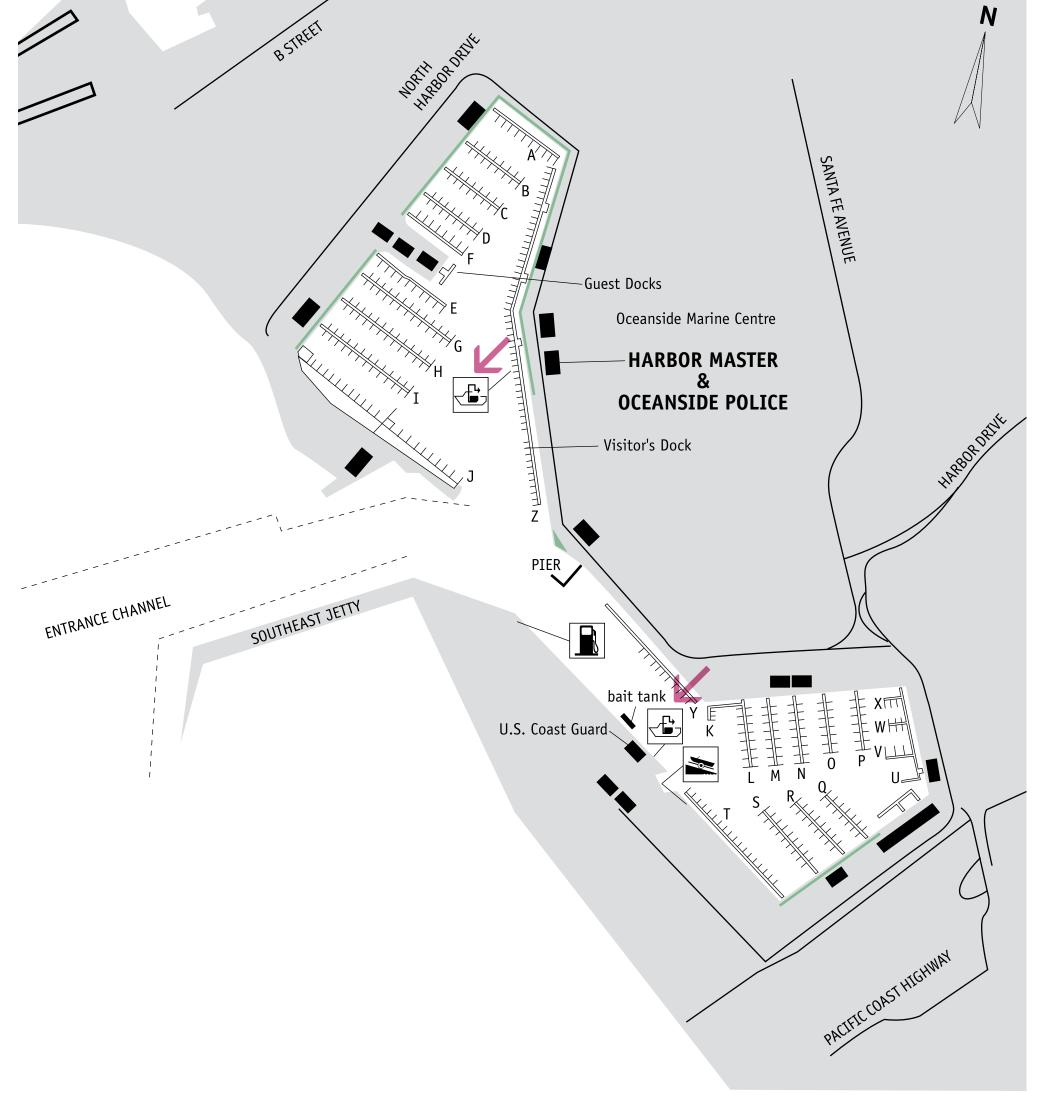
		SI	PRING	SI	JMMER	MMER	
FACILITY	PUMP TYPE	USABILITY SNAPSHOT (%)	OPERATIONAL STATUS	USABILITY SNAPSHOT (%)	OPERATIONAL STATUS	USABILITY SNAPSHOT (%)	OPERATIONAL STATUS
Dana West Marina, A dock side tie	Peristaltic	67	Operational	0	Non-Operational	55	Operational
Dana West Marina, F dock side tie	Peristaltic	69	Operational	59	Operational	52	Operational
Dana Point Marina, East Basin, Guest Dock, end tie	Peristaltic	51	Operational	51	Operational	45	Operational
OC Harbor Patrol	Peristaltic	N/A	Operational	-	Non-Accessible	59	Operational





A view of downtown San Diego Photo by TBF

SAN DIEGO — OCEANSIDE HARBOR



2023 PUMPOUT USABILITY SNAPSHOT AND OPERATIONAL STATUS

		SPRING		SUMMER		FALL	
FACILITY	PUMP TYPE	USABILITY SNAPSHOT (%)	OPERATIONAL STATUS	USABILITY SNAPSHOT (%)	OPERATIONAL STATUS	USABILITY SNAPSHOT (%)	OPERATIONAL STATUS
Department of Harbor and Beaches, Office	Peristaltic	96	Operational	96	Operational	84	Operational
U.S. Coast Guard Auxiliary, far	Peristaltic	87	Operational	87	Operational	93	Operational
U.S. Coast Guard Auxiliary, near	Peristaltic	91	Operational	91	Operational	71	Operational



SAN DIEGO DUMP STATIONS NORTH BAY



LOS ANGELES

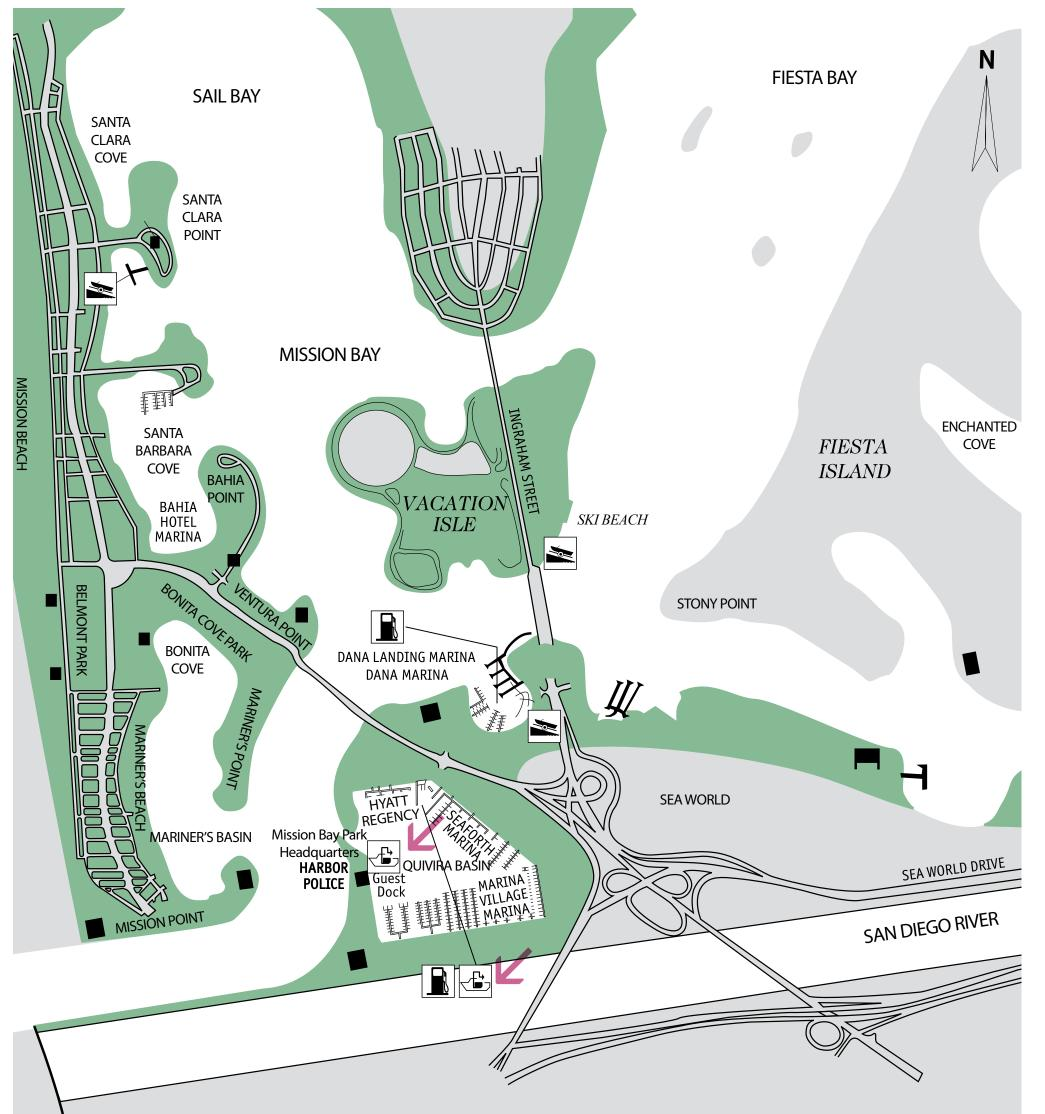
SAN DIEGO — MISSION BAY

2023 PUMPOUT USABILITY SNAPSHOT AND OPERATIONAL STATUS

NORTH DELTA


SOUTH DELTA

DUMP STATIONS



SAN LUIS OBISPO SANTA BARBARA VENTURA

FACILITY		S	SPRING		SUMMER		FALL
	PUMP TYPE	USABILITY SNAPSHOT (%)	OPERATIONAL STATUS	USABILITY SNAPSHOT (%)	OPERATIONAL STATUS	USABILITY SNAPSHOT (%)	OPERATIONAL STATUS
Hyatt Regency	Peristaltic	96	Operational	96	Operational	97	Operational
Mission Bay Park Headquarters, left	Peristaltic	33	Non-Operational	17	Non-Operational	92	Operational
Mission Bay Park Headquarters, right	Peristaltic	33	Non-Operational	0	Non-Operational	94	Operational



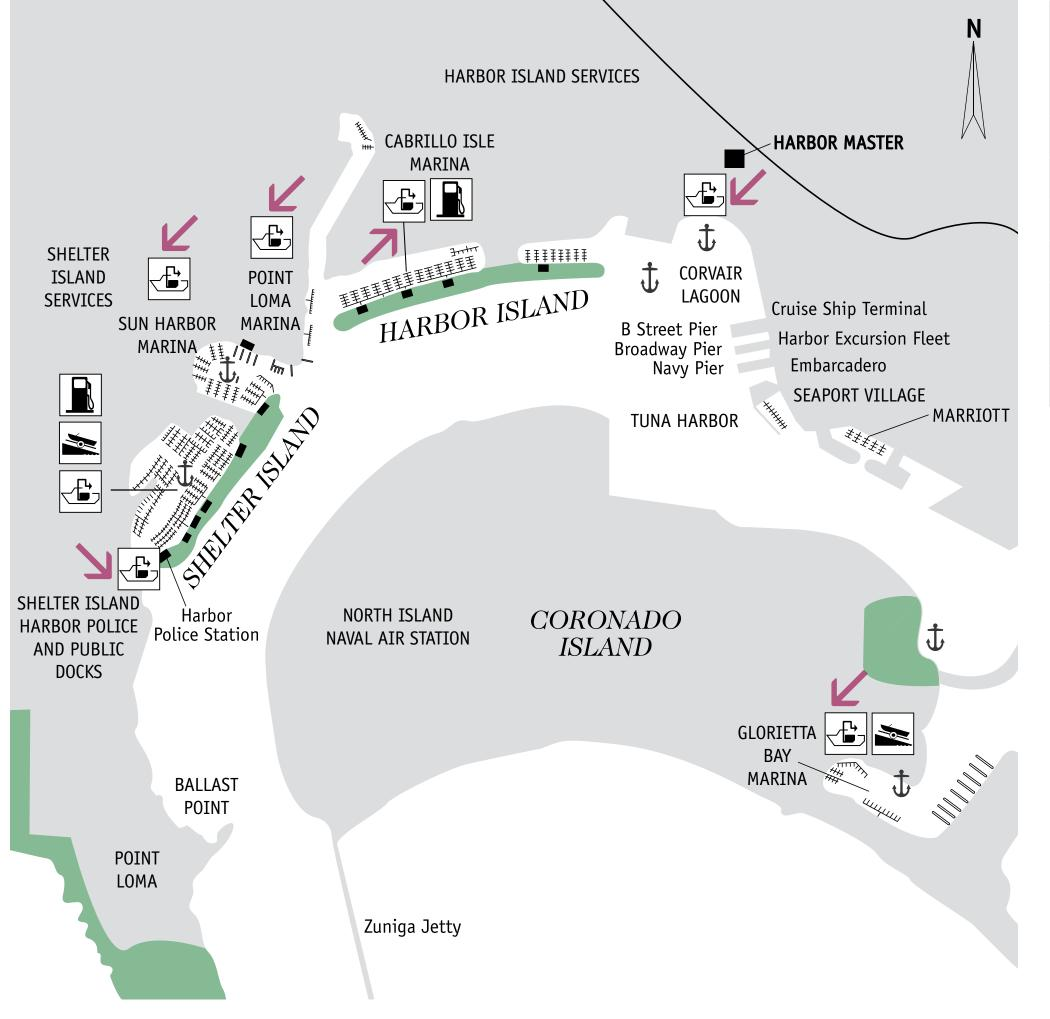
SOUTHERN CALIFORNIA NORTHERN CALIFORNIA RESOURCES INTRODUCTION EXEC SUMMARY LOS ANGELES SAN DIEGO DUMP STATIONS NORTH BAY **WEST BAY** NORTH DELTA **SOUTH DELTA DUMP STATIONS**



SAN DIEGO BAY / Shelter & Harbor Islands

SAN LUIS OBISPO SANTA BARBARA VENTURA

2023 PUMPOUT USABILITY SNAPSHOT AND OPERATIONAL STATUS



FACILITY		SPRING		SU	MMER	FALL	
	PUMP TYPE	USABILITY SNAPSHOT (%)	OPERATIONAL STATUS	USABILITY SNAPSHOT (%)	OPERATIONAL STATUS	USABILITY SNAPSHOT (%)	OPERATIONAL STATUS
Laurel St. & Harbor Dr. / airport	Peristaltic	57	Non-Operational	94	Operational	94	Operational
Shelter Island Harbor Police Dock, far	Diaphragm	-	Non-Accessible	94	Operational	97	Operational
Shelter Island Harbor Police Dock, near	Diaphragm	70	Operational	83	Operational	94	Operational
Shelter Island Public Dock, far	Peristaltic	-	Non-Accessible	94	Operational	94	Operational
Shelter Island Public Dock, near	Peristaltic	91	Operational	94	Operational	97	Operational
Sun Harbor Marina, near	Peristaltic	97	Operational	97	Operational	97	Operational
Sun Harbor Marina, far	Peristaltic	83	Operational	83	Operational	78	Operational

MONTEREY

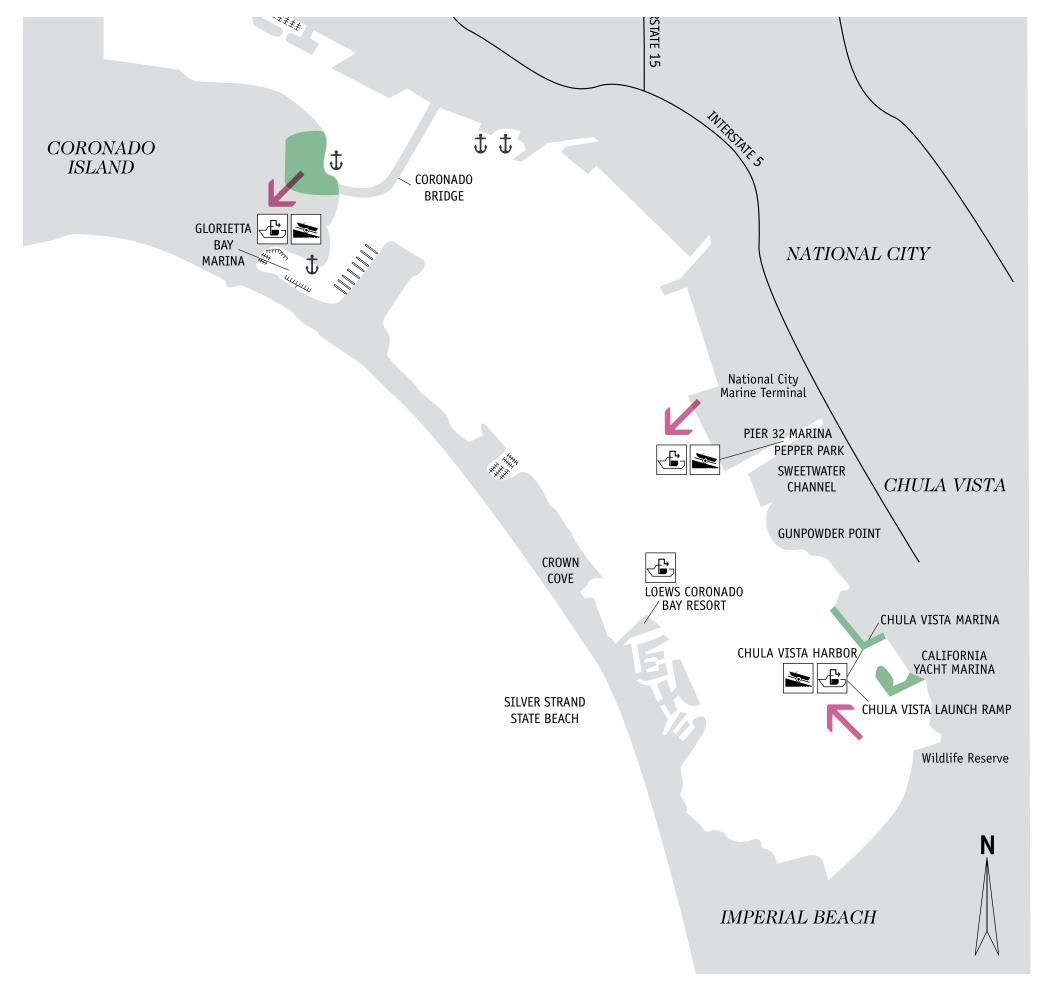


NORTHERN CALIFORNIA SOUTHERN CALIFORNIA RESOURCES INTRODUCTION EXEC SUMMARY LOS ANGELES SAN DIEGO DUMP STATIONS NORTH BAY



san diego — **SAN DIEGO BAY** / Glorietta Bay & South San Diego Bay

SAN LUIS OBISPO SANTA BARBARA VENTURA



2023 PUMPOUT USABILITY SNAPSHOT AND OPERATIONAL STATUS

NORTH DELTA

SOUTH DELTA

MONTEREY

DUMP STATIONS

WEST BAY

		SPRING		SUMMER		FALL	
FACILITY	PUMP TYPE	USABILITY SNAPSHOT (%)	OPERATIONAL STATUS	USABILITY SNAPSHOT (%)	OPERATIONAL STATUS	USABILITY SNAPSHOT (%)	OPERATIONAL STATUS
Chula Vista Launch Ramp	Peristaltic	94	Operational	75	Operational	92	Operational
Chula Vista Marina	Peristaltic	-	Non-Accessible	-	Non-Accessible	66	Operational
Glorietta Bay Marina, B dock left	Peristaltic	84	Operational	65	Operational	57	Operational
Glorietta Bay Marina, B dock right	Peristaltic	84	Operational	76	Operational	33	Non-Operational
Pepper Park Launch Ramp	Peristaltic	44	Operational	50	Operational	94	Operational




INTRODUCTION EXEC SUMMARY SOUTHERN CALIFORNIA RESOURCES

SAN DIEGO DUMP STATIONS NORTH BAY EAST BAY

SOUTHERN CALIFORNIA 2023 DUMP STATION OPERATIONAL STATUS

LOS ANGELES



SAN LUIS OBISPO SANTA BARBARA VENTURA

FACILITY	MOTOR TYPE	SPRING	SUMMER	FALL
San Luis Obispo Morro Bay, Tidelands Park	Peristaltic	Operational	Operational	Operational
Santa Barbara Harbor, Boat Launch	Peristaltic	Operational	Operational	Operational
Santa Barbara Harbor, Marina One	Peristaltic	Operational	Operational	Non-Operational
Ventura Harbor, Ventura West Marina	Diaphragm	Operational	Operational	Operational
Huntington Harbor, Huntington Harbor Yacht Club, Fire Department	Diaphragm	Operational	Operational	Operational
Newport Harbor, Bayside Village Marina	Peristaltic	Operational	Operational	Operational
San Diego Bay — Glorietta Bay & South San Diego, Glorietta Bay Marina, B dock	Peristaltic	Operational	Operational	Operational

WEST BAY





SOUTH BAY NORTH DELTA SOUTH DELTA

MONTEREY DUMP STATIONS

NORTHERN CALIFORNIA

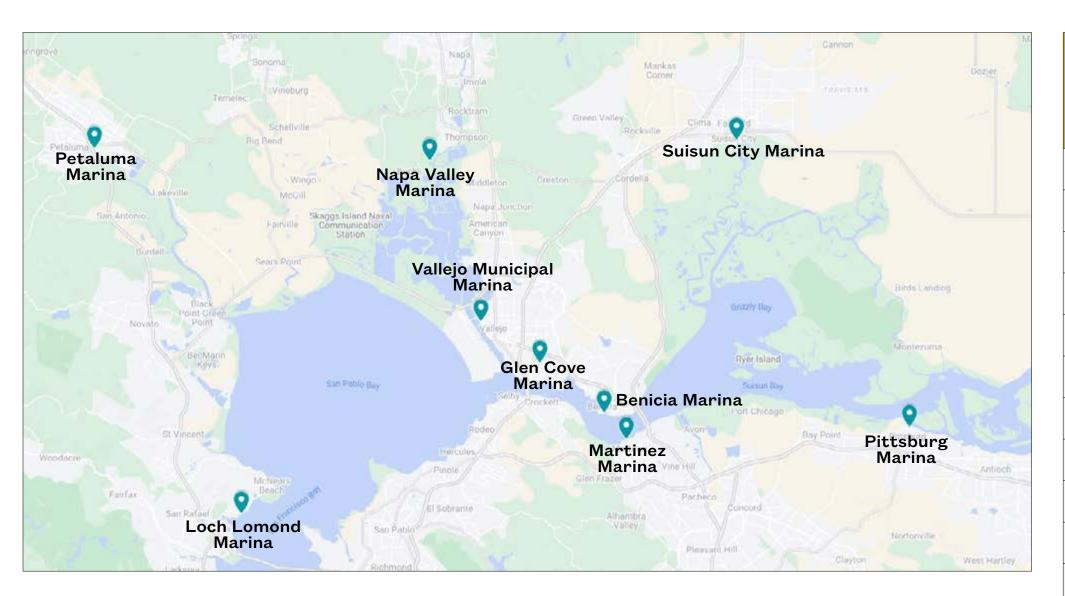
SOUTHERN CALIFORNIA
NTRODUCTION EXEC SUMMARY
RESOURCES



A sunny day view of Petaluma Marina Photo by Liz Juvera



SAN FRANCISCO — NORTH BAY



SAN LUIS OBISPO SANTA BARBARA VENTURA

LOS ANGELES



2023 PUMPOUT USABILITY SNAPSHOT AND OPERATIONAL STATUS

NORTH DELTA

SOUTH DELTA

MONTEREY

DUMP STATIONS

WEST BAY

		S	PRING	SUMMER		FALL	
FACILITY	PUMP TYPE	USABILITY SNAPSHOT (%)	OPERATIONAL STATUS	USABILITY SNAPSHOT (%)	OPERATIONAL STATUS	USABILITY SNAPSHOT (%)	OPERATIONAL STATUS
Benicia Marina	Peristaltic	56%	Operational	60%	Operational	65%	Operational
Glen Cove Marina	Peristaltic	28%	Non-operational	28%	Non-operational	83%	Operational
Loch Lomond Marina, Fuel Dock North	Peristaltic	92%	Operational	81%	Operational	75%	Operational
Loch Lomond Marina, Fuel Dock South	Peristaltic	69%	Operational	82%	Operational	83%	Operational
Martinez Marina	Peristaltic	86%	Operational	86%	Operational	-	Data unavailable
Napa Valley Marina	Diaphragm	89%	Operational	92%	Operational	92%	Operational
Petaluma Marina	Peristaltic	86%	Operational	92%	Operational	87%	Operational
Pittsburg Marina, Fuel Dock North	Peristaltic	78%	Operational	33%	Non-operational	76%	Operational
Pittsburg Marina, Fuel Dock South	Peristaltic	85%	Operational	33%	Non-operational	94%	Operational
Pittsburg Marina, Guest Dock	Peristaltic	85%	Operational	82%	Operational	60%	Operational
Suisun City Marina	Peristaltic	71%	Operational	72% Operational		65%	Operational
Vallejo Municipal Marina, Fuel Dock	Peristaltic	-	Non-accessible	97% Operational		93%	Operational
Vallejo Municipal Marina, J Dock	Peristaltic	-	Non-accessible	84%	Operational	87%	Operational

SAN DIEGO DUMP STATIONS NORTH BAY

SOUTHERN CALIFORNIA

TRODUCTION FXEC SUMMARY

SAN DIEGO DUMP STATIONS NORTH BAY

RESOURCES



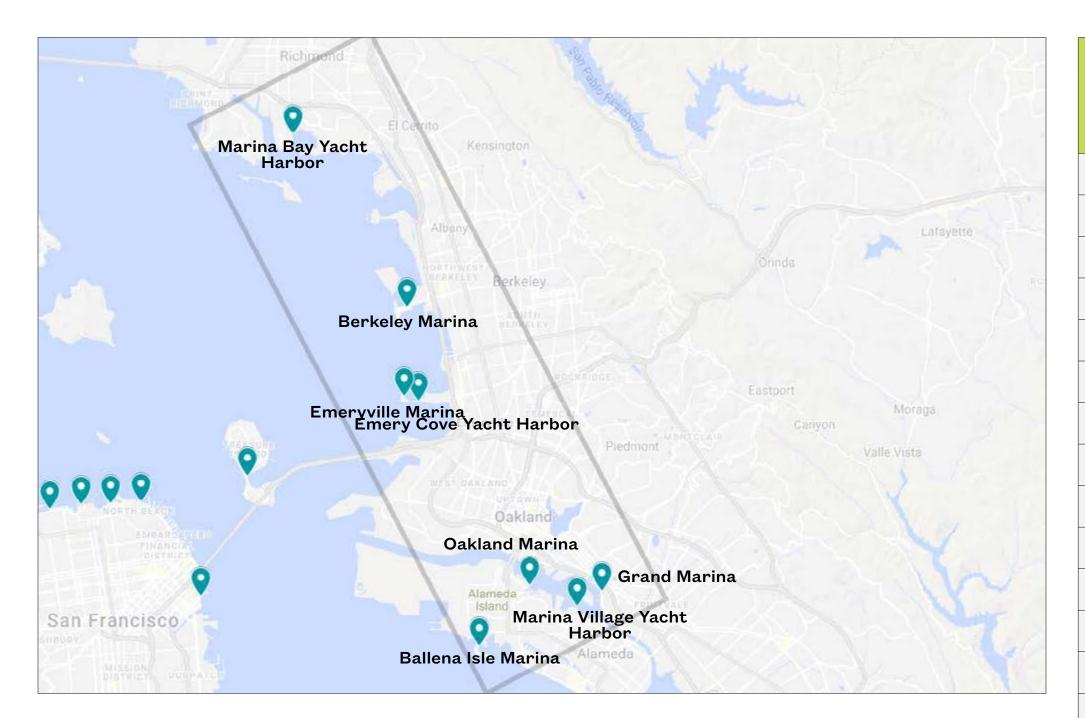
Boats berthed at Emery Cove Marina Photo by Liz Juvera

SAN LUIS OBISPO SANTA BARBARA VENTURA

SAN DIEGO DUMP STATIONS NORTH BAY

1

SAN FRANCISCO — **EAST BAY**



SAN LUIS OBISPO SANTA BARBARA VENTURA

LOS ANGELES



2023 PUMPOUT USABILITY SNAPSHOT AND OPERATIONAL STATUS

WEST BAY

SOUTH BAY NORTH DELTA

SOUTH DELTA

MONTEREY DUMP STATIONS

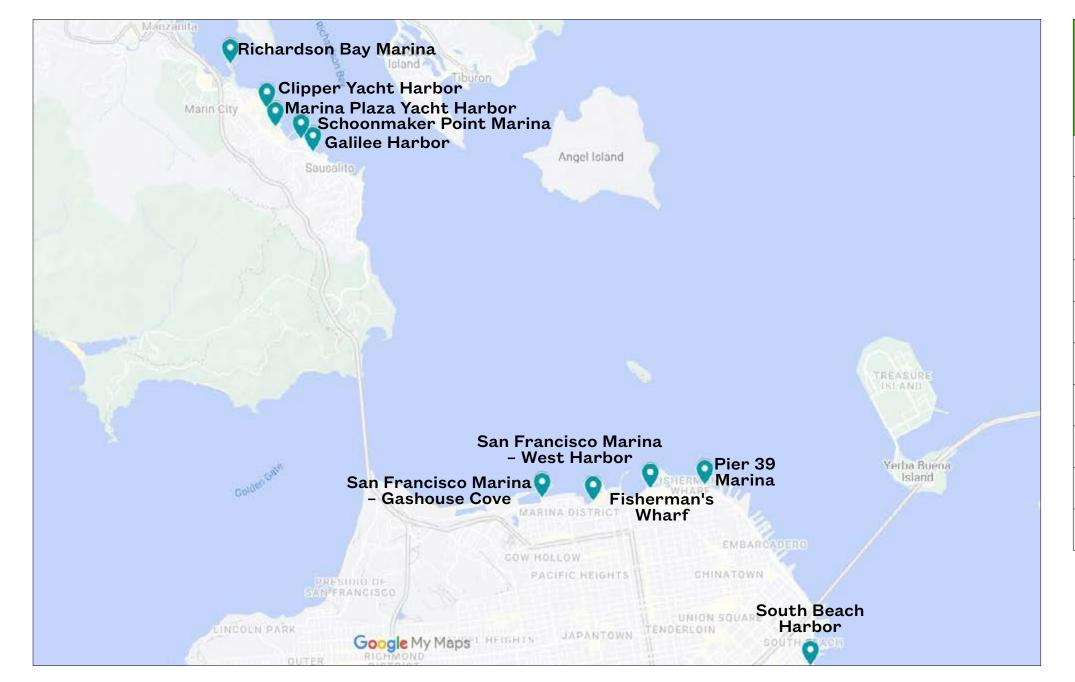
		S	PRING	SUMMER		FALL	
FACILITY	PUMP TYPE	USABILITY SNAPSHOT (%)	OPERATIONAL STATUS	USABILITY SNAPSHOT (%)	OPERATIONAL STATUS	USABILITY SNAPSHOT (%)	OPERATIONAL STATUS
Ballena Isle Marina	Peristaltic	74%	Operational	80%	Operational	80%	Operational
Berkeley Marina, G Dock	Peristaltic	50%	Operational	45%	Operational	58%	Operational
Berkeley Marina, I Dock	Peristaltic	92%	Operational	90%	Operational	92%	Operational
Berkeley Marina, C Dock East	Peristaltic	87%	Operational	87%	Operational	87%	Operational
Berkeley Marina, C Dock West	Peristaltic	33%	Non-operational	80%	Operational	33%	Non-operational
Emery Cove Yacht Harbor, Dock A	Peristaltic	75%	Operational	83%	Operational	81%	Operational
Emery Cove Yacht Harbor, Dock S	Peristaltic	71%	Operational	65%	Operational	78%	Operational
Emeryville Marina	Peristaltic	84%	Operational	75%	Operational	88%	Operational
Grand Marina	Peristaltic	87%	Operational	87%	Operational	87%	Operational
Marina Bay Yacht Harbor, D Dock	Peristaltic	82%	Operational	82%	Operational	78%	Operational
Marina Bay Yacht Harbor, G Dock	Peristaltic	77%	Operational	78%	Operational	84%	Operational
Marina Village Yacht Harbor, Gate 8	Peristaltic	86%	Operational	92%	Operational	92%	Operational
Marina Village Yacht Harbor, Gate 10	Peristaltic	86%	Operational	89%	Operational	89%	Operational
Oakland Marina, Jack London Square	Peristaltic	33%	Non-operational	86%	Operational	86%	Operational

43



A view from Richardson Bay Marina Photo by SFEP

SAN FRANCISCO — WEST BAY



2023 PUMPOUT USABILITY SNAPSHOT AND OPERATIONAL STATUS

		S	SPRING		SUMMER		FALL	
FACILITY	PUMP TYPE	USABILITY SNAPSHOT (%)	OPERATIONAL STATUS	USABILITY SNAPSHOT (%)	OPERATIONAL STATUS	USABILITY SNAPSHOT (%)	OPERATIONAL STATUS	
Clipper Yacht Harbor	Peristaltic	97%	Operational	91%	Operational	94%	Operational	
Fisherman's Wharf	Peristaltic	17%	Non-operational	17%	Non-operational	17%	Non-operational	
Galilee Harbor	Diaphragm	86%	Operational	83%	Operational	81%	Operational	
Marina Plaza Harbor	Peristaltic	81%	Operational	88%	88% Operational		Operational	
Pier 39 Marina	Peristaltic	92%	Operational	-	Non-accessible	92%	Non-accessible	
Richardson Bay Marina	Peristaltic	33%	Non-operational	94%	Operational	90%	Operational	
San Francisco Marina - Gashouse Cove	Peristaltic	93%	Operational	33%	Non-operational	33%	Non-accessible	
San Francisco Marina - West Harbor	Peristaltic	94%	Operational	94% Operational		94%	Operational	
Schoonmaker Point Marina	Peristaltic	90%	Operational	88% Operational		85%	Operational	
South Beach Yacht Harbor	Peristaltic	96%	Operational	93% Operational		84%	Operational	





Boats berthed at Westpoint Harbor Photo by SFEP

2023 PUMPOUT USABILITY SNAPSHOT AND OPERATIONAL STATUS

	DAVIS TRACT MULFORD GARDENS
Daly City Brisbar	Brisbane Marina San Lorenz
South Sar Francisco	
Pacifica San Bruno	MT:E
Mi	Coyote Point Marina
LINDA MAR	Burlingame Burlingame
Montara	San Mateo Foster City
Moss Beach	Highlands-Baywood Park Belmont Westpoint Harbor Bair Island
Pillar Point Marin	San Carlos
Miramar	Port of Redwood City Redwood City
Half Moon Bay	Emerald Hills Atherton Menlo Park

SAN FRANCISCO — **SOUTH BAY**

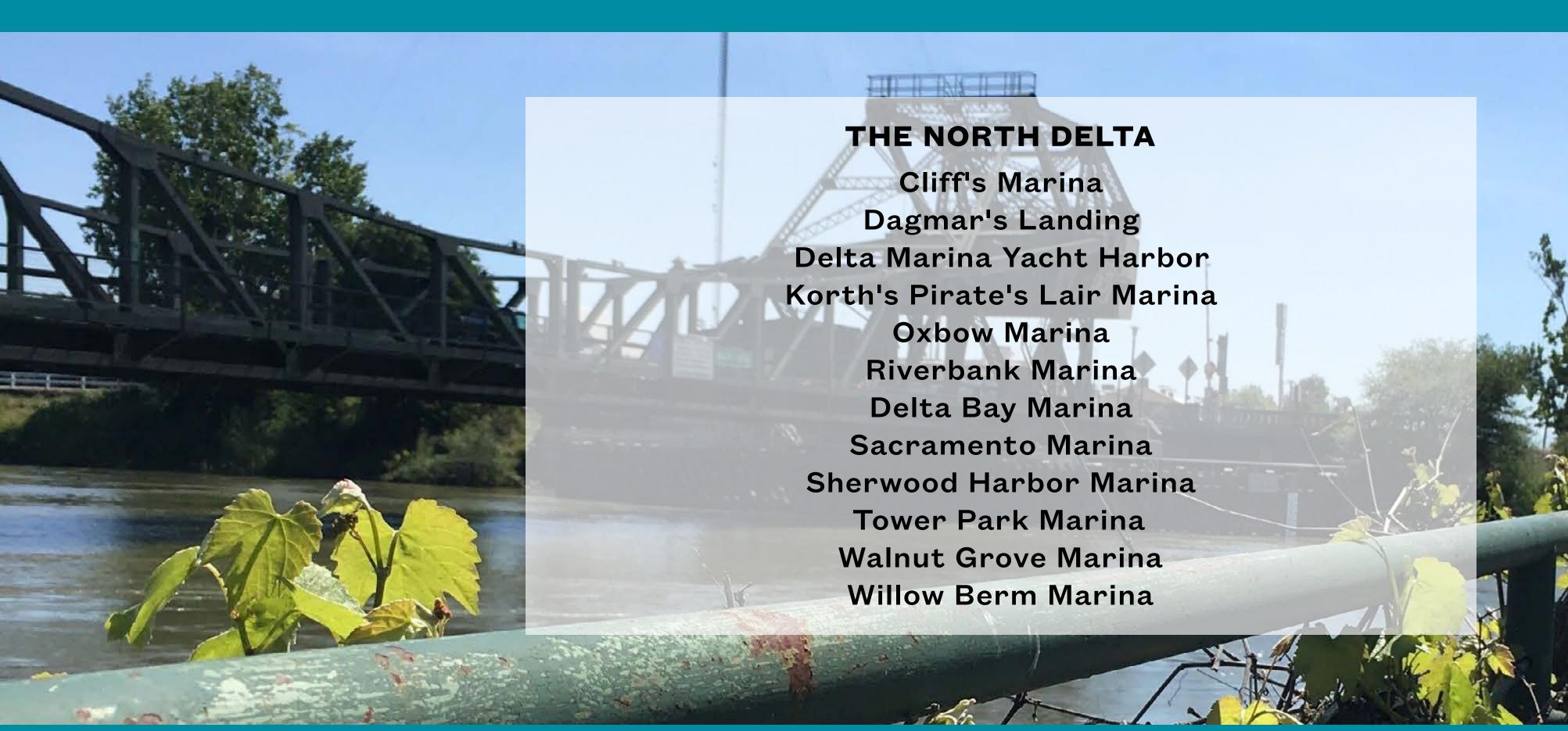
		SPRING		SUMMER		FALL	
FACILITY	PUMP TYPE	USABILITY SNAPSHOT (%)	OPERATIONAL STATUS	USABILITY SNAPSHOT (%)	OPERATIONAL STATUS	USABILITY SNAPSHOT (%)	OPERATIONAL STATUS
Brisbane Marina	Peristaltic	88%	Operational	90%	Operational	91%	Operational
Coyote Point Marina	Peristaltic	-	Non-accessible	84%	Operational	84%	Operational
Oyster Point Marina	Vacuum	61%	Operational	-	Data Unavailable	62%	Operational
Pillar Point Marina	Peristaltic	94%	Operational	94%	Operational	94%	Operational
Port of Redwood City	Peristaltic	94%	Operational	94%	Operational	92%	Operational
Westpoint Harbor	Peristaltic	48%	Operational	61%	Operational	68%	Operational



SOUTHERN CALIFORNIA

TRODUCTION EXEC SUMMARY

SAN LUIS OBISPO SANTA BARBARA VENTURA LOS ANGELES ORANGE SAN DIEGO DUMP STATIONS NORTH BAY EAST BAY WEST BAY SOUTH BAY NORTH DELTA SOUTH DELTA MONTEREY DUMP STATIONS





NORTH DELTA

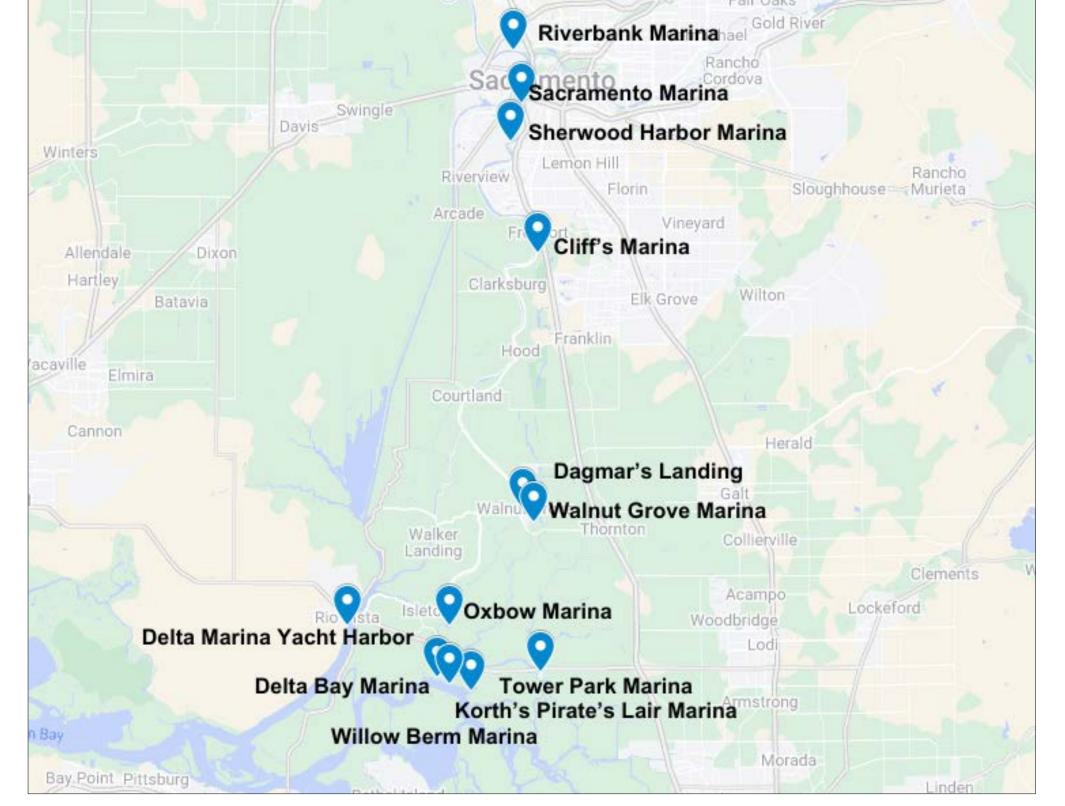
SOUTH DELTA

MONTEREY DUMP STATIONS

SACRAMENTO-SAN JOAQUIN RIVER DELTA — NORTH DELTA

SAN LUIS OBISPO SANTA BARBARA VENTURA

LOS ANGELES



2023 PUMPOUT USABILITY SNAPSHOT AND STATUS

WEST BAY

		S	PRING	SUMMER		FALL	
FACILITY	PUMP TYPE	USABILITY SNAPSHOT (%)	OPERATIONAL STATUS	USABILITY SNAPSHOT (%)	OPERATIONAL STATUS	USABILITY SNAPSHOT (%)	OPERATIONAL STATUS
Cliff's Marina	Diaphragm	68%	Operational	71%	Operational	65%	Operational
Dagmar's Landing	Diaphragm	86%	Operational	92%	Operational	83%	Operational
Delta Bay Marina	Peristaltic	84%	Operational	81%	Operational	-	Non-accessible
Delta Marina Yacht Harbor	Peristaltic	33%	Non-operational	33%	Non-operational	33%	Non-operational
Korth's Pirate's Lair Marina	Peristaltic	89%	Operational	78%	Operational	87%	Operational
Oxbow Marina	Peristaltic	86%	Operational	85%	Operational	82%	Operational
Riverbank Marina	Peristaltic	86%	Operational	89%	Operational	86%	Operational
Sacramento Marina	Peristaltic	94%	Operational	94%	Operational	86%	Operational
Sherwood Harbor Marina	Peristaltic	97%	Operational	93%	Operational	94%	Operational
Tower Park Marina	Peristaltic	55%	Operational	63%	Operational	64%	Operational
Walnut Grove Marina	Peristaltic	78%	Operational	83%	Operational	69%	Operational
Willow Berm Marina, Fuel Dock North	Vacuum	78%	Operational	81%	Operational	75%	Operational
Willow Berm Marina, Fuel Dock South	Vacuum	87%	Operational	85%	Operational	75%	Operational


SOUTH BAY





THE SOUTH DELTA

Discovery Bay Yacht Harbor
Driftwood Marina
Eddo's Harbor
King Island Resort
Lauritzen Yacht Harbor
Paradise Point Marina
River Point Landing
Stockton Downtown Marina
Stockton Yacht Club
Sugar Barge Resort
Tiki Lagoon Resort
Village West Marina



An empty boat ramp alongside houses on a levee in the Delta Photo by Natasha Dunn

WEST BAY

SAN DIEGO DUMP STATIONS NORTH BAY

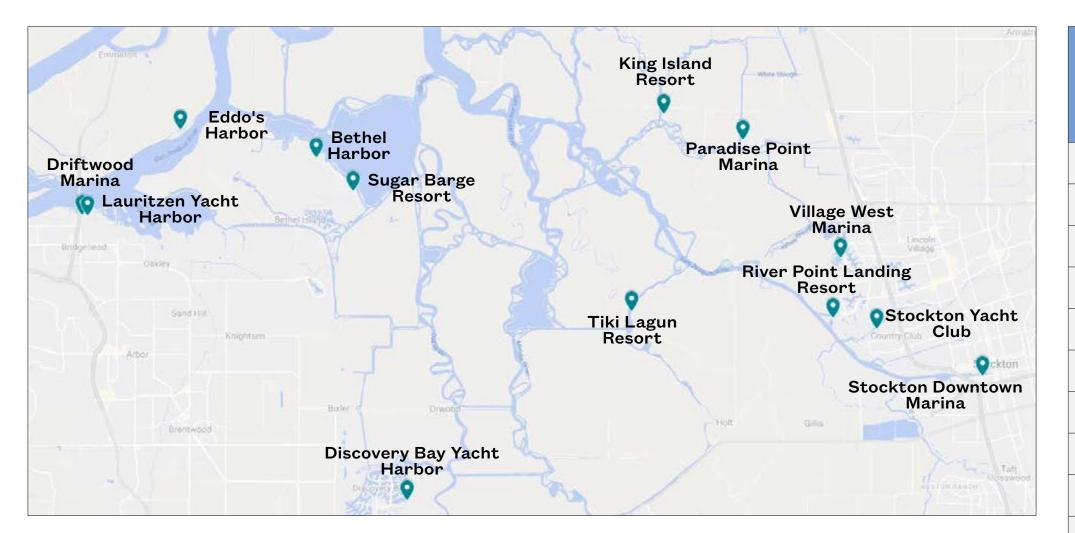
SOUTH DELTA

MONTEREY DUMP STATIONS

SACRAMENTO-SAN JOAQUIN RIVER DELTA — **SOUTH DELTA**

SAN LUIS OBISPO SANTA BARBARA VENTURA

INTRODUCTION EXEC SUMMARY



LOS ANGELES



2023 PUMPOUT USABILITY SNAPSHOT AND STATUS

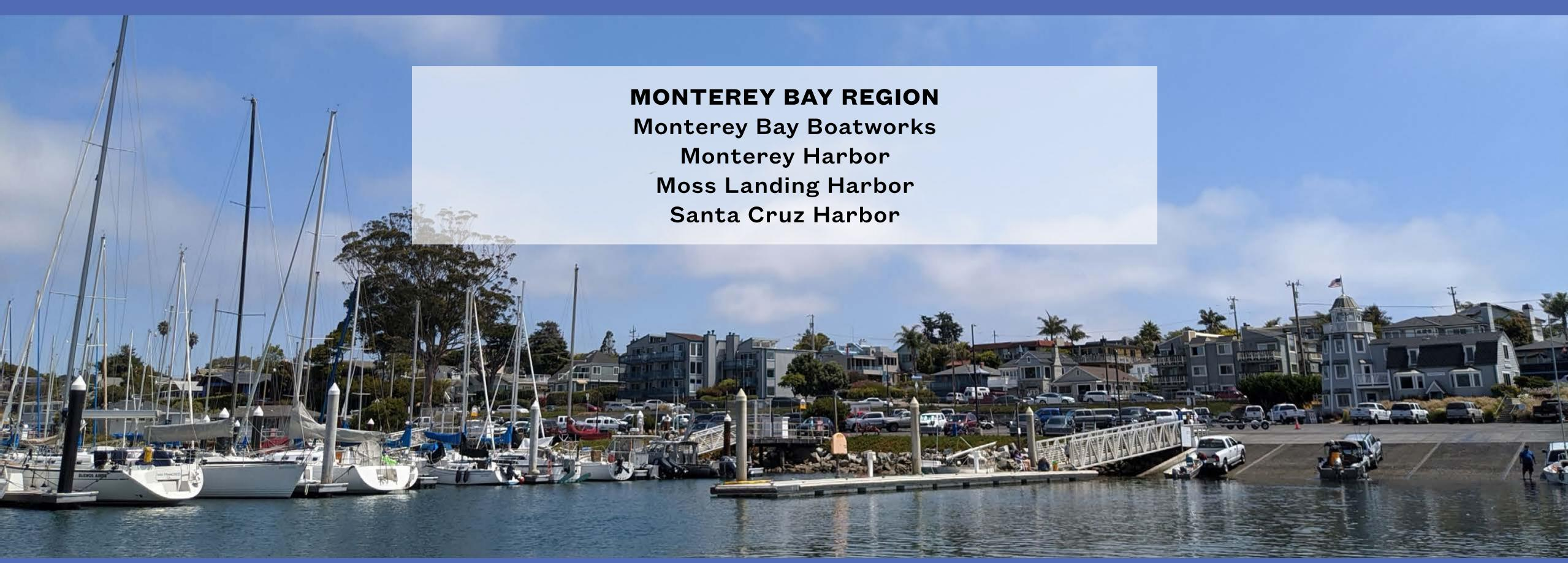
		S	PRING	SUMMER		FALL	
FACILITY	PUMP TYPE	USABILITY SNAPSHOT (%)	OPERATIONAL STATUS	USABILITY SNAPSHOT (%)	OPERATIONAL STATUS	USABILITY SNAPSHOT (%)	OPERATIONAL STATUS
Bethel Harbor, Service Dock East	Peristaltic	81%	Operational	81%	Operational	81%	Operational
Bethel Harbor, Service Dock West	Peristaltic	84%	Operational	84%	Operational	82%	Operational
Discovery Bay Yacht Harbor	Diaphragm	69%	Operational	69%	Operational	56%	Non-operational
Driftwood Marina	Peristaltic	100%	Operational	97%	Operational	98%	Operational
Eddo's Harbor	Diaphragm	76%	Operational	83%	Operational	79%	Operational
King Island Resort	Peristaltic	0	Non-operational	0	Non-operational	0	Non-operational
Lauritzen Yacht Harbor, Fuel Dock East	Peristaltic	84%	Operational	72%	Operational	80%	Operational
Lauritzen Yacht Harbor, Fuel Dock West	Peristaltic	85%	Operational	79%	Operational	80%	Operational
River Point Landing	Vacuum	75%	Operational	75%	Non-accessible	76%	Operational
Stockton Downtown Marina	Peristaltic	22%	Non-operational	93%	Operational	49%	Non-operational
Stockton Yacht Club	Peristaltic	77%	Operational	89%	Operational	66%	Non-operational
Sugar Barge Resort	Diaphragm	84%	Operational	33% Non-operational		50%	Non-operational
Tiki Lagoon Resort	Vacuum	28%	Non-operational	28% Non-operational		28%	Non-operational
Village West Marina	Peristaltic	94%	Operational	84%	Operational	84%	Operational

SOUTH BAY NORTH DELTA

SOUTHERN CALIFORNIA

RODUCTION EXEC SUMMARY
SAN LUIS OBISPO SANTA BARBARA VENTURA LOS ANGELES ORANGE SAN DIEGO DUMP STATIONS NORTH BAY EAST BAY WEST BAY SOUTH BAY NORTH DELTA SOUTH DELTA MONTEREY DUMP STATIONS

RESOURCES



A busy boat ramp at the Santa Cruz Harbor Photo by Liz Juvera

INTRODUCTION EXEC SUMMARY SOUTHERN CALIFORNIA

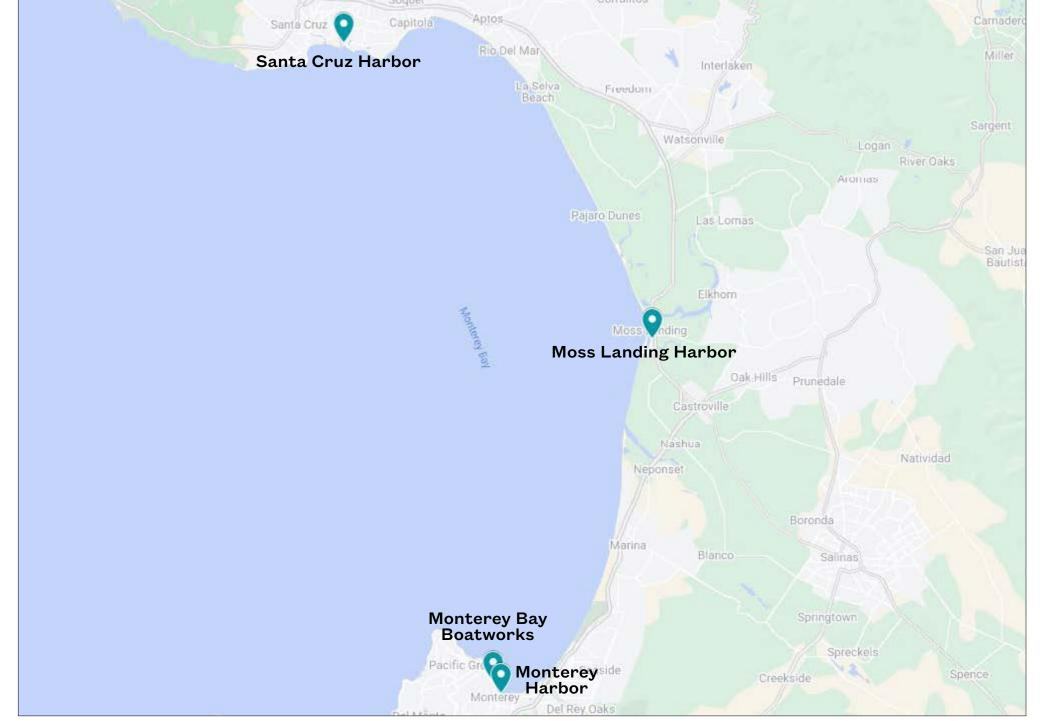
SAN DIEGO DUMP STATIONS NORTH BAY



RESOURCES

1

MONTEREY BAY — MONTEREY PENINSULA AND SANTA CRUZ HARBOR



SAN LUIS OBISPO SANTA BARBARA VENTURA

LOS ANGELES

2023 PUMPOUT USABILITY SNAPSHOT AND STATUS

WEST BAY

		SPRING		SUMMER		FALL	
FACILITY	PUMP TYPE	USABILITY SNAPSHOT (%)	OPERATIONAL STATUS	USABILITY SNAPSHOT (%)	OPERATIONAL STATUS	USABILITY SNAPSHOT (%)	OPERATIONAL STATUS
Monterey Bay Boatworks	Peristaltic	94%	Operational	33%	Non-operational	17%	Non-operational
Monterey Harbor	Peristaltic	92%	Operational	92%	Operational	92%	Operational
Moss Landing Harbor	Peristaltic	60%	Operational	62%	Operational	78%	Operational
Santa Cruz Harbor	Peristaltic	92%	Operational	94%	Operational	89%	Operational

NORTH DELTA

SOUTH DELTA



SOUTHERN CALIFORNIA
INTRODUCTION EXEC SUMMARY RESOURCES

SAN DIEGO DUMP STATIONS NORTH BAY

NORTHERN CALIFORNIA 2023 DUMP STATION OPERATIONAL STATUS

LOS ANGELES



SAN LUIS OBISPO SANTA BARBARA VENTURA

FACILITY	MOTOR TYPE	SPRING	SUMMER	FALL
Brisbane Marina	Peristaltic	Operational	Operational	Operational
Loch Lomand Marina	Peristaltic	Operational	Operational	Operational
Moss Landing	Peristaltic	Operational	Operational	Operational
Oyster Point	Unknown	Operational	Operational	Operational
Pillar Point	Peristaltic	Non-Operational	Non-Operational	No data available
Riverbank Marina	Peristaltic	Non-Operational	Non-Operational	Non-Operational
Stockton Downtown Marina	Peristaltic	Operational	Operational	Non-Operational
Sugar Barge Marina	Peristaltic	Non-Operational	Non-Operational	Non-Operational

WEST BAY





SOUTH DELTA

SOUTH BAY NORTH DELTA

SOUTHERN CALIFORNIA

INTRODUCTION EXEC SUMMARY

SAN LUIS OBISPO SANTA BARBARA VENTURA LOS ANGELES ORANGE SAN DIEGO DUMP STATIONS NORTH BAY EAST BAY WEST BAY SOUTH BAY NORTH DELTA SOUTH DELTA MONTEREY DUMP STATIONS



RESOURCES

CALIFORNIA STATE PARKS DIVISION OF BOATING AND WATERWAYS

www.dbw.ca.gov

SAN FRANCISCO ESTUARY PARTNERSHIP

www.sfestuary.org/boating

THE BAY FOUNDATION

https://www.santamonicabay.org/what-we-do/projects/clean-boating

PUMPOUT NAV APP

iOS

https://itunes.apple.com/us/app/pumpout-nav-marina-pumpout-finder/id1148752109?mt=8

Android

https://play.google.com/store/apps/details?id=com.ecom.cleanvessel&hl=en

MOBILE PUMPOUT COMPANIES

https://dbw.parks.ca.gov/mobileservices