

BUCYRU'S
CORPORATION LIMIT

H
HOSPITALITY

CRAWFORD COUNTY
4-H CLUBS
Welcome You

BIRTHPLACE
OF
HARRY L. MARTIN
RECIPIENT
CONGRESSIONAL MEDAL OF HONOR
BATTLE OF IWO JIMA
USMC MARCH 26, 1945

UNITED
METHODIST
CHURCH
WOODLAWN,
1675 HOPLBY AVE.

THRU TRUCKS
USE STATE ROUTE

HEALTHY COMMUNITIES
HEALTHY YOUTH
CRAWFORD COUNTY

OHIO
CRAWFORD COUNTY

Eliminators
Car Club
WELCOMES YOU
TO THE Streets of
Bucyrus

WELCOME
BUCYRU'S
Redm

HOME OF
SARAH MENIZE
STATE CHAMPION
2004
DIVISION II
BOOM TRACK
BUCYRU'S HIGH SCHOOL

THIS IS A
BUCYRU'S

OTCO Water Distribution Systems Workshop

Tuesday, December 9, 2014

(DIY) Do It Yourself GIS Part II:

OTCO-B12173-OM (1.00 hrs)



John Ernsberger, City of Bucyrus

Eric Honaker, City of Bucyrus

BUCYRUS

CORPORATION LIMIT

City of Bucyrus



Welcome to Bucyrus, Ohio



The small city in the middle of everywhere.

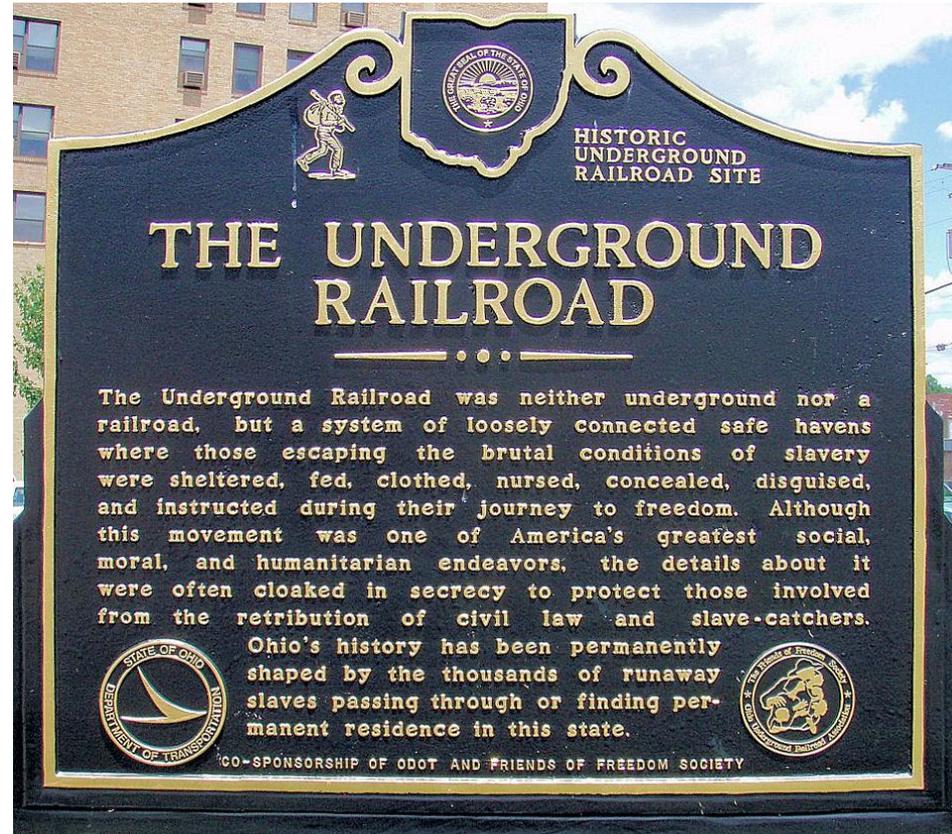
Date of Incorporation as a City February 21, 1833

Form of Government Mayor-Council

Population according to 2010 Census 12,362

Area 7.49 Sq. Miles

Bucyrus is a city in the U.S. state of Ohio and the county seat of Crawford County, located in northern Ohio approximately 28 miles west of Mansfield. The population was 12,362 at the 2010 census.



City Utilities

Miles of Water Mains 81.9

Miles of Sanitary Sewers 81

Miles of Storm Sewers 23.7

Number of Customers

- Water 5500

- Sewer 5500

- Sanitation 4925



CITY OF BUCYRUS

WATER

DISTRIBUTION

2037

MARION RD.

and the Pole Barn

7









WATER DEPT
SERVICE - GARAGE

SECURITY BY
SONITROL





City of Bucyrus





WATER DISTRIBUTION SYSTEM
BUCYRUS, OHIO

EUGENE ROCKWELL

R. L. KOONS

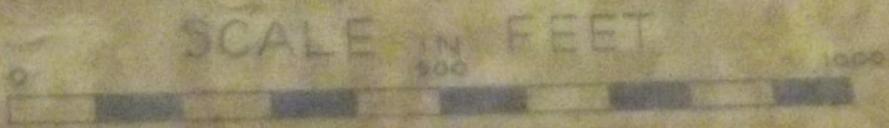
W. H. WILSON

SUPERINTENDENT


MAYOR

SERVICE DIRECTOR

MARCH 1965

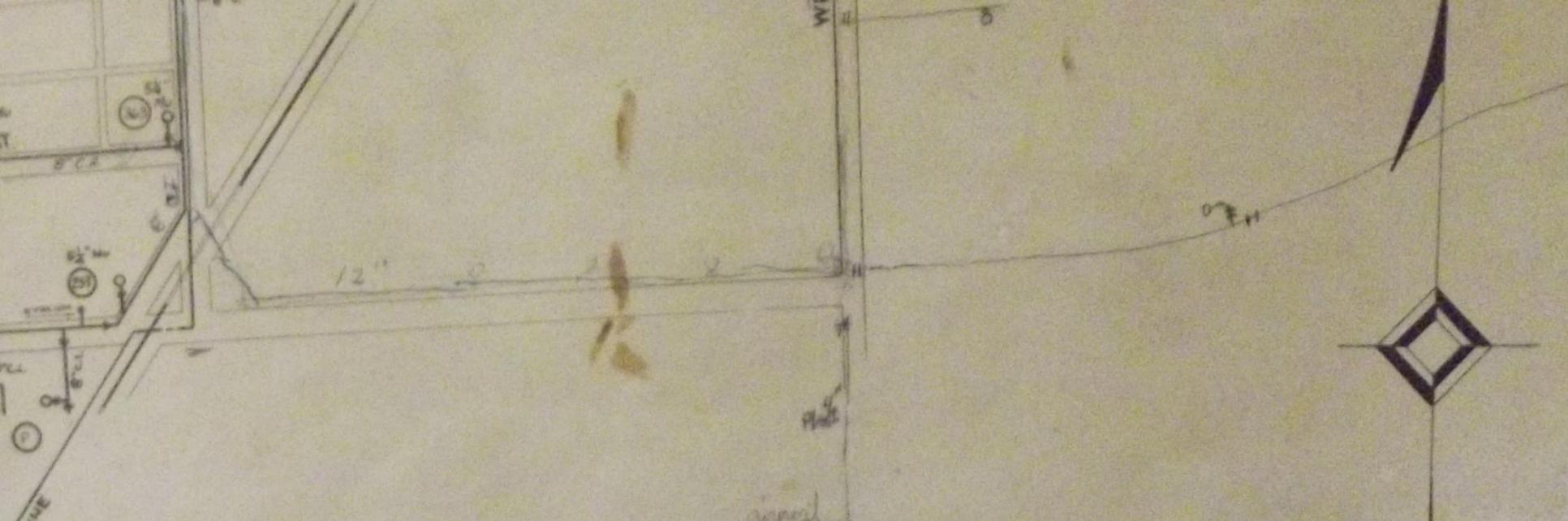


COMPILED AND DRAWN
BY
ALBERT F. RAULIN
CITY ENGINEER



City of Bucyrus

Utility
Dept.




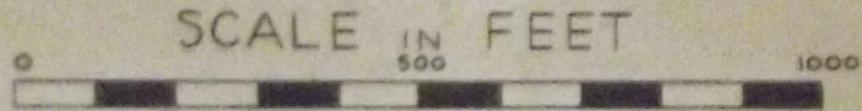
WATER DISTRIBUTION SYSTEM BUCYRUS, OHIO

EUGENE ROCKWELL
CLARE A. SHARROCK
DON KERR

SUPERINTENDENT
MAYOR
SERVICE DIRECTOR

MARCH 1965
Rev. AUGUST 1969






COMPILED AND DRAWN
BY
ALBERT F. RAULIN
CITY ENGINEER



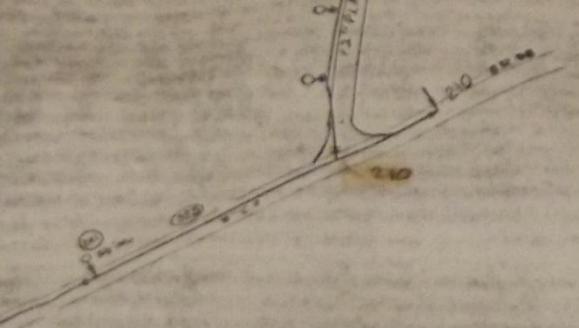
WASTE DISPOSAL SYSTEM
CITY OF CINCINNATI





City of Bucyrus





WATER DISTRIBUTION SYSTEM CITY OF BUCYRUS, OHIO

REVISED FEBRUARY, 1991




WOOLPERT
CONSULTANTS
409 East Monument Avenue
Dayton, Ohio 45402-1226

1" = 400'

1/2" = 100'



WATER DISTRIBUTION SYSTEM
CITY OF BUCYRUS, OHIO
REVISED FEBRUARY, 1991







LANGE DIETZ



STETZER WYANDOT

STETZER WYANDOT

STETZER WYANDOT

STETZER WYANDOT

STETZER WYANDOT

PAUL STETZER

STETZER WYANDOT

STETZER WYANDOT

ADDR 623 E. Rensselaer

TYPE OF MAIN C.A.

SIZE 6"

MEASUREMENTS

38' of 3/4" copper
Main sets 2'6" behind north curb at
622 E. Rensselaer

OTHER ADDRESS'S THIS APPLIES TO

MISC INFORMATION

622 E. Rensselaer disconnected on customer side

DONE BY SH JW JE BL

DATE 7-24-07

*15' NORTH EDGE OF ROAD

*3' SOUTH E&W SIDEWALK

*4' SOUTH E&W SIDEWALK

*3' SOUTH E&W SIDEWALK

*1 1/2' of 3/4 copper ON 8 CA"

*1' of 3/4 copper ON 8" CA"

*1' of 3/4 copper ON 8" CA"

986	1407 E SOUTHERN AVE	*0' WEST N&S SIDEWALK	*1' SOUTH
987	1411 E SOUTHERN AVE	*0' WEST N&S SIDEWALK	*2' SOUTH
988	1417 E SOUTHERN AVE	*0' WEST E&S SIDEWALK	*2' SOUTH
989	1421 E SOUTHERN AVE	*3' EAST N&S SIDEWALK	*2' SOUTH
990	1427 E SOUTHERN AVE	*4' EAST N&S SIDEWALK	*2' SOUTH
991	1431 E SOUTHERN AVE	*6' EAST WS OF DRIVE	*1' S E&V
992	1519 E SOUTHERN AVE	*18' WEST ES OF HOUSE	*5' SOUTH
993	1629 E SOUTHERN AVE	*16' EAST OF NW CORNER	*5' SOUTH
994	1635 E SOUTHERN AVE	*IN LINE WITH NE CORNER	*10'6" SOUTH
995	1655 E SOUTHERN AVE		
996	1650 E SOUTHERN AVE	*8' NORTH ROAD EDGE	*35' OF
997	1630 E SOUTHERN AVE	*25' E OF NE CORNER OF 1629 1' S OF BERM	*
998	145 E SOUTHERN AVE	*32' EAST OF WS OF HOUSE	*4' SOUTH
999	217 E SOUTHERN AVE	*2' EAST OF WS OF HOUSE	*6' SOUTH
1000	218 E SOUTHERN AVE	*14' WEST OF ES OF HOUSE	*4' NORTH
1001	339 E SOUTHERN AVE	*5' SOUTH SIDE OF HOUSE-IN EAST PART OF NS SIDEWALK	*OFF
1002			
1003	413 E SOUTHERN AVE	*3' EAST OF WS OF HOUSE	*5' SOUTH
1004	423 E SOUTHERN AVE	*5' EAST OF WS OF HOUSE	*4' SOUTH
1005	425 E SOUTHERN AVE	*13' WEST OF ES OF HOUSE	*4' SOUTH
1006	427 E SOUTHERN AVE	*13' WEST OF ES OF HOUSE	*4' SOUTH
1007	429 E SOUTHERN AVE	*7' EAST OF ES OF HOUSE	*3' SOUTH
1008	433 E SOUTHERN AVE	*3' EAST OF WS OF HOUSE	*3' SOUTH

1411	E SOUTHERN AVE	*0' WEST N&S SIDEWALK	*2' SOU
1417	E SOUTHERN AVE	*0' WEST E&S SIDEWALK	*2' SO
1421	E SOUTHERN AVE	*3' EAST N&S SIDEWALK	*2' SO
1427	E SOUTHERN AVE	*4' EAST N&S SIDEWALK	*2' SO
1431	E SOUTHERN AVE	*6' EAST WS OF DRIVE	*1' S E
1519	E SOUTHERN AVE	*18' WEST ES OF HOUSE	*5' SO
1629	E SOUTHERN AVE	*16' EAST OF NW CORNER	*5' SO
1635	E SOUTHERN AVE	*IN LINE WITH NE CORNER	*10' B
1655	E SOUTHERN AVE		
1650	E SOUTHERN AVE	*8' NORTH ROAD EDGE	*35'
1630	E SOUTHERN AVE	*25' E OF NE CORNER OF 1629 1' S OF BERM	*
145	E SOUTHERN AVE	*32' EAST OF WS OF HOUSE	*4' S
217	E SOUTHERN AVE	*2' EAST OF WS OF HOUSE	*6'
218	E SOUTHERN AVE	*14' WEST OF ES OF HOUSE	*4'
339	E SOUTHERN AVE	*5' SOUTH SIDE OF HOUSE-IN EAST PART OF NS SIDEWALK	*0'
413	E SOUTHERN AVE	*3' EAST OF WS OF HOUSE	*5'
423	E SOUTHERN AVE	*5' EAST OF WS OF HOUSE	*4'
425	E SOUTHERN AVE	*13' WEST OF ES OF HOUSE	
427	E SOUTHERN AVE	*13' WEST OF ES OF HOUSE	
429	E SOUTHERN AVE	*7' EAST OF ES OF HOUSE	
433	E SOUTHERN AVE	*3' EAST OF WS OF HOUSE	

SOUTH E&W SIDEWALK	*4' of 3/4 copper ON 8" CA"
SOUTH E&W SIDEWALK	*3 1/2' of 3/4 copper ON 8" CA"
SOUTH E&W SIDEWALK	*4' of 3/4 copper ON 8" CA"
SOUTH E&W SIDEWALK	
SOUTH E&W SIDEWALK	*2' of 3/4 copper ON 8" CA"
SOUTH E&W SIDEWALK	*3' of 3/4 copper ON 8" CA"
SOUTH E&W SIDEWALK	*3' OF 3/4 COPPER ON 8" CA"
E&W SIDEWALK IN DRIVE	*9' of 3/4 copper ON 8" CA"
OUTH OF CURB	7' of 3/4 copper"
OUTH OF CURB	*12' OF 3/4 COPPER"
OUTH OF CURB"	
2 COPPER-RECYCLING CENTER"	*43' OF 1 COPPER ON 8" CA"
OUTH OF CURB	*17' W OF N-S SIDEWALK
OUTH OF CURB	
OUTH OF CURB	
SOUTHERN AVE	
OUTH OF CURB	*3' OF 3/4 COPPER ON 8" CA"
OUTH OF CURB	
OUTH OF CURB	
OUTH OF CURB"	
OUTH OF CURB	
OUTH OF CURB	

STREET	LOCATION	MEASUREMENTS	MEASUREMENTS 2
NORTON WAY	NORTON WAY & EAST ST	12" VALVE GOING NORTH IS 11' WEST 14 1/2' SOUTH OF HYD #86	
NORTON WAY	NORTON WAY & EAST ST	12" VALVE GOING EAST IS 7 1/2' WEST 14 1/2' SOUTH OF HYD #86	
NORTON WAY	NORTON WAY & EAST ST	12" VALVE GOING WEST IS 11' WEST 18 1/2' SOUTH OF HYD #86	
NORTON WAY	NORTON WAY & EAST ST	12" VALVE GOING SOUTH IS 7 1/2' WEST 18 1/2' SOUTH OF HYD #86	
NORTON WAY	NORTON WAY & EAST ST	6" DEPRESSION VALVE IS 71' WEST 14' SOUTH OF HYD #86. THIS VALVE CHANGERS DIRECTION WITH READING 6" GOING EAST 3' WEST AND 18' SOUTH OF HYD	
NORTON WAY	NORTON WAY AT HOUSE #440		
NORTON WAY	NORTON WAY & GEORGE		
NORTON WAY	NORTON WAY EAST OF MARY ST EXTENSION	6" VALVE 28' SOUTH 87' WEST OF HYD	
NORTON WAY	NORTON WAY WEST OF MARY ST EXTENSION	6" VALVE 29' SOUTH AND 516' EAST OF HYD 12' NORTH & 4' WEST POLE 1' NORTH SOUTH CURB	
NORTON WAY	NORTON WAY DEAD END	7" SOUTH OF HYDRANT	
NORTON WAY	NORTON WAY 440	6" CONSTRUCTION CROSSOVER AT 440 NORTON WAY (THIS VALVE IN OFF POSITION)	WEST OF HYDRANT 11' SOUTH OF HYDRANT
NORTON WAY	NORTON WAY 440	12" MAIN LINE VALVE GOING EAST 78' WEST OF HYD 9' SOUTH OF HYD	
NORTON WAY	NORTON WAY 440	WATCH VALVE 8' SOUTH OF HYD	
OKKRIDGE	OKKRIDGE AT HYD #402	6" VALVE GOING WEST 8' SOUTH AND 20' WEST OF HYD	
OKKRIDGE	OKKRIDGE AT HYD #402	HYD VALVE 26" SOUTH OF HYD	
OKKRIDGE	OKKRIDGE & EDGEWOOD	END OF 6" PIPE GOING WEST 62' WEST OF 6" VALVE GOING WEST	
OKKRIDGE	OKKRIDGE & EDGEWOOD	6" GOING NORTH 456' NORTH AND 436' EAST OF CENTER OF MANHOLE. SOUTHWEST CORNER	
OKKRIDGE	OKKRIDGE 1485	MANHOLE IN TREE LAWN OF 1485 OKKRIDGE. EAST SIDE OF HOUSE	
OKKRIDGE	OKKRIDGE & EDGEWOOD	6" GOING EAST 33' NORTH & 53' EAST OF CENTER OF MANHOLE ON SOUTHWEST CORNER	
OKKRIDGE	OKKRIDGE & EDGEWOOD	6" GOING WEST 33' NORTH & 59' EAST OF CENTER	
OKKRIDGE	OKKRIDGE & FAUSTINA	6" GOING SOUTH 8' SOUTH & 15' WEST OF HYD	

STREET	LOCATION	MEASUREMENTS	MEASUREMENTS 2
NORTON WAY	NORTON WAY & EAST ST	12" VALVE GOING NORTH IS 11' WEST 14 1/2' SOUTH OF HYD #56	
NORTON WAY	NORTON WAY & EAST ST	12" VALVE GOING EAST IS 7 1/2' WEST 14 1/2' SOUTH OF HYD #56	
NORTON WAY	NORTON WAY & EAST ST	12" VALVE GOING WEST IS 11' WEST 18 1/2' SOUTH OF HYD #56	
NORTON WAY	NORTON WAY & EAST ST	12" VALVE GOING SOUTH IS 7 1/2' WEST 18 1/2' SOUTH OF HYD #56	
NORTON WAY	NORTON WAY AT HOUSE #440	6" Crossover VALVE IS 71' WEST 14' SOUTH OF HYD #56. THIS VALVE CONNECTS OLD LINE WITH NEW LINE	
NORTON WAY	NORTON WAY & GEORGE	6" GOING EAST 3' WEST AND 18' SOUTH OF HYD	
NORTON WAY	NORTON WAY EAST OF MARY ST EXTENSION	6" VALVE 25' SOUTH, 57' WEST OF HYD	
NORTON WAY	NORTON WAY WEST OF MARY ST EXTENSION	6" VALVE, 29' SOUTH AND 318' EAST OF HYD 12' NORTH & 4' WEST POLE, 1' NORTH SOUTH CURB	
NORTON WAY	NORTON WAY DEAD END	2' SOUTH OF HYDRANT	
NORTON WAY	NORTON WAY 440	6" CONSTRUCTION CROSSOVER AT 440 NORTON WAY (THIS VALVE IN OFF POSITION)	WEST OF HYDRANT 11' SOUTH OF HYDRANT
NORTON WAY	NORTON WAY 440	12" MAIN LINE VALVE GOING EAST 78' WEST OF HYD 9' SOUTH OF HYD	
NORTON WAY	NORTON WAY 440	WATCH VALVE 8' SOUTH OF HYD	
OAKRIDGE	OAKRIDGE AT HYD #402	6" VALVE GOING WEST 5' SOUTH AND 2'6" WEST OF HYD	
OAKRIDGE	OAKRIDGE AT HYD #402	HYD VALVE 2'6" SOUTH OF HYD	
OAKRIDGE	OAKRIDGE & EDGEWOOD	END OF 6" PIPE GOING WEST 62' WEST OF 6" VALVE GOING WEST	
OAKRIDGE	OAKRIDGE & EDGEWOOD	6" GOING NORTH, 45'6" NORTH AND 43'6" EAST OF CENTER OF MANHOLE SOUTHWEST CORNER	
OAKRIDGE	OAKRIDGE 1485	MANHOLE IN TREE LAWN OF 1485 OAKRIDGE, EAST SIDE OF HOUSE	
OAKRIDGE	OAKRIDGE & EDGEWOOD	6" GOING EAST 33' NORTH & 53' EAST OF CENTER OF MANHOLE ON SOUTHWEST CORNER	
OAKRIDGE	OAKRIDGE & EDGEWOOD	6" GOING WEST, 33' NORTH & 39' EAST OF CENTER	
OAKWOOD	OAKWOOD & FAUSTINA	6" GOING SOUTH 5' SOUTH & 15' WEST OF HYD	

NORTON WAY	NORTON WAY 440	12" MAIN SOUTH C
NORTON WAY	NORTON WAY 440	WATCH V
OAKRIDGE	OAKRIDGE AT HYD #402	6" VALVE HYD
OAKRIDGE	OAKRIDGE AT HYD #402	HYD VAL
OAKRIDGE	OAKRIDGE & EDGEWOOD	END OF GOING
OAKRIDGE	OAKRIDGE & EDGEWOOD	6" GOIN CENTE
OAKRIDGE	OAKRIDGE 1485	MANHO SIDE C
OAKRIDGE	OAKRIDGE & EDGEWOOD	6" GOI MANH
OAKRIDGE	OAKRIDGE & EDGEWOOD	6" GO
OAKWOOD	OAKWOOD & FAUSTINA	6" GO

(THIS VALVE IN OFF POSITION)	SOUTH OF HYDRANT
12" MAIN LINE VALVE GOING EAST 78' WEST OF HYD 9' SOUTH OF HYD	
WATCH VALVE 8' SOUTH OF HYD	
6" VALVE GOING WEST 5' SOUTH AND 2'6" WEST OF HYD	
HYD VALVE 2'6" SOUTH OF HYD	
END OF 6" PIPE GOING WEST 62' WEST OF 6" VALVE GOING WEST	
6" GOING NORTH, 45'6" NORTH AND 43'6" EAST OF CENTER OF MANHOLE SOUTHWEST CORNER	
MANHOLE IN TREE LAWN OF 1485 OAKRIDGE, EAST SIDE OF HOUSE	
6" GOING EAST 33' NORTH & 53' EAST OF CENTER OF MANHOLE ON SOUTHWEST CORNER	
6" GOING WEST, 33' NORTH & 39' EAST OF CENTER	
6" GOING SOUTH 5' SOUTH & 15' WEST OF HYD	

STREET	LOCATION	MEASUREMENT
NORTON WAY ^{OK}	NORTON WAY & EAST ST	12" VALVE GOING NORTH IS 11' HYD #56
NORTON WAY ^{OK}	NORTON WAY & EAST ST	12" VALVE GOING EAST IS 7 1/2' OF HYD #56
NORTON WAY ^{OK}	NORTON WAY & EAST ST	12" VALVE GOING WEST IS 11' HYD #56
NORTON WAY ^{OK}	NORTON WAY & EAST ST	12" VALVE GOING SOUTH IS 7' OF HYD #56
NORTON WAY	NORTON WAY AT HOUSE #440	6" CROSSOVER VALVE IS 71' #58. THIS VALVE CONNECTS
NORTON WAY	NORTON WAY & GEORGE	6" GOING EAST 3' WEST AND
NORTON WAY	NORTON WAY EAST OF MARY ST EXTENSION	6" VALVE 25' SOUTH, 57' WE
	NORTON WAY WEST OF MARY ST	6" VALVE, 29' SOUTH AND 3

MEASUREMENTS	MEASUREMENTS 2
12" VALVE GOING NORTH IS 11' WEST 14 1/2' SOUTH OF HYD #56	
12" VALVE GOING EAST IS 7 1/2' WEST 14 1/2' SOUTH OF HYD #56	
12" VALVE GOING WEST IS 11' WEST 18 1/2' SOUTH OF HYD #56	
12" VALVE GOING SOUTH IS 7 1/2' WEST 18 1/2' SOUTH OF HYD #56	
6" CROSSOVER VALVE IS 71' WEST 14' SOUTH OF HYD #58. THIS VALVE CONNECTS OLD LINE WITH NEW LINE.	
6" GOING EAST 3' WEST AND 18' SOUTH OF HYD	
6" VALVE 25' SOUTH, 57' WEST OF HYD	
6" VALVE, 29' SOUTH AND 318' EAST OF HYD 12' NORTH 4' WEST POLE, 1' NORTH SOUTH CURB	
SOUTH OF HYDRANT	81'

VE GOING SOUTH IS 7 1/2' WEST 18 1/2' SOUTH #56	
SOVER VALVE IS 71' WEST 14' SOUTH OF HYD S VALVE CONNECTS OLD LINE WITH NEW LINE. EAST 3' WEST AND 18' SOUTH OF HYD	
25' SOUTH, 57' WEST OF HYD	
29' SOUTH AND 318' EAST OF HYD 12' NORTH POLE, 1' NORTH SOUTH CURB	
OF HYDRANT	
DUCTION CROSSOVER AT 440 NORTON WAY (E IN OFF POSITION)	081' WEST OF HYDRANT 11' SOUTH OF HYDRANT
E VALVE GOING EAST 78' WEST OF HYD 9' YD	
VE 8' SOUTH OF HYD	
NG WEST 5' SOUTH AND 2'6" WEST OF	
6" SOUTH OF HYD	
E GOING WEST 62' WEST OF 6" VALVE	
RTH, 45'6" NORTH AND 43'6" EAST OF ANHOLE SOUTHWEST CORNER	

STREET		WATER MAP INDEX		STREET		MAP #	
ADAMS DR				FAIR ST		17,19,29	
ALLEN AVE	26			FAIR ST		19,20	
ANN ST	26			FAIRGROUNDS RD		18,20,30	
ARCH DR	7			FAIRMEADOW DR		25	
ARROWHEAD DR	28			FAIRVIEW AVE		25,27	
AUMILLER PARK DR	21,22			FARMVIEW DR		25	
AURORA ST	13,15			FAUSTINA AVE		19,29	
AUTO AVE	19			FISHER ST		17	
BARBERA ANN DR	18			FLINT AVE		21	
BEAL AVE	21			FOREST HILLS CT		7	
BEVERLY DR	27,28,31,32			FRANKLIN CT		6	
BLAND AVE	9,11			FRANKLIN ST		6	
BLICKE ST	5,6			FREDA DR		12	
BRADBURY CT	8			FREMONT ST		5	
BRENTWOOD ST	25			GAIUS ST		8	
BRUCE AVE	15,21,22,25			GALEN ST		14	
BRYANT AVE	26			GARNET CT		7	
CATHERINE ST	19,20			GAY ST		16	
E CENTER ST	17			GEORGE ST		17	
E CENTER ST	16,19			GRACE ST		14	
E CHARLES ST	15			GRANDVIEW DR		31,32	
E CHARLES ST	14,17			GROVE AVE		16,26	
W CHARLES ST	14			GULLING DR		2,4	
CHARLOTTE ST	26,29			HALL AVE		17	
CHERRY LN	16			HARRIS AVE		19,29	
CLARK ST	14,16			HAYES AVE		18	
CLAY ST	19,29			HERITAGE CR		28	
CLELAND ST	6,11			HIGH ST		6,8	
CLINTON ST	8			N HIGHLAND AVE		17	
COLONIAL DR	28			S HIGHLAND AVE		17,19,29	
CRAWFORD ST	7,13			HILL ST		7,8	
CRESCENT CT	26			HILLCREST DR		25	
CROSSROADS BLVD	1,4			HOLMES CT		1,3	
CRYSTAL CRESCENT	30,32			HOME CIRCLE DR		26,28	
CULLEN AVE	29,30			HOPLEY AVE		19,29,30,32	
CULLEN CT	29,30			HOWARD AVE		7	
DEAN ST	6			HULL AVE		17	
DUDLEY ST	6,9			INEZ ST		18	
DUNDEE TR	30			IONA DR		12	
DUNLOE CT	30			IRON ST		17	
DUNN AVE	6			E IRVING ST		6	
EARL ST	6			W IRVING ST		5,6	
N EAST ST	17			ISAAC BEAL RD		29,31	
S EAST ST				JACKSON ST		29	
EDGEWOOD DR	17,19,26			JAMES ST		7,14	
ELM ST	30,32			JEFFERSON ST		29	
ELOISE DR	6			JOAN DR		26	
EMERSON ST	18			JOHN ST		29	
EAST END WAY	6			JONES ST		17,19	
ETHEL ST	11,17			JUMP ST		7,14	
EUCLID AVE	17						
	16						

STREET		WATER MAP INDEX	
STREET	MAP #	STREET	MAP #
ADAMS DR	28	FAILOR ST	17,19,29
ALLEN AVE	26	FAIR ST	19,20
ANN ST	7	FAIRGROUNDS RD	18,20,30
ARCH DR	28	FAIRMEADOW DR	25
ARROWHEAD DR	21,22	FAIRVIEW AVE	25,27
AUMILLER PARK DR	13,15	FARMVIEW DR	25
AURORA ST	19	FAUSTINA AVE	19,29
AUTO AVE	18	FISHER ST	17
BARBERA ANN DR	21	FLINT AVE	21
BEAL AVE	27,28,31,32	FOREST HILLS CT	7
BEVERLY DR	9,11	FRANKLIN CT	6
BLAND AVE	5,6	FRANKLIN ST	6
BLICKE ST	8	FREDA DR	12
BRADBURY CT	25	FREMONT ST	5
BRENTWOOD ST	15,21,22,25	GAIUS ST	8
BRUCE AVE	26	GALEN ST	14
BRYANT AVE	19,20	GARNET CT	7
CATHERINE ST	17	GAY ST	16
E CENTER ST	16,19	GEORGE ST	17
W CENTER ST	16	GEORGE ST	17

