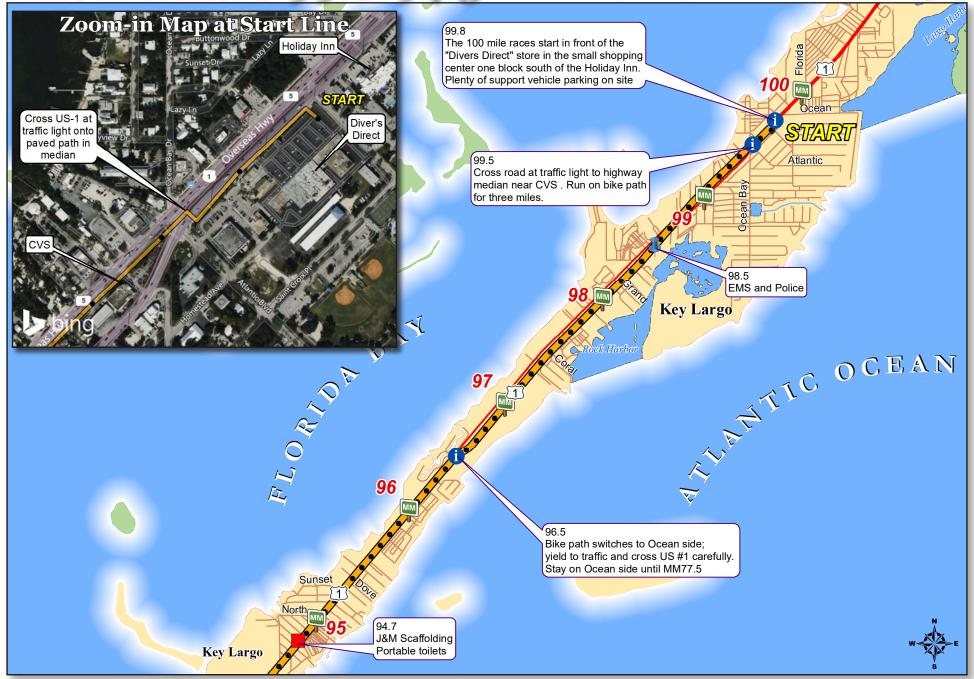


Mile Markers 99.8-94.5

(100) Race Mile 0-5.3



(100) Race Mile 5.3-10.6 Mile Markers 94.5-88.2 AN RAY Tavernier Oleander 91.6 92.0 "Mariner's Hospital", Bay side "Circle K" in median 91.5 "McDonald's", Bay side A COCEAN Plantation 91.0 Bridge over Tavernier Creek; on far side, begin running on Ocean Service Road (old Overseas Highway). Remain on old highway to MM86.5 90.1 Islamorada Timing station at Village of Islands Coral Shores High School. Portable toilets. No turns. Stay on service road.

Mile Markers 88.2-80.9 (100) Race Mile 10.6-18.9 A BAY "Islamarada Founders Park" on Bay side (bathrooms) **Everglades National Park** Islamorada Village of Islands After bridge, run on service road, Ocean side, past "Hog Heaven Saloon". DO NOT enter property. Stay on service road to end at highway, approximately 1.2 miles. You will pass behind "Theater of the Sea" property. At "Treasure Village Montessori School" and "Puerto Vallarta Mexican Restaurant" move to Overseas Highway shoulder. Cross Whale Harbor Channel bridge Stay on Ocean side. onto Upper Matecumbe Kev. Remain on main road - not service road. Next four miles is the main Islamorada Cross Snake Creek draw bridge commercial/retail area **Upper Matecumbe Key** OCEAN OCEAN 83.0 84.3 Publix Back onto Overseas Highway shoulder. Stay on Ocean side past "Postcard Inn Resort" and onto 81.5 Whale Harbor Channel bridge. "World Wide Sportsman" and "Islamorada Fish Company" (big parking lot), Bay side. Outside bathrooms in "Islamorada Fish Company" building. 'Wendy's", Ocean side 81.6 "Mobile Station", Bay side; Note "Hurricane Monument" on Ocean side



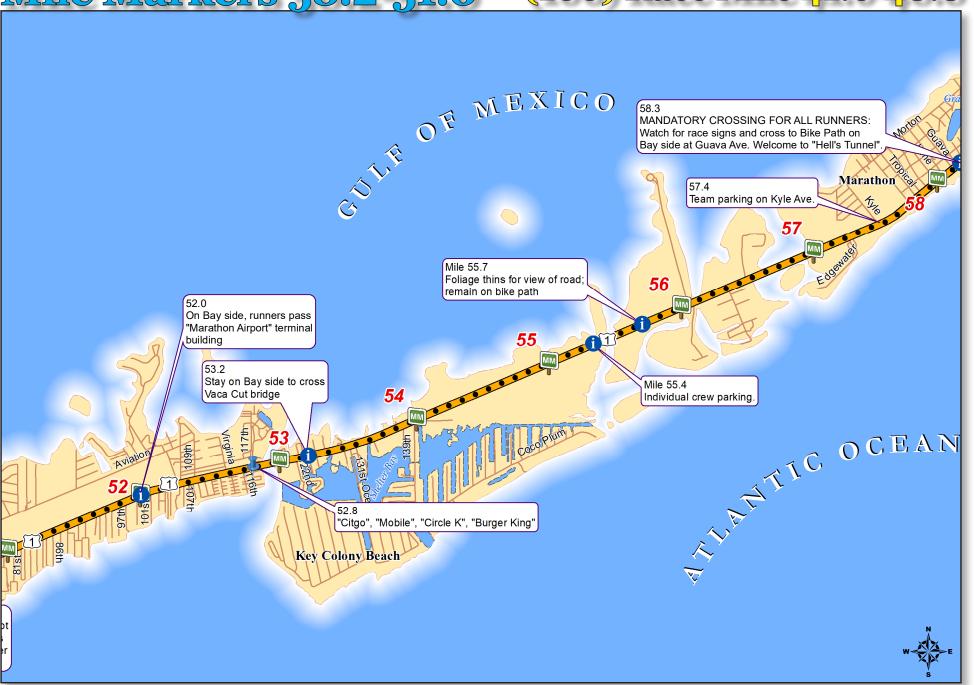
Mile Markers 80.9-73.1 (100) Race Mile 18.9-26.7 80.2 Long drive-through on bay side with picnic tables. RIORIDA BAY Everglades **National Park** 79.8 At "Bud 'n Mary's Marina" cross Tea Table Relief bridge and Tea Table Channel bridge; think TURQUOISE! MANDATORY crossing to Bay side Note: Sidewalk on both sides of road, 1/4-mile past turn to Robbie's Marina. but stay on Ocean side Stay on bay side next 4 miles. Cross Indian Key Channel; stay Ocean side Lower Matecumbe Key Cross Lignumvitae Channel bridge onto Lower Matacumbe Key. TLANTIC OCEAN Islamorada Village of Islands **75** Timing station immediately past Shady Cove Ave. Portable toilets.

RIO A BATA Mile Markers 73.1-65.5 OF MEXICO Use Channel Two Pedestrian bridge onto Craig Key. To the state of th Continue on Ocean side sidewalk; Mile 68.1 begin town of Layton Kwik Stop, Food store, bathrooms Julider. OCEAN Long Key State Recreation Area 67.4 Bike path tends to flood in this area. If flooded, detour temporarily to road shoulder

Mile Markers 65.5-58.2 (100) Race Mile 34.3-41.6

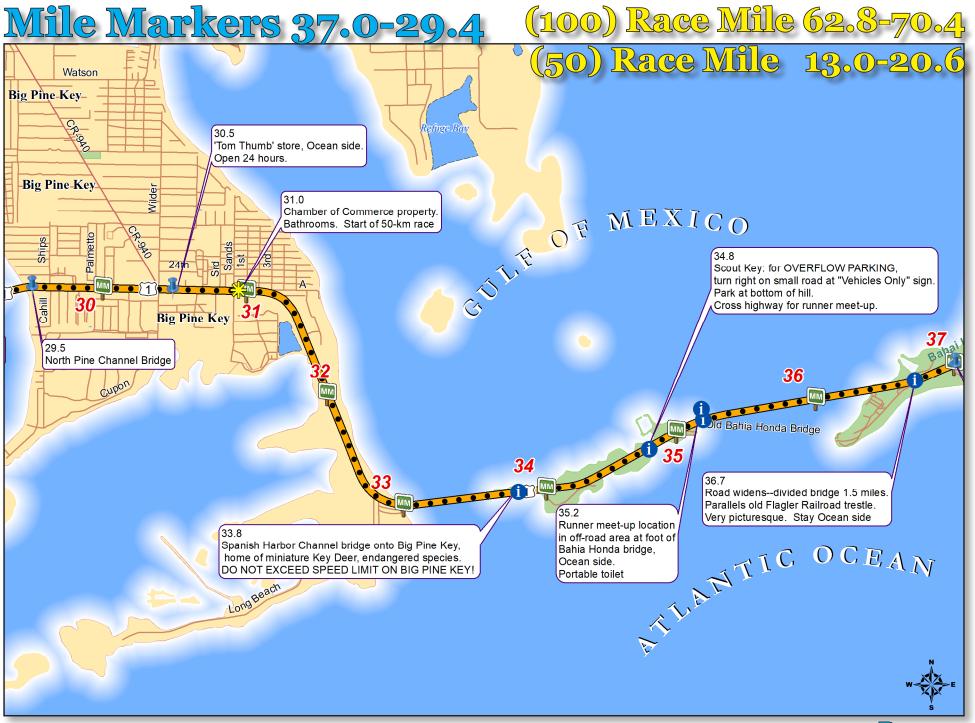


Mile Markers 58.2-51.0 (100) Race Mile 41.6-48.8



Mile Markers 51.0-44.2 Race Mile 48. COLLE OF MEXICO 50.1 Timing station at Marathon Garden Club, Traffic light at just past Sombrero Beach Rd. light. Sombrero Beach Rd. Bathrooms inside. Continue on Bay side sidewalk. 47.1 50-mile race start location. Staffed water stop for 50M 49.9 runners only after race start. 52nd Street, Bayside. 46.8 50M packet pick-up in vehicles only at Seven Mile Bridge starts. Crew St. Columbia Church vehicles prohibited from stopping on bridge. No relay team hand-offs Winn Dixie parking lot allowed on bridge. Note: old parallel ALL 50-mile vehicles span does NOT go through. Run Publix MUST park here for on main roadway only. the race start. Old Sevenmile Bridge 46 Marathon Marathor Knights Key Blvd 100 mile (ONLY) team and individual support vehicles park at Isla Bella Marketplace on Knights Key Blvd., located past the entrance to Isla Bella Resort". ATLANTIC OCEAN

Mile Markers 44.2-37.0 (100) Race Mile 54 GULE OF MEXICO 42 43 41 41 TIC OCEAN Portable toilet. CONTINUE RUNNING ON OCEAN SIDE UNTIL MM 6.1 39.6 Little Duck/Missouri Channel bridge. Stay Ocean side. 39.3 Ohio Missouri Channel bridge. Stay Ocean side Ohio Bahia Honda Channel bridge. Stav Ocean side. 37.0 Bahia Honda State Park, Ocean side. DO NOT STOP NEAR PARK ENTRANCE. This is NOT a meet-up location.

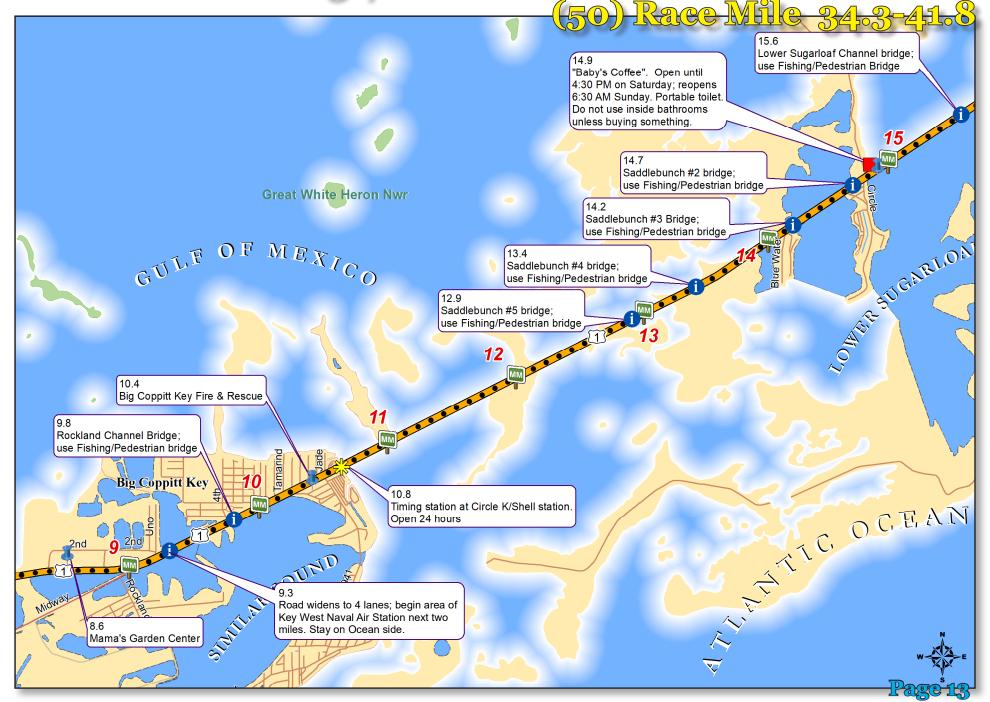


Mile Markers 29.4-22.7 Little **Big Pine Key** Torch Key Looe Key Tiki Bar on Ocean side. South Pine Channel Bridge Shell station open until 10:00pm. Summerland 23.7 Boondocks restaurant on Bay side (4a has bathrooms in bar area. Key Kemp Channel bridge onto 28 Cudjoe Key; stay Ocean side Torch Key Channel bridge Spanish Main 26 Ramrod 27.5 24.9 Key Torch Ramrod Channel bridge Timing equipment at Circle K. Portable toilets. Additional parking next door at Summerland Dental. Runners continue on sidewalk and shoulder, Niles Channel bridge onto Summerland Ocean side. Key; stay Ocean side STLANTIC OCEAN

Mile Markers 23.7-15.7 GULE OF MENTALCO Crane Cudjoe Key Sugarloaf Kickin' Back Food Mart. No gas. Key Overflow parking across highway 20.9 on Blimp Road shoulder. Sheriff's sub-station School at Crane Blvd. 22.4 18.8 "Square Grouper Park Channel bridge; use Fishing/Pedestrian bridge Restaurant' North Harris Channel bridge Bow Channel; use Fishing/Pedestrian Bridge to cross channel, Ocean side 17.6 Harris Gap Channel bridge 17 UPPER SUGARIO ARSONIA Portable toilet, Ocean side, across from Mangrove Mama's restaurant Sugarloaf Volunteer Fire Department 939 ATLANTIC Harris Channel Bridge TE SOUND

Mile Markers 15.7-8.2

(100) Race Mile 84.1-91.6



Mile Markers 8.2-Finish

