2018-2019 CALIFORNIA FRESHWATER SPORT FISHING REGULATIONS

For Freshwater Sport Fishing in California Effective March 1, 2018 through February 28, 2019

BEST TIRE VALUE



VALUE THAT GETS BETTER BY THE MILE.

OUR PROMISE INCLUDES

PEACE OF MIND TIRE PROTECTION

- If a Tire is Damaged Beyond Repair, We'll Replace its Value.
- We Guarantee Our Work for the Life of Your Tires.
- Free Pre-Trip Safety Checks

FREE LIFETIME TIRE & MILEAGE CARE

- Flat Tire Repairs
- Tire Rotations & Rebalancing
- Tire Pressure Checks
- Brake & Alignment Checks



Doing the right thing matters.

OVER 475 STORES THROUGHOUT THE WEST!

2018-2019 CALIFORNIA FRESHWATER SPORT FISHING REGULATIONS

Contents

Unlawful Actions	
Quick Steps to Find the Correct Fishing Regulation	
Keeping Up With In-season Regulation Changes	
New Regulations for 2018	
License Information	5
License Fees	8
General Provisions and Definitions	9
Regulations for Fishing in Inland Waters	12
Fishing Methods and Gear Restrictions	12
Fishing Hours	13
Bait Regulations for Inland Waters	13
Species Regulations	
Black Bass Regulations	14
Catfish Regulations	16
Sturgeon Regulations	18
Trout, Salmon and Special Regulations	21
List of Waters with Special Fishing Regulations	25
Supplemental Regulations	43
Public Health Advisory on Fish Consumption	45

California Department of Fish and Wildlife (CDFW)

Headquarters 1416 Ninth Street, Sacramento 95814 wildlife.ca.gov/explore/contact-us

License and Revenue Branch 1740 North Market Blvd., Sacramento, CA 95834 State of California Governor Edmund G. Brown, Jr. Natural Resources Agency

Secretary John Laird Department of Fish and Wildlife Director Charlton H. Bonham

Regulations seen in **RED TEXT** are new this year.

FREE FISHING DAYS

July 7 and September 1, 2018



Alternate communication formats are available upon request. If reasonable accommodation is needed call CDFW at (916) 322-8911. The California Relay Service for the deaf or hearing-impaired can be utilized from TDD phones at (800) 735-2929.

Products or services provided by advertisers are not promoted or endorsed by the California Department of Fish and Wildlife.



General Provisions and Definitions



Black Bass Regulations



Trout, Salmon and Special Regulations

California Fish and Game Commission

Eric Sklar President - St. Helena

Jacque Hostler-Carmesin Vice President – McKinleyville

Anthony Williams Member – Huntington Beach Russell Burns Member - Napa

Peter Silva Member - Jamul

Valerie Termini Executive Director

The California Fish and Game Commission is composed of five members appointed by the Governor and confirmed by the California State Senate. The Commission sets hunting and sport fishing regulations, including seasons, bag limits, and methods and areas of take. In addition, the Commission formulates general policies for the California Department of Fish and Wildlife and regulates some types of commercial fishing. Regular meetings are held to consider proposed regulation changes and other actions under the Commission's authority. The public may make recommendations in writing before a Commission's meeting or present its proposals verbally at a meeting. The Commission's meeting dates, locations, and agendas are posted on its website at www.fgc. ca.gov. Written comments can be sent to the Commission at fgc@fgc.ca.gov or P.O. Box 944209 Sacramento, CA 94244-2090.

Cover Photo: Hanna Casares with a Green Sunfish at Martis Creek Reservoir.

CDFW CONTACT INFORMATION

HEADQUARTERS

1416 Ninth Street, Sacramento 95814 (916) 653-7664 wildlife.ca.gov/explore/contact-us

LICENSE AND REVENUE BRANCH

1740 North Market Blvd., Sacramento, CA 95834 (916) 928-5805 LRB@wildlife.ca.gov

NORTHERN REGION

Serving Del Norte, Humboldt, Lassen, Mendocino, Modoc, Shasta, Siskiyou, Tehama and Trinity counties. 601 Locust Street, Redding 96001 (530) 225-2300 askregion1@wildlife.ca.gov

Eureka Field Office

619 Second Street Eureka 95501 (707) 445-6493

NORTH CENTRAL REGION

Serving Alpine, Amador, Butte, Calaveras, Colusa, El Dorado, Glenn, Lake, Nevada, Placer, Plumas, Sacramento, San Joaquin, Sierra, Sutter, Yolo and Yuba counties. 1701 Nimbus Road, Rancho Cordova 95670 (916) 358-2900 r2info@wildlife.ca.gov

CALIFORNIA SPORT FISHING DISTRICTS



CENTRAL REGION

Serving Fresno, Kern, Kings, Madera, Mariposa, Merced, Monterey, San Benito, San Luis Obispo, Stanislaus, Tulare and Tuolumne counties. 1234 E. Shaw Avenue, Fresno 93710 (559) 243-4005 reg4sec@wildlife.ca.gov

BAY DELTA REGION

Serving Alameda, Contra Costa, Marin, Napa, Sacramento, San Mateo, Santa Clara, Santa Cruz, San Francisco, San Joaquin, Solano, Sonoma, and Yolo counties 7329 Silverado Trail, Napa 94558 (707) 944-5500 Askbdr@wildlife.ca.gov

Stockton Field Office

2109 Arch Airport Road, Suite 100 Stockton 95206 (209) 234-3420

SOUTH COAST REGION

Serving Los Angeles, Orange, San Diego, Santa Barbara and Ventura counties. 3883 Ruffin Road, San Diego 92123 (858) 467-4201 askr5@wildlife.ca.gov

Los Alamitos Field Office

4665 Lampson Avenue, Suite C Los Alamitos 90720 (562) 342-7100

INLAND DESERTS REGION

Serving Imperial, Inyo, Mono, Riverside and San Bernardino counties. 3602 Inland Empire Blvd., Ste. C-220 Ontario 91764 (909) 484-0167 AskRegion6@wildlife.ca.gov Licenses are not sold at this office.

MARINE REGION

Serving the entire California coast, from border to border and three nautical miles out to sea. 20 Lower Ragsdale Drive, Ste. 100 Monterey 93940 (831) 649-2870 AskMarine@wildlife.ca.gov



Williamstown, MA | Birmingham, AL

About This Guide

This high-quality guide is offered to you by the California Department of Fish & Wildlife through its unique partnership with J.F. Griffin Publishing, LLC.

The revenue generated through ad sales significantly lowers production costs and generates savings. These savings translate into additional funds for other important agency programs.

If you have any feedback or are interested in advertising, please contact us at 413.884.1001 or at www.JFGriffin.com

Graphic Design: Jon Gulley, Dane Fay, John Corey, Evelyn Haddad, Chris Sobolowski



Ъ JFG	Regs
PUB.	eregs

This guide is also available online at eRegulations.com

GEICO® for your boat

See how much you could save on boat insurance. geico.com | 1-800-865-4846 | Local Office

Some discounts, coverages, payment plans and features are not available in all states or all GEICO companies. Boat and PWC coverages are underwritten by GEICO Marine Insurance Company, GEICO is a registered service mark of Government Employees Insurance Company. Washington, D.C. 20076; a Berkshire Hathaway Inc. subsidiary. TowBoarU.S. is the preferred towing service provider for GEICO Marine Insurance. The GEICO Gecko Image © 1999-2017. © 2017 GEICO

WHAT'S NEW FOR 2018?

American River Fishing Closure

The lower American River from Nimbus Dam downstream to the USGS gauging station cable crossing is now closed to fishing year-round to protect spawning and rearing salmon and steelhead and to improve hatchery broodstock collections through a new fish ladder in the basin. See Section 7.50(b)(5)

Leader Length Restriction

In an effort to protect salmon and steelhead in anadromous waters, regulations were adopted that restrict the distance from the terminal end of the fishing line/leader and associated weight. Anglers should reference Section 2.05 to understand the definition and exemptions associated with the use of weight along with distance restriction.

Definition of Bait

A definition of bait has been added to the regulations. See Section 1.18

Rock Creek Closure

Rock Creek in Shasta County is closed to all fishing to protect Shasta Crayfish. See Section 5.35.

Bow and Arrow Fishing

Bow and arrow fishing is now permitted for bullhead and catfish in the Delta, Big Bear Lake, and Lake Isabella. See Section 2.25.

Definition of Artificial Lure

The definition of artificial lure has been revised to clarify that no scents or flavors shall be used on lures on waters where only artificial lures with barbless hooks may be used.

HOW TO USE THIS BOOK

It is important to note the waters where you intend to fish can have further take, method, gear and closure provisions for various freshwater species. Therefore, it is each angler's responsibility to verify the regulations for all species in their chosen location(s) and water(s), prior to sport fishing in California waters.

Statewide Regulations

First familiarize yourself with the statewide regulations for General Provisions and Definitions, Fishing Methods and Gear Restrictions, Fishing Hours, and Bait Regulations listed on page 9.

General District Regulations

Next familiarize yourself with the General District Regulations on page 22 that apply to the Sport Fishing District in which you will be fishing. To determine the Sport Fishing District, use the District Definitions listed on page 21 and the state map at the end of the book.

Trout, Steelhead or Salmon?

If fishing for trout, steelhead or salmon: Consult the Alphabetical List of Waters with Special Fishing Regulations on page 25.

- If the water you intend to fish is on this list, follow the regulations as noted on these pages. If the water you are fishing is a tributary to any lake or reservoir, you must check under both the name of the stream/river and the connecting lake or reservoir.
- If the water or the connecting lake or reservoir is NOT listed in the Alphabetical List of Waters with Special Fishing Regulations, then follow the General District Regulations listed in step 2.

Bass, Sunfish, Sturgeon, or any species other than Trout, Steelhead or Salmon

If fishing for bass, sunfish, catfish, sturgeon, or any species other than trout, steelhead or salmon: Consult the Species Regulations on page 14 and locate the regulations for the species you want to pursue. Be sure to also check the water where you intend to fish as additional take, method, gear and closure provisions may apply.

If you have any further questions, please contact the local regional office serving the county where you will be fishing. A regional office listing is on page 2.

KEEPING UP WITH IN-SEASON REGULATION CHANGES

State sport fishing regulations may change during the year. Before engaging in any sport fishing, please access one of the following sources for up-to-date information:

- Check the Department's regulations page at *wildlife.ca.gov/regulations* for any new changes,
- Check the Department's News Room at *wildlife.ca.gov/news* for any new announcements. or
- Call the Department office nearest your fishing location (see page 2)

IT IS UNLAWFUL TO DO THE FOLLOWING

- Fish without a valid fishing license if you are 16 years of age or older (FGC 7145);
- Fail to return a report card by the deadline printed on the report card. Reporting harvest online at *www. wildlife.ca.gov* satisfies the return requirement (CCR T-14, Section 1.74);
- Take or possess fish taken illegally (FGC 2000 and 2002);
- Transfer licenses, tags, validations, permits, applications or reservations to another person (FGC 1052);
- Use or possess any license, tag, validation, permit, application or reservation not lawfully issued to the user (FGC 1052);
- Alter, mutilate, deface, duplicate or counterfeit any license, tag, validation, permit, application or reservation (FGC 1052);
- Fish without the required report card on a free-fishing day (CCR T-14 Section 1.74);
- Sell fish taken with a sport fishing license (FGC 7121);
- Cause the deterioration or waste of any fish taken in the waters of this state (CCR T-14 Section 1.87);
- Use explosives in state waters inhabited by fish (FGC 5500);
- Use or possess any net in state waters except as is authorized (FGC 8603);
- Disturb legal traps set by another person (FGC 9002);
- Litter into or within 150 feet of state waters (FGC 5652);
- Possess fish where the size or species cannot be determined (FGC 5508 and 5509);
- Fail to exhibit on demand all licenses, tags, validations, permits, applications or reservation to any peace officer or authorized CDFW employee (FGC 2012);
- Fail to exhibit, on demand, all fish, mollusks, crustaceans, amphibians and reptiles and any device or apparatus capable of being used to take them, to any peace officer or authorized CDFW employee (FGC 2012); or
- Prohibit a warden from inspection of any boat, market or receptacle where fish may be found (FGC 1006).

LICENSE INFORMATION

RESIDENCY

A resident is defined as: any person who has resided continuously in California for six months or more immediately before the date of application for a license, or any person on active military duty with the armed forces of the United States, or an auxiliary branch, or a Job Corps enrollee. (FGC, Section 65)

LICENSE PROVISIONS

Any person who is 16 years of age or older must have a sport fishing license to take any kind of fish, mollusk, invertebrate, amphibian or crustacean in California, except when taken from a public pier in ocean or bay waters. A sport fishing license is required to take reptiles, except for rattlesnakes. Anyone 16 years or older fishing anywhere in Lake Tahoe or Topaz Lake must possess either a California sport fishing license or a Nevada sport fishing license (Nevada also requires a trout stamp). Any person fishing from either side of the river or from a boat in the section of the Colorado River that makes up the California-Arizona border must have either a California sport fishing license or an Arizona sport fishing license.

IDENTIFICATION REQUIRED FOR LICENSE PURCHASE (CCR T-14. SECTION 700.4)

Any person applying for any license, tag, permit, reservation or other entitlement issued via the ALDS shall provide valid identification. Acceptable forms of identification include:

- (1) Any license document or GO ID number previously issued via ALDS
- A valid driver's license or identification card (2) issued to him or her by the Department of Motor Vehicles or by the entity issuing driver's licenses from the licensee's state of domicile (3) US Birth Certificate
- (4) US Certificate or Report of Birth Abroad
- (5) A Tribal Identification Card, issued by a sovereign tribal nation
- (6) Birth Certificate or passport issued from a US Territory
 - US Passport
- (8) US Military Identification
- (9) Certificate of Naturalization or Citizenship,
- (10) A foreign government-issued photo identification

Applicants less than 18 years of age may provide any form of identification described above, or a parent or legal guardian's identification as described above. 5

TELEPHONE NUMBER REQUIRED FOR ANGLER SURVEYS

Anglers are required to provide their telephone number when purchasing a sport fishing license. Collection of telephone numbers allows California to comply with a federal mandate for purposes of establishing a National Saltwater Angler Registry and will prevent California anglers from having to pay an additional registration fee each year to the federal government. (CCR T-14, Section 700.3)

LICENSE FORMATS

Licenses issued through the Automated License Data System (ALDS) are printed on durable thermal paper. They are waterproof, stainproof and tear resistant. All licenses are imprinted with your permanent ID number (GO ID). Your GO ID can be used to retrieve your customer information in the future.

Report cards issued through ALDS have a different look and size. All the information is printed on one side of the paper, so report cards



Poor water guality not only promotes weed and algae growth, but also has the potential to adversely affect the fish in your pond. For over 20 years SePRO has assisted pond and lake owners in the stewardship of their water resources with innovative easy-to-use DIY solutions. Not a Do-it-Yourselfer? Call us and we'll give you the name of a professional applicator in your area. Contact an SePRO Aquatic Advisor, at 866-869-8521. Visit div.sepro.co



Always read and follow label directions. Free product offer valid only on Sonar RTU purchases. Limit 1 free gallon of Natural Refle customer, Sonar, Nati SeClear Algaecide and Water Quality Enhancer are registered trademarks of SePRO Corporation. (Copyright 2018 SePRO Corporation.

FRESHWATER FISHING LICENSING

can be quite long. They can be folded to fit in your wallet. You must use indelible ink to make entries on your report card.

PROTECT YOUR LICENSE FROM HEAT

Licenses subjected to extreme or prolonged heat may darken and become difficult to read. To protect your license, keep it away from heat sources.

PURCHASING A LICENSE FOR ANOTHER PERSON

Regulations provide that a person may purchase a hunting or sport fishing license, tags, or validations for another person, as long as the licensee's customer identification number issued from the ALDS and date of birth are provided. If a person wishes to purchase a sport fishing license for another person but does not have the required information, a gift voucher may be purchased for that person that may be redeemed for a resident sport fishing license. Gift vouchers are nonrefundable and valid only for the year specified. (CCR T-14, Section 705)

REPORT CARD REQUIREMENTS

Anglers who are not required to have a sport fishing license, such as anglers who are under 16 years of age and anglers who will be fishing on Free Fishing Days, are required to have report cards to fish for: salmon in the Klamath, Trinity and Smith rivers and their tributaries; steelhead; and sturgeon statewide.

RETURN OF REPORT CARDS IS MANDATORY

Report cards must be reported online at *wild-life.ca.gov/reportcards* or returned to the CDFW at the address specified on the report card by January 31 of the following year. Any person who fails to report online or return his or her report card to the CDFW by the deadline may be restricted from obtaining the same card in a subsequent license year or may be subject to an additional fee for the issuance of the same card in a subsequent license year. (CCR T-14, Section 1.74)

A North Coast Salmon Report Card is required for any person fishing for salmon in the Klamath, Trinity and Smith Rivers or their tributaries.

A Steelhead Report Card is required for any person fishing for steelhead trout in all anadromous waters where take is authorized.

A Sturgeon Fishing Report Card is required for any person fishing for sturgeon.

SECOND ROD VALIDATION

Anglers in possession of a Second-Rod Validation and anglers who are under 16 years of age may fish with two rods in inland waters, except for waters where artificial lures or barbless hooks are required. No more than one rod may be used in those waters in which only artificial lures or barbless hooks may be used.

POSSESSION OF LICENSE

Every person, while engaged in taking any fish, amphibian or reptile, shall have a valid sport fishing

license on their person in their immediate possession except when diving as provided in Section 7145 of the Fish and Game Code. (CCR T-14, Section 700)

Persons diving from a boat or shore may have their license on the boat or within 500 yards of shore, respectively. (FGC, Section 7145)

DUPLICATE SPORT FISHING LICENSES

If you lose your sport fishing license and validations, visit any license agent, CDFW License Sales Office or log in to the license sales service at *wildlife.ca.gov/licensing/online-sales* to obtain a lowcost duplicate and validations. Duplicate Abalone Report Cards and Sturgeon Report Cards may only be purchased at CDFW license sales offices.

REFUND POLICY

Refunds will not be issued for sport fishing licenses, vouchers, validations or report cards.

FREE AND REDUCED-FEE SPORT FISHING LICENSES

CDFW offers reduced-fee sport fishing licenses to honorably-discharged veterans with a service-connected disability rating of at least 50 percent, to recovering service members, and to resident low-income seniors who are at least 65 years of age.


The term "recovering service member" means a member of the Armed Forces, including a member of the National Guard or a Reserve, who is undergoing medical treatment, recuperation, or therapy and is in an outpatient status while recovering from a serious injury or illness related to the member's military service. (FGC, Section 7150)

REGULATIONS ON THE GO

Did you know you can now download state freshwater fishing regulations to your smartphone or other device?

By utilizing iBooks on Apple devices or your favorite book reader on the Android platform you can download the regulations booklet for reference at any time. Regulation booklets can be found online at *wildlife.ca.gov/regulations*.





Explore the exciting world of California's great outdoors in the award-winning Outdoor California Magazine!

SUBSCRIBE TODAY!

wildlife.ca.gov/Publications/Outdoor-California/Subscribe

FRESHWATER FISHING LICENSING

Disabled veterans and recovering service members can prequalify for reduced-fee sport fishing licenses via e-mail. To prequalify, e-mail your CDFW issued GO ID and a letter from the Veteran's Administration documenting your service connected disability rating of 50% or greater to LRB@wildlife.ca.gov. After your customer record has been updated, you will be able to purchase a reduced-fee fishing license anywhere licenses are sold.

Free sport fishing licenses are available to eligible persons who are blind; low-income American Indians; developmentally disabled persons, and residents who are so severely physically disabled that they are permanently unable to move from place to place without the use of a wheelchair, walker, forearm crutches, or a comparable mobility-related device.

Eligibility for free and reduced-fee sport fishing licenses will be verified. Applications and additional information are available and online at *wildlife.ca.gov/licensing/fishing*.

LICENSE SALES BY TELEPHONE

Sport fishing licenses, validations, and report cards may be purchased via telephone from Active Network's telephone license sales line at (800) 565-1458. Items purchased by telephone sales will be delivered by mail within 15 days of purchase.

INTERSTATE WILDLIFE VIOLATOR COMPACT

The Interstate Wildlife Violator Compact (IWVC) is an agreement between 26 states, which allows for the reciprocal recognition of hunting, fishing and trapping license suspensions. If your license privileges have been suspended by another state, the suspension may be recognized here in California. For example, if your sport fishing, hunting or trapping privileges have been suspended in Colorado for five years, your privileges may also be suspended for five years in California or any of the states participating in the IWVC.

The purchase of licenses or tags during the term of the suspension is a violation of the law and may result in prosecution. Licenses or tags purchased prior to or during a suspension are not refundable.

For further information contact the Department of Fish and Wildlife, Law Enforcement Division at 1416 Ninth Street, Sacramento, CA 95814, or (916) 653-4094.

FORTHCOMING SUPPLEMENT

A supplement updating the regulations contained in this booklet will be released by May 2018. The supplement is produced to update the ocean and inland salmon regulations and any other regulations that have changed since the publication of the 2018-2019 Freshwater Sport Fishing regulations booklet. The supplement will not include the complete set of regulations contained in the Freshwater Sport Fishing regulations booklet, so please retain this booklet.







To plan your hunt, call J. Paul Taylor at **877.539.5699**

Visit us at www.pa-ko.com

QUALITY · PRICE · SERVICE

Idamsbuilt

IT'S WHAT WE DO.

The Adamsbuilt name may be new to you, but with 3D plus years of experience in the industry, we are able to offer quality products great margins and customer service that is second to none!

LICENSE FEES

CDFW OFFICES NO Longer Accept Cash

The California Department of Fish and Wildlife no longer accepts cash at the License and Revenue Branch and regional license offices. Checks, money orders, or any debit or credit card with the Visa or Mastercard logo are accepted. Cash transactions are available for all items sold at authorized local sales agents. Search for a license agent near you at https://www.ca.wildlifelicense. com/InternetSales/OutletSearch/FindOutlet.

PURCHASE SPORT FISHING LICENSES AND SUBMIT HARVEST INFORMATION ONLINE

You can purchase California sport fishing licenses, report cards and validations online at wildlife. ca.gov/licensing/online-sales. In addition, anglers can submit report card information online. Report cards provide important harvest data critical to helping fishery scientists better manage these fishing programs. Online report card submission makes reporting faster and easier. By providing harvest details more quickly, fishery managers can more promptly put the information to use. Standard mail reporting is still available and can be done through the address printed on the report card. To report online, go to CDFW's harvest reporting site at *wildlife.ca.gov/reportcards*. The regulatory deadline to report harvest information is January 31 each year, even if anglers were unsuccessful or did not fish.

Win a \$100 Gift Card! Take the monthly

NGLERSURVEY.COM



And be entered to win a \$100 gift certificate to your sporting good retailer of choice.

Your anonymous participation advances fish and wildlife conservation, helps protect your right to hunt, fish and shoot, and guides companies in developing better outdoor products.

FRESHWATER SPORT FISHING LICENSE FEES

ANNUAL LICENSES	
Resident Sport Fishing License	\$48.34
Non-Resident Sport Fishing License	\$130.42
SHORT-TERM LICENSES	
One-Day Sport Fishing License (resident or nonresident)	\$15.69
Two-Day Sport Fishing License* (resident or nonresident)	\$24.33
Ten-Day Non-Resident Sport Fishing License**	\$48.34
VALIDATIONS	
Second-Rod Validation	\$15.12
REPORT CARDS	
North Coast Salmon Report Card (all waters of Klamath-Trinity System and Smith River)	\$6.48
Steelhead Report Card	\$7.30
Sturgeon Fishing Report Card	\$8.38
DUPLICATE FEES	
Sport Fishing License (Annual)	\$10.80
Second-Rod Validation	\$3.24
Sturgeon Fishing Report Card (CDFW license sales offices only)	\$15.45
LIFETIME SPORT FISHING LICENSES	
Age 9 years or younger	\$533.25
Age 10 to 39 years	\$871.25
Age 40 to 61 years	\$785
Age 62 years or older	\$533.25
Additional Lifetime Fishing Privileges (includes: Second-Rod Validation, Ocean Enhancement Validation, North Coast Salmon Report Card and Steelhead Report Card)	\$360.75
Most fees include 5% license agent handling fee and 2% performed able applies	tion foo

Most fees include 5% license agent handling fee and 3% nonrefundable application fee.

* Valid for two consecutive calendar days.

** Valid for ten consecutive calendar days.

ONLINE HARVEST REPORTING

Now, it is easier than ever to report your harvest:

- Report your harvest online, using the Online License Service at wildlife.ca.gov/ reportcards; or
- Return your report card via mail to the address printed on the report card.

Important Information – Read before you report online

- Accurate and complete data is required. If you report online, all entries on the report card must be entered in the electronic form, including sport fishing reports of activity where no catches were made.
- Submission of report card data online must be completed within 20 minutes to avoid a system time out.
- Sport fishing report cards may be reported online only after the last day of the report card's validity.
- If you report online, you do not need to mail in your report card. You will be issued a report confirmation number. After reporting, please retain your report card for 90 days for survey purposes and write your report confirmation number on it. Once a report card has been reported, it may no longer be used in the field.

CHAPTER 1: GENERAL PROVISIONS AND DEFINITIONS

(Regulations seen in RED TEXT are new this year.)

All laws or regulations below are either reproduced verbatim from the Fish and Game Code or from Title 14 of the California Code of Regulations (CCR), as adopted by the Fish and Game Commission under authority of the Fish and Game Code.

1.04. Anadromous Waters.

Anadromous waters are inland waters that are accessible to fish migrating from the ocean.

1.05. Angling.

Angling means take of fish by hook and line with the line held in the hand, or with the line attached to a pole or rod held in the hand or closely attended in such manner that the fish voluntarily takes the bait or artificial lure inside its mouth.

1.08. Artificial Fly.

Any fly constructed by the method known as fly tying.

1.11. Artificial Lure.

Any manufactured or man-made non-scented/ flavored (regardless if scent is added in the manufacturing process or added afterwards) device complete with hooks, intended to attract fish. Artificial lures include, but are not limited to; spoons, spinners, artificial flies, and plugs, made of metal, plastic, wood, or other non-edible materials.

1.14. Authorization for Taking Fish.

Fish, amphibians, reptiles, mollusks and crustaceans may be taken only in the amounts, only during the open season and only with the gear authorized and shall not be taken otherwise.

1.17. Bag and Possession Limit.

No more than one daily bag limit of each kind of fish, amphibian, reptile, mollusk or crustacean named in these regulations may be taken or possessed by any one person unless otherwise authorized; regardless of whether they are fresh, frozen, or otherwise preserved. Exceptions: See Sections 7.00, 7.50(a), 27.60(c), and 195, Title 14, CCR.

g

1.18. Bait

Any natural or manufactured product or device which is used to attract fish by the sense of taste or smell, including any product or device to which scents or flavored attractants have been added or externally applied. Bait includes, but is not limited to; scented and flavored paste, scented manufactured fish eggs, and traditional organic baits such as worms, grubs, crickets, leeches, stink baits, insects, crayfish, human food, fish, fish parts, and fish eggs.

1.19. Barbless Hook.

A fish hook from which the barb or barbs have been removed or completely bent closed, or which is manufactured without barbs.

1.20. Black Bass.

Includes largemouth, small mouth, redeye and spotted bass.

1.23. Bow and Arrow Fishing Tackle.

Such tackle must have the arrow shaft or the point, or both, attached by a line to the bow or to a fishing reel (includes crossbow).

1.24. Bullfrog.

Includes only Rana catesbeiana.



GENERAL PROVISIONS AND DEFINITIONS

1.26. Bullhead.

Includes brown, black and yellow bullhead.

1.29. Catfish.

Includes channel, white, blue and flathead catfish.

1.32. Chumming.

Placing any material in the water, other than on a hook while angling, for the purpose of attracting fish to a particular area in order that they may be taken.

1.35. Closed or Closure.

Refers to waters or areas closed to all fishing unless otherwise authorized.

1.38. Closed Season.

That period during which the taking of fish, amphibians, reptiles, mollusks or crustaceans is prohibited.

1.41. Dates.

Dates of seasons and closures are inclusive.

1.42. Dip Net.

Webbing supported by a frame, and hand held, not more than six feet in greatest dimension, excluding handle.

1.44. Dividing Line Between Lake and Stream.

The mouth of the stream at the existing level of the lake surface. Stream regulations apply to parts of streams in the exposed beds of partially empty lakes.

1.45. Filleting of Salmonids In Inland Waters.

Except as otherwise required, all salmon and steelhead taken in inland anadromous waters where a sport fishing license is required, must be kept in such a condition that species and size can be determined until placed at the angler's permanent residence, a commercial preservation facility or being prepared for immediate consumption. Also when required, the presence or absence of a healed adipose fin scar must be able to be determined until placed at the anglers permanent residence, a commercial preservation facility, or being prepared for immediate consumption.

- (a) Exceptions:
 - Chinook salmon taken from July 1 through December 31 in the following areas:
 - (A) The main stem of the American and Feather rivers.
 - (B) The main stem of the Sacramento River between the Deschutes Road Bridge and Tower Bridge.

(b) Definitions

 Personal residence is defined as one's principal or ordinary home or dwelling place, as distinguished from one's temporary or transient place of residence or dwelling such as a cabin, tent, trailer house, recreational vehicle, or any hotel, motel or rooming house used during a fishing, pleasure or business trip.

- (2) Commercial preservation facility is defined as any person who at their residence or place of business and for hire or compensation cleans or processes fish for another person, or any taxidermist, cold-storage facility or locker plant which for hire or other compensation processes or stores fish.
 - (A) Licensed fishing guides are considered a person at their place of business processing fish pursuant to this section and are required to maintain a guide trip log with client and catch information pursuant to subsection 745(e) of these regulations.

1.46. Finfish Defined.

Finfish are defined as any species of bony fish or cartilaginous fish (sharks, skates and rays). Finfish do not include amphibians, invertebrates, plants or algae

1.53. Inland Waters

Inland waters are all the fresh, brackish and inland saline waters of the state, including lagoons and tidewaters upstream from the mouths of coastal rivers and streams. Inland waters exclude the waters of San Francisco Bay and the waters of Elkhorn Slough, west of Elkhorn Road between Castroville and Watsonville. See Section 27.00 for the description of San Francisco Bay.

1.54. Inland Sport Fishing Districts.

Inland Sport Fishing Districts are defined in Sections 6.31 to 6.37 of these regulations.

1.56. Lake.

Includes natural lakes or man-made reservoirs.

1.57. Landlocked Salmon.

Landlocked salmon includes kokanee and landlocked Chinook salmon.

1.59. Limit.

Refers to daily bag limit and possession limit per person, or boat limit authorized in Sections 27.60(c) and 195, Title 14, CCR.

1.61. Non-Buoyant Artificial Lure.

Any artificial lure that sinks in freshwater.

1.62. Minimum and Maximum Size.

No fish, mollusks or crustaceans less than the legal minimum size or greater than the maximum legal size (total, fork or alternate) may be possessed, except as otherwise provided. Total length is the longest straight-line measurement from the tip of the head to the end of the longest lobe of the tail. Fork length is the straight-line distance from the tip of the head to the center of the tail fin. Tip of the head shall be the most anterior point on the fish with the mouth closed and the fish lying flat on its side. Alternate length is the straight-line distance from the base of the foremost spine of the first dorsal fin to the end of the longest lobe of the tail. Unless otherwise provided, all fish, mollusks or crustaceans less than the legal minimum size or greater than the maximum legal size must be returned immediately to the water from which they were taken.

1.63. Movement of Live Fish.

Except as provided in sections 4.00 through 4.30 and 230, live fin fish may not be transported alive from the water where taken.

1.65. Multiple Hook.

A hook with two or more points.

1.67. Native Reptiles and Amphibians.

Native reptiles and amphibians are those subspecies, and species, including all color phases, of the classes Reptilia and Amphibia indigenous to California. This definition includes all specimens regardless of their origin even if they were produced in captivity.

1.68. Open Season.

That period of time during which the taking of fish, amphibians, reptiles, mollusks and crustaceans is authorized.

1.70. Opening Date and Bag Limit for Boundary Waters.

Waters, exclusive of their tributaries, on the boundary between areas or districts with different opening dates or limits shall open on the earlier date and have the larger limit unless otherwise specified.

1.71. Sacramento-San Joaquin River Delta.

The Sacramento-San Joaquin River Delta includes all rivers, sloughs, canals, cuts, forebays, and flooded islands within the area south of Interstate 80 to its junction with Highway 50, and south of Highway 50 via the Pioneer Bridge to its junction with Highway 99, west of Highway 99, north of Interstate 580, 205, and Highway 120, and east of Interstate 680.

1.72. Stream (Includes Creeks and Rivers).

A stream is a body of water that flows at least periodically or intermittently through a bed or channel having banks and supports fish or other aquatic life. This includes watercourses having a surface or subsurface flow that supports or has supported riparian vegetation.

1.73. Salmon.

- (a) Salmon includes Chinook, coho, pink, chum, and sockeye salmon.
- (b) Any person in possession of a recreationally taken salmon with a missing adipose fin (the small, fleshy fin on the back of the fish between the back fin and tail) shall immediately relinquish the head of the salmon, upon request by an authorized agent or employee of the department, to facilitate the recovery of any coded-wire tag. The head may be removed by

the fish owner or, if removed by the official department representative, the head shall be removed in a manner to minimize loss of salmon flesh and the salmon shall immediately be returned to the fish owner.

1.74. Sport Fishing Report Card and Tagging Requirements.

- (a) Purpose. These regulations are designed to improve recreational fishing effort and catch information in some or all areas where the fisheries operate. Many of these species are of high commercial value, and therefore, additional enforcement mechanisms are needed to improve compliance with existing bag limits and other regulations, and to reduce the potential for poaching.
- (b) Report card requirements apply to any person fishing for or taking the following species regardless of whether a sport fishing license is required:
 - Salmon, in the anadromous waters of the Klamath, Trinity, and Smith river basins. Anadromous waters are defined in Section 1.04 of these regulations.
 - (2) Steelhead trout.
 - (3) White sturgeon.
 - (4) Red abalone. (This fishery is closed for 2018)
 - (5) California spiny lobster.
- (c) General Report Card Requirements.
 - (1) Any person fishing for or taking any of the species identified in this Section shall have in his immediate possession a valid non-transferable report card issued by the department for the particular species. See special exemption regarding possession of report cards for lobster divers in Section 29.91 of these regulations.
 - (2) All entries made on any report card or tag shall be legible and in indelible ink.
 - (3) A report card holder fishing with a one, two, or ten-day sport fishing license, may replace the expired fishing license without purchasing a new report card so long as the report card is still valid.

(4) Report cards are not transferable and shall not be transferred to another person. No person shall possess any report card other than his own.

- (5) A person may only obtain one abalone report card and one sturgeon report card per report card period.
- (6) Any report card holder who fills in all available lines on his steelhead, salmon or lobster report card shall return or report the card to the department pursuant to subsection 1.74(e) prior to purchasing a second card.
- (7) Data recording and tagging procedures vary between report cards and species. See specific regulations in sections 5.79, 5.87, 5.88, 27.92, 29.16, and 29.91 that apply in addition to the regulations of this Section.

- (d) Report Card Return and Reporting Requirements
 - Report card holders shall return or report their salmon, steelhead, sturgeon, or abalone report cards to the department pursuant to subsection 1.74(e) by January 31 of the following year.
 - (A) Any report card holder who fails to return or report his salmon, steelhead, sturgeon, or abalone report card to the department by the deadline may be restricted from obtaining the same card in a subsequent license year or may be subject to an additional fee for the issuance of the same card in a subsequent license year.
 - (2) Report card holders shall return or report their lobster report cards pursuant to subsection 1.74(e) by April 30 following the close of the lobster season for which the card was issued.
 - (A) Any report card holder who fails to return or report his or her lobster report card by April 30 following the close of the lobster season specified on the card shall be subject to a nonrefundable non-return fee specified in Section 701, in addition to the annual report card fee, for the issuance of a lobster report card in the subsequent fishing season.
- (e) Report Card Return and Reporting Mechanisms:
 - By mail or in person at the address specified on the card. A report card returned by mail shall be postmarked by the date applicable to that card as specified in subsection 1.74(d)(1) or 1.74(d)(2).
 - (2) Online through the department's license sales service website by the date applicable to that card as specified in subsection 1.74(d)(1) or 1.74(d)(2).
 - (3) If a report card is submitted by mail and not received by the department, it is considered not returned unless the report card holder reports his or her report card as lost pursuant to subsection 1.74(f).
- (f) Lost report cards.
 - Any report card holder who loses his report card shall submit an affidavit, signed under penalty of perjury, in person to a department license sales office containing all of the following information:
 - (A) A statement containing the report card holder's full name confirming that the originally issued report card cannot be recovered.
 - (B) A statement containing the report card holder's best recollection of the prior catch records that were entered on the report card that was lost.
 - (C) A statement describing the factual circumstances surrounding the loss of the card.

- (2) An affidavit for a lost report card shall be presented at a department license sales office, by the date applicable to that card specified in subsection 1.74(d)(1) or 1.74(d)(2) to be considered returned.
- (3) Notwithstanding subsection 1.74(c)(5), any report card holder who loses his report card during the period for which it is valid may replace the lost report card by submitting an affidavit as described in subsection 1.74(f)(1) and payment of the report card fee and replacement processing fee specified in Section 701.
 - (A) Based on the information provided in the written affidavit for abalone and sturgeon report cards, the department shall issue only the number of tags that were reported unused on the previously issued report card.

1.75. Salmon Spawning Areas.

No salmon may be taken or possessed on any salmon spawning area when it is closed to salmon fishing.

1.76. Spearfishing.

The taking of fish by spear or hand by persons who are in the water and may be using underwater goggles, face plates, breathing tubes, SCUBA or other artificial underwater breathing device.

1.77. Sunfish.

Includes bluegill, green sunfish, redear sunfish, pumpkinseed, warmouth, and Sacramento perch.

1.80. Take.

Hunt, pursue, catch, capture or kill fish, amphibians, reptiles, mollusks, crustaceans or invertebrates or attempting to do so.

1.86. Trout.

Trout includes all trouts, chars, steelhead, and grayling.

1.87. Waste of Fish.

It is unlawful to cause or permit any deterioration or waste of any fish taken in the waters of this state.

1.93. Weight

Any object directly or indirectly attached to a fishing line with the purpose of casting or sinking a lure or bait.

CHAPTER 2: STATEWIDE REGULATIONS FOR FISHING IN INLAND WATERS

ARTICLE 1. FISHING METHODS AND GEAR RESTRICTIONS

2.00. Fishing Methods--General.

- (a) Except as otherwise authorized, all fish may be taken only by angling with one closely attended rod and line or one hand line with not more than three hooks nor more than three artificial lures (each lure may have three hooks attached) attached thereto. Anglers in possession of a valid two-rod stamp and anglers under 16 years of age may use up to two rods in inland waters which regulations provide for the taking of fish by angling, except those waters in which only artificial lures or barbless hooks may be used. See District Trout, Salmon and Special regulations for exceptions.
- (b) Snagging is prohibited. Snagging is defined as impaling or attempting to impale a fish in any part of its body other than inside the mouth by use of a hook, hooks, gaff, or other mechanical implement. This definition does not include activities otherwise authorized under these regulations for the lawful use of a gaff, bow and arrow, or spear.
- (c) It is unlawful to kill, or retain in possession any fish which has not voluntarily taken the bait or artificial lure inside its mouth. Any fish not taken pursuant to these regulations, shall be released immediately back into the water.

2.05. Leader Length Restriction.

It shall be unlawful to use any configuration of fishing tackle in anadromous waters unless the distance between the terminal hook or terminal lure and any weight attached to the line or leader, whether fixed or sliding, is less than six feet. For purposes of this section, "weight" includes any product used to submerge the line or leader, including non-buoyant artificial flies or artificial lures, but does not include integrated or sinking fly fishing lines, lead core lines used while trolling from a boat, or clipped weights used with downrigger systems.

2.06. Use of Gaffs.

No person shall possess or use a gaff in inland waters, except that a gaff three feet or less in length may be used to land legal-sized fish only by anglers fishing from a boat in the Sacramento River main stem below Deschutes Road Bridge.

2.08. Special Fishing Methods and Bag Limits --Barrett and Upper Otay Lakes, San Diego County.

The following fishing methods restrictions and bag limits apply to Barrett Lake and Upper Otay Lake: (a) Only artificial lures with barbless hooks may be used.

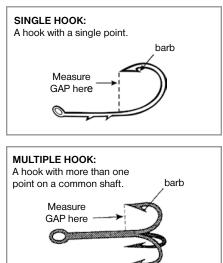
(b) The bag limit for all species is zero.

2.09. Possession of Illegal Gear.

Except as otherwise provided, no person shall use or possess, except in his or her home, any landing gear, any nets, except standard landing-type dip nets not exceeding 36 inches in diameter across the net opening and 60 inches in net length/depth, excluding handle, gaffs or spears within 100 yards of any canal, river, stream, lake or reservoir. Non-electronic underwater viewing devices may not be used for taking fish except under the provisions of Section 2.30.

2.10. Hook and Weight Restrictions.

- (a) Definition of Gap: For the purposes of this section, "gap" means the distance measured from the point of a hook to the shank.
- (b) Maximum Gaps and Gear Rigging for Rivers and Streams unless otherwise provided (does not apply to lakes and reservoirs, the Sacramento-San Joaquin Delta (see Section 1.71 for definition of the Delta), and the Colorado River).
 - No person shall use any single hook with a gap greater than 1 inch or any multiple hook with a gap greater than 3/4 inch.



- (2) It is unlawful to use any hook which is directly or indirectly attached closer than 18 inches to any weight exceeding 1/2 ounce.
- (3) It is unlawful to use any multiple hook or more than one single hook on non-buoyant artificial lures exceeding one ounce.
- (4) It is unlawful to use any weight directly attached below a hook.
- (c) Maximum Gaps for the Sacramento-San Joaquin Delta (see Section 1.71 for definition of the Delta).
 - No person shall use any single hook with a gap greater than 1 inch or any multiple hook with a gap greater than 3/4 inch.

2.12. Special Fishing Methods-Shasta County.

- (a) In all waters of the Fall River Valley downstream from Thousand Springs Road, in the Pit River from the confluence with the Fall River downstream to Lake Britton, and in Hat Creek from Hat No. 2 Powerhouse downstream to Lake Britton, western suckers may be taken by hand or hand-thrown spears only by enrolled members of the Pit River Tribe.
- (b) Open Season: January 1 through April 15.
- (c) No fish other than western suckers may be speared, and all fish other than western suckers captured by hand must be immediately returned live to the water.
- (d) No other fish may be possessed along with western suckers as part of a mixed bag.

2.15. Use of Lights.

Lights may be used when fishing at night when and where such fishing is permitted. Lights may be used on or as part of any fishing tackle (this supersedes Section 2005 of the Fish and Game Code).

2.20. Fishing Beneath Ice.

Fish may be taken beneath the ice during the open season for that water.

2.25. Bow and Arrow Fishing.

- (a) Bow and arrow fishing is permitted only for the taking of carp, goldfish, western sucker, Sacramento blackfish, hardhead, Sacramento pikeminnow and lamprey, all year, except in:
 - (1) Designated salmon spawning areas (See Fish and Game Code Section 1505).
 - (2) The Colorado River District where only carp, tilapia, goldfish and mullet may be taken.
 - (3) See bullfrogs (section 5.05).
 - (4) The East Fork of the Walker River between Bridgeport Dam and the Nevada State line where only carp may be taken.
- (b) Bow and arrow fishing is permitted for bullheads and catfish in the following waters:
 - Within the boundaries of the Sacramento-San Joaquin River Delta (See Section 1.71)
 - (2) Big Bear Lake in San Bernardino County
 - (3) Lake Isabella in Kern County

2.30. Spearfishing.

- Spearfishing is permitted only in:
- (a) The Colorado River District for carp, tilapia, goldfish and mullet, all year.
- (b) The Valley District and Black Butte Lake (Tehama County) for carp, tilapia, goldfish, striped bass, western sucker, Sacramento blackfish, hardhead, Sacramento pikeminnow and lamprey, from May 1 through September 15, except that no spearfishing is permitted in:
 - (1) Shasta County (see Section 2.12).
 - (2) Tehama County except Black Butte Lake.
 - (3) Butte Creek (Butte Co.).
 - (4) Feather River below Oroville Dam (Butte Co.).
 - (5) Designated salmon spawning areas (See Fish and Game Code Section 1505).
- (c) The Kern River from the Kern-Tulare county line upstream to the Johnsondale Bridge for carp, goldfish, western sucker, hardhead and Sacramento pikeminnow, from May 1 through September 15.
- (d) See bullfrogs (Section 5.05).

2.35. Taking Fish near Dams, Fishways, Screens and Egg-Taking Stations.

No fish may be taken within 250 feet of:

- (a) Any fishway or any egg-taking station.
- (b) Any dam or any weir or rack which has a fishway or an egg-taking station.
- (c) The upstream side of any fish screen.

Fish may be taken upstream or downstream from any dam that does not have a fishway or egg-taking station (this supersedes Section 5502 of the Fish and Game Code).

2.40. Chumming.

Chumming is permitted only in:

- (a) The Colorado River District, but only the approved bait fishes for this District may be used as chum (see Section 4.15) except in the Salton Sea where corn may also be used.
- (b) Carquinez Strait and Suisun Bay and their tributaries and saltwater tributaries.
- (c) Sacramento River and tidewater of tributaries downstream from Interstate 80 bridge.
- (d) San Joaquin River and tidewater of tributaries downstream from Interstate 5 bridge.

2.45. Computer Assisted Remote Fishing.

- (a) It is unlawful to take or assist in the taking of any fish in or from this state, by computer-assisted remote fishing.
- (b) It is unlawful to establish or operate a computer-assisted remote fishing site for the purpose of taking any fish from or within this state.
- (c) For the purposes of this section, "computer-assisted remote fishing" means the use of a computer or any other remotely controlled device, equipment, software, or technology, to remotely control the aiming or discharge of any weapon, including, but not limited to, any firearm, bow and arrow, spear, harpoon or

any other weapon capable of killing or injuring any fish, for the purposes of taking any fish.

(d) For the purposes of this section, "computer-assisted remote fishing site" means any computer, internet site or web-based device or system, or other electronically operated site or system used to assist in the remote taking fish

ARTICLE 2. FISHING HOURS

3.00. Fishing Hours.

- (a) Day Defined: One hour before sunrise to one hour after sunset. Remaining hours are night.
- (b) All fish may be taken day or night, except as follows:
 - (1) Waters with restricted fishing hours for all species:
 - (A) American River between Business 80 and Nimbus Dam (Sacramento Co.): Night fishing prohibited
 - (B) Heenan Lake, (Alpine Co.): See Section 7.50(b)(76)(A).
 - (C) Mono County: Night fishing is prohibited in all Mono County waters except Topaz Lake, where fishing is prohibited from two hours after sunset to one hour before sunrise.
 - (D) Tahoe Lake (Placer and El Dorado cos.): Fishing is prohibited from two hours after sunset to one hour before sunrise.
 - (2) Waters where night and day fishing is allowed, but no trout or salmon may be taken at night:
 - (A) North Coast District.
 - (B) North Central District, all waters except Berryessa Lake (Napa Co.) and Mendocino Lake (Mendocino Co.)
 - (C) South Central District, all waters except Covote Lake (Santa Clara Co.)
 - (D) Valley District, north of Interstate 80, all waters except Camp Far West Lake (Nevada, Placer, and Yuba counties), Collins Lake (Yuba Co.), Oroville Lake (Butte Co.), and Wildwood Lake (Nevada Co.).
 - (E) Shasta, Siskiyou, Lassen and Tehama counties.

ARTICLE 3. BAIT REGULATIONS FOR INLAND WATERS

4.00. Bait-General.

Legally acquired and possessed invertebrates, mollusks, crustaceans, amphibians (except salamanders), fish eggs and treated and processed foods may be used for bait, except:

(a) No species specified as endangered, threatened, candidate, fully-protected, or otherwise protected under state and federal law may be used as bait.

- (b) No salamander may be used as bait. See section 5.05 for other amphibians that may be used as bait.
- (c) See Section 5.35 for restrictions on crayfish;
- (d) See Section 7.50(b)(74) for restriction on bait collecting in Hat Creek;
- (e) No trout may be maintained or possessed in a live condition in any container on or attached to any boat;
- (f) Except for restrictions listed under special regulations, dead ocean fish may be used as bait statewide. This section supersedes the provisions of sections 4.10, 4.15, 4.20, 4.25 and 4.30.

4.05. Bait Fish Capture Methods.

- (a) Approved bait fish may be taken only by hand, with a dip net not exceeding 36 inches in greatest dimension, excluding handle, or with traps not over three feet in greatest dimension. Such bait fish may not be purchased, bartered, sold, transferred or traded; or transported alive from the location where taken. Any other species taken shall be returned to the water immediately. Traps need not be closely attended. Dip net use: A dip net must be hand held, and the motion of a dip net shall be caused only by the physical effort of the operator. A dip net may not be moved through the water by any mechanical force or motorized device.
- (b) Within the area bounded by Highway 111 on the north and east and Highway 86 on the west and south, approved bait fish may be taken only with dip nets with diagonal mesh size one inch and greater, or by traps in water greater than four feet in depth. Traps may not exceed three feet in greatest dimension. Approved bait fish may not be taken by hand within this area.

4.10. Bait Fish Use in the Southern District.

Except as provided below, live or dead fin fish shall not be used or possessed for use as bait in the Southern District:

- (a) Dead threadfin shad and live or dead longjaw mudsucker may be used in all Southern District waters.
- (b) Live threadfin shad may be used only at the location where taken.
- (c) Golden shiner and red shiner may be used in San Diego County.

4.15. Bait Fish Use in the Colorado River District.

Except as provided below, live or dead fin fish shall not be used or possessed for use as bait in the Colorado River District:

- (a) Live or dead golden shiner, fathead minnow, red shiner, mosquitofish, longjaw mudsucker, threadfin shad, goldfish, sunfish, molly, and dead carp may be used in all Colorado River District waters.
- (b) Live carp may be used only at the location where taken.
- (c) Tilapia may be used in the Salton Sea, and may be taken for bait only within the area

bounded by Highway 111 on the north and east and Highway 86 on the west and south (except as in subsection (d) below.

(d) Tilapia may be taken and used for bait in the Colorado River and its associated backwaters only within the area bounded by Palo Verde Diversion Dam south to the Morelos Dam.

4.20. Bait Fish Use in the Valley and South Central Districts.

Except as provided below, live or dead fin fish shall not be used or possessed for use as bait in the Valley or South Central District:

- (a) Live or dead golden shiner, fathead minnow, mosquitofish, longjaw mudsucker, and staghorn sculpin, and dead threadfin shad, Mississippi silverside and lamprey may be used in all Valley and South Central District waters except those listed in subsection (f) below.
- (b) Red shiner may be used only in the Valley District north of Interstate 580 and Highway 132.
- (c) Yellowfin gobies may be used in the Valley District only in those areas described in subsections (d)(1)-(3) below.
- (d) In addition, except for trout and salmon, fin fish lawfully taken in the following waters by angling or with bait fish methods approved in Section 4.05 may be used, only in the waters where taken:
 - (1) Carquinez Strait and Suisun Bay and their tributaries and saltwater tributaries.
 - (2) Sacramento River and tidewater of tributaries downstream from the Highway 32 bridge near Hamilton City, Feather River downstream from the Oroville Hatchery Fish Barrier Dam, and American River downstream from Nimbus Dam.
 - (3) San Joaquin River and tidewater of tributaries downstream from Interstate 5 bridge.
- (e) Live threadfin shad, Mississippi silverside and lamprey may be used only at the location where taken.
- (f) Fin fish may not be used in Keller Lake (Glenn Co.), Letts Lake (Colusa Co.), Merced Lake (San Francisco Co.), Upper and Lower Plaskett Meadow Ponds (Glenn Co.), Whale Rock Reservoir (San Luis Obispo Co.).

4.25. Bait Fish Use in the North Central District.

Except as provided below, live or dead fin fish shall not be used or possessed for use as bait in the North Central District:

- (a) Golden shiner, fathead minnow, red shiner, mosquitofish, longjaw mudsucker and staghorn sculpin may be used in Napa and Sonoma counties, in Marin County except for Stafford Lake, in Lake County except for the Eel River and its tributaries, and in Lake Mendocino (Mendocino Co.).
- (b) Live threadfin shad, Mississippi silverside and lamprey may be used only at the location where taken.

DISTRICTS AND COUNTIES WITH SPECIAL BLACK BASS REGULATIONS

AREA OR BODY OF WATER	OPEN SEASON	SIZE (TOTAL LENGTH)	BAG Limit
(1) Colorado River District: All waters (Bag and size limits conform with Arizona regulations.)	All year.	13-inch minimum.	6
(2) Inyo County: all streams east of Highway 395 from the southern Inyo County line north to the junction of Highway 6 and east of Highway 6 to the Mono County line.	All year.	12-inch minimum.	5
The remaining streams of Inyo County, except those waters listed in sections 7.50(b)(82) and 7.50(b)(134).	Last Saturday in Apr. through Nov. 15.	12-inch minimum.	5
All lakes, Big Pine Canal, Fish Spring Canal, and Millpond.	All year	12-inch minimum.	5
(3) Lassen County: all waters.	All year.	No size limit.	5
(4) Modoc County: all waters except Dorris and Big Sage Reservoirs (see subsection (a)(1)).	All year.	No size limit.	10
(5) Mono County: all waters, except for Fish Slough (see subsection (b)(16)) and those waters listed as closed to all fishing in Section 7.50.	Last Saturday in Apr. through Nov. 15.	No size limit.	5
(6) Plumas County: all waters.	All year.	No size limit.	5
(7) Shasta County: all lakes except Britton, Shasta and Whiskeytown lakes (see subsection (a)(1) and Big Lake (see subsection (b)(9)).	All year.	No size limit.	5

4.30. Bait Fish Use in the Sierra and North Coast Districts.

Except as provided below, live or dead fin fish shall not be used or possessed for use as bait in the Sierra and North Coast Districts.

- (a) In Donner, Fallen Leaf and Tahoe lakes Lahontan redside, tui chub, Tahoe sucker, Lahontan speckled dace, mountain sucker and Paiute sculpin may be used only in the same lake where taken.
- (b) In Shasta Lake only golden shiner, red shiner, fathead minnows, mosquitofish and threadfin shad may be used or possessed for use as bait.
- (c) Crayfish shall not be used for bait in the Pit River and all tributaries between Pit 3 Dam (Lake Britton) and the Fall River-Cassel Road Bridge at Fall River Mills, California (includes Hat Creek and Fall River and their tributaries).

ARTICLE 4. SPECIES REGULATIONS

5.00. Black Bass.

It is unlawful to take or possess black bass except as provided below:

(Note: Some waters are closed to all fishing under Section 7.50.)

- (a) General Statewide Restrictions:
 - Lakes/Reservoirs and the Sacramento-San Joaquin Delta: The following waters, except for those listed in subsection (b) Special Regulations (below), are open to fishing all year, with a 12-inch minimum size limit and a five-fish daily bag limit: All lakes and reservoirs in the State, and the Sacramento-San Joaquin River Delta, (see Section 1.71 for definition of the Delta).
 - (2) Rivers/Streams and Private Ponds: Rivers, streams, canals, and lakes or ponds entirely on private lands, which are not listed in subsection (b) Special Regulations (below), are open all year with no size limit and a five-fish daily bag limit.
- (b) Special Regulations: Counties and individual waters listed below are those having regulations different from the General Statewide Restrictions in subsection (a) (above).

FISHING IN INLAND WATERS REGULATIONS 15

INDIVIDUAL BODIES OF WATER WITH SPECIAL BLACK BASS REGULATIONS

AREA OR BODY OF WATER	OPEN SEASON	SIZE (TOTAL LENGTH)	BAG Limit
(8) Barrett Lake (San Diego County). (Also see Section 2.08)	All year.	No black bass shall be possessed.	0
(9) Big Lake (Shasta County) (Also	Last Saturday in Apr. through Nov. 15	12-inch minimum	5
see Section 7.00(b)(4)).	Nov. 16 through last Friday in Apr.	No black bass shall be possessed.	0
(10) Casitas Lake (Ventura County).	All year.	12-inch minimum. No more than one over 22 inches.	5
(11) Castaic Lake (Los Angeles County).	All year.	15-inch minimum.	5
(12) Cuyamaca Lake (San Diego County).	All year.	No size limit. No small- mouth bass shall be possessed.	5
(13) Diamond Valley Lake (Riverside County)	All year.	Largemouth bass 15-inch minimum. No smallmouth bass shall be possessed	5
(14) Eastman Lake (Madera and Mar- iposa Cos.) (Note: See Section 7.50(b) (62) for special area closures).	All year.	22-inch minimum.	1
(15) El Capitan Reservoir (San Diego County).	All year.	12-inch minimum.	5
Fish Slough (Mono County), except the fenced portions of Fish Slough within Owens Valley Native Fishes Sanctuaries and BLM Spring, which are closed to all fishing all year.	All year.	No size limit.	5
(16) Hensley Lake (Madera County).	All year.	15-inch minimum.	2
(17) Hodges Lake (San Diego County).	All year.	15-inch minimum.	5
(18) Isabella Lake (Kern County).	All year.	15-inch minimum.	2
(19) Kaweah Reservoir (Tulare County).	All year.	15-inch minimum.	2
(20) Lett's Lake (Colusa County).	All year.	No size limit.	5
(21) Perris Lake (Riverside County)	All year.	15-inch minimum.	2
(22) Plaskett Meadows lakes, upper and lower (Glenn County).	All year.	No size limit.	5
(23) Shaver Lake (Fresno County).	All year.	No size limit.	5
(24) Silverwood Lake (San Ber- nardino County).	All year.	15-inch minimum.	2
(25) Skinner Lake (Riverside County).	All year.	15-inch minimum.	2
(26) Success Reservoir (Tulare County).	All year.	15-inch minimum.	2
(27) Trinity Lake (Trinity County).	Mar. 1 through May 31.	12-inch minimum.	2
(21) minty Lake (minty County).	June 1 through last day in Feb.	12-inch minimum.	5
(28) Trout Lake (Siskiyou County).	Only weekends and Wednes- days from last Sat. in Apr. through Sept. 30.	22-inch minimum. Only artificial lures may be used.	1
(29) Upper Otay Lake (San Diego County). (Also see Section 2.08)	All year.	No black bass shall be possessed	0



7-INCH TAPERED FLEX FILLET

- High carbon steel with full tang construction
- Razor sharp serrated blade with non-stick coating
- Big red no-slip-grip handle with safety guards and trigger grip

"ONE CUT AND YOU'RE THROUGH""

SEE THE FULL LINE OF FISHING AND HUNTING KNIVES AT WWW.BUBBABLADE.COM OR ORDER BY PHONE AT 1-844-486-7265







We Provide **Hunting Opportunities** to Law Enforcement Agents Injured in the Line of Duty.

To Volunteer Or Donate, Please Visit Our Website HuntingForHeroes.org

FISHING IN INLAND WATERS REGULATIONS

5.05. Amphibians.

- (a) Only the following amphibians may be taken under the authority of a sportfishing license, subject to the restrictions in this section. No amphibians may be taken from ecological reserves designated by the commission in Section 630 or from state parks, or national parks or monuments.
- (b) Limit: The limit for each of the species listed below is four, unless otherwise provided. Limit, as used in this section, means daily bag and possession limit.
 - (1) Coastal giant salamander (*Dicamptodon tenebrosus*)
 - (2) Rough-skinned newt (Taricha granulosa)
 - (3) Northwestern salamander (*Ambystoma* gracile)
 - (4) Black salamander (Aneides flavipunctatus), except Santa Cruz black salamander (Aneides flavipunctatus niger): See Special Closure (f)(1)
 - (5) Clouded salamander (Aneides ferreus)
 - (6) Wandering salamander (Aneides vagrans)
 - (7) Arboreal salamander (Aneides lugubris)
 - (8) California slender salamander (Batrachoseps attenuatus)
 - (9) Southern California slender salamander (*Batrachoseps major*), except desert slender salamander (*Batrachoseps major aridus*): See Special Closure (f)(2)
 - (10) Dunn's salamander (Plethodon dunni)
 - (11) Ensatina (Ensatina eschscholtzii)
 - (12) Western toad (Anaxyrus boreas)
 - (13) Woodhouse's toad (Anaxyrus woodhouseii)
 - (14) Red-spotted toad (Anaxyrus punctatus)
 - (15) Great Plains toad (*Anaxyrus cognatus*)(16) Great Basin spadefoot (*Spea intermontana*)
 - (10) Great Basin space loot (*Speat mermontana*)(17) California treefrog (*Pseudacris cadaverina*)
 - (17) Cantornia treefrog (Pseudacris cadaverm (18) Pacific treefrog (Pseudacris regilla)
 - (10) Facility (15) Facility (15
 - (20) Sierran treefrog (*Pseudacris sierra*)
 - (21) Southern leopard frog (*Lithobates*) sphenocephalus): Limit: No limit.
 - (22) Rio Grande leopard frog (*Lithobates*) *berlandieri*): Limit: No limit.
 - (23) American bullfrog (*Lithobates*) catesbeianaus): Limit: No limit.
- (c) Open season: All year. The season closures in Chapter 3 (District Trout and Salmon District General Regulations and Special Regulations) do not apply to fishing for amphibians with methods other than hook and line (see sections 7.00 and 7.50(a)(2)).
- (d) Hours: Amphibians may be taken at any time of day or night.

(e) Methods of take:

- Amphibians may be taken only by hand, hand-held dip net, or hook and line, except bullfrogs may also be taken by lights, spears, gigs, grabs, paddles, bow and arrow, or fishing tackle.
- (2) It is unlawful to use any method or means of collecting that involves breaking apart of rocks, granite flakes, logs, or other

shelters in or under which amphibians may be found.

- (f) Special closures:
 - No black salamanders (Aneides flavipunctatus) may be taken in San Mateo, Santa Clara and Santa Cruz counties.

(2) No Southern California slender salamanders (*Batrachoseps major*) may be taken from the Santa Rosa Mountains in Riverside County.

5.10. Candlefish or Eulachon.

(a) Candlefish or Eulachon may not be taken or possessed.

5.15. Catfish and Bullheads.

- (a) Open season: All year, except for closures listed under special regulations.
- (b) Limit: Bullheads, no limit; all other catfish, no limit, except as follows:

SPECIAL REGULATIONS FOR CATFISH

BODY OR BODIES OF WATER	BAG LIMIT
(1) All Waters of the Colorado River District. Also see subsection (c) below.	10
(2) All waters of the Southern District not listed below.	10
(3) Alameda County:	
Alameda Creek Quarry Ponds.	5
Chabot Lake.	5
Cull Canyon Lake.	5
Del Valle Reservoir.	5
Don Castro Lake.	5
Jordon Lake.	5
Shadow Cliffs Lake.	5
Temescal Lake.	5
(4) Contra Costa County:	
Contra Loma Lake.	5
Lafayette Lake.	10
San Pablo Lake.	5
(5) Inyo County:	
All waters.	10
(6) Los Angeles County:	
Alondra County Park Lake.	5
Belvedere Park Lake.	5
Cerritos Regional Park Lake.	5
Earvin "Magic" Johnson County Park Lake.	5
John Anson Ford Park Lake.	5
Kenneth Hahn Regional Park Lake.	5
La Mirada Regional Park Lake.	5

SPECIAL REGULATIONS FOR CATFISH

BODY OR BODIES OF WATER	BAG LIMIT
(7) Mono County:	
All waters.	10
(8) San Bernardino County:	
Cucamonga-Guiasti Regional Park Lakes.	5
Glen Helen Regional Park Lakes.	5
Gregory Lake.	5
Mojave Narrows Regional Park.	5
Prado Regional Park Lakes.	5
Yucaipa Regional Park Lakes.	5
(9) San Diego County:	
All Waters except Barrett and Upper Otay lakes.	5
Barrett Lake.	0
Upper Otay Lake.	0
(10) San Joaquin County:	
Oak Grove Regional Park Lake in Stockton.	10
(11) Santa Clara County:	
All waters.	5

(c) Carcasses: In the Colorado River and its backwaters, the carcasses of all catfish and bullheads imported, possessed or transported must have either the head, tail or skin attached so that the species can be identified and numbers can be determined until such fish are being prepared for immediate consumption.

5.20. Clams, Freshwater.

- (a) Open season: All year, except for closures listed under special regulations.
- (b) Limit: Fifty pounds (in the shell).
- (c) Methods of take: Freshwater clams may be taken only by hand, or by spade, shovel, hoe, rake or other appliance operated by hand.
- (d) The season closures in Chapter 3 (District Trout and Salmon Special Regulations) do not apply to freshwater clam fishing (see sections 7.00 and 7.50(a)(3)).

5.25. Corvina in the Salton Sea.

- (a) Open season: All year.
- (b) Bag limit: Two.
- (c) Possession Limit: Four.
- (d) Minimum size limit: 18 inches total length.

5.26. Gulf Croaker and Sargo in the Salton Sea.

- (a) Open season: All year.
- (b) Daily bag limit: Six each species.

- (c) Possession limit: 12 each species.
- (d) Size limit: None.

5.30. Crappie.

See Section 5.82 for the combined sunfish and crappie bag limit regulations.

5.35. Crayfish.

- (a) Open season: All year, except for closures listed in subsection (d) of this Section.
- (b) Limit: No limit.
- (c) Methods of take: Crayfish may be taken only by hand, hook and line, dip net or with traps not over three feet in greatest dimension. Any other species taken shall be returned to the water immediately. Traps need not be closely attended.
- (d) Closures for Protection of Shasta Crayfish: Rock Creek (in the Hat Creek Drainage in Shasta County), Fall River upstream of Spring Creek Bridge, Lava Creek, Tule River and all connected waters upstream of Little Tule River, Sucker Springs Creek, Crystal Lake, Rising River and Rising River Lake are closed to take and possession of crayfish. (See Section 4.30 for prohibition against crayfish use for bait in sections of the Pit River).
- (e) The season closures in Chapter 3 (District Trout and Salmon Special Regulations) do not apply to crayfish fishing with methods other than hook and line (see sections 7.00 and 7.50(a)(3)).

5.37. Grass Carp.

- (a) No grass carp may be taken or possessed at any time, except that any grass carp inadvertently taken must be immediately returned unharmed to the water.
- (b) Exception for Siskiyou and Shasta Counties for any waters, within the Sacramento River drainage above and including Lake Shasta: All grass carp taken shall be killed immediately by removing the head and shall be retained by the angler. The angler shall notify CDFW that he/she has taken and possesses a grass carp by calling CDFW's telephone number (1-530-225-2278) as soon as possible, but not more than 24 hours after taking the grass carp.

5.40. Lamprey.

- (a) Open season: All year, except for closures listed under district or special regulations.
- (b) Limit: 5.
- (c) Methods of take: Lamprey may be taken only by hand, hook and line, spear, bow and arrow fishing tackle, or dip net.
- (d) The season closures in Chapter 3 (District Trout and Salmon Special Regulations) do not apply to lamprey fishing with methods other than hook and line (see sections 7.00 and 7.50(a)(3)).

5.41. Landlocked Salmon.

- (a) Open season: All year
- (b) Daily bag limit: Five

- (c) Possession limit: Ten
- (d) Size limit: None.
- (e) See exceptions in Section 7.50(b) for Bucks Lake, Lake Pardee, New Bullards Bar Reservoir, upper Scotts Flat Reservoir, and Trinity Reservoir.

5.45. Marine Fin Fish, Mollusks and Crustaceans.

Marine fin fish, mollusks and crustaceans taken in lagoons and tidal waters are subject to the bag and possession limits established for the Ocean and San Francisco Bay District (beginning with Section 27.00). See the Ocean Sport Fishing Regulations booklet.

5.50. Mountain Whitefish.

- (a) Open season: No mountain whitefish may be taken in any water except when trout may be taken in such water.
- (b) Limit: Five.

5.51. Northern Pike.

No northern pike, dead or alive, may be released into any water at any time. All northern pike taken shall be killed immediately by removing the head and shall be retained by the angler. The angler shall notify CDFW that he/she has taken and possesses a northern pike by calling CDFW's CalTIP telephone number (1-888-CDFW-CAL-TIP) as soon as possible, but not more than 24 hours after taking the northern pike. The angler shall maintain the head and body of the fish in a refrigerated or frozen condition, whenever possible, until CDFW collects the northern pike.

5.60. Reptiles.

- (a) Only the following reptiles may be taken under the authority of a sportfishing license, subject to the restrictions in this section. No sportfishing license is required for the sport take of any rattlesnake, but bag and possession limits do apply. No reptiles shall be taken from ecological reserves designated by the commission in Section 630 or from state parks, or national parks or monuments.
- (b) Limit: The limit for each of the species listed below is two, unless otherwise provided. Limit, as used in this section, means daily bag and possession limit.
 - (1) Painted turtle *(Chrysemys picta)*: Limit: No limit.
 - (2) Pond slider (*Trachemys*) scripta): Limit: No limit.
 - (3) Spiny softshell (*Apalone spinifera*): Limit: No limit.
 - (4) Western banded gecko (Coleonyx variegatus), except San Diego banded gecko (Coleonyx variegatus abbotti): See Special Closure (f)(1)
 - (5) Desert iguana (*Dipsosaurus dorsalis*)
 - (6) Common chuckwalla (*Sauromalus ater*)
 - (7) Zebra-tailed lizard (*Callisaurus draconoides*)
 - (8) Desert spiny lizard (Sceloporus magister)
 - (9) Granite spiny lizard (Sceloporus orcutti)

- (10) Western fence lizard (Sceloporus occidentalis): Limit: Species No. 10-14 have a limit of twenty-five (25) in the aggregate
- (11) Common sagebrush lizard (Sceloporus graciosus): Limit: Species No. 10-14 have a limit of twenty-five (25) in the aggregate
- (12) Common side-blotched lizard (Uta stansburiana): Limit: Species No. 10-14 have a limit of twenty-five (25) in the aggregate
- (13) Western skink (*Plestiodon skiltonianus*): Limit: Species No. 10-14 have a limit of twenty-five (25) in the aggregate
- (14) Desert night lizard (Xantusia vigilis), except Sierra night lizard (Xantusia (vigilis) sierrae): See Special Closure (f)(2): Limit: Species No. 10-14 have a limit of twenty-five (25) in the aggregate
- (15) Long-tailed brush lizard (Urosaurus graciosus)
- (16) Ornate tree lizard (Urosaurus ornatus)
- (17) Baja California brush lizard (Urosaurus nigricaudus)
- (18) Desert horned lizard (Phrynosoma platyrhinos)
- (19) Pygmy short-horned lizard (*Phrynosoma douglassii*)
- (20) Great Basin collared lizard (Crotaphytus bicinctores)
- (21) Mearns' rock lizard (Petrosaurus mearnsi)
- (22) Baja California collared lizard (Crotaphytus vestigium)
- (23) Long-nosed leopard lizard (Gambelia wislizenii)
- (24) Gilbert's skink (Plestiodon gilberti)
- (25) Tiger whiptail (Aspidoscelis tigris)
- (26) Southern alligator lizard (*Elgaria multi-carinata*)
- (27) Northern alligator lizard (Elgaria coerulea)
- (28) Northern rubber boa (*Charina bottae*): See Special Closure (f)(3)
- (29) Northern three-lined boa (*Lichanura orcutti*)
- (30) Ring-necked snake (Diadophis punctatus), except Regal ring-necked snake (Diadophis punctatus regalis): See Special Closure (f)(4)
- (31) Common sharp-tailed snakes (Contia tenuis)
- (32) Forest sharp-tailed snake (Contia longicauda)
- (33) Spotted leaf-nosed snake (Phyllorhynchus decurtatus)
- (34) North American racer (Coluber constrictor)
- (35) Coachwhip (Coluber flagellum), except San Joaquin Coachwhip (Coluber (Masticophis) flagellum ruddocki): See Special Closure (f)(5)
- (36) Striped whipsnake (Coluber taeniatus)
- (37) Striped racer (Coluber lateralis), except Alameda striped racer (whipsnake) (Coluber (Masticophis) lateralis euryxanthus): See Special Closure (f)(6)
- (38) Western patch-nosed snake (*Salvado-ra hexalepis*), except coast patch-nosed snake (*Salvadora hexalepis virgultea*): See Special Closure (f)(7)

- (39) Glossy snake (Arizona elegans), except California glossy snake (Arizona elegans occidentalis): See Special Closure (f)(8)
- (40) Gophersnake (*Pituophis catenifer*): Limit: Four (4)
- (41) California kingsnake (*Lampropeltis californiae*): Limit: Four (4)
- (42) California mountain kingsnake (Lampropeltis zonata), except San Diego mountain kingsnake (Lampropeltis zonata pulchra) and San Bernardino mountain kingsnake (Lampropeltis zonata parvirubra): Limit: One (1). See Special Closure: (f)(9)
- (43) Long-nosed snake (Rhinocheilus lecontei)
- (44) Common gartersnake (*Thamnophis sirtalis*), except San Francisco gartersnake (*Thamnophis sirtalis tetrataenia*) and South Coast gartersnake (*Thamnophis sirtalis spp.*): See Special Closure (f)(10)
- (45) Terrestrial gartersnake (Thamnophis elegans)
- (46) Sierra gartersnake (Thamnophis couchii)
- (47) Aquatic gartersnake (Thamnophis atratus)
- (48) Northwestern gartersnake (*Thamnophis ordinoides*)
- (49) Checkered gartersnake (Thamnophis marcianus)
- (50) Western groundsnake (Sonora semiannulata)
- (51) Western shovel-nosed snake (Chionactis occipitalis)
- (52) Western black-headed snake (Tantilla planiceps)
- (53) Smith's black-headed snake (Tantilla hobartsmithi)
- (54) Sonoran lyresnake (Trimorphodon lambda)
- (55) California lyresnake (Trimorphodon lyrophanes)
- (56) Desert nightsnake (Hypsiglena chlorophaea)
- (57) Coast nightsnake (Hypsiglena ochrorhyncha)
- (58) Western threadsnake (Rena humilis)
- (59) Western diamond-backed rattlesnake (Crotalus atrox)
- (60) Mohave rattlesnake (Crotalus scutulatus)
- (61) Western rattlesnakes (Crotalus oreganus)
- (62) Speckled rattlesnake (Crotalus mitchellii)
- (63) Sidewinders (Crotalus cerastes)
- (64) Panamint rattlesnake (Crotalus stephensi)(65) Red diamond rattlesnake (Crotalus ru-
- *ber*): Limit: Zero (0) (c) Open season: All year.
- (d) Hours: Reptiles may be taken at any time of day or night.
- (e) Methods of take:
 - Reptiles may be taken only by hand, except as provided in subsections (e)(2) and
 below, or by the following hand-operated devices:
 - (A) Lizard nooses.
 - (B) Snake tongs.
 - (C) Snake hooks.
 - (2) Rattlesnakes may be taken by any method.
 - (3) Turtles may be taken by hook and line.

Fishing methods described in Section 2.00 apply to the take of spiny softshell turtles, slider turtles and painted turtles.

- (4) It is unlawful to use any method or means of collecting that involves breaking apart of rocks, granite flakes, logs or other shelters in or under which reptiles may be found.
- (f) Special Closures:
 - (1) No geckos (*Coleonyx variegatus*) may be taken in San Diego County south and west of Highway 79 to its junction with County Road S-2, and south and west of County Road S-2 to the eastern San Diego County border.
 - (2) No night lizards (*Xantusia vigilis*) may be taken in Kern County.
 - (3) No rubber boas (Charina bottae or Charina umbratica) may be taken in Kern, Los Angeles, Riverside, and San Bernardino counties.
 - (4) No ring-necked snakes (*Diadophis punc-tatus*) may be taken in San Bernardino and Inyo counties.
 - (5) No coachwhips (Coluber) flagellum) may be taken in the following counties: Alameda, Contra Costa, Fresno, Kern, Kings, Merced, Monterey, San Benito, San Joaquin, San Luis Obispo, Santa Barbara, Stanislaus, and Tulare.
 - (6) No striped racers (Coluber) lateralis) may be taken in Alameda and Contra Costa counties.
 - (7) No patch-nosed snakes (Salvadora hexalepis) may be taken in the following counties: Los Angeles, Orange, Riverside, San Bernardino, San Diego, San Luis Obispo, Santa Barbara, and Ventura.
 - (8) No glossy snakes (Arizona elegans) may be taken in the following counties: Alameda, Fresno, Imperial (west of Hwy 111), Kern, Los Angeles, Riverside (southwest of Hwy 111 and I-10), San Benito, San Bernardino (West of I-215 and Hwy 138), San Diego, San Joaquin, San Luis Obispo, Santa Barbara, Santa Clara and Tulare.
 - (9) No California mountain kingsnakes (Lampropeltis zonata) may be taken in Imperial, Los Angeles, Orange, Riverside, San Bernardino, San Diego, and Ventura counties.
 - (10) No common gartersnakes (*Thamnophis sirtalis*) may be taken in San Mateo, Los Angeles, Orange, Riverside, San Diego, and Ventura counties.

5.65. Shad, American.

- (a) Open season: All year, except for closures listed under special regulations.
- (b) Limit: Twenty-five.
- (c) Methods of take: Shad may be taken only by angling, except that a dip net may be used in the Valley District.

5.70. Splittail, Sacramento.

(a) Open season: All year, except for closures listed under district or special regulations.(b) Limit: Two (c) Methods of take: Splittail may be only taken by angling.

5.75. Striped Bass.

- (a) Open season: All year except for closures listed in special regulations.
- (b) Limit: Two, except in waters listed in (d) below.
- (c) Minimum size: 18 inches total length except in waters listed in (d) below.
- (d) Exceptions:
 - In the Colorado River District, the Southern District (except Lake Elsinore), and New Hogan, San Antonio and Santa Margarita lakes
 - (A) Limit: Ten.
 - (B) Minimum size: No size limit.
 - (2) Lake Elsinore has the limit and minimum size shown in (b) and (c) above.
- (e) For the purpose of these regulations, any striped bass hybrid with white bass is considered to be striped bass.

5.79. White Sturgeon Report Card and Tagging Requirements for Inland Waters.

- (a) Sturgeon Fishing Report Card Required. All anglers must have a valid Sturgeon Fishing Report Card in their possession while fishing for or taking white sturgeon. Cardholders must complete and return the card pursuant to regulations in this Section and in Section 1.74.
- (b) Tagging and Recording Requirements for Retained Fish. A Sturgeon Fishing Report Card includes detachable tags that shall be used to tag any white sturgeon that is taken and retained in the sport fishery. Any white sturgeon possessed by any person shall be tagged.
 - Upon taking and retaining a white sturgeon, the cardholder shall immediately record the following information:
 - (A) The fishing location, time of catch and length of the fish shall be recorded legibly and permanently in the appropriate spaces on the tag. The cardholder shall immediately and completely punch out the date of catch (month and day) on the sturgeon tag. Tags shall be used in sequential order.
 - (B) The month, day, fishing location and length of the fish shall be recorded in the appropriate spaces on the Sturgeon Fishing Report Card which corresponds to the number on the tag.
 - (2) Immediately after recording the information above, the cardholder shall remove and completely detach the tag from the card and affix it to the white sturgeon. Cardholders shall not wait until completion of fishing activity to tag any white sturgeon in possession.
 - (3) The tag shall be securely fastened to the fish. To affix the tag, a "zip tie", string, line or other suitable material shall be passed through the tag at the location specified on the sturgeon tag and attached to the fish.

- (4) Tags shall not be removed from the report card until immediately prior to affixing to a white sturgeon. Any tags detached from the report card and not affixed to a white sturgeon shall be considered used and therefore invalid. No person shall possess any used or otherwise invalid sturgeon tags.
- (5) Records of Prior Activity. All tags must be accounted for at all times by entry of a record on the Sturgeon Fishing Report Card corresponding to all tags that are not in possession. Any tag that was lost or destroyed shall be recorded as such on the corresponding line on the Sturgeon Fishing Report Card.
- (6) If the sturgeon has a department reward disk attached, write the reward disk number in the space provided on the report card.
- (c) Reporting Requirements for Released Fish.
 - Whenever the cardholder catches and releases a sturgeon, the cardholder shall immediately record the month, day, location code, and species of sturgeon.
 - (2) If all lines in the "sturgeon released" field of the report card are filled, any additional sturgeon caught and released need not be recorded on the card.
 - (3) If the sturgeon has a department reward disk attached, write the reward disk number in the space provided on the report card.

- (d) Sturgeon tags must be left affixed to the fish in place, including while stored at a residence or non-transient location, until the fish is processed for immediate consumption.
- (e) The annual fee for the Sturgeon Fishing Report Card is specified in Section 701, Title 14, CCR.

Sturgeon Fishing Closure Note:

The Sacramento River from the Keswick Dam down to the Hwy 162 Bridge is closed to sturgeon fishing all year. No take or possession of sturgeon is allowed in this closed area. There will be no allowance for any catch and release fishing that targets sturgeon in this closed area of the Sacramento River. As a reminder, Section 1.80 defines take as "Hunt, pursue, catch, capture or kill fish, amphibians, reptiles, mollusks, crustaceans or invertebrates or attempting to do so."

5.80. White Sturgeon.

- (a) Open season: All year, except for closures listed under special regulations.
- (b) Daily and annual bag limit: One fish per day. Three fish per year statewide.
- (c) Size limit: No fish less than 40 inches fork length or greater than 60 inches fork length may be taken or possessed.
- (d) Methods of take: Only one single point, single shank, barbless hook may be used on a line when taking sturgeon. The sturgeon must voluntarily take the bait or lure inside its mouth. No sturgeon may be taken by trolling, snagging or by the use of firearms.

Sturgeon may not be gaffed, nor shall any person use any type of firearm or snare to take any sturgeon.

For the purposes of this section, a snare is a flexible loop made from any material that can be tightened like a noose around any part of the fish.

- (e) Removal from water: Any sturgeon greater than 68 inches fork length may not be removed from the water and shall be released immediately.
- (f) Report card required: Any person fishing for or taking sturgeon shall have in their possession a nontransferable Sturgeon Fishing Report Card issued by CDFW and shall adhere to all reporting and tagging requirements for sturgeon defined in Sections 1.74 and 5.79, Title 14, CCR.
- (g) Special North Coast District Sturgeon Closure (Humboldt, Del Norte, Trinity and Siskiyou cos.). It is unlawful to take any sturgeon in the North Coast District at any time.
- (h) For regulations on take and possession of sturgeon in ocean waters as defined in Section 27.00, see Sections 27.90, 27.91, and 27.95
- (i) Special Sierra and Valley District Sturgeon Closure from January 1 to December 31 (Shasta, Tehama, Butte, and Glenn cos.)
 - (1) Sacramento River from Keswick Dam to the Highway 162 Bridge.
 - (A) It is unlawful to take any sturgeon.
 - (B) It is unlawful to use wire leaders.
 - (C) It is unlawful to use lamprey or any type of shrimp as bait.

STURGEON REGULATIONS

Sturgeon Tagging Requirement

Sturgeon anglers are required to legibly and permanently write the date, time, location, and length, on each sturgeon tag immediately after retaining a sturgeon. Anglers shall also physically punch out the date and month printed on each tag immediately after retaining a sturgeon. Any sturgeon retained must be tagged. (CCR, T-14, sections 5.79 and 27.92)

Size limit

Only white sturgeon between 40 and 60 inches fork length may be retained. The fish must be measured from the nose to the tail fork. (CCR, T-14, sections 5.80 and 27.90)

Bag and possession limit

The bag limit for white sturgeon is one fish per day, three fish per year, statewide. The possession limit is one fish. (CCR, T-14, sections 5.80 and 27.90)

Methods of take

Only one single barbless hook may be used on a line when taking sturgeon. Use of a snare to take any sturgeon is prohibited. A snare is a flexible loop made from any material that can be tightened like a noose around any part of the fish. (CCR, T-14, sections 5.80 and 27.90)

Removal from water

Any white sturgeon greater than 68 inches fork length may not be removed from the water and shall be released immediately. (CCR, T-14, sections 5.80 and 27.90)

Green sturgeon may not be removed from the water and shall be released immediately. (CCR, T-14, sections 5.81 and 27.91)

Special Yolo Bypass Flood Control System Sturgeon Closure

It is unlawful to take any sturgeon in the Yolo Bypass, Toe Drain Canal, and Tule Canal upstream of Lisbon Weir at any time.



(j) Special Yolo Bypass Flood Control System Sturgeon Closure. It is unlawful to take any sturgeon in the Yolo Bypass, Toe Drain Canal, and Tule Canal upstream of the Lisbon Weir at any time.

5.81. Green Sturgeon.

- (a) Green sturgeon may not be taken or possessed.
 (b) Green sturgeon may not be removed from the water and shall be released immediately.
- (c) Green sturgeon taken and released incidentally to white sturgeon fishing shall be reported on a Sturgeon Fishing Report Card issued by the department, in accordance with procedures defined in Sections 1.74 and 5.79, Title 14, CCR.

5.82. Sunfish and Crappie.

- (a) Open season: All year, except for closures listed under district or special regulations.
- (b) Limit: Combined bag limit of twenty-five sunfish and crappie of all species, except in:
 (1) Barrett and Upper Otay Lakes (San Diego County): zero bag limit for all species.
- (c) Size Limit: No size limit, except at Hodges and El Capitan Lakes (San Diego County), where the crappie minimum size limit is 10 inches, total length.

5.83. Tilapia.

- (a) Open season: All year, except for closures listed under district or special regulations.
- (b) Limit: No limit.

5.85. Trout and Salmon.

See Chapter 3, District Trout, Salmon and Special Regulations.

5.86. Hoopa and Yurok Indian Salmon Possession Limit.

It is unlawful for any person to possess more than one daily bag or possession limit of fish except as follows: Eligible Hoopa Valley and Yurok Reservation Indians, as defined in Chapter 1, Part 250, Title 25, CFR-Indian Fishing, Hoopa Valley Reservation and Yurok Reservation-Department of the Interior; may possess more than two salmon outside boundaries of the Hoopa Valley Reservation, provided:

(a) Such eligible Indians possess and display upon demand by any officer authorized to enforce this section their Indian Fishers identification card. (b) All fish are possessed for subsistence or ceremonial purposes and are clearly marked by removing the dorsal fin prior to transporting them from the reservation.

It shall be unlawful to sell or possess for sale any salmon marked pursuant to this section.

5.87. North Coast Salmon Report Card Requirement.

- (a) Report Card Required in Waters of the Klamath-Trinity River System and the Smith River. All anglers must have a North Coast Salmon Report Card in their possession while fishing for or taking salmon in waters of the Klamath-Trinity River System and the Smith River, and must complete and return the card pursuant to regulations in this Section and in Section 1.74.
- (b) Prior to beginning fishing activity, the cardholder shall record the month, day, and fishing location on the first available line on the report card.
- (c) For the Klamath-Trinity River System: Whenever the cardholder lands (either retains or releases) a Chinook salmon, the angler shall immediately record whether the fish was an adult or a jack, and whether the fish has an adipose fin present. Whenever the cardholder releases a Coho salmon, the angler shall immediately record whether the maxillary is present or absent.
- (d) For the Smith River: Whenever the cardholder lands (either retains or releases) a Chinook salmon, the angler shall immediately record whether the fish was an adult or a jack, and whether the fish has an adipose fin or left ventral fin present.
- (e) Whenever the cardholder moves to another fishing location, the angler shall record the month, day, and location on the next line on the report card.
- (f) In the Klamath-Trinity River System and Smith River, a jack Chinook salmon is defined as any Chinook salmon that is less than 22 inches total length.
- (g) In the event an angler fills in all lines and returns a North Coast Salmon Report Card, an additional card may be purchased. See Section 1.74.
- (h) The annual fee for the North Coast Salmon Report Card is specified in Section 701, Title 14, CCR

5.88. Steelhead Report and Restoration Card Requirements for Inland Waters. (a) Steelhead Fishing Report and Rest

- (a) Steelhead Fishing Report and Restoration Card Required. All anglers must have a Steelhead Fishing Report and Restoration Card in their possession while fishing for or taking steelhead in anadromous waters, as defined in Section 1.04. Anglers must complete and return the card pursuant to regulations in this Section and in Section 1.74. For purposes of these regulations, a steelhead trout is defined as any rainbow trout greater than 16 inches in length found in anadromous waters.
- (b) Prior to beginning fishing activity, the cardholder must record the month, day, and location code on the first available line on the report card.
- (c) When a hatchery steelhead is retained, the cardholder must immediately mark the appropriate field.
- (d) When the cardholder moves to another location code, or finishes fishing for the day, the angler must immediately record on the card the number of wild and hatchery steelhead that were released from that location.
- (e) In the event an angler fills in all lines and returns a Steelhead Fishing Report and Restoration Card, an additional card must be purchased to continue to fish for steelhead. See Section 1.74.
- (f) The annual fee for the Steelhead Fishing Report and Restoration Card is specified in Section 7380 of the Fish and Game Code.

5.90. White Bass.

- (a) Open season: All year.
- (b) Limit: No limit. No live white bass may be possessed or transported. Any white bass taken must immediately be killed by removing the head or cutting through the gills, except at Lake Nacimiento (San Luis Obispo County) where any white bass taken must immediately be released into the water or killed by removing the head or cutting through the gills.

5.91. Yellow Perch.

- (a) Open season: All year, except for closures listed under district or special regulations.
- (b) Limit: No limit.

5.93. Fully Protected Fishes.

None of the following fishes may be taken or possessed at any time: Colorado pikeminnow, Mohave chub, Lost River sucker, Modoc sucker, shortnose sucker, humpback sucker, Owens pupfish, unarmored threespine stickleback, rough sculpin, bonytail, Owens tui chub, Cottonball Marsh pupfish and desert pupfish.

5.95. Other Species.

Other species of fish may be taken in any number and at any time of the year by angling, except for closures and restrictions listed under district special regulations.

CALIFORNIANS TURN IN POACHERS & POLLUTERS

If you see someone poaching or polluting, immediately call CalTIP at our toll-free number, 24 hours a day, seven days a week. You don't have to give us your name. Help Fish and Wildlife stop the senseless waste of our fish & wildlife resource. **Together we can make a difference!**

1 (888) 334-CALTIP (2258)



CHAPTER 3: TROUT, SALMON AND SPECIAL REGULATIONS

ARTICLE 1. DISTRICT DEFINITIONS

6.31. North Coast District Definition.

The North Coast District consists of the inland waters of all of Trinity, Humboldt and Del Norte counties and the portion of Siskiyou County northwest of a line drawn between Mt. Eddy and the Black Butte Summit railroad crossing of Interstate 5 and west of Interstate 5 between the railroad crossing and Weed, and west of Highway 97 between Weed and the Oregon border.

6.32. North Central District Definition. The North Central District consists of the inland waters of all of Marin, Napa, Sonoma, Lake and Mendocino counties.

6.33. South Central District Definition.

The South Central District consists of the inland waters of all of Monterey, San Benito, San Francisco, San Luis Obispo, San Mateo, Santa Clara and Santa Cruz counties; all of Alameda County west of Interstate 680, and that portion of Alameda County which is both east of Interstate 680 and south of Interstate 580; all of Contra Costa County west of Interstate 80, and that portion of Contra Costa County which is both south of Highway 4 and west of Interstate 680.

6.34. Southern District Definition.

The Southern District consists of the inland waters of all of Los Angeles, Orange, San Diego, Santa Barbara and Ventura counties and those portions of Riverside and San Bernardino counties outside of the Colorado River District (see section 6.37).

6.35. Sierra District Definition.

The Sierra District consists of all of Modoc, Lassen, Shasta, Sierra, Plumas, Alpine, Inyo and Mono counties; Tulare County east of the west boundaries of Sequoia National Forest and Sequoia National Park; Fresno County east of the west boundaries of Sierra and Sequoia National Forests (excluding Pine Flat Lake); Madera County east of the west boundary of Sierra National Forest; Mariposa, Tuolumne, Calaveras, Amador, El Dorado, Placer and Nevada counties east of Highway 49 (excluding Don Pedro, McClure and New Melones lakes); the portion of Siskiyou County southeast of a line drawn between Mt. Eddy and the Black Butte summit railroad crossing of Interstate 5 and east of Interstate 5 between the railroad crossing and Weed and east of Highway 97 between Weed and the Oregon border; and Tehama County excluding Black Butte Lake.

Those waters excluded above are part of the Valley District (see section 6.36).

6.36. Valley District Definition.

The Valley District consists of all of Butte, Colusa, Glenn, Kern, Kings, Merced, Sacramento, San Joaquin, Solano, Stanislaus, Sutter, Yolo and Yuba counties; Tulare County west of the west boundaries of Sequoia National Forest and Sequoia National Park; Fresno County west of the west boundaries of Sierra and Sequoia National Forests (including all of Pine Flat Lake); Madera County west of the west boundary of the Sierra National Forest; Amador, Calaveras, El Dorado, Mariposa, Nevada, Placer and Tuolumne counties west of Highway 49 (including all of Don Pedro, McClure and New Melones lakes); that portion of Alameda County which is both east of Interstate 680 and north of Interstate 580: and all of Contra Costa County east of Interstate 680 and that portion of Contra Costa County which is both north of Highway 4 and east of Interstate 80; and all of Black Butte Lake.

6.37. Colorado River District Definition.

The Colorado River District consists of Imperial County and those portions of Riverside and San Bernardino counties lying south and east of the following line: Starting at the intersection of Highway 86 with the north boundary of Imperial County; north along Highway 86 to its intersection with Interstate 10; east along Interstate 10 to its intersection with Cottonwood Springs Road; north along Cottonwood Springs Road and the Mecca Dale Road to Amboy; east along old Highway 66 to its intersection with Interstate 40; east along Interstate 40 to its intersection with Highway 95; and north along Highway 95 to the California-Nevada boundary. All of the Coachella Canal and Lake Cahuilla are included in this District.

STAY CONNECTED

Having your e-mail address and mobile number will enable the CDFW to send you information you can use, such as license renewal and courtesy report card deadline reminders, and California fishing information. When purchasing a license from a license agent or when you log in to the Online License Service, update your communication preferences and provide your e-mail address and mobile number.

Fish and Game Code, Section 1050.6, and California Government Code. Section 11015.5, prohibit the CDFW from selling or sharing your personal information with any third party.

STEELHEAD FISHING REPORT CARD

1

Anglers must have a nontransferable Steelhead Fishing Report and Restoration Card issued by the department in their possession while fishing for steelhead trout in anadromous waters. For purposes of this regulation, a steelhead trout is defined as any rainbow trout greater than 16 inches in length found in anadromous waters. Anglers must record, with a ball point pen, the month, day, location fished, number of steelhead caught and kept, and number of steelhead caught and released. Month, day and location must be recorded EVEN IF NO STEELHEAD WERE CAUGHT.

A report-restoration card shall be valid for the calendar year. When the card is completely filled-in, a person may purchase another card. Anglers are required by law to return Steelhead Fishing Report and Restoration cards to the Department of Fish and Wildlife by January 31 of the year following the card expiration. Example: 2018 cards are to be returned by January 31, 2019.

ATTENTION ALL INLAND SALMON ANGLERS

FGC Section 8226. Relinguishment of Salmon Head for the Recovery of Coded-Wire-Tag

Upon request by an authorized agent or As a reminder it is illegal to intentionally employee of the department a person in conceal, cull or possess a salmonid in possession of a salmon with a missing adipose fin shall immediately relinquish the head of the salmon to the department.

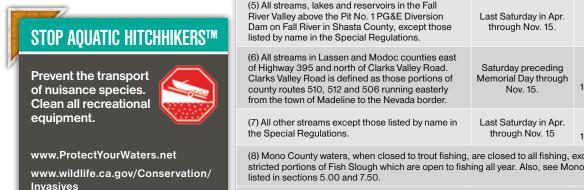
a condition such that species, size and the presence of an adipose fin cannot be determined. (CCR T-14, Section 1.45)

ARTICLE 2. DISTRICT GENERAL REGULATIONS

7.00. District General Regulations.

Unless otherwise provided, waters shown as open to trout fishing in subsections (a) through (g) below, are open to fishing for other species. Gear restrictions listed in this section apply to the take of all species of fish unless otherwise noted. Every body of water listed in subsections (a) through (g) of Section 7.00 (below) is closed to all fishing, except during the open season as shown. Unless otherwise provided, waters closed to trout fishing are closed to fishing for all other species, except that these closures do not apply to fishing for amphibians (see Section 5.05), freshwater clams (see Section 5.20), crayfish (see Section 5.35), and lamprey (see Section 5.40), using legal fishing methods other than hook-and-line fishing, and saltwater clams, crabs, ghost shrimp, and blue mud shrimp (see Ocean Regulations Booklet Sections 29.20 to 29.87). Crabs may only be taken using hoop nets or by hand, and Dungeness crab may only be taken within the North Coast District and Sonoma and Mendocino counties.

Daily bag and possession limits, unless otherwise provided, mean the total number of trout. Unless otherwise provided, no more than one daily bag limit may be possessed. Coho (silver) salmon may not be taken in any of the waters of the State, except in Lake Oroville and Oroville-Thermalito Complex (Diversion Pool, Forebay, and Afterbay) and the Feather River from the Diversion Pool Dam to the Fish Barrier Dam. Incidentally hooked Coho (silver) salmon, except those in Lake Oroville and Oroville-Thermalito Complex (Diversion Pool, Forebay, and Afterbay) and the Feather River from the Diversion Pool Dam to the Fish Barrier Dam, must be immediately released unharmed to the waters where they are hooked. In waters where the bag limit for trout is zero, fish for which the bag limit is zero must be released unharmed, and should not be removed from the water. These waters may also be subject to restrictions on fishing methods and gear (sections 2.00 through 2.45), fishing hours (section 3.00), and the use of bait (sections 4.00 through 4.30).



(9) SPECIAL BROOK TROUT BONUS BAG AND POSSESSION LIMIT

DISTRICT GENERAL REGULATIONS

AREA OR BODY OF WATER	OPEN SEASON AND SPECIAL REGULATIONS	DAILY BAG AND Possession limit	
(a) North Coast District			
(1) All lakes and reservoirs except those listed by name in the Special Regulations.	All year.	5 trout per day. 10 trout in possession	
(2) Anadromous waters of the Klamath and Trinity River Systems, and those entering the ocean south of Humboldt Bay, which are not listed in the Special Regulations.	Closed to all f	ishing all year.	
(3) All anadromous waters tributary to Humboldt Bay, and north of Humboldt Bay, except those of the Klamath and Trinity River systems and those listed by name in the Special Regulations.	Fourth Saturday in May through Oct. 31. Only artificial lures with barbless hooks may be used.	2 hatchery trout or hatchery steelhead* 4 hatchery trout or hatchery steelhead* ir possession. Closed to the take of salmon.	
(4) All streams except anadromous waters and those listed by name in the Special Regulations.	Last Saturday in Apr. through Nov. 15.	5 trout per day. 10 trout in possession	
(NOTE: A list of the non-anadromous waters opened to trout fishing (STREAMS AND PORTIONS OF STREAMS NOT LISTED IN THE SPECIAL REGULATIONS THAT ARE OPEN TO TROUT FISHING FROM THE LAST SATURDAY IN APR. THROUGH NOV. 15 (NEW 6-12-98), which is incorporated by reference herein) is available from the Department's Region 1 Office, 601 Locust Street, Redding, CA 96001 Telephone: (530) 225-2300).			
(5) SPECIAL BROOK TROUT BONUS BAG AND POSS DAY LESS THAN 8 INCHES TOTAL LENGTH MAY BE OTHER DAILY BAG AND POSSESSION LIMITS SPECI	TAKEN AND POSSESSED	IN ADDITION TO THE	
(b) Sierra District			
(1) All rivers and associated tributaries above Lake Shasta.	Closed to the	take of salmon.	
(2) Anadromous waters of Tehama and Shasta counties not listed in the Special Regulations. (Sec- tion 7.50). (See subsections (b)(156) and (b)(156.5) of Section 7.50, regarding the Sacramento River.)	Last Saturday in Apr. through Nov. 15. Only artificial lures and barbless hooks may be used.	2 hatchery trout or hatchery steelhead* 4 hatchery trout or hatchery steelhead* ir possession. Closed to the take of salmon.	
(3) All lakes and reservoirs except those in the Fall River Valley, those in Inyo and Mono counties and those listed by name in the Special Regulations.	All year.	5 trout per day. 10 trou in possession.	
(4) All streams, lakes and reservoirs in Inyo and Mono counties, except those listed by name in the Special Regulations.	Last Saturday in Apr. through Nov. 15.	5 trout per day. 10 trout in possession	
(5) All streams, lakes and reservoirs in the Fall River Valley above the Pit No. 1 PG&E Diversion Dam on Fall River in Shasta County, except those listed by name in the Special Regulations.	Last Saturday in Apr. through Nov. 15.	2 trout	
(6) All streams in Lassen and Modoc counties east of Highway 395 and north of Clarks Valley Road. Clarks Valley Road is defined as those portions of county routes 510, 512 and 506 running easterly from the town of Madeline to the Nevada border.	Saturday preceding Memorial Day through Nov. 15.	5 trout per day. 10 trout in possession	
(7) All other streams except those listed by name in the Special Regulations.	Last Saturday in Apr. through Nov. 15	5 trout per day. 10 trout in possession	
(8) Mono County waters, when closed to trout fishing	are closed to all fishing	except for the upre-	

(8) Mono County waters, when closed to trout fishing, are closed to all fishing, except for the unrestricted portions of Fish Slough which are open to fishing all year. Also, see Mono County waters

2018-2019 CALIFORNIA FRESHWATER SPORT FISHING REGULATIONS

TROUT, SALMON AND SPECIAL REGULATIONS 23

DISTRICT GENERAL REGULATIONS (CONTINUED)

AREA OR BODY OF WATER

OPEN SEASON AND Special regulations

DAILY BAG AND Possession Limit

(A) IN SIERRA DISTRICT WATERS OF SISKIYOU, SHASTA AND TEHAMA COUNTIES, UP TO 10 BROOK TROUT PER DAY LESS THAN 8 INCHES TOTAL LENGTH MAY BE TAKEN AND POS-SESSED IN ADDITION TO THE OTHER DAILY BAG AND POSSESSION LIMITS SPECIFIED FOR THE SIERRA DISTRICT.

(B) IN THE SIERRA DISTRICT SOUTH OF INTERSTATE 80, UP TO 10 BROOK TROUT PER DAY LESS THAN 10 INCHES TOTAL LENGTH MAY BE TAKEN AND POSSESSED IN ADDITION TO THE OTHER DAILY BAG AND POSSESSION LIMITS SPECIFIED FOR THE SIERRA DISTRICT. THIS ALLOWANCE DOES NOT INCLUDE RED LAKE IN ALPINE COUNTY OR KIRMAN, LANE OR ROOSEVELT LAKES IN MONO COUNTY.

(c) North Central District		
(1) All lakes and reservoirs except those listed by name in the Special Regulations.	All year.	5 trout
(2) All streams except those listed by name in the Special Regulations.	Closed to all fishing all year.	
(3) The tidewaters of all streams except those listed by name in the Special Regulations. Note: Some waters within this district are tide waters regulated by regulations for the ocean and San Francisco Bay District (see sections 1.53 and 27.00)	Closed to all fishing all year.	
(d) Valley District		
(1) All lakes and reservoirs except those listed by name in the Special Regulations.	All year.	5 trout

CALIFORNIA FISHING Passport

Capture a Lifetime of Great Catches!

The California Fishing Passsport is available from your local CDFW office or California Fishing Passport Stamping Agent or Sponsor.

For program details Visit: wildlife.ca.gov/fishing/passport





Missed the printed edition? Ask about year-round digital opportunities.



TROUT, SALMON AND SPECIAL REGULATIONS

ANADROMOUS FISH IDENTIFICATION

IUN AREA OR BODY OF WATER



AREA OR BODY OF WATER	OPEN SEASON AND Special regulations	DAILY BAG AND Possession limit	
		2 hatchery trout or hatchery steelhead*	
(2) All anadromous waters except those listed by name in the Special Regulations (See definition of anadromous waters, Section 1.04).	All year.	4 hatchery trout or hatchery steelhead* in possession.	
		Closed to the take of salmon.	
(3) All streams except anadromous waters and those listed by name in the Special Regulations.	All year.	5 trout	
(e) South Central District			
(1) All lakes and reservoirs except those listed by name in the Special Regulations.	All year.	5 trout	
(2) That portion of any stream west of any Highway 1 bridge except those listed by name in the Special Regulations.	Dec. 1 through Mar. 7, but only on Sat., Sun., Wed., legal holidays and opening and closing days. Only barbless hooks may be used.	2 hatchery trout or hatchery steelhead* 4 hatchery trout or hatchery steelhead* in possession. Closed to the take of salmon.	
(3) All streams in Alameda, Contra Costa, and Santa Clara Counties except those listed by name in the Special Regulations.	Last Saturday in Apr. through Nov. 15.	5 trout	
(4) All other streams and portions of streams except those listed in subsection (e)(2) above or by name in the Special Regulations.	Closed to all fishing all year.		
(f) Southern District			
(1) All lakes and reservoirs except those listed by name in the Special Regulations.	All year.	5 trout	
(2) All streams except anadromous waters in San Diego County, and except those listed by name in the Special Regulations.	All year. Only artificial lures with barbless hooks may be used.	2 trout	
(3) All streams except anadromous waters in Los Angeles, Ventura, Santa Barbara, Orange, San Bernardino and Riverside Counties, and except those listed by name in the Special Regulations.	All year.	5 trout	
(4) All anadromous waters except those listed by name in the Special Regulations (See definition of anadromous waters, Section 1.04)	Closed to all fishing all year		
(5) All streams and tributaries (except those listed by name in the Special Regulations) above Twitch- ell Dam on the Cuyama River, above Bradbury Dam and below Gibraltar Dam on the Santa Ynez River; above Matilja Dam on Matilija Creek and above Wheeler Gorge Campground on NF Matilija Creek; and above Rindge Dam on Malibu Creek.	All year.	5 trout	
(g) Colorado River District			
(1) The Colorado River and its back waters.	All year.	10 trout	
(2) All other waters.	All year.	5 trout	
* Hatchery trout or steelhead have a healed adipose fin clip (adipose fin is absent). Unless otherwise provided, all other trout and steelhead must be immediately released. Wild trout or steelhead are			

DISTRICT GENERAL REGULATIONS (CONTINUED)

* Hatchery trout or steelhead have a healed adipose fin clip (adipose fin is absent). Unless otherwise provided, all other trout and steelhead must be immediately released. Wild trout or steelhead are those not showing a healed adipose fin clip (adipose fin present).

gray band at base of bottom teeth

ARTICLE 3. ALPHABETICAL LIST OF WATERS WITH SPECIAL FISHING REGULATIONS

7.50. Alphabetical List of Waters with Special Fishing Regulations.

(a) General Provisions:

- Every body of water listed below is closed to the take of salmon and salmon fishing, unless otherwise noted.
- (2) Unless otherwise provided, waters shown as open to trout or salmon fishing below, are open to fishing for other species. Every body of water listed below is closed to all fishing except during the open season as shown. Gear restrictions listed in this section apply to the take of all species of fish unless otherwise noted.
- (3) Unless otherwise provided, waters closed to trout or salmon fishing are closed to fishing for all other species, except that these closures do not apply to fishing for amphibians (see Section 5.05), freshwater clams (see Section 5.20), crayfish (see Section 5.35), and lamprey (see Section 5.40), using legal fishing methods other than hook-and-line fishing, and saltwater clams, crabs, ghost shrimp, and blue mud shrimp (see Ocean Regulations Booklet sections 29.20 to 29.87). Crabs may only be taken using hoop nets or by hand, and Dunge-

ness crab may only be taken within the North Coast District and Sonoma and Mendocino counties.

- (4) Daily bag and possession limits, unless otherwise noted, mean the total number of trout.
- (5) Unless otherwise provided, it is unlawful to possess more than one daily bag limit.
- (6) These waters may also be subject to restrictions on fishing methods and gear (sections 2.00 through 2.45), fishing hours (Section 3.00), and the use of bait (sections 4.00 through 4.30).

Note: The format for subsection 7.50(b) has been revised and is no longer regulatory verbatim.

AREA OR BODY OF WATER, OPEN SEASON, And special reglations	DAILY BAG AND Possession limit	AREA OR BODY OF WATER, OPEN SEASON, And special reglations	DAILY BAG AND Possession limit
(1) Alambique Creek (San Mateo Co.).		Season: Nov. 16 through the Friday preceding	
Season: Last Saturday in Apr. through Nov. 15.	5 trout	the last Saturday in Apr. Only artificial lures with	0 trout
(1.5) Alameda Creek and tributaries (Alameda and Santa Cla	ara cos.).	barbless hooks may be used. (5) American River (Sacramento Co.)	
(A) Alameda Creek and tributaries downstream of and Del Valle Reservoirs except for Arroyo Del V the Thiessen St. intersection with Vineyard Ave.		(A) From Nimbus Dam to the U.S. Geological Sur crossing about 300 yards downstream from the N	
Season: Closed to all fishing all year.		Closed to all fishing all year.	
 Arroyo Del Valle between Bernal Ave. an intersection with Vineyard Ave. 	d the Thiessen St.	(B) From the U.S. Geological Survey gauging st 300 yards down-stream from the Nimbus Hatch	ery fish rack site to the SMUD
Season: All year. Only artificial lures with barbless hooks may be used.	0 trout	power line crossing at the southwest boundary	2 hatchery trout or
(B) Alameda Creek tributaries upstream of San A Valle Reservoirs.	ntonio, Calaveras, and Del	Season: Jan. 1 through July 15. Only barbless hooks may be used.	hatchery steelhead.** 4 hatchery trout or hatchery steelhead**
Season: Last Saturday in Apr. through Nov. 15. Only artificial lures with barbless hooks may be used.	0 trout		in possession.
(2) Albion River (Mendocino Co.), Also see section 8.00(b).			2 hatchery trout or hatchery steelhead.**
Main stem below the confluence of South Fork	Albion		4 hatchery trout or
Season: Fourth Saturday in May through Mar. 31.	Albion. 2 hatchery trout or	Season: July 16 through Oct. 31. Only barbless hooks may be used.	hatchery steelhead** in possession. 2 Chinook salmon.
Only artificial lures with barbless hooks may be used from the fourth Saturday in May through Oct. 31.	hatchery steelhead.** 4 hatchery trout or hatchery	(C) From the SMUD power line crossing at the s	4 Chinook salmon in possession.
Only barbless hooks may be used from Nov.	steelhead** in possession.	Hoffman Park downstream to the Jibboom Stree	et bridge.
1 through Mar. 31. (3) Alder Creek (Mendocino Co.), Also see Section 8.00(b),			2 hatchery trout or hatchery steelhead.**
Main stem below Tramway Gulch.		Season: Jan. 1 through July 15.	4 hatchery trout or hatchery
Season: Fourth Saturday in May through			steelhead** in possession.
Mar. 31.			2 hatchery trout or hatchery steelhead.**
Only artificial lures with barbless hooks may be used from the fourth Saturday in May through Oct. 31.	2 hatchery trout or hatchery steelhead.** 4 hatchery trout or hatchery steelhead** in possession.	Season: July 16 through Dec. 31.	4 hatchery trout or hatchery steelhead** in possession. 2 Chinook salmon. 4 Chinook salmon in
Only barbless hooks may be used from Nov. 1 through Mar. 31.			possession.
(4) Almanor Lake tributaries (Lassen, Plumas and Shasta co	s.) upstream to the first lake.	(D) From the Jibboom Street bridge to the mout	
Season: Saturday preceding Memorial Day through Nov. 15.	5 trout per day. 10 trout in possession.	Season: Jan. 1 through July 15.	2 hatchery trout or hatchery steelhead.** 4 hatchery trout or hatchery
(4.5) American River, North Fork, Middle Fork, South Fork Lake (Placer, Eldorado, Amador, and Alpine cos.).	and their tributaries above Folsom		steelhead** in possession.
Season: Last Saturday in Apr. through Nov. 15.	5 trout per day. 10 trout in possession.		

AREA OR BODY OF WATER, OPEN SEASON,	DAILY BAG AND	AREA OR BODY OF WATER, OPEN SEASON,	DAILY BAG AND
AND SPECIAL REGLATIONS	POSSESSION LIMIT	AND SPECIAL REGLATIONS	POSSESSION LIMIT
	2 hatchery trout or	(13.5) Bass Lake (Siskiyou Co.).	
	hatchery steelhead.**	Season: Feb. 1 through Sept. 30.	5 trout
	4 hatchery trout or hatchery steelhead**	(14) Battle Creek (Shasta and Tehama cos.).	
Season: July 16 through Dec. 16.	in possession.	(A) From mouth to Coleman Fish Hatchery weir.	
	2 Chinook salmon.	Season: Closed to all fishing all year.	
	4 Chinook salmon in possession. 2 hatchery trout or	(B) From 250 feet upstream from the Coleman F Angel Falls (near Mineral) on the South Fork and the North Fork.	
Season: Dec. 17 through Dec. 31.	hatchery steelhead.** 4 hatchery trout or hatchery steelhead**	Season: Last Saturday in Apr. through Nov. 15. Only artificial lures with barbless hooks may be used.	2 hatchery trout or hatchery steelhead.** 4 hatchery trout or hatche
(6) Antelope Creek (Tehama Co.).	in possession.	(15) Bear Creek and tributaries (Shasta and Siskiyou cos.) b	steelhead** in possession netween Ponderosa Way bridge and
(A) From confluence with North Fork downstrear	n to U.S. Geological Survey	confluence with Fall River.	
gauging station cable crossing at mouth of Antel		Season: Saturday preceding Memorial Day through Nov. 15.	5 trout per day. 10 trout in possession.
Season: Last Saturday in Apr. through Nov. 15.	hatchery steelhead.**	(17) Bear Creek (San Bernardino Co.) from Big Bear Dam to c	
Only artificial lures with barbless hooks may be used.	4 hatchery trout or hatchery steelhead** in possession.	Season: All year. Only artificial lures with barbless hooks may be used.	2 trout
(B) From U.S. Geological Survey gauging station Antelope Creek Canyon downstream to mouth o	Antelope Creek.	(18) Bear River (Humboldt Co.) downstream from County Roa tributaries.	d Bridge at Capetown, excluding
Season: June 16 through Sept. 30.	2 hatchery trout or hatchery steelhead.** 4 hatchery trout or hatchery steelhead** in possession.	Season: Fourth Saturday in May through Mar. 31. Only artificial lures with barbless hooks may be used.	2 hatchery trout or hatchery steelhead.** 4 hatchery trout or hatcher steelhead** in possession
(6.5) Antelope Lake tributaries (Plumas Co.).		(18.5) Bear River and tributaries (Placer Co.)	
Season: Saturday preceding Memorial Day through Nov. 15.	5 trout per day. 10 trout in possession.	 (A) From Highway 20 south (downstream) 2.5 mic concrete dam (the Boardman Diversion Dam). 	les to the abandoned
(7) Applegate River and tributaries (Siskiyou Co.).		Season: Last Saturday in Apr. through Nov.	5 trout per day. 10 trout ir
Season: Last Saturday in Apr. through Nov. 15.	5 trout per day. 10 trout in possession.	15. Maximum size limit: 14 inches total length. (B) From Highway 65 to the South Sutter Irrigation	possession.
(8) Aptos Creek (Santa Cruz Co.) from mouth to Steel Bridge	on Aptos Creek Road (first bridge on	(B) FIOITI Flighway 65 to the South Sutter Imgalic	2 hatchery trout or
Aptos Creek Road). Also see Low-Flow Restrictions, Section 8 Season: Dec. 1 through Mar. 7, but only on	00(c)(4). 2 hatchery trout or	Season: Fourth Saturday in May through Oct. 15.	hatchery trout or hatcher
Sat., Sun., Wed., legal holidays and opening and closing days. Only barbless hooks may	hatchery steelhead.** 4 hatchery trout or hatchery		steelhead** in possession
be used.	steelhead** in possession.	(19) Berryessa Lake tributaries (Lake and Napa cos.).	
(9) Arroyo de los Frijoles above Lake Lucerne (San Mateo (Co.).	Season: Last Saturday in Apr. through Nov. 15.	5 trout
Season: Last Saturday in Apr. through Nov. 15.	5 trout	(19.5) Big Bear Lake tributaries (San Bernardino Co.). Season: Saturday preceding Memorial Day	5 trout per day. 10 trout i
(10) Arroyo Grande Creek (San Luis Obispo Co.).		through last day of Feb.	possession.
(A) Above Lopez Reservoir.		(20) Big Chico Creek (Butte Co.).	
Season: Last Saturday in Apr. through Nov. 15.	5 trout. 2 salmon.	(A) From mouth to Bear Hole, located approxima	tely one mile downstream
(B) From mouth to Lopez Canyon Dam. Season: Closed to all fishing all year.		from the upper end of Bidwell Park.	0 botobers traster
(11) Arroyo Leon (San Mateo Co.).		Season: June 16 through Feb. 15.	2 hatchery trout or hatchery steelhead.**
Season: Closed to all fishing all year.		Only artificial lures with barbless hooks may be used from Oct. 16 through Feb. 15.	4 hatchery trout or hatche steelhead** in possessior
(12) Arroyo Seco River (Monterey Co.). Also see Section 8.00		(B) From Bear Hole to the upper boundary of the	
(A) The main stem Arroyo Seco and tributaries abo approximately 3.5 miles upstream from the U.S. F		Reserve.	2 hatchery trout or
Season: Last Saturday in Apr. through Nov. 15. (B) The main stem Arroyo Seco and tributaries be	5 trout ow the waterfall located	Season: Nov. 1 through Apr. 30. Only artificial lures with barbless hooks may be used.	hatchery trout or hatcher
approximately 3.5 miles upstream from the U.S. F			steelhead** in possession
Season: Dec. 1 through Mar. 7, but only on Sat., Sun., Wed., legal holidays and	2 hatchery trout or hatchery steelhead.**	(C) From the upper boundary of the Big Chico Cr Higgins Hole Falls, located about one-half mile up	
opening and closing days. Only barbless	4 hatchery trout or hatchery	Season: Closed to all fishing all year.	
hooks may be used. (12.5) Auburn Ravine Creek and tributaries (Placer Co.) eas		(21) Big Lagoon (Humboldt Co.). For purposes of this regulati Lagoon and Maple Creek is the first private road bridge, locate	
Season: Fourth Saturday in May through Oct. 15.	2 hatchery trout or hatchery steelhead.** 4 hatchery trout or hatchery steelhead** in possession.	of the Highway 101 bridge crossing. Season: All year. Only barbless hooks may	2 cutthroat trout. 2 hatchery trout or
(13) Balm of Gilead Creek (Trinity Co.).	steemeau in possession.	be used. Cutthroat trout minimum size limit: 10	hatchery steelhead.**
(10) Danni ui uncau ureek (1111111 UU.).		inches.	4 hatchery trout or hatche

AREA OR BODY OF WATER, OPEN SEASON, And special reglations	DAILY BAG AND Possession limit	AREA OR BODY OF WATER, OPEN SEASON, And special reglations	DAILY BAG AND Possession limit
(22) Big River (Mendocino Co.). Also see Section 8.00(b). Main stem below the confluence of		(29) Butano Creek (San Mateo Co.).	
Two Log Creek. Season: Fourth Saturday in May through Mar. 31.		(A) Above Butano Falls.	E trout
Only artificial lures with barbless hooks may be	2 hatchery trout or	Season: Last Saturday in Apr. through Nov. 15.	5 trout
used from the fourth Saturday in May through Oct. 31.	hatchery steelhead.** 4 hatchery trout or hatchery	(B) From mouth to county bridge on Pescadero- Low-Flow Restrictions, Section 8.00(c)(2).	
Only barbless hooks may be used from Nov. 1 through Mar. 31.	steelhead** in possession.	Season: Dec. 1 through Mar. 7, but only on Sat., Sun., Wed., legal holidays and opening and closing days. Only barbless	2 hatchery trout or hatchery steelhead.** 4 hatchery trout or hatchery
(23) Big Sur River (Monterey Co.).		hooks may be used.	steelhead** in possession.
(A) Big Sur River and tributaries above the upstrea the boundary of Pfeiffer Big Sur State Park within		(30) Butt Creek and Butt Valley Reservoir Powerhouse Out (A) Butt Creek.	all (Plumas Co.).
Season: Fourth Saturday in May through Oct. 31. Only artificial lures with barbless	0 trout	Season: Saturday preceding Memorial Day through Nov. 15.	5 trout per day. 10 trout in possession.
hooks may be used. (B) Big Sur River within Pfeiffer Big Sur State Pa		(B) Butt Valley Reservoir powerhouse outfall, from downstream to a marker adjacent to Ponderosa	
bridge, to its boundary within the Ventana Wilder	rness Area.	Season: Saturday preceding Memorial Day	2 trout
Season: Closed to all fishing all year. (23.5) Big Tree Creek (Calaveras Co.) Within Calaveras Big	Frees State Park (upstream of the	through Feb.28 (31) Butt Valley Reservoir (Plumas Co.).	2 11001
Highway 4 culvert crossing).		Season: All year.	2 trout
Season: Closed to all fishing all year.		(32) Butte Creek (Butte and Sutter cos.).	
(24) Big Trees Creek (Tuolumne Co.) upstream from the cont	luence of Beaver Creek.	(A) From Oro-Chico Road bridge crossing south	
Season: Closed to all fishing all year. (25) Black Butte River and tributaries (Glenn Co.) except Co	ld Creek.	Head Dam, located 300 yards downstream from below DeSabla Reservoir.	the DeSabla Powerhouse
Season: Closed to all fishing all year.		Season: Nov. 15 through Feb.15. Only	2 hatchery trout or
(25.3) Bodfish Creek and tributaries (Santa Clara Co.)		artificial lures with barbless hooks may be	hatchery steelhead.** 4 hatchery trout or hatchery
Season: Closed to all fishing all year.		used.	steelhead** in possession.
(25.5) Boggy Creek (Fresno Co.) and tributaries (tributary to Season: June 1 through Oct. 15.	5 trout per day. 10 trout in possession.	(B) From the Oro-Chico Road bridge crossing so Butte Creek enters the Sacramento River both vi at Moon's Bend and through Butte Slough, then	a Butte Slough outfall gates
(26) Bogus Creek (Siskiyou Co.).	possession.	Canals of the Sutter Bypass, thence Sacramento	
Season: See Klamath River 7.50(b)(91.1).			Open to fishing for non-
(26.5) Bridgeport Reservoir tributaries (Mono Co.). All Br		Season: All year.	salmonids only. Closed to the take of trout and
except Swauger Creek, from Bridgeport Reservoir upstream to from Bridgeport Reservoir upstream to the private property fet			steelhead.
campground.		(33) By-Day Creek and tributaries (Mono Co.).	
Season: Last Saturday in Apr. through the Friday		Season: Closed to all fishing all year.	
preceding Memorial Day and Oct. 1 through Nov	1 trout	(34) Cache Creek and tributaries (Lake Co.). Season: Last Saturday in Apr. through Nov. 15.	5 trout
15. Minimum size limit: 18 inches total length. Only artificial lures with barbless hooks may be used.		(35) Calaveras River downstream from New Hogan Dam and	
Season: Saturday preceding Memorial Day through Sept. 30.	5 trout per day. 10 trout in possession.	Slough) from Bellota Weir downstream to Interstate Highway S	5 (Calaveras and San Joaquin cos.).
(27) Brush Creek (Mendocino Co.). Main stem below the Law		Season: Fourth Saturday in May through Mar. 31. Only artificial lures with barbless hooks may	2 hatchery trout or hatchery steelhead.**
8.00(b). Season: Fourth Saturday in May through Mar. 31.		be used.	4 hatchery trout or hatchery steelhead** in possession.
Only artificial lures with barbless hooks may be	2 hatchery trout or	(35.5) Calleguas Creek and tributaries (Ventura Co.).	
used from the fourth Saturday in May through	hatchery steelhead.**	Season: Saturday preceding Memorial Day	Open to fishing for non-
Oct. 31. Only barbless hooks may be used from Nov. 1	4 hatchery trout or hatchery steelhead** in possession.	through November 30. Only artificial lures with	salmonids only. Closed to the take of trout and
through Mar. 31.		barbless hooks may be used.	steelhead
(27.5) Bucks Lake		(35.6) Canyon Creek upstream of the falls located about four boundary. (Trinity Co.)	miles north of the wilderness area
	5 trout per day. 10 trout in possession.	Season: Last Saturday in Apr. through Nov. 15.	2 trout
Season: All year	10 landlocked salmon	(35.7) Caribou Reservoir (Plumas County)	
	per day. 20 landlocked salmon	Season: Last Saturday in Apr. through Nov. 15	2 trout
	in possession.	(36) Carmel River and tributaries above Los Padres Dam (N	ionterey Co.).
(28) Bucks Lake tributaries (Plumas Co.).		Season: Last Saturday in Apr. through Nov. 15. No rainbow trout less than 10 inches or greater	5 trout, no more than 2 of
Season: Saturday preceding Memorial Day	5 trout per day. 10 trout in	than 16 inches total length may be kept. Only	which may be rainbow trout.
through Sept. 30. (28.5) Burney Creek (Shasta Co.). From Burney Creek Falls (possession.	artificial lures with barbless hooks may be used.	
Season: Last Saturday in Apr. through Nov. 15.		(37) Carmel River below Los Padres Dam (Monterey Co.).	m and main stam from Loo
Maximum size limit: 14 inches total length. Only artificial lures with barbless hooks may be used.	2 trout	(A) Carmel River tributaries below Los Padres Da Padres Dam to the bridge at Robles Del Rio/Esc Season: Closed to all fishing all year.	
		eeucent elocou to un norming un your.	

AREA OR BODY OF WATER, OPEN SEASON, And special reglations	DAILY BAG AND Possession limit	AREA OR BODY OF WATER, OPEN SEASON, And special reglations	DAILY BAG AND Possession limit
	a) Carmel River main stem below the bridge at Robles Del Rio/Esquiline ads (Rosie's Bridge). Also, see Section 8.00 (c). (45) Corralitos Creek (Santa Cruz Co.) from mouth to Browns Valley Road. Also see L Restrictions, Section 8.00(c)(5).		s Valley Road. Also see Low-Flow
Season: Dec. 1 through Mar. 7, but only on Sat., Sun., Wed., legal holidays and opening and closing days. Only artificial lures with barbless hooks may be used.	2 hatchery trout or hatchery steelhead.** 4 hatchery trout or hatchery steelhead** in possession.	Season: Dec. 1 through Mar. 7, but only on Sat., Sun., Wed., legal holidays and opening and closing days. Only barbless hooks may be used.	2 hatchery trout or hatchery steelhead.** 4 hatchery trout or hatchery steelhead** in possession.
(38) Carson River, East Fork and tributaries (Alpine Co.).		(46) Cosumnes River (Sacramento Co.) from Highway 99 brid	dge upstream to the Latrobe vehicle
(A) Carson River, East Fork and tributaries above	e Carson Falls.	bridge.	
Season: Closed to all fishing all year.			2 hatchery trout or
(B) Carson River, East Fork from Hangman's Brid State Line.	dge downstream to Nevada	Season: Jan. 1 through Oct. 15. Only barbless hooks may be used.	hatchery steelhead.** 4 hatchery trout or hatchery steelhead** in possession.
Season: All year. Only artificial lures with barbless hooks may be used. (39) Cassel Forebay (Hat Creek) (Shasta Co.)	0 trout	(47) Cottoneva Creek (Mendocino Co.). Main stem below the Creek. Also see Section 8.00(b).	confluence of South Fork Cottoneva
Season: See Hat Creek #17.50(b)(75).		Season: Fourth Saturday in May through Mar. 31.	
(39.3) Castle Creek (Shasta Co.)		Only artificial lures with barbless hooks may be	2 hatchery trout or
Season: Last Saturday in Apr. through Nov. 15. Only artificial lures with barbless hooks may be used.	0 trout	used from the fourth Saturday in May through Oct. 31. Only barbless hooks may be used from Nov. 1	hatchery steelhead.** 4 hatchery trout or hatchery steelhead** in possession.
(39.5) Cedar Creek and tributaries upstream from Moon La	ke access road (Lassen Co.)	through Mar. 31.	
Season: Closed to all fishing all year.	Re access toau (Lassell OD.).	(48) Cottonwood Creek (Inyo Co.).	
(40) Chorro Creek (San Luis Obispo Co.) from the point that in Morro Bay upstream to the twin bridges on South Bay Boul		(A) Cottonwood Creek main stem between mout and South Fork of Cottonwood Creek. Season: July 1 through Nov. 15. Only artificial	h of Little Cottonwood Creek
Season: Dec. 1 through Mar. 7, but only on Sat.,	2 hatchery trout or hatchery steelhead.**	lures with barbless hooks may be used.	O trout
Sun., Wed., legal holidays and opening and closing days. Only barbless hooks may be used. (42) Clear Lake tributaries (Lake Co.).	4 hatchery trout or hatchery steelhead** in possession.	hery South Fork Cottonwood Creek. (2) Little Cottonwood Creek and tributaries.	
Season: Last Saturday in Apr. through Nov. 15.	5 trout	Season: July 1 through Nov. 15. Only artificial lures with barbless hooks may be used.	5 trout
(42.3) Codornices Creek (Alameda Co.).		(49) Cottonwood Creek drainage lakes (Invo Co.).	
Season: Closed to all fishing all year.	Themes Edison Laks	(A) Cottonwood Lakes 1, 2, 3 and 4 and their trib	utaries (Invo Co.)
(42.5) Cold Creek (Fresno Co.) and tributaries (tributary to Season: June 1 through Oct.15.	5 trout per day. 10 trout in possession.	Season: July 1 through Nov. 15. Only artificial lures with barbless hooks may be used.	0 trout
(43) Convict Creek (Mono Co.).	possession.	(B) All remaining Cottonwood Creek drainage lal	kes.
 (A) Convict Creek, including side channels and r area as posted. This area begins about 1/2 mile bridge and extends upstream about 1/2 mile. 		Season: July 1 through Nov. 15. Only artificial lures with barbless hooks may be used. (49.5) Cottonwood Creek and tributaries (Modoc Co.).	5 trout
Season: Closed to all fishing all year. (B) Convict Creek downstream of the U.C.		Season: Saturday preceding Memorial Day through Nov. 15. Only artificial lures with barbless hooks may be used.	0 trout
study area.		(50) Cottonwood Creek, North Fork and tributaries (White	Mountains Mono Co)
Season: Last Saturday in Apr. through the Friday preceding Memorial Day and Oct.		Season: Closed to all fishing all year.	
1 through Nov. 15. Minimum size limit: 18 inches total length. Only artificial lures with barbless hooks may be used.	2 trout	(50.5) Cow Creek and tributaries upstream from Forest Se Season: Closed to all fishing all year.	rvice Road 9\$10 (Fresno Co.).
Season: Saturday preceding Memorial Day	5 trout per day. 10 trout in possession.	(50.8) Coyote Creek (Santa Clara Co.) Also see Low-Flow Re	strictions, Section 8.00(c)(1). 2 hatchery trout or
through Sept. 30.		Season: Last Saturday in Apr. through Nov. 15.	hatchery steelhead.**
(C) Convict Creek upstream of the U.C. study ar Season: Last Saturday in Apr. through Nov. 15.	5 trout per day. 10 trout in	Only artificial lures with barbless hooks may be used.	4 hatchery trout or hatchery steelhead** in possession.
	possession.	(51) Coyote Valley Creek and tributaries (Alpine Co.).	
(40.0) COUL CLEEN AND LITUULATES (FLACET CO.) EAST OF HIGH	(43.5) Coon Creek and tributaries (Placer Co.) east of Highway 65. Season: Closed to all fishing all year.		
Season: Fourth Saturday in May through Oct. 15.	2 hatchery trout or hatchery steelhead.** 4 hatchery trout or hatchery steelhead** in possession.	 (52) Crooked Creek (Mono Co.). (A) Crooked Creek below the City of Los Angele Season: Closed to all fishing all year. 	s gauging station.
(43.6) Coon Creek (San Luis Obispo Co.).			f l en Angelen geweine stat
Season: Closed to all fishing all year. (44) Corral Valley Creek and tributaries (Alpine Co.).		(B) Crooked Creek and tributaries above the City of Season: Last Saturday in Apr. through Nov.	t Los Angeles gauging station.
Season: Closed to all fishing all year.		15. Only artificial lures with barbless hooks may be used.	0 trout
		(53) Crowley Lake (Mono Co.). (See individual listings for reginclude: Convict, Crooked, Hilton, Hot, McGee, and Whiskey cr	eeks and the upper Owens River).
		(A) Crowley Lake within 1,800 feet of the outlet of a series of buoys).	lam (this area is marked with

a series of buoys).

AREA OR BODY OF WATER, OPEN SEASON, And special reglations	DAILY BAG AND Possession limit
Season: Closed to all fishing all year for safety purposes.	
(B) Crowley Lake, except for the closed area new	ar the outlet dam (see above).
Season: Last Saturday in Apr. through July 31.	5 trout per day. 10 trout in possession.
Season: Aug. 1 through Nov. 15. Minimum size limit: 18 inches total length. Only artificial lures with barbless hooks may be used.	2 trout
(54) Davis Lake tributaries (Plumas Co.).	
Season: Saturday preceding Memorial Day through Nov. 15.	5 trout per day. 10 trout in possession
(54.5) Deadman Creek (Mono Co.).	
(A) Deadman Creek downstream from Highway 3 7.50(b)(134).	395. See Owens River
Season: Last Saturday in Apr. through Nov. 15. Maximum size limit: 16 inches total length. Only artificial lures with barbless hooks may be used.	2 trout
Season: Nov. 16 through the Friday preceding the last Saturday in Apr. Only artificial lures with barbless hooks may be used.	0 trout
(B) Deadman Creek upstream from Highway 39	
Season: Last Saturday in Apr. through Nov. 15.	5 trout per day. 10 trout in possession
(55) Deep Creek (San Bernardino Co.) from headwaters at Li Willow Creek.	ttle Green Valley to confluence of
Season: All year. Only artificial lures with barbless hooks may be used.	2 trout
(56) Deer Creek (Tehama Co.).	
(A) From 250 feet below Upper Deer Creek Falls miles upstream from Potato Patch Campground) Geological Survey gauging station cable crossin Canyon (see Section 2.35 for closure at Upper)	downstream 31 miles to U.S. g at mouth of Deer Creek
Season: Last Saturday in Apr. through Nov. 15. Only artificial lures with barbless hooks may be used.	2 hatchery trout or hatchery steelhead.** 4 hatchery trout or hatchery steelhead** in possession.
(B) From U.S. Geological Survey gauging station Deer Creek Canyon downstream to mouth of De	
Season: June 16 through Sept. 30.	2 hatchery trout or hatchery steelhead.** 4 hatchery trout or hatchery steelhead** in possession.
(57) Deer Creek (Yuba and Nevada cos.) from mouth to Sma crossing.	rtville-Englebright Dam road
Season: Fourth Saturday in May through Oct. 15. Only artificial lures with barbless hooks may be used.	2 hatchery trout or hatchery steelhead.** 4 hatchery trout or hatchery steelhead** in possession.
(58) Diaz Lake (Inyo Co.).	
Season: First Saturday in Mar. through Nov. 15.	5 trout per day. 10 trout in possession.
Season: Nov. 16 through the Friday preceding the first Saturday in Mar.	5 trout
(59.5) Dry Creek and tributaries (Placer Co.) east of the Atl	kinson Street Bridge in Roseville.
Season: Fourth Saturday in May through Oct. 15.	2 hatchery trout or hatchery steelhead.** 4 hatchery trout or hatchery steelhead** in possession.
(60) Dry Creek (Yuba and Nevada cos.) from mouth to Sid S junction of Scott Forbes and Peoria roads.	mith Dam about one mile above
Season: Fourth Saturday in May through Oct. 15.	2 hatchery trout or hatchery steelhead.** 4 hatchery trout or hatchery steelhead** in possession.

AREA OR BODY OF WATER, OPEN SEASON, And special reglations	DAILY BAG AND Possession limit	
(61) Eagle Lake and tributaries (Lassen Co.).		
(A) Eagle Lake.		
Season: Saturday preceding Memorial Day through Dec. 31.	2 trout per day. 4 trout in possession.	
(B) Eagle Lake inside the breakwater at the Galla Slough and Pine Creek below State Highway 44		
Season: Closed to all fishing all year.		
(C) Eagle Lake tributaries, including Pine Creek	above State Highway 44.	
Season: Saturday preceding Memorial Day through Nov. 15.	5 trout per day. 10 trout in possession	
(61.5) Earl Lake/Talawa (Del Norte Co.).		
Season: All year. Only barbless hooks may be used. Cutthroat trout minimum size limit: 10 inches.	2 cutthroat trout. 2 hatchery trout or hatchery steelhead.** 4 hatchery trout or hatchery steelhead** in possession.	
(62.5) Edson Creek and all tributaries (Siskiyou Co.).		
Season: See McCloud River 7.50(b)(115).		
(63) Eel River (Humboldt, Lake, Mendocino and Trinity cos.). DRAINAGE EXCEPT THOSE LISTED BELOW ARE CLOSED TO Section 8.00, also apply, see below for more detail.		
(A) Main stem		
 From the mouth to Fulmor Road, at its pave bank of Eel River. 	d junction with the south	
Season: All year.	Catch and Release	
Only artificial lures with barbless hooks may be used from April 1 through the Friday preceding the fourth Saturday in May.	of Chinook salmon 2 hatchery trout or hatchery steelhead.** 4 hatchery trout or hatchery	
Only barbless hooks may be used from fourth Saturday in May through Mar. 31.	steelhead** in possession.	
2. From Fulmor Road at its paved junction with t to South Fork Eel River. Also see Low-Flow Res	strictions, Section 8.00(a)(1).	
Season: All year.	Catch and Release of Chinook salmon	
Only artificial lures with barbless hooks may be used from Apr. 1 through Sept. 30.	2 hatchery trout or hatchery steelhead.**	
Only barbless hooks may be used from Oct. 1 through Mar. 31.	4 hatchery trout or hatchery steelhead** in possession.	
3. From South Fork Eel River to Cape Horn D tributaries (7.50(b)(138)).	am. (See also Pillsbury Lake	
Season: Jan. 1 through Mar. 31 and Fourth Saturday in May through Sept. 30. Only artificial lures with barbless hooks may be used.	Catch and Release of Chinook salmon 2 hatchery trout or hatchery steelhead.** 4 hatchery trout or hatchery steelhead** in possession.	
Season: Apr. 1 through the Fourth Friday in May and Oct. 1 through Dec. 31.	Closed to all fishing	
(B) Van Duzen River.		
 Main Stem and tributaries above Eaton Falls, located about 1/2 mile upstream of the mouth of the South Fork (Little Van Duzen) and 2 1/2 miles west of Dinsmore. 		
Season: Last Saturday in Apr. through Nov. 15.	5 trout	
 Main stem from its junction with the Eel River to the end of Golden Gate Drive near Bridgeville (approximately 4,000 feet upstream from the Little Golden Gate Bridge). Also see Low-Flow Restrictions, Section 8.00(a)(3). 		

AREA OR BODY OF WATER, OPEN SEASON, And special reglations	DAILY BAG AND Possession limit	AREA OR BODY OF WATER, OPEN SEASON, And special reglations	DAILY BAG AND Possession limit
Season: Fourth Saturday in May through	n (67) Fall River (Shasta Co.).		
Mar. 31.	Catch and Release of	(A) Fall River from its origin at Thousand Springs downstream to the mouth	
Only artificial lures with barbless hooks	Chinook salmon	the Tule River and including Spring Creek and ex	cluding all other tributaries.
may be used from the fourth Saturday in	2 hatchery trout or hatchery steelhead.**	Season: Last Saturday in Apr. through	
May through Sept. 30.	4 hatchery trout or hatchery	Nov. 15. Maximum size limit: 14 inches total	2 trout
Only barbless hooks may be used from	steelhead** in possession.	length. Only artificial lures with barbless hooks may be used.	
Oct. 1 through Mar. 31.	Olassalta all fishing	(68) Feather River below Oroville Dam (Butte, Sutter and Yu	ba cos.).
Season: Apr.1 to Fourth Friday in May.	Closed to all fishing	(A) From Fish Barrier Dam to Table Mountain bic	
(C) South Fork Eel River from mouth to Rattlesna Flow Restrictions, Section 8.00(a)(2).	ake Greek. Also see Low-	Season: Closed to all fishing all year.	
Season: Fourth Saturday in May through		(B) From Table Mountain bicycle bridge to Highw	vay 70 bridge.
Mar. 31.	Catch and Release of		2 hatchery trout or
Only artificial lures with barbless hooks may	Chinook salmon	Season: Jan. 1 through July 15. Only	hatchery steelhead.**
be used from the fourth Saturday in May	2 hatchery trout or hatchery steelhead.**	barbless hooks may be used.	4 hatchery trout or hatchery steelhead** in possession.
through Sept. 30.	4 hatchery trout or hatchery	(C) From Highway 70 bridge to the unimproved b	
Only barbless hooks may be used from Oct.	steelhead** in possession.	Thermalito Afterbay Outfall.	boat ramp above the
1 through Mar. 31.			2 hatchery trout or
Season: Apr.1 to Fourth Friday in May.	Closed to all fishing	Season: All year.	hatchery steelhead.**
(D) Middle Fork Eel River.			4 hatchery trout or hatchery steelhead** in possession.
1. Middle Fork main stem from mouth to Bar (Restrictions, Section 8.00(a)(2).	Freek. Also see Low-Flow	(D) From the unimproved boat ramp above the TI	
Season: Jan. 1 to May 31 and July 16	2 hatchery trout or	200 yards above the Live Oak boat ramp.	lermano Alterbay Outlair to
through Sept. 30. At all times, only	hatchery steelhead.**		2 hatchery trout or
artificial lures with barbless hooks may	4 hatchery trout or hatchery	Season: Jan. 1 through July 15.	hatchery steelhead.**
be used.	steelhead** in possession.	Jeason. Jan. 1 through July 10.	4 hatchery trout or hatchery
Season: Jun. 1 through July 15 and Oct. 1 through Dec. 31.	Closed to all fishing		steelhead** in possession.
2. Middle Fork tributaries above Indian Dick/E	el River Banger Station Boad		2 hatchery trout or hatchery steelhead.**
Season: Last Saturday in Apr. through	er niver hanger etaller houd.		4 hatchery trout or hatchery
Nov. 15. Maximum size limit: 14 inches	5 trout	Season: July 16 through Oct. 15.	steelhead** in possession.
total length.			2 Chinook salmon. 4 Chinook salmon in
3. Middle Fork and tributaries above mouth o	f Uhl Creek.		possession.
Season: Last Saturday in Apr. through			2 hatchery trout or
Nov. 15. Maximum size limit: 14 inches total length. Only artificial lures with	2 trout	Season: Oct. 16 through Dec. 31.	hatchery steelhead.**
barbless hooks may be used.			4 hatchery trout or hatchery steelhead** in possession.
4. Balm of Gilead Creek and tributaries above fa	alls and 1-1/4 miles from mouth.	(E) From 200 yards above Live Oak boat ramp to	
Season: Last Saturday in Apr. through		this regulation, the lower boundary is defined as a straight line drawn from	
Nov. 15. Maximum size limit: 14 inches total length. Only artificial lures with	2 trout	peninsula point on the west bank to the Verona	
barbless hooks may be used.			2 hatchery trout or
5. North Fork of Middle Fork and tributaries a	above mouth of Willow Creek.	Season: Jan. 1 through July 15.	hatchery steelhead.** 4 hatchery trout or hatchery
Season: Last Saturday in Apr. through			steelhead** in possession.
Nov. 15. Maximum size limit: 14 inches	2 trout		2 hatchery trout or
total length. Only artificial lures with barbless hooks may be used.	2 1001		hatchery steelhead.**
(64) El Estero Lake (Monterey Co.) portions of the lake south	of the Pearl Street bridge known as	Season: July 16 through Dec. 16.	4 hatchery trout or hatchery steelhead** in possession.
Camino Aguajito Arm and Camino El Estero finger.	TOT THE FEAT STEEL DINUSE KNOWN AS		2 Chinook salmon.
Season: Closed to all fishing all year.			4 Chinook salmon in
(65) Elk Creek (Mendocino Co.). Also see Section 8.00(b). N	ain stem below the confluence of		possession. 2 hatchery trout or
South Fork Elk Creek.		Concerni Dage 17 to Dage 21	hatchery steelhead.**
Season: Fourth Saturday in May through Mar. 31.		Season: Dec. 17 to Dec. 31.	4 hatchery trout or hatchery
Only artificial lures with barbless hooks may be	2 hatchery trout or		steelhead** in possession.
used from the fourth Saturday in May through	hatchery steelhead.**	(68.1) Feather River, Middle Fork (Plumas Co.), from the Uni	on Pacific Railroad Bridge (1/4 mile
Oct. 31. Only barbless hooks may be used from Nov. 1	4 hatchery trout or hatchery steelhead** in possession.	upstream of County A-23 bridge) to the Mohawk Bridge.	5 trout per day 10 traut in
through Mar. 31.		Season: First Saturday in April through Nov. 15.	5 trout per day. 10 trout in possession.
(66) Elk River (Humboldt Co.) downstream from Highway 10	bridge, excluding tributaries.	(68.2) Feather River North Fork from Belden Bridge downst	
Season: Fourth Saturday in May through Mar. 31.		(excluding reservoirs) (Butte and Plumas cos.).	
Only artificial lures with barbless hooks may be	2 hatchery trout or	Season: Last Saturday in Apr. through Nov. 15.	
used from the fourth Saturday in May through	hatchery steelhead.**	Only artificial lures with barbless hooks may	0 trout
Oct. 31.	4 hatchery trout or hatchery steelhead** in possession.	be used. (68.3) Fish Slough (Mono Co.).	
Only barbless hooks may be used from Nov. 1 through Mar. 31.		(A) The portions of Fish Slough which lie within the	he Owens Valley Nativo
		Fishes Sanctuary and BLM Spring.	

AREA OR BODY OF WATER, OPEN SEASON, And special reglations	DAILY BAG AND Possession limit
Season: Closed to all fishing all year. (B) All other portions of Fish Slough. Also, see S bass regulations.	Section 5.00(b)(16) for black
Season: Last Saturday in Apr. through Nov. 15.	5 trout
Season: Nov. 16 through the Friday preceding the last Saturday in Apr.	0 trout
(69) Freshwater Creek (Humboldt Co.) downstream from bri Road, excluding tributaries.	dge at "3 Corners" on the Old Arcata
Season: Fourth Saturday in May through Mar. 31. Only artificial lures with barbless hooks may be used from the fourth Saturday in May through Oct. 31. Only barbless hooks may be used from Nov. 1	2 hatchery trout or hatchery steelhead.** 4 hatchery trout or hatchery steelhead** in possession.
through Mar. 31. (69.5) Freshwater Lagoon (Humboldt Co.).	
Season: All year.	5 trout per day. 10 trout in possession.
(70) Garcia River (Mendocino Co.). Also see Section 8.00(b) Road bridge.	
Season: Fourth Saturday in May through Mar. 31. Only artificial lures with barbless hooks may be used from the fourth Saturday in May through Oct. 31. Only barbless hooks may be used from Nov. 1 through Mar. 31.	2 hatchery trout or hatchery steelhead.** 4 hatchery trout or hatchery steelhead** in possession.
(71) Golden Trout Wilderness Area (Tulare Co.), excluding th subsection 7.50(b)(86), and the Tule River drainage (See subs	
Season: Last Saturday in Apr. through Nov. 15. Only artificial lures with barbless hooks may be used.	5 trout
(71.5) Grass Valley Creek Reservoir (Trinity Co.).	
Season: All year. Only artificial lures with barbless hooks may be used.	2 trout
(72) Greenwood Creek (Mendocino Co.). Also see Section 8. bridge about 1-1/2 miles east of Highway 1.	00(b). Main stem below the log
Season: Fourth Saturday in May through Mar. 31.	
Only artificial lures with barbless hooks may be used from the fourth Saturday in May through Oct. 31. Only barbless hooks may be used from Nov. 1	2 hatchery trout or hatchery steelhead.** 4 hatchery trout or hatchery steelhead** in possession.
through Mar. 31.	
(72.5) Guadalupe River below Guadalupe Reservoir (Santa below Vasona Lake, and Alamitos Ck. and Arroyo Calero belo	w Calero Reservoir.
Season: Last Saturday in Apr. through Nov. 15. Only artificial lures and barbless hooks may be used.	2 hatchery trout or hatchery steelhead.** 4 hatchery trout or hatchery steelhead** in possession.
(73) Gualala River (Mendocino and Sonoma cos.). Also see S confluence of Wheatfield and South Forks.	Section 8.00(b). Main stem below the
Season: Fourth Saturday in May through Mar. 31. Only artificial lures with barbless hooks may be used from the fourth Saturday in May through Oct. 31. Only barbless hooks may be used from Nov. 1 through Mar. 31. Fishing from a flotation device is prohibited from Nov. 15 through Feb. 28 from the confluence of the North Fork to the Highway 1 bridge.	2 hatchery trout or hatchery steelhead.** 4 hatchery trout or hatchery steelhead** in possession.
(74) Hat Creek (Shasta Co.) from Lake Britton upstream to B Hat No. 2 intake canal between Baum Lake and the Hat No. 2	
Season: Last Saturday in Apr. through Nov. 15. Minimum size limit: 18 inches total length. Only artificial lures with barbless hooks may be used. Aquatic invertebrates of the orders Plecoptera (stoneflies), Ephemeroptera (mayflies) and Trichoptera (caddisflies) may not be taken or possessed.	2 trout

AREA OR BODY OF WATER, OPEN SEASON, AND SPECIAL REBLATIONS DAILY BAG AND POSSESSION LIMIT (75) Hat Creek No. 1 and Cassel Forebays (Shasta Co.). Those portions of Hat Creek known as No. 1 Forebay and Cassel Forebays 5 trout per day. 10 trout in possession. (76) Heenan Lake and tributaries (Alpine Co.). 5 trout per day. 10 trout in possession. (A) Heenan Lake. Season: Only on Fridays, Saturdays, and Sundays from the Friday before Labor Day through the last Sunday in Oct. Fishing hours: only from sunrise to sunset. Only artificial lures with barbless hooks may be used. 0 trout (B) Heenan Lake tributaries. Season: Closed to all fishing all year. 1771 Heamessey Lake tributaries. Season: Last Saturday in Apr. through Nov. 15. 5 trout 5 trout (T73) Hiltion Creek (Mono Co.) 2 trout 2 trout (A) Hiltion Creek downstream from Crowley Lake Drive. Season: Last Saturday in Apr. through Nov. 15. 5 trout per day. 10 trout in possession. (B) Hiltion Creek upstream from Crowley Lake Drive. Season: Saturday preceding Memorial Day through Sept. 30. 5 trout per day. 10 trout in possession. (B) Hiltion Creek (Bounde O.). Hot Creek from the State hatchery property line to the confluence with the Owens Rive. 5 trout per day. 10 trout in possession. (C) Hult Creek (Mono Co.). Hot Creek from the State hatchery property line to the confluence with the Owens Rive. 5 trout per da				
No. 1 Forebay and Cassel Forebay. 5 trout per day. 10 trout in possession. (A) Heenan Lake and tributaries (Apine Co.). 6 trout per day. 10 trout in possession. (A) Heenan Lake and tributaries (Apine Co.). 0 trout (A) Heenan Lake inductives. Season: Only on Fridays, Saturdays, and Sundays from the Friday before Labor Day through the last Sunday in Oct. Fishing hours: 0 trout 0 trout (B) Heenan Lake inductives. Season: Closed to all fishing all year. 1771 Hemessy Lake Inhutaries. Season: Last Saturday in Apr. through Nov. 15. 5 trout (T7.3) Hilton Creek downstream from Crowley Lake Drive. Season: Last Saturday in Apr. through Nov. 15. 5 trout per day. 10 trout in possession. (A) Hilton Creek downstream from Crowley Lake Drive. Season: Saturday preceding Memorial Day and Cot. 1 through Nov. 15. 5 trout per day. 10 trout in possession. (F) Heenan Lake tributaries (Napa O Cot. 1 through Nov. 15. 5 trout per day. 10 trout in possession. (B) Heenan Lake tributaries on Crowley Lake Drive. Season: Saturday in Aprit through Nov. 15. 5 trout per day. 10 trout in possession. (F) Hitton Creek (upstream from Crowley Lake Drive. Season: Last Saturday in Aprit through Nov. 15. 5 trout per day. 10 trout in possession. (F) Hitton Creek (upstream from Crowley Lake Drive. Season: Last Saturday in Aprit through Nov. 15. 5 trout per day. 10 trout in possession. <th></th> <th></th>				
Total Section Lake and tributaries (Alpine Co.). possession. (A) Heenan Lake. Season: Only on Fridays, Saturdays, and Sundays from the Friday before Labor Day through the last Stunday in Oct. Fishing hours: O trout (B) Heenan Lake. Season: Closed to all fishing all year. O trout (C) Heenan Lake tributaries. Season: Closed to all fishing all year. Season: Last Saturday in Apr. through Nov. 15. 5 trout (T) Hennessey Lake tributaries (Napa Co.). Season: Last Saturday in Apr. through Nov. 15. 5 trout (A) Heenan Lake. Season: Last Saturday in Apr. through Nov. 15. 5 trout (F1,3) Hilton Creek downstream from Crowley Lake Drive. Season: Last Saturday in Apr. through Nov. 15. 5 trout Season: Last Saturday in Apr. through Memorial Day inches total length. Only artificial lures with barbless hooks may be used. 5 trout per day. 10 trout in possession. (B) Hilton Creek upstream from Crowley Lake Drive. Season: Last Saturday in Apri. through Nov. 15. 5 trout per day. 10 trout in possession. (B) Hot Creek (Mono Co.). tributary to Spicer Meadows Reservoir. S trout per day. 10 trout in possession. (T3) Hat Creek (Mono Co.). Hot Creek from the State hatchery property line to the confluence with the Owens River and tributaries (Del Note Co.). Stout per day. 10 trout in possession. (T4) Hot Creek (Mono Co.). Hot Creek from the State hatchery property li		se portions of Hat Creek known as		
(A) Heenan Lake. Season: Only on Fridays, Saturdays, and Sundays from the Friday before Labor Day through the last Sunday in Oct. Fishing hours: only from sunrise to sunset. Only artificial lures with barbiess hooks may be used. 0 trout (B) Heenan Lake tributaries. Season: Closed to all fishing all year. 0 trout (71) Hennessy Lake tributaries (Napa Co.). Season: Last Saturday in Apr. through Nov. 15. 5 trout (77.8) Hilton Creek downstream from Crowley Lake Drive. Season: Last Saturday in Apr. through the Friday preceding Memorial Day and Oct. 1 through Nov. 15. 5 trout (B) Hilton Creek upstream from Crowley Lake Drive. Season: Saturday preceding Memorial Day through Nov. 15. 5 trout per day. 10 trout in possession. (B) Hilton Creek upstream from Crowley Lake Drive. Season: Saturday preceding Memorial Day through Sept. 30. 5 trout per day. 10 trout in possession. (B) Hilton Creek upstream from Crowley Lake Drive. Season: July 1 through Nov. 15. 5 trout per day. 10 trout in possession. (77.5) Hobart Creek (fuolumne Co.), tributary to Spicer Meadows Reservir. Season: All year. Only artificial lites with babless hooks may be used. 5 trout per day. 10 trout in possession. (78) Hob Creek (Mono Co.). Hot Creek from the State hatchery property line to the confluence with the Overs New. Season: Closed to all fishing all year. (79) Hillin Bis River and Tributarites (Nevada and Siera cos.). NO	Season: Last Saturday in Apr. through Nov. 15.			
Season: Only on Fridays, Saturdays, and Sundays from the Friday before Labor Day through the last Sunday in Oct. Fishing hours: only from suntise to sunset. Only artificial lures with barbless hooks may be used. O trout (B) Heenan Lake tributaries. Season: Closed to all fishing all year. (7) Hennessey Lake tributaries (Napa Co.). Season: Last Saturday in Apr. through Nov. 15. 5 trout (77.) Hitton Creek downstream from Crowley Lake Drive. Season: Last Saturday in Apr. through the Friday preceding Memorial Day and Oct. 1 through Nov. 15. 5 trout (B) Hitton Creek downstream from Crowley Lake Drive. Season: Saturday preceding Memorial Day through Sept. 30. (B) Hitton Creek upstream from Crowley Lake Drive. Season: Closed to all fishing all year. (B) Hitton Creek upstream from Crowley Lake Drive. Season: Last Saturday in April through Nov. 15. 5 trout per day. 10 trout in possession. (B) Hitton Creek upstream from Crowley Lake Drive. Season: Last Saturday in April through Nov. 15. 5 trout per day. 10 trout in possession. (77.) Habart Creek (Tuolumne Co.), tributary to Spicer Meadows Reservoir. Season: All year. Only artificial lifes with Darbless hooks may be used. 0 trout (78) Hittoreagh Nov. 15. 5 trout per day. 10 trout in possession. 10 trout (79) Hittineis River and tributaries (Nathora And Siera cos.). NOTE: ALL LAH	(76) Heenan Lake and tributaries (Alpine Co.).			
Sundays from the Friday before Labor Day through the last Sunday in Oct. Fishing hours: only from sunsise to sunset. Only artificial lures with babless hooks may be used. O trout (B) Heenan Lake tributaries. Season: Closed to all fishing all year. (77) Hennessey Lake tributaries (Napa Co.). Season: Last Saturday in Apr. through Nov. 15. 5 trout (77.3) Hilton Creek downstream from Crowley Lake Drive. Season: Last Saturday in Apr. through the Friday preceding Memorial Day and Oct. 1 through Nov. 15. 5 trout (A) Hilton Creek downstream from Crowley Lake Drive. Season: Saturday preceding Memorial Day through Sept. 30. 5 trout per day. 10 trout in possession. (B) Hilton Creek upstream from Crowley Lake Drive. Season: Last Saturday in April through through Sept. 30. 5 trout per day. 10 trout in possession. (B) Hilton Creek upstream from Crowley Lake Drive. Season: Last Saturday in April through Nov. 15. 5 trout per day. 10 trout in possession. (78) Hot Creek (foulumne Co.), tributary to Spicer Meadows Reservoir. Season: All year. Only artificial files with barbless hooks may be used. 0 trout (79) Hiltins River and tributaries (Del Note Co.). Season: Closed to all fishing all year. 0 (80) Independence Lake and tributaries (Nevada and Siera cos.). NOTE: ALL LAHONTAN CUTTHROAT TROUT TAKEN SHALL BE IMMEDIATELY RETURNED TO THE WATER. 10 trout in possession. (B) Independence Lake				
Season: Closed to all fishing all year. (77) Hennessey Lake tributaries (Napa Co.). Season: Last Saturday in Apr. through Nov. 15. 5 trout (77.3) Hitton Creek (Mono Co.). (A) Hitton Creek downstream from Crowley Lake Drive. Season: Last Saturday in Apr. through the Friday preceding Memorial Day and Oct. 1 through Nov. 15. Minimum size limit: 18 inches total length. Only artificial lures with barbless hooks may be used. 5 trout per day. 10 trout in possession. (B) Hitton Creek upstream from Crowley Lake Drive. Season: Last Saturday in April through Nov. 15. 5 trout per day. 10 trout in possession. (77.5) Hobart Creek (Tuolume Co.), tributary to Spicer Meadows Reservoir. 5 trout per day. 10 trout in possession. (78) Hot Creek (Mono Co.). Hot Creek from the State hatchery property line to the confluence with the Owens River. 6 trout per day. 10 trout in possession. (79) Hillinis River and tributaries (Del Norte Co.). Season: Closed to all fishing all year. (80) Independence Lake and tributaries (Navada and Sierra cos.). NOTE: ALL LAHONTAN CUTTHROAT TROUT TAKEN SHALL BE IMMEDIATELY RETURNED TO THE WATER. (A) Independence Lake except Independence Lake within 300 feet of the mouths of all tributaries. 5 trout per day. 10 trout in possession. (B) Independence Lake except Independence Lake within 300 feet of the mouths of all tributaries. 5 trout per day. 10 trout in possession.	Sundays from the Friday before Labor Day through the last Sunday in Oct. Fishing hours: only from sunrise to sunset. Only artificial	0 trout		
(77) Hemessey Lake tributaries (Napa Co.). Season: Last Saturday in Apr. through Nov. 15. 5 trout (77.3) Hilton Creek (Mone Co.). (A) Hilton Creek (Mone Co.). (A) Hilton Creek (Mone Co.). Season: Last Saturday in Apr. through the Friday preceding Memorial Day and Oct. 1 through Nov. 15. Minimum size limit: 18 inches total length. Only artificial lures with barbless hooks may be used. 5 trout per day. 10 trout in possession. (B) Hilton Creek upstream from Crowley Lake Drive. 5 trout per day. 10 trout in possession. (B) Hilton Creek upstream from Crowley Lake Drive. 5 trout per day. 10 trout in possession. (77.5) Hobart Creek (Tuolumne Co.), tributary to Spicer Meadows Reservoir. 5 trout per day. 10 trout in possession. (77.5) Hobart Creek (Mone Co.). Hot Creek from the State hatchery property line to the confluence with the Owens River. 5 trout per day. 10 trout in possession. (78) Hut Creek (Mone Co.). Hot Creek from the State hatchery property line to the confluence with the Owens River. 5 trout per day. 10 trout in possession. Season: Closed to all fishing all year. (8) Independence Lake and tributaries (Nevada and Sierra cos.). NOTE: ALL LAHONTAN CUTTHROAT TROUT TAKEN SHALL BE IMMEDIATELY RETURNED TO THE WATER. 5 trout per day. 10 trout in possession. (B) Independence Lake tributaries. 5 trout per day. 10 trout in possession. Seas				
[77.3] Hilton Creek (Mono Co.). (A) Hilton Creek downstream from Crowley Lake Drive. Season: Last Saturday in Apr. through the Friday preceding Memorial Day and Oct. 1 through Nov. 15. Minimum size limit: 18 inches total length. Only artificial lures with barbless hooks may be used. Season: Saturday preceding Memorial Day through Sept. 30. (B) Hilton Creek upstream from Crowley Lake Drive. Season: Last Saturday in April through Nov. 15. 5 trout per day. 10 trout in possession. (77.5) Hebart Creek (Tuolumne Co.), tributary to Spicer Meadows Reservoir. Season: July 1 through Nov. 15. 5 trout per day. 10 trout in possession. (78) Hot Creek (Mono Co.). Hot Creek from the State hatchery property line to the confluence with the Owens River. Season: Closed to all fishing all year. (80) Independence Lake and tributaries (Del Norte Co.). Season: Closed to all fishing all year. (4) Independence Lake tributaries and Independence Lake within 300 feet of the mouths of all tributaries. Season: Closed to all fishing all year. (B) Independence Lake except Independence Lake within 300 feet of the mouths of all tributaries. Season: All year. 5 trout per day. 10 trout in possession. (81) Independence Lake except Independence Lake within 300 feet of the mouths of all tributaries. 5 trout per day. 10 trout in possession. (8				
(A) Hilton Creek downstream from Crowley Lake Drive. Season: Last Saturday in Apr. through the Friday preceding Memorial Day and Oct. 1 through Nov. 15. Minimum size limit: 18 inches total length. Only artificial lures with barbless hooks may be used. Season: Saturday preceding Memorial Day through Sept. 30. (B) Hilton Creek upstream from Crowley Lake Drive. Season: Last Saturday in April through Nov. 15. 5 trout per day. 10 trout in possession. (77.5) Hobart Creek (Tuolumne Co.), tributary to Spicer Meadows Reservoir. Season: July 1 through Nov. 15. 5 trout per day. 10 trout in possession. (78) Hot Creek (Mono Co.). Hot Creek from the State hatchery property line to the confluence with the Owens River. Season: All year. Only artificial flies with barbless hooks may be used. 0 trout (79) Illinois River and tributaries (Del Norte Co.). Season: Closed to all fishing all year. (80) Independence Lake and tributaries. (Nevada and Sierra cos.). NOTE: ALL LAHONTAN CUTTHROAT TROUT TAKEN SHALL BE IMMEDIATELY RETURNED TO THE WATER. (A) Independence Lake and tributaries. 5 trout per day. 10 trout in possession. Season: Closed to all fishing all year. 5 trout per day. 10 trout in possession. (B) Independence Lake except Independence Lake within 300 feet of the mouths of all tributaries. 5 trout per day. 10 trout in possession. (81) India Tom Lake (Siskiyou	Season: Last Saturday in Apr. through Nov. 15.	5 trout		
Season: Last Saturday in Apr. through the Friday preceding Memorial Day and Oct. 1 1 through Nov. 15. Minimum size limit: 18 inches total length. Only artificial lures with barbless hooks may be used. 2 trout Season: Saturday preceding Memorial Day through Sept. 30. 5 trout per day. 10 trout in possession. (B) Hilton Creek upstream from Crowley Lake Drive. 5 5 trout per day. 10 trout in possession. 77.5) Hobart Creek (Tuolumne Co.), tributary to Spicer Meadows Reservoir. 5 trout per day. 10 trout in possession. (78) Hot Creek (Mono Co.). Hot Creek from the State hatchery property line to the confluence with the Owens River. 0 trout Season: All year. Only artificial flies with barbless hooks may be used. 0 trout (79) Hildpendence Lake and tributaries (Nevada and Sierra cos.). NOTE: ALL LAHONTAN CUTTHROAT TROUT TAKEN SHALL BE IMMEDIATELY RETURNED TO THE WATER. (A) Independence Lake and tributaries and Independence Lake within 300 feet of the mouths of all tributaries. 5 trout per day. 10 trout in possession. (B) Independence Lake accept Independence Lake within 300 feet of the mouths of all tributaries. 5 trout per day. 10 trout in possession. (B) Independence Lake except Independence Lake within 300 feet of the mouths of all tributaries. 5 trout per day. 10 trout in possession. (B) Independence Lake active	(77.3) Hilton Creek (Mono Co.).			
Friday preceding Memorial Day and Oct. 1 through Nov. 15. Minimum size limit: 18 inches total length. Only artificial ures with barbless hooks may be used. 2 trout Season: Saturday preceding Memorial Day through Sept. 30. 5 trout per day. 10 trout in possession. (B) Hilton Creek upstream from Crowley Lake Drive. Season: Last Saturday in April through Nov. 15. 5 trout per day. 10 trout in possession. (77.5) Hohart Creek (Tuolumne Co.), tributary to Spicer Meadows Reservoir. 5 trout per day. 10 trout in possession. (78) Hot Creek (Mono Co.). Hot Creek from the State hatchery property line to the confluence with the Owens River. 5 trout per day. 10 trout in possession. (79) Illinois River and tributaries (Del Norte Co.). Season: Closed to all fishing all year. 0 trout (80) Independence Lake and tributaries. Season: Closed to all fishing all year. (A) Independence Lake except Independence Lake within 300 feet of the mouths of all tributaries. Season: All year. Only artificial lures with barbless hooks may be used. 5 trout per day. 10 trout in possession. (B) Independence Lake except Independence Lake within 300 feet of the mouths of all tributaries. 5 trout per day. 10 trout in possession. (B) Independence Lake except Independence Lake within 300 feet of the mouths of all tributaries. 5 trout per day. 10 trout in possession. (81) Independence Lake (Siskiyou Co.). Season: All year. 5 trout per day. 10 trout in possession.	(A) Hilton Creek downstream from Crowley Lake	Drive.		
through Sept. 30. possession. (B) Hilton Creek upstream from Crowley Lake Drive. Season: Last Saturday in April through Nov. 15. 5 trout per day. 10 trout in possession. (77.5) Hobart Creek (Tuolumne Co.), tributary to Spicer Meadows Reservoir. Season: July 1 through Nov. 15. 5 trout per day. 10 trout in possession. (77.6) Hot Creek (Mono Co.). Hot Creek from the State hatchery property line to the confluence with the Owens River. Season: All year. Only artificial flies with Do trout Season: Closed to all fishing all year. 0 trout Season: Closed to all fishing all year. (80) Independence Lake and tributaries (Nevada and Sierra cos.). NOTE: ALL LAHONTAN CUTTHROAT TROUT TAKEN SHALL BE IMMEDIATELY RETURNED TO THE WATER. (A) Independence Lake tributaries and Independence Lake within 300 feet of the mouths of all tributaries. Season: Closed to all fishing all year. (B) Independence Lake except Independence Lake within 300 feet of the mouths of all tributaries. Season: All year. 2 trout (81) Indian Tom Lake (Siskiyou Co.). Season: All year. Season: First Sat. in Mar. through Nov. 15. 5 trout per day. 10 trout in possession. (83) Islay Creek (San Luis Obispo Co.). Season: Closed to all fishing all year. (84) Independence Lake and Diz Lake Restrictions). 5 trout per day. 10 trout in possession. (81) Indian Tom Lake (Sis	Friday preceding Memorial Day and Oct. 1 through Nov. 15. Minimum size limit: 18 inches total length. Only artificial lures with	2 trout		
Season: Last Saturday in April through Nov. 15. 5 trout per day. 10 trout in possession. [77.5] Hobart Creek (Tuolumne Co.), tributary to Spicer Meadows Reservoir. Season: July 1 through Nov. 15. 5 trout per day. 10 trout in possession. [78] Hot Creek (Mono Co.). Hot Creek from the State hatchery property line to the confluence with the Owens River. Season: All year. Only artificial flies with barbless hocks may be used. 0 trout [79] Illinois River and tributaries (Del Norte Co.). Season: Closed to all fishing all year. [80] Independence Lake and tributaries (Nevada and Sierra cos.) NOTE: ALL LAHONTAN CUTTHROAT TROUT TAKEN SHALL BE IMMEDIATELY RETURNED TO THE WATER. (A) Independence Lake tributaries and Independence Lake within 300 feet of the mouths of all tributaries. Season: Closed to all fishing all year. (B) Independence Lake except Independence Lake within 300 feet of the mouths of all tributaries. Season: All year. Only artificial lures with barbless hooks may be used. 5 trout per day. 10 trout in possession. [81] Indian Tom Lake (Siskiyou Co.). Season: All year. Season: First Sat. in Mar. through Nov. 15. 5 trout per day. 10 trout in possession. [83] Islay Creek (San Luis Obispo Co.). 5 trout per day. 10 trout in possession. [84] Junction Lake and tributaries (Mono Co.) including the lake's outlet stream to Highway 108.				
Nov. 15. possession. [77.5] Hobart Creek (Tuolumne Co.), tributary to Spicer Meadows Reservoir. Season: July 1 through Nov. 15. 5 trout per day. 10 trout in possession. [78] Hot Creek (Mono Co.). Hot Creek from the State hatchery property line to the confluence with the Owens River. 5 trout per day. 10 trout in possession. [78] Hot Creek (Mono Co.). Hot Creek from the State hatchery property line to the confluence with the Owens River. 0 trout Season: All year. Only artificial flies with barbless hooks may be used. 0 trout [79] Illinois River and tributaries (Del Norte Co.). Season: Closed to all fishing all year. [80] Independence Lake and tributaries (Nevada and Sierra cos.). NOTE: ALL LAHONTAN CUTTHROAT TROUT TAKEN SHALL BE IMMEDIATELY RETURNED TO THE WATER. (A) Independence Lake tributaries and Independence Lake within 300 feet of the mouths of all tributaries. 5 trout per day. 10 trout in possession. (B) Independence Lake except Independence Lake within 300 feet of the mouths of all tributaries. 5 trout per day. 10 trout in possession. (B1) Indian Tom Lake (Siskiyou Co.). Season: All year. 2 trout (82) Invg County, Southwestern portion, in all waters bounded by the Inyo County line on the south and west, Independence Creek on the north (open to fishing), and Highway 395 on the east (also see Cottonwood Creek and Diaz Lake Restrictions). 5 trout per day. 10 trout in possession. (83) Islay Creek (San	(B) Hilton Creek upstream from Crowley Lake Dri	ive.		
Season: July 1 through Nov. 15. 5 trout per day. 10 trout in possession. [78] Hot Creek (Mono Co.). Hot Creek from the State hatchery property line to the confluence with the Owens River. 0 trout Season: All year. Only artificial flies with barbless hooks may be used. 0 trout [79] Illinois River and tributaries (Del Norte Co.). Season: Closed to all fishing all year. [80] Independence Lake and tributaries (Nevada and Sierra cos.). NOTE: ALL LAHONTAN CUTTHROAT TROUT TAKEN SHALL BE IMMEDIATELY RETURNED TO THE WATER. (A) Independence Lake tributaries and Independence Lake within 300 feet of the mouths of all tributaries. 5 trout per day. 10 trout in possession. (B) Independence Lake except Independence Lake within 300 feet of the mouths of all tributaries. 5 trout per day. 10 trout in possession. (B) Independence Cake except Independence Lake within 300 feet of the mouths of all tributaries. 5 trout per day. 10 trout in possession. (B) Independence Cake except Independence Lake within 300 feet of the mouths of all tributaries. 5 trout per day. 10 trout in possession. (B1) Indian Tom Lake (Siskiyou Co.). Season: All year. 2 trout (B2) Inyo County, Southwestern portion, in all waters bounded by the Inyo County line on the south and west, Independence Creek on the north (open to fishing), and Highway 395 on the east (also see Cottonwood Creek and Diaz Lake Restrictions). 5 trout per day. 10 trout in possession. (B3) Islay Creek (San Luis Obisp	Nov. 15.	possession.		
Season: July Trinougn Nov. 15. possession. [78] Hot Creek (Mono Co.). Hot Creek from the State hatchery property line to the confluence with the Owens River. 0 trout Season: All year. Only artificial flies with barbless hooks may be used. 0 trout [79] Illinois River and tributaries (Del Norte Co.). Season: Closed to all fishing all year. [80] Independence Lake and tributaries (Nevada and Sierra cos.). NOTE: ALL LAHONTAN CUTTHROAT TROUT TAKEN SHALL BE IMMEDIATELY RETURNED TO THE WATER. (A) Independence Lake tributaries and Independence Lake within 300 feet of the mouths of all tributaries. Season: Closed to all fishing all year. (B) Independence Lake except Independence Lake within 300 feet of the mouths of all tributaries. 5 trout per day. 10 trout in possession. (B1) Indian Tom Lake (Siskiyou Co.). Season: All year. 2 trout (B2) Inyo County, Southwestern portion, in all waters bounded by the Inyo County line on the south and west, Independence Creek on the north (open to fishing), and Highway 395 on the east (also see Cottonwood Creek and Diaz Lake Restrictions). 5 trout per day. 10 trout in possession. (B3) Islay Creek (San Luis Obispo Co.). Season: Closed to all fishing all year. 5 trout per day. 10 trout in possession. (B41) Junction Lake and tributaries (Mono Co.) including the lake's outlet stream to Highway 108. Season: Closed to all fishing all year. (B43) Junet and Lake tributaries (Tulare Co.). 5 t	(77.5) Hobart Creek (Tuolumne Co.), tributary to Spicer Mead	ows Reservoir.		
the Owens River. Season: All year. Only artificial flies with barbless hooks may be used. 0 trout [79] Illinois River and tributaries (Del Norte Co.). Season: Closed to all fishing all year. (80) Independence Lake and tributaries (Nevada and Sierra cos.). NOTE: ALL LAHONTAN CUTTHROAT TROUT TAKEN SHALL BE IMMEDIATELY RETURNED TO THE WATER. (A) Independence Lake tributaries and Independence Lake within 300 feet of the mouths of all tributaries. Season: Closed to all fishing all year. (B) Independence Lake except Independence Lake within 300 feet of the mouths of all tributaries. Season: All year. Only artificial lures with barbless hooks may be used. 5 trout per day. 10 trout in possession. [81] Indian Tom Lake (Siskiyou Co.). Season: All year. Season: All year. 2 trout [82] Ingo County, Southwestern portion, in all waters bounded by the Inyo County line on the south and west, Independence Creek on the north (open to fishing), and Highway 395 on the east (also see Cottonwood Creek and Diaz Lake Restrictions). Season: First Sat. in Mar. through Nov. 15. 5 trout per day. 10 trout in possession. [83] Islay Creek (San Luis Obispo Co.). Season: Closed to all fishing all year. [84.] Junction Lake and tributaries (Mono Co.) including the lake's outlet stream to Highway 108. Season: All year. 5 trout per day. 10 trout in possession. [85] Kent Lake tributaries (Marin Co.).		possession.		
barbless hooks may be used. 0 trout (79) Illinois River and tributaries (Del Norte Co.). Season: Closed to all fishing all year. (80) Independence Lake and tributaries (Nevada and Sierra cos.). NOTE: ALL LAHONTAN CUTTHROAT TROUT TAKEN SHALL BE IMMEDIATELY RETURNED TO THE WATER. (A) Independence Lake tributaries and Independence Lake within 300 feet of the mouths of all tributaries. Season: Closed to all fishing all year. (B) Independence Lake except Independence Lake within 300 feet of the mouths of all tributaries. Season: All year. Only artificial lures with barbless hooks may be used. 5 trout per day. 10 trout in possession. (81) Indian Tom Lake (Siskiyou Co.). Season: All year. Season: First Sat. in Mar. through Nov. 15. 5 trout per day. 10 trout in possession. (83) Islay Creek (San Luis Obispo Co.). Season: Closed to all fishing all year. (84) Junction Lake and tributaries (Mono Co.) including the lake's outlet stream to Highway 108. Season: Closed to all fishing all year. (84.5) Kaweah River and tributaries (Tulare Co.). Season: All year. 5 trout per day. 10 trout in possession. (85) Kent Lake tributaries (Marin Co.).		y property line to the confluence with		
Season: Closed to all fishing all year. [80] Independence Lake and tributaries (Nevada and Sierra cos.). NOTE: ALL LAHONTAN CUTTHROAT TROUT TAKEN SHALL BE IMMEDIATELY RETURNED TO THE WATER. (A) Independence Lake tributaries and Independence Lake within 300 feet of the mouths of all tributaries. Season: Closed to all fishing all year. (B) Independence Lake except Independence Lake within 300 feet of the mouths of all tributaries. Season: All year. Only artificial lures with barbless hooks may be used. 5 trout per day. 10 trout in possession. [81] Indian Tom Lake (Siskiyou Co.). Season: All year. Season: All year. 2 trout [82] Inyo County, Southwestern portion, in all waters bounded by the Inyo County line on the south and west, Independence Creek on the north (open to fishing), and Highway 395 on the east (also see Cottonwood Creek and Diaz Lake Restrictions). Season: First Sat. in Mar. through Nov. 15. 5 trout per day. 10 trout in possession. [83] Islay Creek (San Luis Obispo Co.). Season: Closed to all fishing all year. [84] Junction Lake and tributaries (Mono Co.) including the lake's outlet stream to Highway 108. Season: All year. 5 trout per day. 10 trout in possession. [85] Kent Lake tributaries (Marin Co.). 5 trout per day. 10 trout in possession.	barbless hooks may be used.	0 trout		
[80] Independence Lake and tributaries (Nevada and Sierra cos.). NOTE: ALL LAHONTAN CUTTHROAT TROUT TAKEN SHALL BE IMMEDIATELY RETURNED TO THE WATER. (A) Independence Lake tributaries and Independence Lake within 300 feet of the mouths of all tributaries. Season: Closed to all fishing all year. (B) Independence Lake except Independence Lake within 300 feet of the mouths of all tributaries. Season: All year. Only artificial lures with barbless hooks may be used. [81] Indian Tom Lake (Siskiyou Co.). Season: All year. 2 trout [82] Invo County, Southwestern portion, in all waters bounded by the Inyo County line on the south and west, Independence Creek on the north (open to fishing), and Highway 395 on the east (also see Cottonwood Creek and Diaz Lake Restrictions). Season: First Sat. in Mar. through Nov. 15. 5 trout per day. 10 trout in possession. [83] Islay Creek (San Luis Obispo Co.). 5 trout per day. 10 trout in possession. [84] Junction Lake and tributaries (Mono Co.) including the lake's outlet stream to Highway 108. Season: Closed to all fishing all year. [84.5] Kaweah River and tributaries (Tulare Co.). Season: All year. 5 trout per day. 10 trout in possession. [85] Kent Lake tributaries (Marin Co.). 5 trout per day. 10 trout in possession.				
the mouths of all tributaries. Season: Closed to all fishing all year. (B) Independence Lake except Independence Lake within 300 feet of the mouths of all tributaries. Season: All year. Only artificial lures with barbless hooks may be used. 5 trout per day. 10 trout in possession. (81) Indian Tom Lake (Siskiyou Co.). 2 trout Season: All year. 2 trout (82) Invo County, Southwestern portion, in all waters bounded by the Invo County line on the south and west, Independence Creek on the north (open to fishing), and Highway 395 on the east (also see Cottonwood Creek and Diaz Lake Restrictions). Season: First Sat. in Mar. through Nov. 15. 5 trout per day. 10 trout in possession. (83) Islay Creek (San Luis Obispo Co.). Season: Closed to all fishing all year. (84) Junction Lake and tributaries (Mono Co.) including the lake's outlet stream to Highway 108. Season: Closed to all fishing all year. (84.5) Kaweah River and tributaries (Tulare Co.). Season: All year. 5 trout per day. 10 trout in possession. (85) Kent Lake tributaries (Marin Co.).	(80) Independence Lake and tributaries (Nevada and Sierra cos.). NOTE: ALL LAHONTAN CUTTHROAT TROUT TAKEN SHALL BE			
(B) Independence Lake except Independence Lake within 300 feet of the mouths of all tributaries. Season: All year. Only artificial lures with barbless hooks may be used. 5 trout per day. 10 trout in possession. (81) Indian Tom Lake (Siskiyou Co.). 5 trout per day. 10 trout in possession. Season: All year. 2 trout (82) Inyo County, Southwestern portion, in all waters bounded by the Inyo County line on the south and west, Independence Creek on the north (open to fishing), and Highway 395 on the east (also see Cottonwood Creek and Diaz Lake Restrictions). 5 trout per day. 10 trout in possession. (83) Islay Creek (San Luis Obispo Co.). 5 terout per day. 10 trout in possession. (84) Junction Lake and tributaries (Mono Co.) including the lake's outlet stream to Highway 108. Season: Closed to all fishing all year. (84.5) Kaweah River and tributaries (Tulare Co.). Season: All year. 5 trout per day. 10 trout in possession. (85) Kent Lake tributaries (Marin Co.).	the mouths of all tributaries.	ence Lake within 300 feet of		
Season: All year. Only artificial lures with barbless hooks may be used. 5 trout per day. 10 trout in possession. [81] Indian Tom Lake (Siskiyou Co.). Season: All year. 2 trout [82] Inyo County, Southwestern portion, in all waters bounded by the Inyo County line on the south and west, Independence Creek on the north (open to fishing), and Highway 395 on the east (also see Cottonwood Creek and Diaz Lake Restrictions). 5 trout per day. 10 trout in possession. Season: First Sat. in Mar. through Nov. 15. 5 trout per day. 10 trout in possession. [83] Islay Creek (San Luis Obispo Co.). Season: Closed to all fishing all year. [84] Junction Lake and tributaries (Mono Co.) including the lake's outlet stream to Highway 108. Season: Closed to all fishing all year. [84.5] Kaweah River and tributaries (Tulare Co.). Season: All year. 5 trout per day. 10 trout in possession. [85] Kent Lake tributaries (Marin Co.).	(B) Independence Lake except Independence La	ake within 300 feet of the		
[81] Indian Tom Lake (Siskiyou Co.). Season: All year. 2 trout [82] Inyo County, Southwestern portion, in all waters bounded by the Inyo County line on the south and west, Independence Creek on the north (open to fishing), and Highway 395 on the east (also see Cottonwood Creek and Diaz Lake Restrictions). Season: First Sat. in Mar. through Nov. 15. 5 trout per day. 10 trout in possession. [83] Islay Creek (San Luis Obispo Co.). Season: Closed to all fishing all year. [84] Junction Lake and tributaries (Mono Co.) including the lake's outlet stream to Highway 108. Season: Closed to all fishing all year. [84.5] Kaweah River and tributaries (Tulare Co.). Season: All year. [85] Kent Lake tributaries (Marin Co.).	Season: All year. Only artificial lures with			
(82) Inyo County, Southwestern portion, in all waters bounded by the Inyo County line on the south and west, Independence Creek on the north (open to fishing), and Highway 395 on the east (also see Cottonwood Creek and Diaz Lake Restrictions). Season: First Sat. in Mar. through Nov. 15. 5 trout per day. 10 trout in possession. (83) Islay Creek (San Luis Obispo Co.). 5 terout per day. 10 trout in possession. Season: Closed to all fishing all year. [84] Junction Lake and tributaries (Mono Co.) including the lake's outlet stream to Highway 108. Season: Closed to all fishing all year. [84.5] Kaweah River and tributaries (Tulare Co.). Season: All year. 5 trout per day. 10 trout in possession. [85] Kent Lake tributaries (Marin Co.). 5 trout per day. 10 trout in possession.	-	possession.		
south and west, Independence Creek on the north (open to fishing), and Highway 395 on the east (also see Cottonwood Creek and Diaz Lake Restrictions). Season: First Sat. in Mar. through Nov. 15. 5 trout per day. 10 trout in possession. [83] Islay Creek (San Luis Obispo Co.). Season: Closed to all fishing all year. [84] Junction Lake and tributaries (Mono Co.) including the lake's outlet stream to Highway 108. Season: Closed to all fishing all year. [84.5] Kaweah River and tributaries (Tulare Co.). Season: All year. [85] Kent Lake tributaries (Marin Co.).				
Season: Pirst Sat. In Mar. through Nov. 15. possession. [83] Islay Creek (San Luis Obispo Co.). Season: Closed to all fishing all year. [84] Junction Lake and tributaries (Mono Co.) including the lake's outlet stream to Highway 108. Season: Closed to all fishing all year. [84.5] Kaweah River and tributaries (Tulare Co.). Season: All year. [85] Kent Lake tributaries (Marin Co.).	south and west, Independence Creek on the north (open to fish	ning), and Highway 395 on the east		
Season: Closed to all fishing all year. (84) Junction Lake and tributaries (Mono Co.) including the lake's outlet stream to Highway 108. Season: Closed to all fishing all year. (84.5) Kaweah River and tributaries (Tulare Co.). Season: All year. (85) Kent Lake tributaries (Marin Co.).				
(84) Junction Lake and tributaries (Mono Co.) including the lake's outlet stream to Highway 108. Season: Closed to all fishing all year. (84.5) Kaweah River and tributaries (Tulare Co.). Season: All year. 5 trout per day. 10 trout in possession. (85) Kent Lake tributaries (Marin Co.).				
Season: Closed to all fishing all year. (84.5) Kaweah River and tributaries (Tulare Co.). Season: All year. 5 trout per day. 10 trout in possession. (85) Kent Lake tributaries (Marin Co.).	· · ·			
(84.5) Kaweah River and tributaries (Tulare Co.). Season: All year. 5 trout per day. 10 trout in possession. (85) Kent Lake tributaries (Marin Co.).		lake's outlet stream to Highway 108.		
(85) Kent Lake tributaries (Marin Co.).				
	Season: All year.			
Season: Last Saturday in Apr. through Nov. 15. 5 trout				
	Season: Last Saturday in Apr. through Nov. 15.	5 trout		

1.30(II) ALFRADETIGAL LIST	UF WAIENS WITH
AREA OR BODY OF WATER, OPEN SEASON, And special reglations	DAILY BAG AND Possession limit
(86) Kern River (Kern and Tulare cos.).	
(A) From Lake Isabella to the Johnsondale bridge	
Season: All year.	5 trout per day. 10 trout in possession.
(B) From Johnsondale bridge upstream to the po Service Trail 33E30 heads east to join the Rinco	
Season: Last Saturday in Apr. through Nov. 15. Minimum size limit: 14 inches total length. Only artificial lures with barbless hooks may be used.	2 trout
Season: Nov. 16 through the Friday preceding the last Saturday in Apr. Only artificial lures with barbless hooks may be used.	0 trout
(C) From the point where U.S. Forest Service Tra the Rincon Trail upstream to the mouth of Tynda	
Season: Last Saturday in Apr. through Nov. 15. Maximum size limit: 10 inches total length for rainbow trout only. Only artificial lures with barbless hooks may be used.	2 trout
(87) Kings River (Fresno Co.).	
(A) Kings River, South Fork from its confluence we downstream to the Highway 180 crossing at Boy	
Season: All year.	2 trout
(B) Kings River South Fork, from the Highway 18 downstream to the main stem; Middle Fork, from Kings Canyon National Park downstream to the from the confluence of the South and Middle for Dike Campground.	n the western boundary of main stem; and main stem;
Season: All year. Only artificial lures with barbless hooks may be used.	0 trout
(C) Kings River, from Garnet Dike Campground of	downstream to Pine Flat Lake
Season: All year.	2 trout
(D) Kings River from Pine Flat Dam downstream Engineers Bridge on Pine Flat Road.	
 Season: Last Saturday in Apr. through Nov. 15. (E) Kings River Thorburn Spawning Channel, the located 5 miles downstream from Pine Flat Dam a 200-foot radius of the channel exit. 	e 2,200 foot long channel
Season: Closed to all fishing all year.	
(F) Kings River from Cobbles (Alta) Weir downstr crossing.	eam to the Highway 180
Season: All year. Only artificial lures with barbless hooks may be used.	0 trout
(89) Kirman (Carmen) Lake (Mono Co.).	
Season: Last Saturday in Apr. through Nov 15. Minimum size limit: 16 inches total length. Only artificial lures with barbless hooks may be used.	2 trout
(90) Kirman (Carmen) Lake tributaries (Mono Co.).	
Season: Closed to all fishing all year.	
 (91) Klamath River above Iron Gate Dam. (A) Klamath River main stem and all tributaries at Shovel Creek and tributaries. The Klamath River the mouth of Shovel Creek is closed to all fishing 	main stem within 250 feet of
Season: Last Saturday in Apr. through Nov. 15.	5 trout per day. 10 trout in
(B) Shovel Creek and tributaries above mouth of	possession Panther Creek.
Season: Last Saturday in Apr. through Nov. 15.	
(C) Shovel Creek and tributaries up to and includ	ling Panther Creek.
Season: Closed to all fishing all year. (91.1) Klamath River all anadromous waters in the Lower K Iron Gate and Lewiston dams (Del Norte, Humboldt, Siskiyou,	
Season: (See North Coast District Regulations, Section 7.00(a)(5), for the non-anadromous waters of the Lower Klamath River Basin.)	

AREA OR BODY OF WATER, OPEN SEASON, And special reglations	DAILY BAG AND Possession limit	
NOTE: The Lower Klamath River Basin fishing regulations are available in the 2017-2018 supplemental fishing regulations booklet. The 2017 salmon regulations will be decided in April 2017 by the California Fish and Game Commission to align with the 2017 federal salmon regulations. The final 2017 salmon regulations will be announced on the Department web site (wildlife.ca.gov) and will be available in the 2017-2018 supplemental fishing regulations booklet in May 2017.		
(92) Klopp Lake (Humboldt Co.).		
Season: All year. Only artificial lures with barbless hooks may be used.	2 trout	
(93) Laguna de Santa Rosa (Sonoma Co. tributary to Russia Road bridge.	n River) upstream from Guerneville	
Season: Last Saturday in Apr. through Nov. 15.	Open to fishing for non- salmonids only. Closed to the take of trout and steelhead.	
(95) Lagunitas Creek and tributaries (Marin Co.).		
Season: Closed to all fishing all year.		
(96) Lagunitas Lake (Marin Co.).		
Season: All year. Maximum size limit: 14 inches total length. Only artificial lures with barbless hooks may be used.	2 trout	
(96.5) Lane Lake (Mono Co.).		
Season: Last Saturday in Apr. through Nov. 15.	2 trout	
(98) Lassen Creek and tributaries (Modoc Co.).		
Season: Saturday preceding Memorial Day through Nov. 15. Only artificial lures with barbless hooks may be used.	0 trout	
(98.5) Laurel Lakes and tributaries (Mono Co.).		
Season: Last Saturday in Apr. through Nov. 15. Minimum size limit: 14 inches total length. Only artificial lures with barbless hooks may be used.	2 trout	
(98.6) Lee Vining Creek from the Lee Vining conduit downst	ream to Mono Lake (Mono Co.).	
Season: Last Saturday in Apr. through Nov. 15.	2 trout	
(99) Limeklin Creek and tributaries above Highway 1 (Mont Restrictions, Section 8.00(c)(9).	erey Co.). Also see Low-Flow	
Season: Dec. 1 through Mar. 7, but only on Sat., Sun., Wed., legal holidays and opening and closing days. Only barbless hooks may be used.	2 hatchery trout or hatchery steelhead.** 4 hatchery trout or hatchery steelhead** in possession.	
(100) Little Butano Creek above the diversion dam at Butano) State Park (San Mateo Co.).	
Season: Last Saturday in Apr. through Nov. 15.	5 trout	
(101) Little Cottonwood Creek and tributaries (Inyo Co.).		
Season: See Cottonwood Creek 7.50(b)(48).		
(102) Little River (Humboldt Co.) downstream from the Coun tributaries.	ty Road bridge at Crannell, excluding	
Season: Fourth Saturday in May through Mar. 31. Cutthroat trout minimum size limit: 10 inches total length. Only artificial lures with barbless hooks may be used from the fourth Saturday in May through Oct. 31. Only barbless hooks may be used from Nov. 1 through Mar. 31.	2 cutthroat trout. 2 hatchery trout or hatchery steelhead.** 4 hatchery trout or hatchery steelhead** in possession.	
(103) Little Sur River and tributaries above Coast Road (Mo	nterey Co.).	
Season: Fourth Saturday in May through Oct. 31. Only artificial lures with barbless hooks may be used.	2 hatchery trout or hatchery steelhead.** 4 hatchery trout or hatchery steelhead** in possession.	
(103.5) Little Truckee River (Sierra and Nevada cos.) from S downstream to Boca Reservoir.		
Season: Last Saturday in Apr. through Nov. 15. Maximum size limit: 14 inches total length. Only artificial lures with barbless hooks may be used.	2 trout	
Season: Nov.16 through the Friday preceding the last Saturday in Apr. Only artificial lures with barbless hooks may be used.	O trout	

7.50(b) ALPHABETICAL LIST OF WATERS WITH SPECIAL FISHING REGULATIONS (CONT.) AREA OR BODY OF WATER, OPEN SEASON, DAILY BAG AND AREA OR BODY OF WATER, OPEN SEASON, DAILY BAG AND AND SPECIAL REGLATIONS POSSESSION LIMIT AND SPECIAL REGLATIONS POSSESSION LIMIT (104) Llagas Creek (Santa Clara Co.). Also see Low-Flow Restrictions, Section 8.00(c)(5). (B) Martis Lake tributaries Season: Closed to all fishing all year. (A) From mouth to Monterey Highway Bridge. (113) Mattole River (Humboldt Co.). Also see Section 8.00(a) Season: Dec. 1 through Mar. 7, but only 2 hatchery trout or hatchery steelhead.** on Sat., Sun., Wed., legal holidays and (A) Mattole River main stem from mouth to 200 yards upstream. opening and closing days. Only barbless 4 hatchery trout or hatchery Season: Closed to all fishing all year. hooks may be used. steelhead** in possession. (B) Mattole River main stem from 200 yards upstream of mouth to confluence (B) From Monterey Highway Bridge to Chesbro Dam with Stansberry Creek. Season: Closed to all fishing all year. 2 hatchery trout or Season: Jan. 1 through Mar. 31. Only (104.3) Los Angeles Aqueduct from Owens River to Alabama Gates (Inyo County). hatchery steelhead.** artificial lures with barbless hooks may be 5 trout per day. 10 trout in 4 hatchery trout or hatchery Season: First Saturday in Mar. through Nov. 15. used possession. steelhead** in possession. Season: Nov.16 through the Friday preceding (C) Mattole River main stem from confluence with Stansberry Creek to 5 trout the first Saturday in Mar. confluence with Honeydew Creek. (104.5) Los Osos Creek (San Luis Obispo Co.) Season: Jan. 1 through Mar 31 and Fourth 2 hatcherv trout or Saturday in May through Aug. 31. Only hatchery steelhead.** Season: Closed to all fishing all year. 4 hatchery trout or hatchery artificial lures with barbless hooks may be (105) Los Padres Reservoir (Monterey Co.) steelhead** in possession. used. Season: Last Saturday in Apr. through Nov. 15. (115) McCloud River and tributaries (Shasta and Siskiyou cos.). Also see Sierra District General 5 brown trout. 0 rainbow Only artificial lures with barbless hooks may Regulations (Section 7.00(b)) trout. be used. (A) Moosehead Creek and all tributaries. (106) Macklin Creek (Nevada Co.), arising near Milton-Bowman Tunnel alignment, flowing Season: Closed to all fishing all year. northwesterly and having its junction with the Middle Fork Yuba River about 2-1/4 miles downstream from Milton Reservoir. (B) McKay Creek and all tributaries including Sheepheaven Spring. Season: Closed to all fishing all year. Season: Closed to all fishing all year. (107) Mad River and tributaries (Humboldt Co.) (C) Edson Creek and all tributaries, excluding Dry Creek. Season: Closed to all fishing all year. (A) Mad River from the mouth to 200 yards upstream. (D) Swamp Creek and all tributaries. 2 hatchery trout or Season: Jan. 1 through Mar. 31. Only hatchery steelhead.** Season: Last Saturday in Apr. through Nov. artificial lures with barbless hooks may be 4 hatchery trout or hatchery 15. Only artificial lures with barbless hooks 0 trout used steelhead** in possession. may be used (B) Mad River main stem, from 200 yards above its mouth upstream to the (E) McCloud River from McCloud Dam downstream to confluence of confluence with Cowan Creek, excluding tributaries. Also see Low-Flow Ladvbug Creek. Restrictions, Section 8,00(a)4) Season: Last Saturday in Apr. through Nov. Season: Fourth Saturday in May through 15. Only artificial lures with barbless hooks 2 trout 2 hatchery trout or Mar. 31. Only artificial lures with barbless may be used hatchery steelhead.** hooks may be used from the fourth Saturday 4 hatchery trout or hatchery (F) McCloud River from confluence of Ladybug Creek downstream to lower in May through Oct. 31. Only barbless hooks steelhead** in possession. boundary of the U.S. Forest Service loop (southern boundary of section 36, may be used from Nov 1 through Mar. 31. T38N, R3W). (C) Mad River main stem, from the confluence with Cowan Creek to the Season: Last Saturday in Apr. through Nov. confluence with Deer Creek, excluding tributaries. 15. Only artificial lures with barbless hooks 0 trout Season: Closed to all fishing all year. may be used. (D) Mad River main stem from the confluence with Deer Creek to Ruth Dam. (G) McCloud River from the lower boundary of the U.S. Forest Service loop (southern boundary of section 36, T38N, R3W) downstream to the upper bound-2 hatchery trout or Season: Fourth Saturday in May through hatchery steelhead.** ary of the McCloud River Club (southern boundary of section 14, T37N, R3W). Oct. 31. Only artificial lures with barbless 4 hatchery trout or hatchery steelhead** in possession. Season: Closed to all fishing all year. hooks may be used. (115.2) McDonald Creek (Humboldt Co.) (E) Mad River and tributaries above Ruth Dam. Season: Closed to all fishing all year. Season: Last Saturday in May through 5 trout per day. 10 trout in (115.3) McGee Creek (Mono Co.). possession. Nov. 15 (A) McGee Creek downstream from Highway 395. (109) Mammoth Pool (Fresno and Madera cos.) Season: Last Saturday in Apr. through the 5 trout per day. 10 trout in Friday preceding Memorial Day and Oct. Season: June 16 through Apr. 30. possession. 1 through Nov. 15. Minimum size limit: 18 2 trout (110) Mammoth Pool tributaries (Fresno and Madera cos.) from their mouths to a point 300 feet inches total length. Only artificial lures with upstream barbless hooks may be used. 5 trout per day. 10 trout in Season: Saturday preceding Memorial Day 5 trout per day. 10 trout in Season: June 16 through Nov. 15. possession through Sept. 30. possession. (111) Martis Creek from the Martis Lake dam downstream to the confluence with the Truckee (B) McGee Creek upstream from Highway 395. River (Nevada Co.) 5 trout per day. 10 trout in Season: Last Saturday in April through Season: Last Saturday in Apr. through Nov. Nov. 15. possession. 15. Minimum size limit: 14 inches total length. (115.4) McKay Creek and all tributaries (Siskiyou Co. 2 trout Only artificial lures with barbless hooks may Season: See McCloud River 7.50(b)(115). be used (115.6) McLeod Lake (Mono Co.) (112) Martis Lake and tributaries (Nevada and Placer cos.) Season: Last Saturday in Apr. through Nov. 15. (A) Martis Lake. Only artificial lures with barbless hooks may 0 trout Season: Last Saturday in Apr. through Nov. be used 15. Only artificial lures with barbless hooks 0 trout may be used.

AREA OR BODY OF WATER, OPEN SEASON, DAILY BAG AN And special reglations possession Li	
(115.8) Meiss Lake (Alpine Co.).	
Season: Closed to all fishing all year.	
(116) Mendocino Lake tributaries (Mendocino Co.).	
Season: Last Saturday in Apr. through Nov. 15. 5 trout (117) Merced River (Mariposa Co.).	
(A) From the Happy Isles footbridge downstream to the western boun Yosemite National Park at El Portal.	dary of
Season: Last Saturday in Apr. through Nov.0 rainbow tro15. Only artificial lures with barbless hooks may be used.5 brown trout pe 10 brown trout in pos	r day.
(B) From the western boundary of Yosemite National Park at El Portal boundary downstream to Foresta bridge.	
Season: All year. Only artificial lures with barbless hooks may be used. 0 rainbow tro 5 brown trout pe 10 brown trout in pos	r day.
(C) From Foresta bridge downstream to Lake McClure.	
Season: Last Saturday in Apr. through 5 trout per day. 10 possession	
Season: Nov. 16 through the Friday preceding the last Saturday in Apr. 2 trout	
(118) Merced River (Merced Co.).	
(A) From Crocker-Huffman Dam downstream to the Schaffer bridge o Oakdale Road.	n
Season: Jan. 1 through Oct. 31. 2 hatchery trou hatchery steelhe	
Only artificial lures with barbless hooks may be used. 4 hatchery trout or 1 steelhead** in pose	hatchery
(B) From the Schaffer bridge on Oakdale Road downstream to the me	outh.
Season: Jan. 1 through Oct. 31.	
Bait may be used from Jan. 1 - Oct. 31. How- ever, from Apr. 1 through the Friday preced- ing the fourth Saturday in May, bait may be used only with single hooks having a gap between 1/2 and 1 inch, or with multiple hooks having a gap between 1/4 and 1/2 inch.	ad.** hatchery
(118.2) Milk Ranch Creek and tributaries (Alpine Co.) above the confluence with the N Mokelumne River.	lorth Fork
Season: Closed to all fishing all year.	
(118.5) Mill Creek (Mono Co. tributary to West Walker River) and tributaries upstream t confluence with Lost Cannon Creek.	from
Season: Closed to all fishing all year. (119) Mill Creek (Tehama Co.).	
(A) From the Lassen National Park boundary downstream to the U.S. Go Survey gauging station cable crossing at the mouth of Mill Creek Canyo	
Season: Last Saturday in Apr. through Nov. 15. Only artificial lures with barbless hooks may be used. 2 hatchery trout 4 hatchery trout or steelhead** in poss	ead.** hatchery
(B) From U.S. Geological Survey gauging station cable crossing at m Mill Creek Canyon downstream to the mouth of Mill Creek.	outh of
(120) Milton Lake and Middle Fork Yuba River between Milton Lake and Jackson Mea Dam (Nevada and Sierra cos.). Season: Last Saturday in Apr. through Nov. 15.	adows
Season' Last Saturday in Apr. through Nov. 15	
Maximum size limit: 12 inches total length. Only 2 trout artificial lures with barbless hooks may be used. (122) Mitchell Creek and tributaries (Contra Costa Co.).	
Maximum size limit: 12 inches total length. Only artificial lures with barbless hooks may be used. 2 trout (122) Mitchell Creek and tributaries (Contra Costa Co.). Season: Closed to all fishing all year.	
Maximum size limit: 12 inches total length. Only artificial lures with barbless hooks may be used. 2 trout (122) Mitchell Creek and tributaries (Contra Costa Co.).	
Maximum size limit: 12 inches total length. Only artificial lures with barbless hooks may be used. 2 trout (122) Mitchell Creek and tributaries (Contra Costa Co.). Season: Closed to all fishing all year. (124) Mokelumne River (San Joaquin Co.). 124	

AREA OR BODY OF WATER, OPEN SEASON, And special reglations	DAILY BAG AND Possession limit	
Season: July 16 through Oct. 15.	1 hatchery trout or hatchery steelhead.** 2 Chinook salmon.	
(B) From the Highway 99 bridge to the Woodbrid including Lodi Lake.	ge Irrigation District Dam	
Season: Jan. 1 through July 15.	1 hatchery trout or 1 hatchery steelhead.**	
Season: July 16 through Dec. 31.	1 hatchery trout or hatchery steelhead.** 2 Chinook salmon.	
(D) From the Lower Sacramento Road bridge to of this regulation, this river segment is defined as tributary sloughs downstream of the Lower Sacra of Highway 160 and north of Highway 12.	s Mokelumne River and its	
Season: Jan. 1 through July 15.	1 hatchery trout or 1 hatchery steelhead.**	
Season: July 16 through Dec. 16.	1 hatchery trout or hatchery steelhead.** 2 Chinook salmon.	
Season: Dec. 17 through Dec. 31.	1 hatchery trout or 1 hatchery steelhead.**	
(125) Mono Creek (Fresno Co.) and tributaries from Edison Li the North Fork Mono Creek.		
Season: June 1 through Oct. 15.	5 trout per day. 10 trout in possession.	
(125.5) Moosehead Creek and all tributaries (Shasta and Si	iskiyou cos.).	
Season: See McCloud River 7.50(b)(115).		
(126) Murray Canyon Creek and tributaries (Alpine Co.) ups 1/4 mile above the confluence with the East Fork Carson River		
Season: Closed to all fishing all year.		
(128) Nacimiento River (Monterey and San Luis Obispo cos.)		
(A) From the headwaters in the Los Padres Natio the southern border of Fort Hunter-Liggett Militar		
Season: Last Saturday in Apr. through Nov. 15.	5 trout	
(B) Nacimiento Lake, and the main stem Nacimie southern boundary of Fort Hunter-Liggett.	ento River upstream to the	
Season: All year.	5 trout	
(C) Main stem below Nacimiento Dam, downstre Salinas River.	am to its confluence with the	
Season: Saturday preceding Memorial Day through Oct. 31. Only artificial lures with barbless hooks may be used.	2 hatchery trout or hatchery steelhead.** 4 hatchery trout or hatchery steelhead** in possession.	
(129) Napa River and tributaries (Napa Co.). Also see Section		
(A) Main stem above the Oakville Cross Road Br Napa River tributaries.	idge near Yountville and all	
Season: Closed to all fishing all year.		
(B) Main stem from the Oakville Cross Road Bridge near Yountville to the Trancas Bridge. Note: The Napa River below the Trancas Bridge is tidewater, and is under regulations for the Ocean and San Francisco Bay District (see Sections 1.53 and 27.00).		
Season: Fourth Saturday in May through Mar. 31. Only artificial lures with barbless hooks may be used from the fourth Saturday in May through Oct. 31. Only barbless hooks may be used from Nov. 1 through Mar. 31.	2 hatchery trout or hatchery steelhead.** 4 hatchery trout or hatchery steelhead** in possession.	
(130) Navarro River (Mendocino Co.). Main stem below the Greenwood Road bridge. Also see Low-Flow Restrictions, Section 8.00(b)(1).		
Season: Fourth Saturday in May through Mar. 31.		
Only artificial lures with barbless hooks may be used from the fourth Saturday in May through Oct. 31. Only barbless hooks may be used from Nov. 1	2 hatchery trout or hatchery steelhead.** 4 hatchery trout or hatchery steelhead** in possession.	
only barbless nooks may be used norm NOV. I		

Only barbless hooks may be used from Nov. 1 through Mar. 31.

AREA OR BODY OF WATER, OPEN SEASON, And special reglations	DAILY BAG AND Possession limit	AREA OR BODY OF WATER, OPEN SEASON, And special reglations	DAILY BAG AND Possession limit
(130.5) Nelson Corral Reservoir and tributary (Lassen Co.).		Season: Aug. 1 through Nov. 15. Minimum	
(A) Nelson Corral Reservoir.		size limit: 18 inches total length. Only artificial lures with barbless hooks may be used.	2 trout
Season: All year. (B) Nelson Corral Reservoir tributary (the unnam	2 trout ed tributary entering the	(D) From Pleasant Valley Dam downstream to foc Pleasant Valley Campground.	otbridge at lower end of
reservoir at the north end).		Season: Jan. 1 through Sept. 30.	2 trout
Season: Closed to all fishing all year		Season: Oct. 1 through Dec. 31. Only artificial	
130.6) New Bullards Bar Reservoir		lures with barbless hooks may be used.	0 trout
Season: All Year	5 trout. 10 landlocked salmon per day. 20 landlocked salmon in possession.	(E) From footbridge at lower end of Pleasant Vall (downstream) 3.3 miles along Chalk Bluffs Road regulations sign.	
131) Newlands Lake tributaries (Lassen Co.).		Season: All year. Only artificial lures with barbless hooks may be used.	0 trout
Season: Closed to all fishing all year.		(135) Pajaro River (Monterey, Santa Clara, Santa Cruz and Sa	an Benito cos.) from mouth to Uvas
132) Nicasio Lake tributaries (Marin Co.).		Creek. Also see Low-Flow Restrictions, Section 8.00(c)(5).	
Season: Last Saturday in Apr. through Nov. 15.	5 trout	Second Dec. 1 through Mar. 7 but only on Sat	2 hatchery trout or
133) Noyo River (Mendocino Co.). Also see Low-Flow Restric	ctions, Section 8.00(b)(1).	Season: Dec. 1 through Mar. 7, but only on Sat., Sun., Wed., legal holidays and opening and	hatchery steelhead.**
(A) Noyo River main stem from the mouth to the obidge one mile east of Highway 1.	Georgia-Pacific logging road	closing days. Only barbless hooks may be used.	4 hatchery trout or hatchery steelhead** in possession.
Season: Fourth Saturday in May through		(135.4) Lake Pardee	
Mar. 31. Only artificial lures with barbless hooks may be used from the fourth Saturday in May through Oct. 31.	2 hatchery trout or hatchery steelhead.** 4 hatchery trout or hatchery	Season: All Year	5 trout. 10 landlocked salmon per day. 20 landlocked salmon in possession.
Only barbless hooks may be used from Nov.	steelhead** in possession.	(135.5) Parker Creek (Mono Co.) from the Lee Vining Condui	P
1 through Mar. 31.		Season: Last Saturday in Apr. through Nov. 15.	
(B) Noyo River main stem from the Georgia-Pacifi mile east of Highway 1 to the confluence with the		Only artificial lures with barbless hooks may be used.	0 trout
Season: Fourth Saturday in May through Oct. 1. Only artificial lures with barbless	2 hatchery trout or hatchery steelhead.**	(135.8) Upper Penitencia Creek (Santa Clara Co.) a tributary 8.00(c).	to Coyote Ck. Also see Section
hooks may be used.	4 hatchery trout or hatchery steelhead** in possession.	Season: Closed to all fishing all year	
(C) Noyo River main stem from the confluence w to the Sonoma/Mendocino Boy Scout Council C	ith the South Fork Noyo River	(136) Pescadero Creek (San Mateo Co.) from mouth to the Si also Low-Flow Restrictions, Section 8.00(c)(2).	tage Road bridge at Pescadero. See
Season: Fourth Saturday in May through Mar. 31.		Season: Dec. 1 through Mar. 7, but only on Sat., Sun., Wed., legal holidays and opening and	2 hatchery trout or hatchery steelhead.**
Only artificial lures with barbless hooks may be used from the fourth Saturday in May through Oct. 31.	2 hatchery trout or hatchery steelhead.** 4 hatchery trout or hatchery steelhead** in possession	closing days. Only barbless hooks may be used. (137) Pescadero Creek tributaries and main stem above the	4 hatchery trout or hatchery steelhead** in possession. Stage Road bridge at Pescadero
Only barbless hooks may be used from Nov. 1 through Mar. 31.		(Santa Cruz and San Mateo cos.) Season: Closed to all fishing all year.	
134) Owens River (Invo and Mono cos.) including Pleasant V	alley and Tinemaha lakes excent	(138) Pillsbury Lake tributaries (Lake Co.).	
A), (B), (C), (D) and (E) below.		Season: Last Saturday in Apr. through Nov. 15.	5 trout
	5 trout per day. 10 trout in	(139) Pine Creek and Pine Creek Slough (Lassen Co.) See E	agle Lake 7.50(b)(61).
Season: First Saturday in Mar. through Oct. 31.	possession.	(A) Pine Creek Slough and Pine Creek below Sta	ate Highway 44.
Season: Nov. 1 through the Friday preceding	5 trout	Season: Closed to fishing all year.	
the first Saturday in Mar.		(B) Pine Creek above State Highway 44.	
(A) Upper Owens River from Benton Bridge road Springs. Above Big Springs, see Deadman Cree		Season: Saturday preceding Memorial Day through Nov. 15.	5 trout per day. 10 trout in possession.
Season: Last Saturday in Apr. through		(139.5) Pine Creek (Goose Lake Tributary) and tributaries (M	odoc Co.).
Nov. 15. Maximum size limit: 16 inches total length. Only artificial lures with barbless hooks may be used.	2 trout	Season: Saturday preceding Memorial Day through Nov. 15. Only artificial lures with barbless hooks may be used.	0 trout
Season: Nov. 16 through the Friday preceding the last Saturday in Apr. Only artificial lures with barbless hooks may be used.	0 trout	(139.7) Pinole Creek (Contra Costa Co.) and tributaries. Season: Closed to all fishing all year.	
(B) Upper Owens River from Benton Bridge road Upper Owens River fishing monument.	crossing downstream to	(140) Piru Creek (Los Angeles and Ventura cos.)(A) Piru Creek and tributaries upstream of Pyram	id Lako
Season: Saturday preceding Memorial Day	5 trout per day. 10 trout in possession.	Season: All year. Only artificial lures with	Id Lake. 2 trout
through Sept. 30. (C) Upper Owens River from fishing monument (located about 1/4 mile	barbless hooks may be used. (B) From Pyramid Dam downstream to the bridge	
upstream from maximum lake level) to Crowley L Season: Last Saturday in Apr. through	ake. 5 trout per day. 10 trout in	below Pyramid Lake. Season: Closed to all fishing all year.	
July 31.	possession.		

AREA OR BODY OF WATER, OPEN SEASON, And special reglations	DAILY BAG AND Possession limit		
(C) From the bridge approximately 300 yards below Pyramid Lake downstream to the falls about 1/2 mile above the old Highway 99 bridge.			
Season: All year. Only artificial lures with barbless hooks may be used.	0 trout		
(141) Pit River (Shasta and Modoc cos.).			
(A) Pit River (Modoc County) from the Hwy 395 b crossing near the town of Likely downstream to t bridge/Pit River crossing.			
Season: All year.	0 trout		
(B) From Pit No. 3 (Britton Dam) downstream to t Powerhouse.	the outlet of the Pit No. 3		
Season: Last Saturday in Apr. through Nov. 15. Minimum size limit: 18 inches total length. Only artificial lures with barbless hooks may be used.	2 trout		
Season: Nov. 16 through the Friday preceding the last Saturday in Apr. Only artificial lures with barbless hooks may be used.	0 trout		
(C) Pit River, from Pit No. 3 Powerhouse downst	ream to Pit No. 7 dam.		
Season: Last Saturday in Apr. through Nov. 15.	5 trout		
Season: Nov. 16 through the Friday preceding the last Saturday in Apr. Only artificial lures with barbless hooks may be used.	0 trout		
(D) From Pit No. 7 dam downstream to Shasta La	ake.		
Season: All year.	5 trout		
(143) Pole Creek and tributaries (Placer Co.).			
Season: Closed to all fishing all year.			
(144) Portuguese Creek, West Fork (Madera Co.) from head with the East Fork Portuguese Creek.	waters downstream to confluence		
Season: Last Saturday in Apr. through Nov. 15. Only artificial lures with barbless hooks may be used.	0 trout		
(145) Prosser Creek from the Prosser Reservoir dam downst Truckee River (Nevada Co.)	ream to the confluence with the		
Season: Last Saturday in Apr. through Nov. 15. Minimum size limit: 14 inches total length. Only artificial lures with barbless hooks may be used.	2 trout		
(146) Purisima Creek (San Mateo Co.).			
Season: Last Saturday in Apr. through Nov. 15. (147) Putah Creek (Solano and Yolo cos.) from Solano Lake to	5 trout o Monticello Dam.		
Season: All year. Only artificial lures and barbless hooks may be used.	0 trout		
(148) Redwood Creek and tributaries (Alameda Co.).			
Season: Closed to all fishing all year.			
(149) Redwood Creek and tidewaters (Marin Co.).			
Season: Closed to all fishing all year.			
(150) Redwood Creek (Humboldt Co.). Also see Section 8.00	(a).		
(A) Redwood Creek main stem within a radius of	200 yards of its mouth.		
Season: Jan. 1 through Mar. 31. Only artificial lures with barbless hooks may be used.	2 hatchery trout or hatchery steelhead.** 4 hatchery trout or hatchery steelhead** in possession.		
(B) Redwood Creek main stem, from 200 yards a mouth of Prairie Creek.	above the mouth to the		
Season: Fourth Saturday in May through Mar. 31. Only barbless hooks may be used.	2 hatchery trout or hatchery steelhead.** 4 hatchery trout or hatchery steelhead** in possession.		
(C) Redwood Creek main stem, from the mouth of Bond Creek.	of Prairie Creek to the mouth		
Season: Fourth Saturday in May through Mar. 31. Only artificial lures with barbless hooks may be used.	2 hatchery trout or hatchery steelhead.** 4 hatchery trout or hatchery steelhead** in possession.		
	steelhead** in possession.		

AREA OR BODY OF WATER, OPEN SEASON, And special reglations	DAILY BAG AND Possession limit
(D) Redwood Creek and tributaries, above the m	outh of Bond Creek.
Season: Closed to all fishing all year.	
(150.5) Robinson Creek (Mono Co.).	
(A) From the U.S. Forest Service boundary down	stream to Upper Twin Lake.
Season: Last Saturday in April through Sept. 14.	5 trout
Season: Sept. 15 through Nov. 15. Only artificial lures with barbless hooks may be used.	0 trout
(B) Between Upper and Lower Twin Lakes. Season: Last Saturday in April through	5 trout
Sept. 14.	
(151) Rock Creek Diversion Channel (Mono Co.). Rock Creek below Tom's Place to its confluence with Crooked Creek.	Diversion channel from its source
Season: Closed to all fishing all year.	
(151.5) Rock Creek in the Hat Creek Drainage (Shasta Co.)	from Pock Crook coring (origin)
downstream to Baum Lake.	II OITI NUUK OIEEK Spiring (ongin)
Season: Closed to all fishing all year.	
(152) Rock Creek (Shasta Co.) from its confluence with Pit Ri mile upstream).	ver to Rock Creek Falls (about one
Season: Closed to all fishing all year.	
(152.5) Roosevelt Lake (Mono Co.).	
Season: Last Saturday in Apr. through Nov. 15.	2 trout
(153) Rush Creek (Mono Co.) only from Grant Lake Dam dow	nstream to Mono Lake.
Season: Last Saturday in Apr. through Nov. 15. Only artificial lures with barbless hooks may be used.	0 trout
(154) Russian Gulch and tributaries (Sonoma Co.). Main ster Branch. Also see Section 8.00(b).	n below the confluence of the East
Season: Fourth Saturday in May through Mar. 31.	
Only artificial lures with barbless hooks may be used from the fourth Saturday in May through Oct. 31. Only barbless hooks may be used from Nov. 1	2 hatchery trout or hatchery steelhead.** 4 hatchery trout or hatchery steelhead** in possession.
through Mar. 31.	
(155) Russian River and tributaries (Sonoma and Mendocine	cos.). Also see section 8.00(b).
(A) Russian River main stem below the confluence Russian River. (See also Mendocino Lake tributa	
Season: All year. Only artificial lures with barbless hooks may be used from Apr. 1 through Oct. 31. Only barbless hooks may be used from Nov. 1 through Mar. 31.	2 hatchery trout or hatchery steelhead.** 4 hatchery trout or hatchery steelhead** in possession.
(B) Russian River main stem above the confluence Russian River tributaries. (See Laguna de Santa Rosa Creek 7.50(b)(172) for non-salmonids only.	Rosa 7.50(b)(93) and Santa
Season: Closed to all fishing all year.	
(C) Russian River within 250 feet of the Healdsb	urg Memorial Dam.
Season: Closed to all fishing all year.	
(156) Sacramento River and tributaries above Keswick Dam	(Shasta and Siskiyou cos.).
Season: Also see Sierra District General Regulations (See Section 7.00(b)).	
(A) Sacramento River and tributaries from Box Ca the Scarlett Way bridge in Dunsmuir.	anyon Dam downstream to
Season: All year. Only artificial lures with barbless hooks may be used.	0 trout
(B) Sacramento River and tributaries excluding S Way bridge downstream to the county bridge at 7.50(b)(180.5)).	
Season: Last Saturday in Apr. through Nov. 15.	5 trout per day. 10 trout in possession.
(C) Sacramento River mainstem (excluding all tril	outaries) from the Scarlett

Way bridge downstream to the county bridge at Sweetbriar.

AREA OR BODY OF WATER, OPEN SEASON, And special reglations	DAILY BAG AND Possession limit	AREA OR BODY OF WATER, OPEN SEASON, And special reglations	DAILY BAG AND Possession limit	
Season: Nov. 16 through the Friday preceding the last Saturday in Apr. Only artificial lures with barbless hooks may be used.	0 trout	Season: Jan. 1 through July 15.	2 hatchery trout or hatchery steelhead.** 4 hatchery trout or hatchery steelhead** in possession.	
(D) Sacramento River and tributaries excluding (bridge at Sweetbriar downstream to Shasta Lak (39.3)).			2 hatchery trout or hatchery steelhead.**	
Season: Last Saturday in Apr. through Nov. 15. Only artificial lures with barbless hooks may be used.	2 trout	Season: July 16 through Dec. 16.	4 hatchery trout or hatchery steelhead** in possession. 2 Chinook salmon. 4 Chinook salmon in	
(E) Sacramento River mainstem (excluding all tril bridge at Sweetbriar downstream to Shasta Lake			possession.	
Season: Nov. 16 through the Friday preceding the last Saturday in Apr. Only artificial lures with barbless hooks may be used.	O trout	Season: Dec. 17 through Dec. 31.	2 hatchery trout or hatchery steelhead.** 4 hatchery trout or hatchery steelhead** in possession.	
(156.5) Sacramento River and tributaries below Keswick Da Glenn, Sacramento, Solano, Sutter, Tehama and Yolo Cos.).	m (Butte, Colusa, Contra Costa,	(157) Sagehen Creek (Nevada Co.)		
Season: Also see Sierra District General Regulations (See Section 7.00(b)).		(A) From the stream gauging station (located ab Sagehen Creek Station Headquarters) upstrear mile above the station headquarters at a point v	n to about one-eighth of a	
(A) Sacramento River from Keswick Dam to 650	feet below Keswick Dam.	two sections.		
Season: Closed to all fishing all year. (B) Sacramento River from 650 feet below Kesw Road bridge.	ick Dam to the Deschutes	Season: Closed to all fishing all year. (B) From the Highway 89 bridge upstream to the boundary of Sagehen Creek Station.	e gauging station at the east	
Season: All year. Only barbless hooks may be used.	2 hatchery trout or hatchery steelhead.** 4 hatchery trout or hatchery	Season: Last Saturday in Apr. through Nov. 15. Only artificial lures with barbless hooks may be used.	0 trout	
At its April 26, 2017 meeting, the Fish and Game	steelhead** in possession.	(158) Salinas River and tributaries (Monterey and San Luis 8.00(c).	Obispo cos.). Also see Section	
regulations to close the Sacramento River to fish Highway 44 bridge in Redding to protect winter-	ing from Keswick Dam to the	(A) The main stem Salinas River.		
check the Commission webpage at <i>www.fgc.go</i> (C) Sacramento River from the Deschutes Road Diversion Dam.		Season: Dec. 1 through Mar. 7, but only on Sat., Sun., Wed., legal holidays and opening and closing days. Only barbless hooks may be used.	2 hatchery trout or hatchery steelhead.** 4 hatchery trout or hatchery steelhead** in possession.	
Season: Jan. 1 through July 31.	2 hatchery trout or hatchery steelhead.** 4 hatchery trout or hatchery steelhead** in possession.	(B) All Salinas River tributaries upstream of Arroy (including the San Antonio River below San Anto Robles Creek and tributaries, Atascadero Creek tributaries but excluding the Nacimiento River) S	o Seco River confluence onio Reservoir and Dam, Paso a, Santa Margarita Creek and	
Season: Aug. 1 through Dec. 16.	2 hatchery trout or hatchery steelhead.** 4 hatchery trout or hatchery steelhead** in possession. 2 Chinook salmon. 4 Chinook salmon in	Season: Last Saturday in Apr. through Nov. 15. Only barbless hooks may be used. (159) Salmon Creek and tributaries (Sonoma Co.). Also see	2 hatchery trout or hatchery steelhead.** 4 hatchery trout or hatchery steelhead** in possession.	
	possession.	(A) Salmon Creek main stem below Highway 1.		
Season: Dec. 17 through Dec. 31.	2 hatchery trout or hatchery steelhead.** 4 hatchery trout or hatchery steelhead** in possession.	Season: Fourth Saturday in May through Mar. 31. Only artificial lures with barbless hooks may be used from the fourth Saturday in May through Oct. 31. Only barbless hooks	2 hatchery trout or hatchery steelhead.** 4 hatchery trout or hatchery steelhead** in possession.	
(D) Sacramento River from the Red Bluff Diversion near Knights Landing. Note: It is unlawful to take from the overflow side of the Moulton, Colusa ar	fish 0-250 feet downstream	may be used from Nov. 1 through Mar. 31. (B) Salmon Creek main stem above Highway 1 an	· ·	
	2 hatchery trout or	Season: Closed to all fishing all year. (160) Salmon Creek and tributaries above Highway 1 (Mont	erey Co.).	
Season: Jan. 1 through July 15.	hatchery steelhead.** 4 hatchery trout or hatchery steelhead** in possession.	Season: Last Saturday in Apr. through Nov. 15. (161) Salmon River (Siskiyou Co.)	5 trout	
Socoon: W/ 19 through Dec. 10	2 hatchery trout or hatchery steelhead.** 4 hatchery trout or hatchery steelhead** in possession.	Season: See Klamath River 7.50(b)(91.1). (163) San Benito River and tributaries (San Benito Co.).	2 hatchery trout or	
Season: July 16 through Dec. 16.	2 Chinook salmon. Add 4 Chinook salmon in possession.	Season: Last Saturday in Apr. through Nov. 15.	hatchery steelhead.** 4 hatchery trout or hatchery steelhead** in possession.	
	2 hatchery trout or	(164) San Clemente Creek and tributaries (Monterey Co.) et		
Season: Dec. 17 through Dec. 31.	hatchery steelhead.**	Season: Last Saturday in Apr. through Nov. 15.	2 hatchery trout or hatchery steelhead.**	

Carquinez Bridge (includes Suisun Bay, Grizzly Bay and all tributary sloughs west of Highway 160). Note: It is unlawful to take fish 0-250 feet downstream from the overflow side of the Fremont and Sacramento Weirs.

AREA OR BODY OF WATER, OPEN SEASON, AND SPECIAL REGLATIONS DAILY BAG AND POSSESSION LIMIT (165.2) San Diego Creek (Orange Co.). Downstream of the MacArthur Blvd. bridge only. Open to fishing for non- salmonids only. Season: Saturday preceding Memorial Day through Nov. 30. Only artificial lures with barbless hooks may be used. Open to fishing for non- salmonids only. (166) San Francisquito Creek and tributaries (Santa Clara and San Mateo cos.) Season: Closed to all fishing all year. (167) San Gabriel River, west fork and Iributaries (Los Angeles Co.) (A) Upstream of Cogswell Dam (Including Cogswell reservoir and its tributaries). Season: All year. Only artificial lures with barbless hooks may be used. 2 trout (B) From Cogswell Dam downstream to the second bridge upstream from the highway 39 bridge. 0 trout Season: All year. Only artificial lures with barbless hooks may be used. 0 trout (167.2) San Gabriel River (Los Angeles and Orange cos.) Upstream of the Highway 22 bridge to the start of concrete-lined portion of the river channel. Open to fishing for non- salmonids only. Season: Saturday preceding Memorial Day through Nov. 30. Only artificial lures with barbless hooks may be used. 0 trout (168.2) San Gragorio Creek (San Mateo Co.) from the mouth to the Stage Road bridge at San Gregorio Also see Low-Flow Restrictions, Section 8.00(c)(2). 2 hatchery trout or hatchery steelhead.** 1 hatchery trout or hatchery steelhead.**				
Season: Saturday preceding Memorial Day through Nov. 30. Only artificial lures with barbless hooks may be used. Open to fishing for non- salmonids only. Closed to the take of trout, and steelhead. (166) San Francisquito Creek and tributaries (Santa Clara and San Mateo cos). Season: Closed to all fishing all year. (167) San Eabriel River, wast fork and tributaries (Los Angeles Co.) (A) Upstream of Cogswell Dam (including Cogswell reservoir and its tributaries). Season: All year. Only artificial lures with barbless hooks may be used. 2 trout (B) From Cogswell Dam downstream to the second bridge upstream from the highway 39 bridge. 0 trout Season: All year. Only artificial lures with barbless hooks may be used. 0 trout (167.2) San Babriel River (Los Angeles and Orange cos). Upstream of the Highway 22 bridge to the start of concrete-lined portion of the river channel. Open to fishing for non- salmonids only. Season: Saturday preceding Memorial Day through Nov. 30. Only artificial lures with barbless hooks may be used. Open to fishing for non- salmonids only. Closed to the take of trout, and steelhead. 2 hatchery trout or hatchery steelhead.** Season: All year. 2 hatchery trout or hatchery steelhead.** (168.1) San Gragorio Creek (San Mateo Co) from the mouth to the Istage Road bridge at San Gregorio. Also see Low-Flow Restrictions, Secton 8.00(2)(2). Season: All year. 2 hatchery trout or hatchery steelhead.** (A) From Frian				
Season: Saturday preceding Memorial Day through Now. 30. Only artificial lures with barbless hooks may be used. Season: Closed to all fishing all year. (166) San Francisquite Creek and tributaries (Santa Clara and San Mateo cos.) Season: Closed to all fishing all year. (17) San Babriel River, west fork and tributaries (Los Angles Co.) (A) Upstream of Cogswell Dam (Including Cogswell reservoir and its tributaries). Season: All year. Only artificial lures with barbless hooks may be used. 2 trout (B) From Cogswell Dam downstream to the second bridge upstream from the highway 39 bridge. 0 trout Season: All year. Only artificial lures with barbless hooks may be used. 0 trout (167.2) San Babriel River (Los Angeles and Orange cos.) Upstream of the Highway 22 bridge to the start of concrete-lined portion of the river channel. Open to fishing for non- salmonids only. Closed to the take of trout, and steelhead. Season: Saturday preceeding Memorial Day through Nov. 30. Only artificial lures with barbless hooks may be used. Open to fishing for non- salmonids only. Closed to the take of trout, and steelhead. (168.5) San Gregorio Creek (San Mateo Co.) from the mouth to the Stage Road bridge at San Gregorio. Also see Low-Flow Restrictions, Section 8.00(c)(2). 2 hatchery trout or hatchery steelhead.** 4 hatchery trout or hatchery steelhead*** in possession. (A) From Friant Dam downstream to the Highway 140 bridge. 2 hatchery trout or hatchery steelhead.** 4 hatchery trout or hatchery steelhead.** 4 hatchery trout or hatchery steelhead.** 4 hatchery	(165.2) San Diego Creek (Orange Co.). Downstream of the M	acArthur Blvd. bridge only.		
Season: Closed to all fishing all year. (167) San Gabriel River, west fork and tributaries (Los Angeles Co.) (A) Upstream of Cogswell Dam (including Cogswell reservoir and its tributaries). Season: All year. Only artificial lures with barbless hooks may be used. 2 trout (B) From Cogswell Dam downstream to the second bridge upstream from the highway 39 bridge. 0 trout Season: All year. Only artificial lures with barbless hooks may be used. 0 trout (167.2) San Gabriel River (Los Angeles and Orange cos.) Upstream of the Highway 22 bridge to the start of concrete-lined portion of the river channel. Open to fishing for non-salmonids only. Season: Saturday preceding Memorial Day through Nov. 30. Only artificial lures with barbless hooks may be used. Open to fishing for non-salmonids only. Season: Dec. 1 through Mar. 7, but only on Sat. Sun., Wed., legal holidays and opening and closing days. Only barbless hooks may be used. Qualtity and Starislaus Cos.) (A) From Friant Dam downstream to the Highway 140 bridge. 2 hatchery trout or hatchery steelhead.** 4 hatchery trout or hatchery steelhead.** (B) From the Highway 140 bridge downstream to the Interstate 5 bridge at Mossdale. 2 hatchery trout or hatchery steelhead.** (A) From Friant Dam downstream to the Highway 140 bridge. 2 hatchery trout or hatchery steelhead.** (B) From the Highway 140 bridge downstream to the Interstate 5 bridge at Mossdale. 2 hatchery trout or hatchery steelhead.** <td>through Nov. 30. Only artificial lures with</td> <td>salmonids only. Closed to the take of trout,</td>	through Nov. 30. Only artificial lures with	salmonids only. Closed to the take of trout,		
(167) San Gabriel River, west fork and tributaries (Los Angeles Co.) (A) Upstream of Cogswell Dam (including Cogswell reservoir and its tributaries). Season: All year. Only artificial lures with barbless hooks may be used. 2 trout (B) From Cogswell Dam downstream to the second bridge upstream from the highway 39 bridge. 0 trout Season: All year. Only artificial lures with barbless hooks may be used. 0 trout (167.2) San Gabriel River (Los Angeles and Orange cos.) Upstream of the Highway 22 bridge to the start of concrete-lined portion of the river channel. Open to fishing for non-salmonids only. Closed to the take of trout, and steelhead. (168) San Bregoric Creek (San Mateo Co.) from the mouth to the Stage Road bridge at San Gregorio. Also see Low-Flow Restrictions, Section 8 00(c)(2). 2 hatchery trout or hatchery steelhead.** (168.5) San Jeaquin River. (Fresno, Madera, Merced, San Joaquin, and Starislaus Cos.). 2 hatchery trout or hatchery steelhead.** (A) From Friant Dam downstream to the Highway 140 bridge. 2 hatchery trout or hatchery steelhead.** Season: All year. 2 hatchery trout or hatchery steelhead.** (B) From the Highway 140 bridge downstream to the Interstate 5 bridge at Mossdale. 2 hatchery trout or hatchery steelhead.** (B) San Juan Creek main stem (Orange Co.). Season: All year. 2 hatchery trout or hatchery steelhead.** (168.6) San Juan Creek Main stem (Orange Co.). Season: Dec. 1 through Ma	(166) San Francisquito Creek and tributaries (Santa Clara a	nd San Mateo cos.).		
(A) Upstream of Cogswell Dam (including Cogswell reservoir and its tributaries). Season: All year. Only artificial lures with barbless hooks may be used. 2 trout (B) From Cogswell Dam downstream to the second bridge upstream from the highway 39 bridge. 0 trout Season: All year. Only artificial lures with barbless hooks may be used. 0 trout (B) From Cogswell Dam downstream to the second bridge upstream from the highway 39 bridge. 0 trout Season: All year. Only artificial lures with barbless hooks may be used. 0 trout (B) From Cogswell Dam downstream to the second bridge upstream of the Highway 22 bridge to the start of concrete-lined portion of the river channel. Open to fishing for nonsalmonids only. Season: Saturday preceding Memorial Day through Nov. 30. Only artificial lures with barbless hooks may be used. Open to fishing for nonsalmonids only. Season: Dec. 1 through Mar. 7, but only on Sat., Sun., Wed., legal holidays and opening and closing days. Only barbless hooks may be used. 2 hatchery trout or hatchery steelhead.** (A) From Friant Dam downstream to the Highway 140 bridge. 2 hatchery trout or hatchery steelhead.** (B) From the Highway 140 bridge downstream to the Interstate 5 bridge at Mossdale. 2 hatchery trout or hatchery steelhead.** (B) From the Highway 140 bridge downstream to the Interstate 5 bridge at Mossdale. 2 hatchery trout or hatchery steelhead.** (B) From the Highway 140 bridge cov) from the mout	Season: Closed to all fishing all year.			
tributaries). Season: All year. Only artificial lures with barbless hooks may be used. 2 trout (B) From Cogswell Dam downstream to the second bridge upstream from the highway 39 bridge. Season: All year. Only artificial lures with barbless hooks may be used. 0 trout (167.2) San Gabriel River (Los Angeles and Orange cos.) Upstream of the Highway 22 bridge to the start of concrete-lined portion of the river channel. Open to fishing for non-salmonids only. Season: Saturday preceding Memorial Day through Nov. 30. Only artificial lures with barbless hooks may be used. Open to fishing for non-salmonids only. (I68) San Gregorio Creek (San Mateo Co.) from the mouth to the Stage Road bridge at San Gregorio Also see Low-Flow Restrictions, Section 8.00(c)(2). 2 hatchery trout or hatchery steelhead.** Sun., Wed., legal holidays and opening and closing days. Only barbless hooks may be used. 2 hatchery trout or hatchery steelhead.** (A) From Friant Dam downstream to the Highway 140 bridge. 2 hatchery trout or hatchery steelhead.** (B) From the Highway 140 bridge downstream to the Interstate 5 bridge at Mossdale. 2 hatchery trout or hatchery steelhead.** (B) San Juan Creek main stem (Orange Co.). Season: All year. 2 hatchery trout or hatchery steelhead.** (168.6) San Juan Creek main stem (Orange Co.). Season: Closed to all fishing all year. 2 hatchery trout or hatchery steelhead.** (169) San Juan Creek main stem (Orange Co.). Season: Dec. 1	(167) San Gabriel River, west fork and tributaries (Los Ang	eles Co.)		
barbless hooks may be used. 2 trout (B) From Cogswell Dam downstream to the second bridge upstream from the highway 39 bridge. Season: All year. Only artificial lures with barbless hooks may be used. (167.2) San Gabriel River (Los Angeles and Orange cos.) Upstream of the Highway 22 bridge to the start of concrete-lined portion of the river channel. Open to fishing for non-salmonids only. Season: Saturday preceding Memorial Day through Nov. 30. Only artificial lures with barbless hooks may be used. Open to fishing for non-salmonids only. (168) San Gregorio Creek (San Mateo Co.) from the mouth to the Stage Road bridge at San Gregorio. Also see Low-Flow Restrictions, Section 8.00(c)(2). 2 hatchery trout or hatchery steelhead.** Season: Dec. 1 through Mar. 7, but only on Sat., Sun., Wed., legal holidays and opening and dosngte. 2 hatchery trout or hatchery steelhead.** (B) From the Highway 140 bridge downstream to the Highway 140 bridge. 2 hatchery trout or hatchery steelhead.** (B) From the Highway 140 bridge downstream to the Interstate 5 bridge at Mossdale. 2 hatchery trout or hatchery steelhead.** (168.6) San Juan Creek main stem (Orange Co.). Season: All year. 2 hatchery trout or hatchery steelhead.** (169) San Lorenzo River (Santa Cruz Co.) from the mouth to the Lomond Street bridge in the town of Boulder Creek. Also see Low-Flow Restrictions, Section 8.00(c)(3). 2 hatchery trout or hatchery steelhead.** Season: Closed to all fishing all year. 2 hatchery trout or hatch	tributaries).	ell reservoir and its		
highway 39 bridge. Season: All year. Only artificial lures with barbless hooks may be used. 0 trout (167.2) San Gabriel River (Los Angeles and Orange cos.) Upstream of the Highway 22 bridge to the start of concrete-lined portion of the river channel. Open to fishing for non-salmonids only. Season: Saturday preceding Memorial Day through Nov. 30. Only artificial lures with barbless hooks may be used. Open to fishing for non-salmonids only. (168) San Gregorio Creek (San Mate Co.) from the mouth to the Stage Road bridge at San Gregorio. Also see Low-Flow Restrictions, Section 8.00(c)(2). 2 hatchery trout or hatchery steelhead.** Sun., Wed., legal holidays and opening and closing days. Only barbless hooks may be used. 2 hatchery trout or hatchery steelhead.** (A) From Friant Dam downstream to the Highway 140 bridge. 2 hatchery trout or hatchery steelhead.** (B) From the Highway 140 bridge downstream to the Interstate 5 bridge at Mossdale. 2 hatchery trout or hatchery steelhead.** (168.6) San Juan Creek main stem (Orange Co.). 2 hatchery trout or hatchery steelhead.** Season: Closed to all fishing all year. 2 hatchery trout or hatchery steelhead.** (169) San Life Obidges and opening and closing days. Only barbless hooks may be used. 2 hatchery trout or hatchery steelhead.** (169) San Juan Creek main stem (Orange Co.). Season: Closed to all fishing all year. 2 hatchery trout or hatchery steelhead.** (169) San Life Obidges and op	barbless hooks may be used.			
barbless hooks may be used. O trout (167.2) San Gabriel River (Los Angeles and Orange cos.) Upstream of the Highway 22 bridge to the start of concrete-lined portion of the river channel. Open to fishing for non-salmonids only. Season: Saturday preceding Memorial Day through Nov. 30. Only artificial lures with barbless hooks may be used. Open to fishing for non-salmonids only. (168) San Gregorio Creek (San Mateo Co.) from the mouth to the Stage Road bridge at San Gregorio. Also see Low-Flow Restrictions, Section 8.00(c)(2). 2 hatchery trout or hatchery steelhead.** Season: Dec. 1 through Mar. 7, but only on Sat Sun., Wed., legal holidays and opening and closing days. Only barbless hooks may be used. 2 hatchery trout or hatchery steelhead.** (B) From Friant Dam downstream to the Highway 140 bridge. 2 hatchery trout or hatchery steelhead.** Season: All year. 2 hatchery trout or hatchery steelhead.** (B) From the Highway 140 bridge downstream to the Interstate 5 bridge at Mossdale. 2 hatchery trout or hatchery steelhead.** (B) From the Highway 140 bridge downstream to the Interstate 5 bridge at Mossdale. 2 hatchery trout or hatchery steelhead.** (168.6) San Juan Creek main stem (Orange Co.). Season: Closed to all fishing all year. 2 hatchery trout or hatchery steelhead.** (169) San Lorenzo River (Santa Cruz Co.) from the mouth to the Lomond Street bridge in the town of Budder Creek. Also see Low-Flow Restrictions, Section 8.00(c)(3). 2 hatchery trout or hatchery steelhead	highway 39 bridge.	nd bridge upstream from the		
the start of concrete-lined portion of the river channel. Open to fishing for non-salmonids only. Season: Saturday preceding Memorial Day through Nov. 30. Only artificial lures with barbless hooks may be used. Open to fishing for non-salmonids only. (168) San Gregorio Creek (San Mateo Co.) from the mouth to the Stage Road bridge at San Gregorio. Also see Low-Flow Restrictions, Section 8.00(c)(2). 2 hatchery trout or hatchery steelhead.** Sun., Wed., legal holidays and opening and closing days. Only barbless hooks may be used. 2 hatchery trout or hatchery steelhead.** (A) From Friant Dam downstream to the Highway 140 bridge. 2 hatchery trout or hatchery steelhead.** Season: All year. 2 hatchery trout or hatchery steelhead.** (B) From the Highway 140 bridge downstream to the Interstate 5 bridge at Mossdale. 2 hatchery trout or hatchery steelhead.** Season: All year. 2 hatchery trout or hatchery steelhead.** (B) From the Highway 140 bridge downstream to the Interstate 5 bridge at Mossdale. 2 hatchery trout or hatchery steelhead.** (B) San Juan Creek main stem (Orange Co.). Season: Closed to all fishing all year. 2 hatchery trout or hatchery steelhead.** (169) San Lorenzo River (Santa Cruz Co.) from the mouth to the Lomond Street bridge in the town of Boulder Creek. Also see Low-Flow Restrictions, Section 8.00(c)(3). 2 hatchery trout or hatchery steelhead.** Season: Dec. 1 through Mar. 7, but only on Sat Sun., Wed., legal holidays and ope	barbless hooks may be used.			
Season: Saturday preceding Memorial Day through Nov. 30. Only artificial lures with barbless hooks may be used. Salmonids only. Closed to the take of trout, and steelhead. (168) San Gregorio Creek (San Mateo Co.) from the mouth to the Stage Road bridge at San Gregorio. Also see Low-Flow Restrictions, Section 8.00(c)(2). 2 hatchery trout or hatchery steelhead.** 4 hatchery trout or hatchery steelhead** in possession (168.5) San Joaquin River. (Fresno, Madera, Merced, San Joaquin, and Stanislaus Cos.). 2 hatchery trout or hatchery steelhead.** 4 hatchery trout or hatchery steelhead** in possession. (B) From the Highway 140 bridge downstream to the Interstate 5 bridge at Mossdale. 2 hatchery trout or hatchery steelhead.** 4 hatchery trout or atchery steelhead** in possession. (B) From the Highway 140 bridge downstream to the Interstate 5 bridge at Mossdale. 2 hatchery trout or hatchery steelhead.** 4 hatchery trout or atchery steelhead.** 4 hatchery trout or atchery steelhead.** 4 hatchery trout or or hatchery steelhead.** 4 hatchery trout or or hatchery steelhead.** 4 hatchery trout or hatchery steelhead.** 4 hatcher		stream of the Highway 22 bridge to		
Gregorio. Also see Low-Flow Restrictions, Section 8.00(c)(2). Season: Dec. 1 through Mar. 7, but only on Sat., Sun., Wed., legal holidays and opening and closing days. Only barbless hooks may be used. 2 hatchery trout or hatchery steelhead.** 4 hatchery trout or hatchery steelhead** in possession (168.5) San Joaquin River. (Fresno, Madera, Merced, San Joaquin, and Stanislaus Cos.). 2 hatchery trout or hatchery steelhead.** 4 hatchery trout or hatchery steelhead.** 4 hatchery trout or hatchery steelhead** in possession. (A) From Friant Dam downstream to the Highway 140 bridge. 2 hatchery trout or hatchery steelhead.** 4 hatchery trout or hatchery steelhead** in possession. (B) From the Highway 140 bridge downstream to the Interstate 5 bridge at Mossdale. 2 hatchery trout or hatchery steelhead.** 4 hatchery trout or hatchery steelhead.** 4 hatchery trout or hatchery steelhead** in possession. (168.6) San Juan Creek main stem (Orange Co.). Season: Closed to all fishing all year. (169) San Lorenzo River (Santa Cruz Co.) from the mouth to the Lomond Street bridge in the town of Boulder Creek. Also see Low-Flow Restrictions, Section 8.00(c)(3). 2 hatchery trout or hatchery steelhead.** 4 hatchery trout or hatchery steelhead.** 4 hatchery trout or hatchery steelhead.** 6 hatchery trout or hatchery steelhead.** (170) San Luis Obispo Creek (San Luis Obispo Co.) from mouth to the first and most southwestern Highway 1/101 bridge. 2 hatchery trout or hatchery steelhead.** 4 hatchery trout or	through Nov. 30. Only artificial lures with	salmonids only. Closed to the take of trout,		
Season: Dec. 1 through Mar. 7, but only on Sat., Sun., Wed., legal holidays and opening and closing days. Only barbless hooks may be used. hatchery steelhead.** 1 hatchery steelhead.** 4 hatchery trout or hatchery steelhead** in possession (B) From Friant Dam downstream to the Highway 140 bridge. 2 hatchery trout or hatchery steelhead.** (B) From the Highway 140 bridge downstream to the Interstate 5 bridge at Mossdale. 2 hatchery trout or hatchery steelhead.** (B) From the Highway 140 bridge downstream to the Interstate 5 bridge at Mossdale. 2 hatchery trout or hatchery steelhead.** (B) From the Highway 140 bridge downstream to the Interstate 5 bridge at Mossdale. 2 hatchery trout or hatchery steelhead.** (B) From the Highway 140 bridge downstream to the Interstate 5 bridge at Mossdale. 2 hatchery trout or hatchery steelhead.** (B) From the Highway 140 bridge downstream to the Interstate 5 bridge at Mossdale. 2 hatchery trout or hatchery steelhead.** (B) San Juan Creek main stem (Orange Co.). 2 eason: Closed to all fishing all year. (I68.6) San Juan Creek main stem (Orange Co.). 2 hatchery trout or hatchery steelhead.** Season: Dec. 1 through Mar. 7, but only on Sat., Sun., Wed., legal holidays and opening and closing days. Only barbless hooks may be used. 2 hatchery trout or hatchery steelhead.** (170) San Luis Obispo Creek (San Luis Obispo Co.) from mouth to the first and most southwestern Highway 1/101 bridge. 2 hatchery trout or hatc		o the Stage Road bridge at San		
(168.5) San Jeaquin River. (Fresno, Madera, Merced, San Jeaquin, and Stanislaus Cos.). (A) From Friant Dam downstream to the Highway 140 bridge. (A) From Friant Dam downstream to the Highway 140 bridge. Season: All year. (B) From the Highway 140 bridge downstream to the Interstate 5 bridge at Mossdale. (B) From the Highway 140 bridge downstream to the Interstate 5 bridge at Mossdale. Season: All year. (B) From the Highway 140 bridge downstream to the Interstate 5 bridge at Mossdale. Season: All year. (B) From the Highway 140 bridge downstream to the Interstate 5 bridge at Mossdale. Season: All year. (B) From the Highway 140 bridge downstream to the Interstate 5 bridge at Mossdale. (B) From the Highway 140 bridge downstream to the Interstate 5 bridge at Mossdale. Season: All year. (168.6) San Juan Creek main stem (Orange Co.). Season: Closed to all fishing all year. (169) San Lorenzo River (Santa Cruz Co.) from the mouth to the Lomond Street bridge in the town of Boulder Creek. Also see Low-Flow Restrictions, Section 8.00(c)(3). Season: Dec. 1 through Mar. 7, but only on Sat., Sun., Wed., legal holidays and opening and closing days. Only barbless hooks may be used. (170) San Luis Obispo Creek (San Luis Obispo Co.) from mouth to the first and most southwestern Highway 1/101 bridge. Season: Dec. 1 through Mar. 7, but only on Sat., Sun., Wed., legal h	Sun., Wed., legal holidays and opening and	hatchery steelhead.** 4 hatchery trout or hatchery		
Season: All year. 2 hatchery trout or hatchery steelhead.** 4 hatchery trout or hatchery steelhead.** 9 hatchery trout or hatchery steelhead.** 9 hatchery trout or hatchery steelhead.** 4 hatchery trout or hatchery steelhead.** 168.6) San Juan Creek main stem (Orange Co.). Season: Closed to all fishing all year. (169) San Lorenzo River (Santa Cruz Co.) from the mouth to the Lomond Street bridge in the town of Boulder Creek. Also see Low-Flow Restrictions, Section 8.00(c)(3). Season: Dec. 1 through Mar. 7, but only on Sat., Sun., Wed., legal holidays and opening and closing days. Only barbless hooks may be used. (170) San Luis Obispo Creek (San Luis Obispo Co.) from mouth to the first and most southwestern Highway 1/101 bridge. Season: Dec. 1 through Mar. 7, but only on Sat., Sun., Wed., legal holidays and opening and, Wed., legal holidays and opening and, Wed., legal holidays and opening and, we hatchery trout or hatchery steelhead.** 4 hatchery trout or hatchery steelhead.** 4 hatchery trout or hatchery steelhead.**	(168.5) San Joaquin River. (Fresno, Madera, Merced, San Jo			
Season: All year. hatchery steelhead.** 4 hatchery trout or hatchery steelhead** in possession. (B) From the Highway 140 bridge downstream to the Interstate 5 bridge at Mossdale. 2 hatchery trout or hatchery steelhead.** 4 hatchery steelhead.** 9 bridge downstream to the Interstate 5 bridge at Mossdale. 2 hatchery trout or hatchery steelhead.** 4 hatchery steelhead.** 4 hatchery trout or hatchery steelhead.** 4 hatchery trout or hatchery steelhead.** 168.6) San Juan Creek main stem (Orange Co.). Season: Closed to all fishing all year. (169) San Lorenzo River (Santa Cruz Co.) from the mouth to the Lomond Street bridge in the town of Boulder Creek. Also see Low-Flow Restrictions, Section 8.00(c)(3). Season: Dec. 1 through Mar. 7, but only on Sat., Sun., Wed., legal holidays and opening and closing days. Only barbless hooks may be used. (170) San Luis Obispo Creek (San Luis Obispo Co.) from mouth to the first and most southwestern Highway 1/101 bridge. Season: Dec. 1 through Mar. 7, but only on Sat., Sun., Wed., legal holidays and opening and closing days. Only barbless hooks may be used. Season: Dec. 1 through Mar. 7, but only on Sat., Sun., Wed., legal holidays and opening and closing days. Only barbless hooks may be used. Season: Dec. 1 through Mar. 7, but only on Sat., Sun., Wed., legal holidays and opening and closing day.	(A) From Friant Dam downstream to the Highway	140 bridge.		
Mossdale. 2 hatchery trout or hatchery steelhead.** Season: All year. 2 hatchery trout or hatchery steelhead.** 4 hatchery steelhead.** 4 hatchery trout or hatchery steelhead.** (168.6) San Juan Creek main stem (Orange Co.). Season: Closed to all fishing all year. (169) San Lorenzo River (Santa Cruz Co.) from the mouth to the Lomond Street bridge in the town of Boulder Creek. Also see Low-Flow Restrictions, Section 8.00(c)(3). Season: Dec. 1 through Mar. 7, but only on Sat., Sun., Wed., legal holidays and opening and closing days. Only barbless hooks may be used. 2 hatchery trout or hatchery steelhead.** 1(170) San Luis Obispo Creek (San Luis Obispo Co.) from mouth to the first and most southwestern Highway 1/101 bridge. 2 hatchery trout or hatchery steelhead.** Season: Dec. 1 through Mar. 7, but only on Sat., Sun., Wed., legal holidays and opening and southwestern Highway 1/101 bridge. 2 hatchery trout or hatchery steelhead.**	Season: All year.	hatchery steelhead.** 4 hatchery trout or hatchery		
Season: All year. hatchery steelhead.** 4 hatchery trout or hatchery steelhead.** 4 hatchery trout or hatchery steelhead** in possession. (168.6) San Juan Creek main stem (Orange Co.). Season: Closed to all fishing all year. (169) San Lorenzo River (Santa Cruz Co.) from the mouth to the Lomond Street bridge in the town of Boulder Creek. Also see Low-Flow Restrictions, Section 8.00(c)(3). Season: Dec. 1 through Mar. 7, but only on Sat., Sun., Wed., legal holidays and opening and closing days. Only barbless hooks may be used. 2 hatchery trout or hatchery steelhead.** 1(170) San Luis Obispo Creek (San Luis Obispo Co.) from mouth to the first and most southwestern Highway 1/101 bridge. 2 hatchery trout or hatchery steelhead.** Season: Dec. 1 through Mar. 7, but only on Sat., Sun, Wed., legal holidays and opening and southwestern Highway 1/101 bridge. 2 hatchery trout or hatchery steelhead.**				
Season: Closed to all fishing all year. (169) San Lorenzo River (Santa Cruz Co.) from the mouth to the Lomond Street bridge in the town of Boulder Creek. Also see Low-Flow Restrictions, Section 8.00(c)(3). Season: Dec. 1 through Mar. 7, but only on Sat., Sun., Wed., legal holidays and opening and closing days. Only barbless hooks may be used. 2 hatchery trout or hatchery steelhead.** 4 hatchery trout or hatchery steelhead.** (170) San Luis Obispo Creek (San Luis Obispo Co.) from mouth to the first and most southwestern Highway 1/101 bridge. 2 hatchery trout or hatchery steelhead.** Season: Dec. 1 through Mar. 7, but only on Sat., Sun., Wed., legal holidays and opening and Sut., Wed., legal holidays and opening and 2 hatchery trout or hatchery steelhead.**	Season: All year.	hatchery steelhead.** 4 hatchery trout or hatchery		
 (169) San Lorenzo River (Santa Cruz Co.) from the mouth to the Lomond Street bridge in the town of Boulder Creek. Also see Low-Flow Restrictions, Section 8.00(c)(3). Season: Dec. 1 through Mar. 7, but only on Sat., Sun., Wed., legal holidays and opening and closing days. Only barbless hooks may be used. (170) San Luis Obispo Creek (San Luis Obispo Co.) from mouth to the first and most southwestern Highway 1/101 bridge. Season: Dec. 1 through Mar. 7, but only on Sat., Sun., Wed., legal holidays and opening and southwestern Highway 1/101 bridge. Season: Dec. 1 through Mar. 7, but only on Sat., Sun., Wed., legal holidays and opening and the first and most southwestern Highway 1/101 bridge. 	(168.6) San Juan Creek main stem (Orange Co.).			
town of Boulder Creek. Also see Low-Flow Restrictions, Section 8.00(c)(3). Season: Dec. 1 through Mar. 7, but only on Sat., Sun., Wed., legal holidays and opening and closing days. Only barbless hooks may be used. 2 hatchery trout or hatchery steelhead.** 4 hatchery trout or hatchery steelhead** in possession. (170) San Luis Obispo Creek (San Luis Obispo Co.) from mouth to the first and most southwestern Highway 1/101 bridge. 2 hatchery trout or hatchery steelhead.** 4 hatchery steelhead.**	· · ·			
 Season: Dec. 1 through Mar. 7, but only on Sat., Sun., Wed., legal holidays and opening and closing days. Only barbless hooks may be used. (170) San Luis Obispo Creek (San Luis Obispo Co.) from mouth to the first and most southwestern Highway 1/101 bridge. Season: Dec. 1 through Mar. 7, but only on Sat., Sun., Wed., legal holidays and opening and 2 hatchery trout or hatchery steelhead.** 				
southwestern Highway 1/101 bridge. Season: Dec. 1 through Mar. 7, but only on Sat., Sun., Wed., legal holidays and opening and A backery steelhead.**	Sun., Wed., legal holidays and opening and	hatchery steelhead.** 4 hatchery trout or hatchery		
Sun., Wed., legal holidays and opening and hatchery steelhead.**		th to the first and most		
closing days. Only barbless hooks may be used. steelhead** in possession.		hatchery steelhead.** 4 hatchery trout or hatchery		
(170.1) San Luis Rey River (San Diego Co.).	(170.1) San Luis Rey River (San Diego Co.).			
Season: Closed to all fishing all year. (170.5) San Mateo Creek and tributaries downstream from the falls between the Tenaja Road crossing and Fisherman's Camp (San Diego and Riverside cos.).				
Season: Closed to all fishing all year. (171) San Simeon Creek (San Luis Obispo Co.) from mouth to the pedestrian bridge in San Simeon Beach State Park.	(171) San Simeon Creek (San Luis Obispo Co.) from mouth to			
Season: Dec. 1 through Mar. 7, but only on Sat., Sun., Wed., legal holidays and opening and closing days. Only barbless hooks may be used. 2 hatchery trout or hatchery steelhead.** 4 hatchery trout or hatchery steelhead** in possession.	Sun., Wed., legal holidays and opening and	hatchery steelhead.** 4 hatchery trout or hatchery		

AREA OR BODY OF WATER, OPEN SEASON, And special reglations	DAILY BAG AND Possession limit
(171.6) Santa Margarita River and tributaries downstream f Diego and Riverside cos.).	rom the Interstate 15 bridge (San
Season: Closed to all fishing all year.	
(171.7) Santa Paula Creek and tributaries above the falls loc Highway 150 bridge (Ventura Co.).	ated 3 miles upstream from the
Season: All year.	5 trout
(172) Santa Rosa Creek (Sonoma Co. tributary to Russian Riv Highway 12 bridge.	ver) from Laguna de Santa Rosa to
Season: Last Saturday in Apr. through Nov. 15.	Open to fishing for non- salmonids only. Closed to the take of trout, and steelhead.
(172.3) Santa Ynez River and tributaries downstream from E	Bradbury Dam (Santa Barbara Co.).
Season: Closed to all fishing all year.	
(172.5) Santa Ynez River and tributaries upstream of Gibralt see Low-Flow Restrictions, Section 8.00(c)(3).	ar Dam (Santa Barbara Co.) Also
Season: All year.	2 trout
(172.7) Sausal Creek (Alameda Co.) and tributaries.	
Season: Closed to all fishing all year.	
(173) Scott Creek (Santa Cruz Co.) from mouth to confluence Restrictions, Section 8.00(c)(3).	with Big Creek. Also see Low-Flow
Season: Dec. 1 through Mar. 7, but only on Sat., Sun., Wed., legal holidays and opening and closing days. Only barbless hooks may be used.	0 trout
(174) Scott River (Siskiyou Co.).	
Season: See Klamath River 7.50(b)(91.1).	
(174.1) Scotts Flat Reservoir, upper	
All Year	5 trout per day. 10 trout in possession. 10 landlocked salmon per day. 20 landlocked salmon in possession.
(174.3) See Canyon Creek (San Luis Obispo Co.).	
Season: Closed to all fishing all year.	
(174.5) Sespe Creek and tributaries above Alder Creek confl	uence(Ventura Co.).
Season: All year. Only artificial lures with	0 trout
barbless hooks may be used.	0 11001
(175) Shasta Lake (Shasta Co.).	
Season: All year.	5 trout
(176) Shasta River (Siskiyou Co.).	
Season: See Klamath River 7.50(b)(91.1).	
(176.5) Sheepheaven Spring (Siskiyou Co.).	
Season: See McCloud River 7.50(b)(115).	
(177) Shovel Creek and tributaries (Siskiyou Co.).	
Season: See Klamath River 7.50(b)(91.1).	
(177.2) Silver Creek (Mono County) tributary to West Walker Silver Falls.	River and tributaries upstream from
Season: Closed to all fishing all year.	
(177.5) Silver Creek between Sworinger Lake and Lost Lake Lake (Modoc and Lassen cos.).	and all other tributaries to Sworinger
Season: Closed to all fishing all year.	
(178) Silver King Creek and tributaries (Alpine Co.) upstream Creek.	n of the confluence with Snodgrass
Season: Closed to all fishing all year. (178.5) Sisquoc River and tributaries (Santa Barbara Co.).	
Season: Closed to all fishing all year.	
(179) Slinkard Creek and tributaries (Mono Co.) upstream fr Wildlife cable crossing located about 2.7 miles south of a poin its junction with Highway 395 (the cable is located about 600 Creek within the south half of section 21, T9N, R22E).	t on Highway 89 two miles west of
Season: Aug. 1 through Nov. 15. Only artificial flies with barbless hooks may be used.	0 trout

AND SPECIAL REGLATIONS PO (180) Smith River (Del Norte Co.) Yearly limits apply for entire river. Low Section 8.00, also apply, see below for more detail. (A) Main stem from the mouth to confluence of Middle an see Low-Flow Restrictions, Section 8.00(a)(7). Season: Fourth Saturday in May through Apr. 30. Only artificial lures with barbless hooks may be used from the fourth Saturday in May through Aug. 31. 21 Only barbless hooks may be used from Sept. 1 through Apr. 30. 2 (B) Middle Fork Smith River 1. From mouth to Patrick Creek. Also see Low-Flow Re 8.00(a)(7). 2 Season: Fourth Saturday in May through Apr. 30. Only artificial lures with barbless hooks may be used from the fourth Saturday in May through Aug. 31. 2 Only barbless hooks may be used from Sept. 1 through Apr. 30. 2 2. Above the mouth of Patrick Creek. Also see Low-Fl Section 8.00(a)(7). 2 2. Above the mouth of Patrick Creek. Also see Low-Fl Section 8.00(a)(7). 2 3. Collay artificial lures with barbless hooks may be used. 1 1. From the mouth upstream approximately 1,000 feet (George Tryon) bridge and Craigs Creek to Jones Creek (George Tryon) bridge and Craigs Creek to Jones Creek (George Tryon) bridge and Craigs Creek to Jones Creek (a back from the fourth Saturday in May through Aug. 31. Only barbless hooks may be used from Sept. 1 through Apr 30. 2 2. From the George Tryon bridge upstream to the mout Also see Low-Flow Restrictions, Sect				
Section 8.00, also apply, see below for more detail. (A) Main stem from the mouth to confluence of Middle an see Low-Flow Restrictions, Section 8.00(a)(7). Season: Fourth Saturday in May through Apr. 30. Only artificial lures with barbless hooks may be used from the fourth Saturday in May through Apr. 30. 2 1 hat 4 hat 4 hat 4 hat 4 hat 6 steelh 2 outher infinit. If 1 Chin more 1 salmo (B) Middle Fork Smith River 1. From mouth to Patrick Creek. Also see Low-Flow Re 8.00(a)(7). 2 1 hat 4 hat 6 ha	DAILY BAG AND SSESSION LIMIT			
See Low-Flow Restrictions, Section 8.00(a)(7). Season: Fourth Saturday in May through Apr. 30. Only artificial lures with barbless hooks may be used from the fourth Saturday in May through Aug. 31. 1 Only barbless hooks may be used from Sept. 1 through Apr. 30. 2 (B) Middle Fork Smith River 1. From mouth to Patrick Creek. Also see Low-Flow Re 8.00(a)(7). Season: Fourth Saturday in May through Apr. 30. Only artificial lures with barbless hooks may be used from the fourth Saturday in May through Aug. 31. 2 Only barbless hooks may be used from Sept. 1 through Apr. 30. 2 2. Above the mouth of Patrick Creek. Also see Low-Fl Section 8.00(a)(7). 2 2. Above the mouth of Patrick Creek. Also see Low-Fl Section 8.00(a)(7). 2 Season: Fourth Saturday in May through Oct. 31. Only artificial lures with barbless hooks may be used. 2 (C) South Fork Smith River 1. From the mouth upstream approximately 1,000 feet (George Tryon) bridge and Craigs Creek to Jones Cree (George Tryon) bridge and Craigs Creek to Jones Cree (George Tryon) bridge and Craigs Creek to Jones Cree (C) South Fork Smith River 2 1. From the George Tryon bridge upstream to the mout Apr. 30. Only artificial lures with barbless hooks may be used from the fourth Saturday in May through Aug. 31. 1 Only barbless hooks may be used from Sept. 1 through Apr. 30. 2 2. From the George Tryon bridge upstream to the mout Also see Low-Flow Restrictions, Section 8.00(a)	-Flow Restrictions,			
Season: Fourth Saturday in May through Apr. 30. Only artificial lures with barbless hooks may be used from the fourth Saturday in May through Aug. 31. hatcl hooks may be used from Sept. 1 through Apr. 30. Letther limit: 10 1 Chin more f salms (B) Middle Fork Smith River 1. From mouth to Patrick Creek. Also see Low-Flow Re 8.00(a)(7). Season: Fourth Saturday in May through Apr. 30. Only artificial lures with barbless hooks may be used from the fourth Saturday in May through Aug. 31. 2 1 Chin more f salms Only barbless hooks may be used from Sept. 1 through Apr. 30. 2 cutther limit: 10 1 Chin more f salms 2. Above the mouth of Patrick Creek. Also see Low-Fl Section 8.00(a)(7). 2 cutther size life length hatch steelhe 2. Above the mouth of Patrick Creek. Also see Low-Fl Section 8.00(a)(7). 2 cutther size life length hatch steelhe 3. Only artificial lures with barbless hooks may be used. 2 cutther size life length hatch steelhe (C) South Fork Smith River 1. From the mouth upstream approximately 1,000 feet (George Tryon) bridge and Craigs Creek to Jones Cree (George Tryon) bridge and Craigs Creek to Jones Cree (George Tryon) bridge and Craigs Creek to Jones Cree (a that hatch steelhe 2 limit: 10 1 Chin more f salms 2. From the George Tryon bridge upstream to the mout Also see Low-Flow Restrictions, Section 8.00(a)(7). 2 2 cutther steelhe 2. From the George Tryon bridge upstream to the mout Also see Low-Flow Restrictions, Section 8.00(a)(7). 2 2 cutther steelhe	d South forks. Also			
Sept. 1 through Apr. 30. I Crimmore it salms (B) Middle Fork Smith River 1. From mouth to Patrick Creek. Also see Low-Flow Re 8.00(a)(7). Season: Fourth Saturday in May through Apr. 30. Only artificial lures with barbless hooks may be used from the fourth Saturday in May through Aug. 31. 21 hatc Only barbless hooks may be used from Sept. 1 through Apr. 30. 21 cutting inmit: 10 1 Chimmore it salms 2. Above the mouth of Patrick Creek. Also see Low-Fl Section 8.00(a)(7). 2 cutting is patrice in the fourth Saturday in May through Oct. 31. Only artificial lures with barbless hooks may be used. (C) South Fork Smith River 1. From the mouth upstream approximately 1,000 feet (George Tryon) bridge and Craigs Creek to Jones Creek (George Tryon) bridge and Craigs Creek to Jones Cree Saturday in May through Apr. 30. Only artificial lures with barbless hooks may be used from the fourth Saturday in May through Apr. 30. Only artificial lures with barbless hooks may be used from the fourth Saturday in May through Apr. 30. Only artificial lures with barbless hooks may be used from the fourth Saturday in May through Apr. 30. Only artificial lures with barbless hooks may be used from the fourth Saturday in May through Aug. 31. 2 cuttme Saturday in May through Apr. 30. 0.11 barbless hooks may be used from Sept. 1 through Apr 30. 2. From the George Tryon bridge upstream to the mout Also see Low-Flow Restrictions, Section 8.00(a)(7). Season: Closed to fishing all year 3. Above the mouth of Jones Creek. Also see Low-Flow Section 8.00(a)(7). Season: Couget Tryon bridge upstream to the mout Also see Low-Flo	hatchery trout or chery steelhead.** hery trout or hatchery ead** in possession. oat trout minimum size 0 inches total length.			
1. From mouth to Patrick Creek. Also see Low-Flow Re 8.00(a)(7). Season: Fourth Saturday in May through Apr. 30. Only artificial lures with barbless hooks may be used from the fourth Saturday in May through Aug. 31. Only barbless hooks may be used from Sept. 1 through Apr. 30. 2. Above the mouth of Patrick Creek. Also see Low-Fl Section 8.00(a)(7). Season: Fourth Saturday in May through Oct. 31. Only artificial lures with barbless hooks may be used. (C) South Fork Smith River 1. From the mouth upstream approximately 1,000 feet (George Tryon) bridge and Craigs Creek to Jones Creek to Jones Creek hooks may be used from the fourth Saturday in May through Apr. 30. Season: Fourth Saturday in May through Apr. 30. Only artificial lures with barbless hooks may be used from the fourth Saturday in May through Apr. 30. 2. From the George Tryon bridge upstream to the mout Also see Low-Flow Restrictions, Section 8.00(a)(7). Season: Closed to fishing all year 3. Above the mouth of Jones Creek. Also see Low-Flow Section 8.00(a)(7).	ook salmon and no than 5 wild Chinook on* over 22 inches per year.			
8.00(a)(7). 2 1 Season: Fourth Saturday in May through Apr. 30. Only artificial lures with barbless hooks may be used from the fourth Saturday in May through Aug. 31. 2 1 Only barbless hooks may be used from Sept. 1 through Apr. 30. 2 cutthre salmed from the fourth Saturday in May through Apr. 30. 2. Above the mouth of Patrick Creek. Also see Low-FI Section 8.00(a)(7). 2 cutth Season: Fourth Saturday in May through Oct. 31. Only artificial lures with barbless hooks may be used. 2 cutth Size line of the salmed from the fourth Saturday in May through Apr. 30. (C) South Fork Smith River 1. From the mouth upstream approximately 1,000 feet (George Tryon) bridge and Craigs Creek to Jones Creek (George Tryon) bridge and Craigs Creek to Jones Creek 4 hatch steelhe books may be used from the fourth Saturday in May through Apr. 30. 2 al hatch at the salmed from the fourth Saturday in May through Apr. 30. 2. From the George Tryon bridge upstream to the mout Also see Low-Flow Restrictions, Section 8.00(a)(7). 2 cutthre salmed from the fourth Saturday in May through Apr. 30. 2. From the George Tryon bridge upstream to the mout Also see Low-Flow Restrictions, Section 8.00(a)(7). 2 cutthe salmed from the fourth Saturday in May through Apr. 30. 2. From the George Tryon bridge upstream to the mout Also see Low-Flow Restrictions, Section 8.00(a)(7). 2 cutthe salmed from the fourth Saturday in May through Apr. 30. 3. Above the mouth of Jones Creek. Also see Low-Flow Section 8.00(a)(7). 2 cutthe salmed from the fourth Saturday in May through Apr. 30. <td></td>				
Season: Fourth Saturday in May through Apr. 30. Only artificial lures with barbless hooks may be used from the fourth Saturday in May through Aug. 31. hatcl barbare Only barbless hooks may be used from Sept. 1 through Apr. 30. 2 cutthr imit: 10 1 Chin more f salme 2. Above the mouth of Patrick Creek. Also see Low-FI Section 8.00(a)(7). 2 cutth see hooks may be used. 2. Above the mouth of Patrick Creek. Also see Low-FI Section 8.00(a)(7). 2 cutth size lin length hatch steelhe (C) South Fork Smith River 1. From the mouth upstream approximately 1,000 feet (George Tryon) bridge and Craigs Creek to Jones Creek hooks may be used from the fourth Saturday in May through Apr. 30. Only artificial lures with barbless hooks may be used from the fourth Saturday in May through Aug. 31. Only barbless hooks may be used from Sept. 1 through Apr 30. 2 cutth init: 10 1 Chin more f salme 2. From the George Tryon bridge upstream to the mout Also see Low-Flow Restrictions, Section 8.00(a)(7). 2 cutth size lin 2 cutthe section 8.00(a)(7). Season: Closed to fishing all year 3. Above the mouth of Jones Creek. Also see Low-Flow Section 8.00(a)(7). 2 cutth size lin 2 cutth	estrictions, Section			
Season: Fourth Saturday in May through Apr. 30. Only artificial lures with barbless hooks may be used from the fourth Saturday in May through Aug. 31. 4 hatch steelhe Only barbless hooks may be used from Sept. 1 through Apr. 30. 1 Chin more t salm 2. Above the mouth of Patrick Creek. Also see Low-FI Section 8.00(a)(7). 2 cutth size li length hatch hooks may be used. Season: Fourth Saturday in May through Oct. 31. Only artificial lures with barbless hooks may be used. 2 cutth size li length hatch hatch steelhe (C) South Fork Smith River 1. From the mouth upstream approximately 1,000 feet (George Tryon) bridge and Craigs Creek to Jones Cree hooks may be used from the fourth Saturday in May through Ag. 31. 2 cutth limit: 10 hatch hatch hatch hatch hatch 2. From the George Tryon bridge upstream to the mou Also see Low-Flow Restrictions, Section 8.00(a)(7). 2 cutth size of same 2. From the George Tryon bridge upstream to the mou Also see Low-Flow Restrictions, Section 8.00(a)(7). 2 cutth size li logs and salm 2. From the George Tryon bridge upstream to the mou Also see Low-Flow Restrictions, Section 8.00(a)(7). 2 cutth size li logs and salm	hatchery trout or			
Sept. 1 through Apr. 30. more if salmont 2. Above the mouth of Patrick Creek. Also see Low-FI Section 8.00(a)(7). 2 cuttle size lifter section 8.00(a)(7). Season: Fourth Saturday in May through Oct. 31. Only artificial lures with barbless hooks may be used. 2 cuttle size lifter section 8.00(a)(7). (C) South Fork Smith River 1. From the mouth upstream approximately 1,000 feet (George Tryon) bridge and Craigs Creek to Jones Cree (George Tryon) bridge and Craigs Creek to Jones Cree shooks may be used from the fourth Saturday in May through Apr. 30. Only artificial lures with barbless hooks may be used from the fourth Saturday in May through Aug. 31. Only barbless hooks may be used from Sept. 1 through Apr 30. 2 cuttme section 8.00(a)(7). Season: Closed to fishing all year 3. Above the mouth of Jones Creek. Also see Low-Flow Section 8.00(a)(7). Season: Closed to fishing all year 3. Above the mouth of Jones Creek. Also see Low-Flow Section 8.00(a)(7).	chery steelhead.** hery trout or hatchery ead** in possession. oat trout minimum size 0 inches total length.			
Section 8.00(a)(7). Season: Fourth Saturday in May through Oct. 31. Only artificial lures with barbless hooks may be used. (C) South Fork Smith River 1. From the mouth upstream approximately 1,000 feet (George Tryon) bridge and Craigs Creek to Jones Cre (George Tryon) bridge and Craigs Creek to Jones Cre (George Tryon) bridge and Craigs Creek to Jones Cre Season: Fourth Saturday in May through Apr. 30. Only artificial lures with barbless hooks may be used from the fourth Saturday in May through Aug. 31. Only barbless hooks may be used from Sept. 1 through Apr 30. 2. From the George Tryon bridge upstream to the mou Also see Low-Flow Restrictions, Section 8.00(a)(7). Season: Closed to fishing all year 3. Above the mouth of Jones Creek. Also see Low-Flo Section 8.00(a)(7).	ook salmon and no than 5 wild Chinook on* over 22 inches per year.			
Season: Fourth Saturday in May through Oct. 31. Only artificial lures with barbless hooks may be used. size life length hatch hatche steeled. (C) South Fork Smith River 1. From the mouth upstream approximately 1,000 feet (George Tryon) bridge and Craigs Creek to Jones Cree (George Tryon) bridge and Craigs Creek to Jones Cree hooks may be used from the fourth Saturday in May through Apr. 30. Only artificial lures with barbless hooks may be used from the fourth Saturday in May through Aug. 31. Only barbless hooks may be used from Sept. 1 through Apr 30. 2 l hatch steelhe 2 cutther limit: 11 Chin more I salmot 2. From the George Tryon bridge upstream to the mot Also see Low-Flow Restrictions, Section 8.00(a)(7). Season: Closed to fishing all year 3. Above the mouth of Jones Creek. Also see Low-Flow Section 8.00(a)(7). 2 cutther size life s	ow Restrictions,			
 (C) South Fork Smith River From the mouth upstream approximately 1,000 feet (George Tryon) bridge and Craigs Creek to Jones Cree (George Tryon) bridge and Craigs Creek to Jones Cree (George Tryon) bridge and Craigs Creek to Jones Cree (George Tryon) bridge and Craigs Creek to Jones Cree (Automation of the court) Apr. 30. Only artificial lures with barbless hooks may be used from the fourth Saturday in May through Aug. 31. Only barbless hooks may be used from Sept. 1 through Apr 30. From the George Tryon bridge upstream to the mon Also see Low-Flow Restrictions, Section 8.00(a)(7). Season: Closed to fishing all year Above the mouth of Jones Creek. Also see Low-Flow Section 8.00(a)(7). Season: Fourth Saturday in May through	hroat trout minimum imit: 10 inches total . 2 hatchery trout or hery steelhead.** 4 ery trout or hatchery ead** in possession.			
(George Tryon) bridge and Craigs Creek to Jones Cree Season: Fourth Saturday in May through Apr. 30. Only artificial lures with barbless hooks may be used from the fourth Saturday in May through Aug. 31. Only barbless hooks may be used from Sept. 1 through Apr 30. 2. From the George Tryon bridge upstream to the mout Also see Low-Flow Restrictions, Section 8.00(a)(7). Season: Closed to fishing all year 3. Above the mouth of Jones Creek. Also see Low-Flow Section 8.00(a)(7). Season: Fourth Saturday in May through	·			
Season: Fourth Saturday in May through hatcl Apr. 30. Only artificial lures with barbless hooks may be used from the fourth 2 cutthe Saturday in May through Aug. 31. Only barbless hooks may be used from 2 cutthe Only barbless hooks may be used from imit. 11 1 Chin Sept. 1 through Apr 30. 3. 1 Chin 2. From the George Tryon bridge upstream to the mout Also see Low-Flow Restrictions, Section 8.00(a)(7). Season: Closed to fishing all year 3. Above the mouth of Jones Creek. Also see Low-Flow Section 8.00(a)(7). 2 cutthe	1. From the mouth upstream approximately 1,000 feet to the County Road (George Tryon) bridge and Craigs Creek to Jones Creek.			
Sept. 1 through Apr 30. more 1 salma 2. From the George Tryon bridge upstream to the mot Also see Low-Flow Restrictions, Section 8.00(a)(7). Season: Closed to fishing all year 3. Above the mouth of Jones Creek. Also see Low-Flow Section 8.00(a)(7). 2 cuttl Season: Fourth Saturday in May through 2 cuttl	hatchery trout or chery steelhead.** nery trout or hatchery ead** in possession. oat trout minimum size D inches total length. ook salmon and no			
Also see Low-Flow Restrictions, Section 8.00(a)(7). Season: Closed to fishing all year 3. Above the mouth of Jones Creek. Also see Low-Flo Section 8.00(a)(7). 2 cuttl size li size li	than 5 wild Chinook on* over 22 inches per year.			
3. Above the mouth of Jones Creek. Also see Low-Flo Section 8.00(a)(7). 2 cuttl size li	th of Craigs Creek.			
Section 8.00(a)(7). 2 cuttl size li size li				
Season: Fourth Saturday in May through size li	w Restrictions,			
Oct. 31. Only artificial lures with barbless hooks may be used.	hroat trout minimum imit: 10 inches total . 2 hatchery trout or hery steelhead.** 4 ery trout or hatchery ead** in possession.			
(D) North Fork Smith River				
1. From the mouth to Stony Creek. Also see Low-Flow Section 8.00(a)(7).	Restrictions,			

regial fishing negulations	(UUNI.)		
AREA OR BODY OF WATER, OPEN SEASON, And special reglations	DAILY BAG AND Possession limit		
Season: Fourth Saturday in May through Mar. 31. Only artificial lures with barbless hooks may be used from the fourth Saturday in May through Aug. 31. Only barbless hooks may be used from Sept. 1 through Mar. 31.	2 hatchery trout or hatchery steelhead.** 4 hatchery trout or hatchery steelhead** in possession. 2 cutthroat trout minimum size limit: 10 inches total length. 1 Chinook salmon and no more than 5 wild Chinook salmon* over 22 inches per year.		
2. Above the mouth of Stony Creek.			
Season: Fourth Saturday in May through Oct. 31. Only artificial lures with barbless hooks may be used. (180.5) Soda Creek (Shasta Co.)	2 cutthroat trout minimum size limit: 10 inches total length. 2 hatchery trout or hatchery steelhead.** 4 hatchery trout or hatchery steelhead** in possession.		
Season: Last Saturday in Apr. through Nov. 15. Only artificial lures with barbless hooks may	0 trout		
be used.			
(180.6) Solano Lake (Solano Co.)			
Season: All year. Only artificial lures and barbless hooks may be used.	0 trout		
(181) Sonoma Creek and tributaries (Sonoma Co.).			
(A) Sonoma Creek and tributaries above the Son waterfall in Sugarloaf Ridge State Park (located west end of the Canyon Trail).			
Season: Last Saturday in Apr. through Nov. 15.	5 trout		
(B) Sonoma Creek and tributaries between the Sonoma Creek seasonal waterfall in Sugarloaf Ridge State Park (located 0.2 miles upstream of the west end of the Canyon Trail) and the Highway 121 bridge.			
Note: Sonoma Creek below the Highway 121 regulated by regulations for the Ocean and Sa sections 1.53 and 27.00).			
Season: Closed to all fishing all year. (181.8) Sonoma Lake (Sonoma Co.).			
Season: All year.	2 trout		
(182) Sonoma Lake tributaries (Sonoma Co.).	Lilout		
Season: Last Saturday in Apr. through Nov. 15.	2 trout		
(183) Soquel Creek (Santa Cruz Co.) from mouth to confluent Low-Flow Restrictions, Section 8.00(c)(4).	ce of East and West branch. Also see		
Season: Dec. 1 through Mar. 7, but only on Sat., Sun., Wed., legal holidays and opening and closing days. Only barbless hooks may be used.	2 hatchery trout or hatchery steelhead.** 4 hatchery trout or hatchery steelhead** in possession.		
(184) Soulajoule Lake tributaries (Marin Co.).			
Season: Last Saturday in Apr. through Nov. 15.	5 trout		
(185) Squaw Valley Creek and tributaries (Shasta Co.) only from the bridge crossing on US Forest Service road (#39N21) located 1/8 mile upstream of the mouth of Cabin Creek (Northwest 1/4 of Section 14, T38N, R3W) downstream to and including Tom Dow Creek.			
Season: Last Saturday in Apr. through Nov. 15.	2 trout		
(186) Stanislaus River (Calaveras, San Joaquin, Stanislaus and Tuolumne cos.).			
(A) From Goodwin Dam downstream to the High	way 120 bridge in Oakdale. 2 hatchery trout or		
Season: Jan. 1 through Oct. 31. Only artificial lures with barbless hooks may be used.	hatchery steelhead.** 4 hatchery trout or hatchery steelhead** in possession.		
(B) From the Highway 120 bridge in Oakdale to t	he mouth.		
Season: Jan. 1 through Oct. 31.			
Bait may be used from Jan. 1 - Oct. 31. How- ever, from April 1 through the Friday preced- ing the fourth Saturday in May, bait may be used only with single hooks having a gap be- tween 1/2 and 1 inch, or with multiple hooks	2 hatchery trout or hatchery steelhead.** 4 hatchery trout or hatchery steelhead** in possession.		

having a gap between 1/4 and 1/2 inch.

AREA OR BODY OF WATER, OPEN SEASON, And special reglations	DAILY BAG AND Possession limit
(187) Stanislaus River, Middle Fork (Tuolumne Co.).	
(A) From Beardsley Dam downstream to the U. S Spring Gap (including the Beardsley Afterbay).	. Forest Service footbridge at
Season: Last Saturday in Apr. through Nov. 15. Only artificial lures with barbless hooks may be used.	2 trout
(B) From the U.S. Forest Service footbridge at S Reservoir.	pring Gap to New Melones
Season: Last Saturday in Apr. through Nov. 15.	2 trout
(187.5) Stevens Creek (Santa Clara Co.) downstream of Steve	ens Reservoir.
Season: Last Saturday in April through Nov. 15. Only artificial lures with barbless hooks may be used.	2 hatchery trout or hatchery steelhead.** 4 hatchery trout or hatchery steelhead** in possession.
(188) Stone Lagoon (Humboldt Co.).	
Season: All year. Only artificial lures with barbless hooks may be used. Cutthroat trout minimum size limit: 14 inches.	2 cutthroat trout 2 hatchery trout or hatchery steelhead.** 4 hatchery trout or hatchery steelhead** in possession.
(189) Stony Creek, and tributaries (Colusa, Glenn and Lake (cos.).
(A) From the headwaters downstream to the dive in the center of Section 35, T18N, R7W, except Middle Fork from Red Bridge upstream.	
Season: Last Saturday in Apr. through Nov. 15.	5 trout per day. 10 trout in possession.
Season: Nov. 16 through the Friday preceding the last Saturday in April. Only artificial lures with barbless hooks may be used.	0 trout
(B) Stony Creek Middle Fork from Red Bridge up	ostream.
Season: Last Saturday in Apr. through Nov. 15. Only artificial lures with barbless hooks may be used.	2 trout
Season: Nov. 16 through the Friday preceding the last Saturday in April. Only artificial lures with barbless hooks may be used.	0 trout
(189.5) Susan River (Lassen County) from the confluence of downstream to the Bizz Johnson trail bridge located approx. 1/ mi. marker on the Bizz Johnson trail. Also, see Section 8.10 for participating in Youth Fishing Derby.	4 mi. downstream from the 3
Season: Last Saturday in Apr. through Nov. 15. Only artificial lures with barbless hooks may be used.	0 trout
(189.8) Swamp Creek and all tributaries (Siskiyou Co.)	
Season: See McCloud River 7.50(b)(115).	
(190) Sweetwater River and tributaries downstream from the	e Sweetwater Dam (San Diego Co.).
Season: Closed to all fishing all year.	
(191) Sworinger Lake tributaries (Modoc and Lassen cos.) u	pstream to the first lake.
Season: Closed to all fishing all year.	
(192) Tahoe Lake and tributaries (Placer and El Dorado cos.)).
(A) Tahoe Lake tributaries upstream to the first la	ke.
Season: July 1 through Sept. 30.	5 trout per day. 10 trout in possession.
(B) Tahoe Lake except (192)(C) below.	
Season: All year.	5 trout, but no more than 2 mackinaw trout
(C) Tahoe Lake within 300 feet of the mouth of it	s tributaries.
Season: July 1 through Sept. 30.	5 trout, but no more than 2 mackinaw trout

AREA OR BODY OF WATER, OPEN SEASON, And special reglations	DAILY BAG AND Possession limit		
(193) Ten Mile River (Mendocino Co.). Ten Mile River main stem below the confluence with the Ten Mile River North Fork, and the Ten Mile River North Fork below the confluence with Bald Hill Creek. Also see Section 8.00(b)(1).			
Season: Fourth Saturday in May through Mar. 31.			
Only artificial lures with barbless hooks may be used from the fourth Saturday in May through Oct. 31. Only barbless hooks may be used from Nov. 1 through Mar. 31.	2 hatchery trout or hatchery steelhead.** 4 hatchery trout or hatchery steelhead** in possession.		
(193.5) Topanga Canyon Creek and tributaries (Los Angeles	s Co.).		
Season: Closed to all fishing all year.			
(194) Topaz Lake (Mono Co.).			
Season: Jan. 1 through Sept. 30.	5 trout		
(194.5) Trabuco Creek (a.k.a. Arroyo Trabuco Creek)(Orange to the confluence with San Juan Creek	Co.). Downstream of the I-5 bridge		
Season: Closed to all fishing all year.			
(194.6) Trinity Reservoir			
Season: All year	5 trout per day. 10 trout in possession. 10 landlocked salmon per day. 20 landlocked salmon in possession.		
(195) Trinity River.			
Season: See Klamath River Regulations subsection (b)(91.1)			
(195.1) Trinity River, above Trinity Dam (Trinity County) from Creek (Hwy. 3) downstream (south) to the mouth of Trinity Lab	the confluence with Tangle Blue ke, approximately 13.8 miles.		
Season: Last Saturday in Apr. through Nov. 15.	5 trout per day. 10 trout in possession.		
Season: Nov. 16 through the Friday preceding the last Saturday in April. Only artificial lures with barbless hooks may be used.	0 trout		
(195.5) Trout Lake (Siskiyou County)			
Season: Only Wednesdays and weekend from the last Saturday in Apr. through Sept. 30. Only artificial lures may be used.	2 trout		
(196) Truckee River (Nevada, Placer and Sierra cos.).			
(A) Truckee River for 1,000 feet below the Lake 1	Tahoe outlet dam.		
Season: Closed to all fishing all year.			
NOTE: The Area From 1,000 Feet Below the Lake Tahoe Outlet Dam Downstream to Trout Creek is Regulated by the District General Regulations.			
(B) Truckee River from the confluence of Trout C Glenshire Bridge.	reek downstream to the		
Season: Last Saturday in Apr. through Nov. 15. Minimum size limit: 14 inches total length. Only artificial lures with barbless hooks may be used.	2 trout		
Season: Nov. 16 through the Friday preceding the last Saturday in Apr. Only artificial lures with barbless hooks may be used.	O trout		
(C) Truckee River from the Glenshire Bridge dow Prosser Creek.	instream to the mouth of		
Season: Last Saturday in Apr. through Nov. 15. Minimum size limit: 14 inches total length. Only artificial flies with barbless hooks may be used.	2 trout		
Season: Nov. 16 through the Friday preceding the last Saturday in Apr. Only artificial flies with barbless hooks may be used.	0 trout		
(D) Truckee River from the mouth of Prosser Creek downstream to the Nevada State Line.			

AREA OR BODY OF WATER, OPEN SEASON, And special reglations	DAILY BAG AND Possession limit		
Season: Last Saturday in Apr. through Nov. 15. Minimum size limit: 14 inches total length. Only artificial lures with barbless hooks may be used.	2 trout		
Season: Nov. 16 through the Friday preceding the last Saturday in Apr. Only artificial lures with barbless hooks may be used.	0 trout		
197) Tule River and tributaries (Tulare Co.).			
(A) Tule River, North Fork (Tulare Co.), only in the all its forks and tributaries above the confluence yards upstream from the Blue Ridge road bridge of Springville).	with Pine Creek (about 50		
Season: All year. Only artificial flies with barbless hooks may be used.	2 trout		
(B) All remaining portions of the Tule River and tr			
Season: All year.	5 trout per day. 10 trout in possession.		
198) Tuolumne River (Stanislaus and Tuolumne cos.).(A) From O'Shaughnessy Dam (Hetch Hetchy ReIntake Dam.	eservoir) downstream to Early		
Season: Last Saturday in Apr. through Nov. 15. Maximum size limit: 12 inches total length. Only artificial lures with barbless hooks may be used.	2 trout		
Season: Nov. 16 through the Friday preceding the last Saturday in Apr. Only artificial lures with barbless hooks may be used.	0 trout		
(B) From Early Intake Dam downstream to Lums	den Bridge.		
Season: Last Saturday in Apr. through Nov. 15.	5 trout		
Season: Nov. 16 through the Friday preceding the last Saturday in Apr. Only artificial lures with barbless hooks may be used.	0 trout		
(C) From Lumsden Bridge downstream to Clavey	/ River Falls.		
Season: Last Saturday in Apr. through Nov. 15. Maximum size limit: 12 inches total length. Only artificial lures with barbless hooks may be used.	2 trout		
Season: Nov. 16 through the Friday preceding the last Saturday in Apr. Only artificial lures with barbless hooks may be used.	0 trout		
(D) From La Grange Dam downstream to Hickman bridge.			
Season: Jan. 1 through Oct. 31. Only artificial lures with barbless hooks may be used.	2 hatchery trout or hatchery steelhead.** 4 hatchery trout or hatchery steelhead** in possession.		
(E) From Hickman bridge to the mouth.			
Season: Jan. 1 through Oct. 31. Bait may be used from Jan. 1 through Oct. 31. However, from Apr. 1 through the Friday preceding the fourth Saturday in May, bait may be used only with single hooks having a gap between 1/2 and 1 inch, or with multiple hooks having a gap between 1/4 and 1/2 inch.	2 hatchery trout or hatchery steelhead.** 4 hatchery trout or hatchery steelhead** in possession.		
199) Upper Otay Lake (San Diego Co.).			
Season: All year. Only artificial lures with barbless hooks may be used.	0 for all species		
199.5) Upper Truckee River and tributaries upstream from Alpine and El Dorado cos.).	confluence with Showers Creek		
Season: July 1 through Sept. 30. Only artificial lures with barbless hooks may be used.	0 trout		

AREA OR BODY OF WATER, OPEN SEASON, AND SPECIAL REGLATIONS DAILY BAG AND POSSESSION LIMIT (200) Usal Creek and tributaries (Mendoino Co.). Also see section 8.00(b). Usal Creek main size blow the Usal Sheler Core Road. 2 hatchery trout or hatchery steelhead.** 4 hatchery steelhead.** 4 hatchery trout or hatchery steelhead** in possession. (201) Usa Creek and tributaries (Santa Ciara Co.). Also see Low-Flow Restrictions, Section 800(cl5). (2) Form Hughway 152 Bridge to Uvas Dam. Season: Closed to all fishing all year. 2 hatchery trout or hatchery steelhead.** 4 hatchery trout or hatchery steelhead** in possession. (201 Van Duzze Nierr (Humbodit Co.). Season: Dec. 1 through Mar. 7, but only on Sat. Season: See Eel River 7.50(b)(63) and Section 8.00(a). 2 hatchery trout or hatchery steelhead.** 4 h	regial fighing negulationg (gunt.)				
stem below the UsalSheler Core Road. Seeson: Fourth Saturday in May through Mar. 31. Only artificial lures with barbless hooks may be used from the fourth Saturday in May through Oct. 31. (20) these of carnadero Dreek (Santa Clara Co). Also see Low-Flow Restrictions, Section 800(c)(5). (A) From Highway 152 Bridge to Uvas Dam. Seeson: Closed to all fishing all year. (B) From mouth to Highway 152 Bridge. Seeson: Dec. 1 through Mar. 7, but only on Sat., Sum, Wed., legal holidays and pening and closing days. Only barbless hooks may be used. (202) Van Duzen River (Humboldt Co.). Seeson: Dec. 1 through Mar. 7, but only on Sat., Sum, Wed., legal holidays and pening and closing days. Only barbless hooks may be used. (203) Wadfell Creek (Santa Cruz Co) from mouth to Highway 1 bridge. Also see Low-Flow Restrictions, Section 800(c)(3). (203.5) Wadfell Creek (Santa Cruz Co) from mouth to Highway 1 bridge. Also see Low-Flow Restrictions, Section 800(c)(3). (203.5) Wadfell Creek (Santa Cruz Co) from mouth to Highway 1 bridge. Also see Low-Flow Restrictions, Section 800(c)(3). (204) Walker Creek main stem below Highway 1. Seeson: Closed to all fishing all year. (204.5) Walker Creek main stem below Highway 1. (204.5) Walker Creek main stem above Highway 1. (205.5) Walker River, East Fark (Mono Co.) From Bridgeport Dam to Nevada State Line. Seeson: Last Saturday in Apr. through Nov. 15. Only artificial lures with barbless hooks may be used. (205.5) Walker River, May Through Nov. 15. Only artificial lures with barbless hooks may be used. (205.5) Walker River	AND SPECIAL REGLATIONS	POSSESSION LIMIT			
Only artificial lures with barbless hooks may be used from the fourth Saturday in May through Oct. 31. 2 hatchery trout or hatchery steelhead.** 4 hatchery trout or hatchery steelhead** in possession. (201) Uras or Carnadero Creek (Santa Clara Co.). Also see Low-Flow Restrictions, Section 800(c)5). (A) From Highway 152 Bridge to Uvas Dam. Season: Dec. 1 through Mar. 7, but only on Sat., Sun., Wed., legal holidays and opening and closing days. Only barbless hooks may be used. 2 hatchery trout or hatchery steelhead.** 4 hatchery trout or hatchery steelhead** in possession. (202) Van Duzen River (Humbold Co.). Season: See Eel River 7.50(b)(63) and Section 8.00(a). 2 hatchery trout or hatchery steelhead.** 4 hatchery trout or hatchery steelhead** in possession. (202) Van Duzen River (Humbold Co.). Season: Dec. 1 through Mar. 7, but only on Sat., Sun., Wed., legal holidays and opening and closing days. Only barbless hooks may be used. 2 hatchery trout or hatchery steelhead.** 4 hatchery trout or hatchery trout or hatchery steelhead.** 4 hatchery steelhead.** 4 hatchery trout or hatchery steelhead.** 4 hatchery steelhead.** 4 hatche		section 8.00(b). Usal Creek main			
Only barbless hooks may be used from Nov. 1 through Mar. 31. steelhead** in possession. (20) Ursa or Banadero Creek (Santa Clara Co.). Also see Low-Flow Restrictions, Section 8.00(c)(5). ((A) From Highway 152 Bridge to Uvas Dam. Season: Closed to all fishing all year. (B) From mouth to Highway 152 Bridge. 2 hatchery tout or hatchery steelhead.** Season: Dec. 1 through Mar. 7, but only opening and closing days. Only barbless hooks may be used. 2 hatchery tout or hatchery steelhead.** (20) Yan Duzen River (Humboldt Co.). Season: See Eel River 7.50(b)(63) and Section 8.00(a). 2 hatchery trout or hatchery steelhead.** Season: Dec. 1 through Mar. 7, but only on Sat., Sun, Wed, legal holidays and opening and closing days. Only barbless hooks may be used. 2 hatchery trout or hatchery steelhead.** (A) Walker Creek main stem below Highway 1. Season: Fourth Saturday in May through Mar. 31. Only artificial lures with barbless hooks may be used from Nov. 11 through Mar. 31. 2 hatchery trout or hatchery steelhead.** (20) Walker Creek main stem above Highway 1 and all Walker Creek tributaries. Season: Closed to all fishing all year. (204.5) Walker Creek (Mone Co.) from the Lee Vining Conduit to Rush Creek. Season: Last Saturday in Apr. through Nov. 15. Only artificial lures with barbless hooks may be used. 0 trout (215) Walker Creek Main Stem Ede Nov PisHING ON vartificial lures with barbless hooks may be used. 0 trout 0 trout (25) Walker C	Only artificial lures with barbless hooks may be used from the fourth Saturday in May through	hatchery steelhead.**			
8.00(c)(5). (A) From Highway 152 Bridge to Uvas Dam. Season: Closed to all fishing all year. (B) From mouth to Highway 152 Bridge. Season: Dec. 1 through Mar. 7, but only on Sat., Sun., Wed., legal holidays and opening and closing days. Only barbless hooks may be used. (202) Van Duzen River (Humboldt Co.). Season: Dec. 1 through Mar. 7, but only on Sat., Sun., Wed., legal holidays and opening and closing days. Only barbless hooks may be used. (203) Sum Wed., legal holidays and opening and closing days. Only barbless hooks may be used. (204) Walker Creek and Iributaries (Main Co.). Season: Dec. 1 through Mar. 7, but only on Sat., Sun., Wed., legal holidays and opening and closing days. Only barbless hooks may be used. (204) Walker Creek main stem below Highway 1. Season: Dec. 1 through Mar. 7, but only on Sat., Season: Closed to all fishing all year. (204) Walker Creek main stem below Highway 1. Season: Closed to all fishing all year. (204) Sulker Creek main stem above Highway 1 and all Walker Creek tributaries. Season: Closed to all fishing all year. (204) Sulker Creek (Mano Co.) from Bridgeport Dam to Nevada State Line. Season: Last Saturday in Apr. through Nov. 15. Only artificial lures with barbless hooks may be used. (205) Walker Creek (Mano Co.) From Bridgeport Dam to Nevada State Line. Season: Nor. 16 through the Friday preceding the last Sa	Only barbless hooks may be used from Nov. 1				
Season: Closed to all fishing all year. (B) From mouth to Highway 152 Bridge. Season: Dec. 1 through Mar. 7, but only on Sat., Sun., Wed., legal holidays and opening and closing days. Only barbless hooks may be used. 2 hatchery trout or hatchery steelhead.** 4 hatchery trout or hatchery steelhead** in possession. (202) Yan Duzen River (Humbold Co.). Season: See Eel River 7.50(b)(63) and Section 8.00(a). 2 (203.5) Waddell Creek (Santa Cruz Co.) from mouth to Highway 1 bridge. Also see Low-Flow Restrictions, Section 8.00(c)(3). 2 hatchery trout or hatchery steelhead** 4 hatchery trout or hatchery steelhead** in possession. (204) Walker Creek main stem below Highway 1. 2 hatchery trout or hatchery steelhead.** 4 hatchery trout or hatchery steelhead** in possession. (A) Walker Creek main stem below Highway 1. 2 hatchery trout or hatchery steelhead.** 4 hatchery trout or hatchery steelhead.** 5 hatchery steelhead.** 6 hatchery steelhead.** 6 hatchery steelhead.** 7 hatchery trout or hatchery		ow-Flow Restrictions, Section			
(B) From mouth to Highway 152 Bridge. Season: Dec. 1 through Mar. 7, but only on Sat., Sun., Wed., legal holidays and opening and closing days. Only barbless hooks may be used. 2 hatchery trout or hatchery steelhead.** 4 hatchery trout or hatchery steelhead** in possession. (20) Yan Duzen River (Humboldt Co.). Season: See Eel River 7.50(b)(G3) and Section 8.00(a). 2 hatchery trout or hatchery steelhead** (203) Yan Duzen River (Humboldt Co.). Season: See Eel River 7.50(b)(G3) and Section 8.00(a). 2 hatchery trout or hatchery steelhead** (203, Season: Dec. 1 through Mar. 7, but only on Sat., Sun., Wed., legal holidays and opening and closing days. Only barbless hooks may be used. 2 hatchery trout or hatchery steelhead.** (204) Walker Creek main stem below Highway 1. Season: Fourth Saturday in May through Mar. 31. Only artificial lures with barbless hooks may be used from Nov. 1 through Mar. 31. 2 hatchery trout or hatchery steelhead.** (204.1) Walker Creek main stem above Highway 1 and all Walker Creek tributaries. Season: Closed to all fishing all year. (204.5) Walker Creek (Mono Co.) from Bridgeport Dam to Nevada State Line. Season: Last Saturday in Apr. through Nov. 15. Only artificial lures with barbless hooks may be used. 0 trout (205.5) Walker River, East Fork (Mono Co.) From Bridgeport Dam to Nevada State Line. Season: Nov. 16 through the Friday preceding the last Saturday in Apr. Only artificial lures with barbless hooks may be used. 0 trout (205.5) West Walker River (Mono Co.) From Bridgeport Dam to N	(A) From Highway 152 Bridge to Uvas Dam.				
Season: Dec. 1 through Mar, 7, but only opening and closing days. Only barbless hooks may be used. 2 hatchery trout or hatchery steelhead.** (202) Yan Duzen River (Humbold: Co.). Season: See Eel River 7.50(b)(63) and Section 8.00(a). (203.5) Waddell Creek (Santa Cruz Co.) from mouth to Highway 1 bridge. Also see Low-Flow Restrictions, Section 8.00(x). 2 hatchery trout or hatchery steelhead.** Season: Dec. 1 through Mar. 7, but only on Sat. Sun, Wed., legal holidays and opening and closing days. Only barbless hooks may be used. 2 hatchery trout or hatchery steelhead.** (204) Walker Creek and tributaries (Marin Co.) Also see section 8.00(b). 2 hatchery trout or hatchery steelhead.** (A) Walker Creek main stem below Highway 1. Season: Fourth Saturday in May through Mar. 31. Only artificial lures with barbless hooks may be used from Nov. 1 through Mar. 31. 2 hatchery trout or hatchery steelhead** in possession. (B) Walker Creek (main stem above Highway 1 and all Walker Creek tributaries. Season: Last Saturday in Apr. through Nov. 15. Only artificial lures with barbless hooks may be used. 0 trout (205) Walker River, East Fork (Mono Co.) from Bridgeport Dam to Nevada State Line. Season: Last Saturday in Apr. through Nov. 15. Minimum size limit: 18 inches total length. Only artificial lures with barbless hooks may be used. 0 trout (205) Walker River, Kast Fork (Mono Co.) Form Bridgeport Dam to Nevada State Line. Season: Nov. 16 through the Friday preceding the last Saturday in Apr. Only artificial lures with barbless hooks may be used.	Season: Closed to all fishing all year.				
on Sat., Sun., Wed., legal holidays and opening and closing days. Only barbless hocks may be used.hatchery steelhead.** 4 hatchery trout or hatchery steelhead** in possession.(202) Van Duzen River (Humboldt Co.).Season: See Eel River 7.50(b)(63) and Section S.00(a).2 hatchery trout or hatchery steelhead.** 4 hatchery steelhead.** 4 hatchery trout or hatchery steelhead** in possession.(203.5) Waddell Creek (Santa Cruz Co.) from mouth to Highway 1 bridge. Also see Low-Flow Restrictions, Section 8.00(c)(3).2 hatchery trout or hatchery steelhead.** 4 hatchery steelhead.** 4 hatchery trout or hatchery steelhead*** in possession.(204) Walker Creek main stem below Highway 1.Season: Fourth Saturday in May through Mar. 31. Only artificial lures with barbless hocks may be used from Nov. 1 through Mar. 31.2 hatchery trout or hatchery steelhead.** 4 hatchery trout or hatchery steelhead*** in possession.(B) Walker Creek main stem above Highway 1 and all Walker Creek tributaries. Season: Closed to all fishing all year.2 hatchery trout or hatchery steelhead.** 0 trout(204.5) Walker Creek (Mono Co.) from Hie Lee Vining Conduit to Rush Creek. Season: Last Saturday in Apr. through Nov. 15. Only artificial lures with barbless hooks may be used.0 trout(205.1) Walker River, East Fork (Mono Co.) From Bridgeport Dam to Nevada State Line. Season: Nov. 16 through the Friday preceding the last Saturday in Apr. through Nov. 15. Minimum size limit: 18 inches total length. Only artificial lures with barbless hooks may be used.0 trout(205.1) Walker River (Mono Cou.) From Bridgeport Dam to Nevada State Line. Season: Nov. 16 through the Friday preceding the last Saturday in Apr. Only artificial lur	(B) From mouth to Highway 152 Bridge.				
Season: See Eel River 7.50(b)(63) and Section 8.00(a). (203.5) Waddell Creek (Santa Cruz Co.) from mouth to Highway 1 bridge. Also see Low-Flow Restrictions, Section 8.00(c)(3). Season: Dec. 1 through Mar. 7, but only on Sat. Sun, Wed., legal holidays and opening and closing days. Only barbless hooks may be used. (204) Walker Creek and tributaries (Marin Co.) Also see section 8.00(b). (A) Walker Creek main stem below Highway 1. Season: Fourth Saturday in May through Mar. 31. Only artificial lures with barbless hooks may be used from the fourth Saturday in May through Oct. 31. Only barbless hooks may be used from Nov. 1 through Mar. 31. (B) Walker Creek main stem above Highway 1 and all Walker Creek tributaries. Season: Closed to all fishing all year. (204.5) Walker Creek (Mono Co.) from the Lee Vining Conduit to Rush Creek. Season: Last Saturday in Apr. through Nov. 15. Only artificial lures with barbless hooks may be used. 0 trout (205) Walker River, East Fork (Mono Co.) From Bridgeport Dam to Nevada State Line. Season: Nov. 16 through the Friday preceding the last Saturday in Apr. Only artificial lures with barbless hooks may be used. 0 trout (205) Walker River (Mono Co.) From Bridgeport Dam to Nevada State Line. Season: Nov. 16 through the Friday preceding the last Saturday in Apr. Only artificial lures with barbless hooks may be used. 0 trout (205) Walker River (Mono Co.) If the confluence with the Little Walker River (Hwy. 95 bridge at mile marker 96) downstream (north) to the inlet of Topaz Lake. 0 tr	on Sat., Sun., Wed., legal holidays and opening and closing days. Only barbless hooks may be used.	hatchery steelhead.** 4 hatchery trout or hatchery			
8.00(a). (203.5) Waddell Creek (Santa Cruz Co.) from mouth to Highway 1 bridge. Also see Low-Flow Restrictions, Section 8.00(c)(3). Season: Dec. 1 through Mar. 7, but only on Sat. Sun., Wed., legal holidays and opening and closing days. Only barbless hooks may be used. (204) Walker Creek and tributaries (Marin Co.) Also see section 8.00(b). (A) Walker Creek main stem below Highway 1. Season: Fourth Saturday in May through Mar. 31. Only artificial lures with barbless hooks may be used from the fourth Saturday in May through Oct. 31. Only barbless hooks may be used from Nov. 1 through Mar. 31. (B) Walker Creek main stem above Highway 1 and all Walker Creek tributaries. Season: Closed to all fishing all year. (204.5) Walker Creek (Mono Co.) from the Lee Vining Conduit to Rush Creek. Season: Last Saturday in Apr. through Nov. 15. Only artificial lures with barbless hooks may be used. (205) Walker River, East Fork (Mono Co.) From Bridgeport Dam to Nevada State Line. Season: Nov. 16 through the Friday preceding the last Saturday in Apr. Only artificial lures with barbless hooks may be used. O trout Season: Nov. 16 through the Friday preceding the last Saturday in Apr. Only artificial lures with barbless hooks may be used. O trout (205.1) Walk Walker River (Mono Co.) From Bridgeport Dam to Nevada State Line. Season: Nov. 16 through the Friday preceding the last Saturday in Apr. Only artificial lures with barbless hooks may be used. O trout (205.1) Walker River (Mono Co.) from the confluence with the Little Walker River (Hwy. 395 bridge at mile marker 96) downstream (north) to the inlet of Topaz Lake. Season: Nov. 16 through the Friday preceding the last Saturday in Apr. Only artificial lures with barbless hooks may be used. (206) Walker Creek (Contra Costa Co.). (A) Upstream of the confluence with Grayson Creek. Season: Fourth Saturday in May through					
Restrictions, Section 8.00(c)(3). 2 hatchery trout or hatchery steelhead.** Season: Dec. 1 through Mar. 7, but only on Sat., Sun., Wed., legal holidays and opening and closing days. Only barbless hooks may be used. 2 hatchery trout or hatchery steelhead.** (201) Walker Creek and tributaries (Marin Co.) Also see section 8.00(b). (A) Walker Creek main stem below Highway 1. Season: Fourth Saturday in May through Mar. 31. Only artificial lures with barbless hooks may be used from the fourth Saturday in May through Oct. 31. Only barbless hooks may be used from Nov. 1 through Mar. 31. 2 hatchery trout or hatchery steelhead.** (B) Walker Creek main stem above Highway 1 and all Walker Creek tributaries. Season: Closed to all fishing all year. (204.5) Walker Greek (Mono Co.) from the Lee Vining Conduit to Rush Creek. Season: Closed to all fishing all year. (204.5) Walker River, East Fork (Mono Co.) from Bridgeport Dam to Nevada State Line. Season: Last Saturday in Apr. through Nov. 15. Only artificial lures with barbless hooks may be used. (205) Walker River, East Fork (Mono Co.) From Bridgeport Dam to Nevada State Line. Season: Last Saturday in Apr. through Nov. (206) Walker River (Mono Co.) From Bridgeport Dam to Nevada State Line. Season: Nov. 16 through the Friday preceding the last Saturday in Apr. Only artificial lures with barbless hooks may be used. 0 trout NOTE: BOW AND ARROW FISHING FOR CARP ONLY IS PERMITTED. Season: Nov. 16 through the Friday preceding the last Saturday in April. Only artificial lures with barbless	8.00(a).				
Season: Dec. Introdugn Mar. 7, Duroniy On Sat., Sun., Wed., legal holidays and opening and closing days. Only barbless hooks may be used. hatchery trout or hatchery steelhead.** (204) Walker Creek and tributaries (Marin Co.) Also see section 8.00(b). (A) Walker Creek main stem below Highway 1. Season: Fourth Saturday in May through Mar. 31. Only artificial lures with barbless hooks may be used from the fourth Saturday in May through Oct. 31. Only barbless hooks may be used from Nov. 1 through Mar. 31. 2 hatchery trout or hatchery steelhead.** (B) Walker Creek main stem above Highway 1 and all Walker Creek tributaries. Season: Closed to all fishing all year. (204.5) Walker Creek (Mono Co.) from the Lee Vining Conduit to Rush Creek. Season: Closed to all fishing all year. (204.5) Walker River, East Fork (Mono Co.) From Bridgeport Dam to Nevada State Line. Season: Last Saturday in Apr. through Nov. 15. Only artificial lures with barbless hooks may be used. 0 trout (205) Walker River, East Fork (Mono Co.) From Bridgeport Dam to Nevada State Line. Season: Last Saturday in Apr. through Nov. 15. Minimum size limit: 18 inches total length. Only artificial lures with barbless hooks may be used. NOTE: BOW AND ARROW FISHING FOR CARP ONLY IS PERMITTED. 0 trout Season: Nov. 16 through the Friday preceding the last Saturday in Apr. Only artificial lures with barbless hooks may be used. 0 trout (205) West Walker River (Mono County) from the confluence with the Little Walker River (Hwy. 395 bridge at mile marker 96) downstream (north) to the inlet of Topaz Lake. 2 hat					
(A) Walker Creek main stem below Highway 1. Season: Fourth Saturday in May through Mar. 31. Only artificial lures with barbless hooks may be used from the fourth Saturday in May through Oct. 31. Only barbless hooks may be used from Nov. 1 through Mar. 31. (B) Walker Creek main stem above Highway 1 and all Walker Creek tributaries. Season: Closed to all fishing all year. (204.5) Walker Creek (Mono Co.) from the Lee Vining Conduit to Rush Creek. Season: Last Saturday in Apr. through Nov. 15. Only artificial lures with barbless hooks may be used. (205) Walker River, East Fork (Mono Co.) From Bridgeport Dam to Nevada State Line. Season: Last Saturday in Apr. through Nov. 15. Only artificial lures with barbless hooks may be used. (205) Walker River, East Fork (Mono Co.) From Bridgeport Dam to Nevada State Line. Season: Last Saturday in Apr. through Nov. 15. Only artificial lures with barbless hooks may be used. (205) Walker River, East Fork (Mono Co.) From Bridgeport Dam to Nevada State Line. Season: Nov. 16 through the Friday preceding the last Saturday in Apr. Only artificial lures with barbless hooks may be used. NOTE: BOW AND ARROW FISHING FOR CARP ONLY IS PERMITTED. Season: Nov. 16 through the Friday preceding the last Saturday in April. Only artificial lures with barbless hooks may be used. (205) Walker River (Mono County) from the confluence with the Little Walker River (Hwy. 395 bridge at mile marker 96) downstream (north) to the inlet of Topaz Lake. Season: Nov. 16 through the	Sun., Wed., legal holidays and opening and	hatchery steelhead.** 4 hatchery trout or hatchery			
Season: Fourth Saturday in May through Mar. 31. Only artificial lures with barbless hooks may be used from the fourth Saturday in May through Oct. 31. Only barbless hooks may be used from Nov. 1 through Mar. 31.2 hatchery trout or hatchery steelhead.** 4 hatchery trout or hatchery steelhead** in possession.(B) Walker Creek main stem above Highway 1 and all Walker Creek tributaries. Season: Closed to all fishing all year.2 hatchery trout or hatchery steelhead** in possession.(204.5) Walker Creek (Mono Co.) from the Lee Vining Conduit to Rush Creek.Season: Last Saturday in Apr. through Nov. 15. Only artificial lures with barbless hooks may be used.0 trout(205) Walker River, East Fork (Mono Co.) From Bridgeport Dam to Nevada State Line.Season: Last Saturday in Apr. through Nov. 15. Minimum size limit: 18 inches total length. Only artificial lures with barbless hooks may be used. NOTE: BOW AND ARROW FISHING FOR CARP ONLY IS PERMITTED.1 troutSeason: Nov. 16 through the Friday preceding the last Saturday in Apr. Only artificial lures with barbless hooks may be used.0 trout(205.5) West Walker River (Mono County) from the confluence with the Little Walker River (Hwy. 395 bridge at mile marker 96) downstream (north) to the inlet of Topaz Lake.0 troutSeason: Nov. 16 through the Friday preceding the last Saturday in April. Only artificial lures with barbless hooks may be used.0 trout(206) Walnut Creek (Contra Costa Co.). (A) Upstream of the confluence with Grayson Creek.2 hatchery trout or hatchery steelhead.** 4 hatchery trout or hatchery steelhead.** 4 hatchery trout or hatchery steelhead.** 4 hatchery trout or hatchery steelhead.** 4 hatchery trout or hatchery s	(204) Walker Creek and tributaries (Marin Co.) Also see sec	tion 8.00(b).			
Mar. 31. Only artificial lures with barbless hooks may be used from the fourth Saturday in May through Oct. 31. Only barbless hooks may be used from Nov. 11 brough Mar. 31.2 hatchery steelhead.** 4 hatchery trout or hatchery steelhead** in possession.(B) Walker Creek main stem above Highway 1 and all Walker Creek tributaries. Season: Closed to all fishing all year.3 and all Walker Creek tributaries. Season: Last Saturday in Apr. through Nov. 15. Only artificial lures with barbless hooks may be used.0 trout(205) Walker River, East Fork (Mono Co.) From Bridgeport Dam to Nevada State Line.3 and the complexity of the compl	(A) Walker Creek main stem below Highway 1.				
(B) Walker Creek main stem above Highway 1 and all Walker Creek tributaries. Season: Closed to all fishing all year. (204.5) Walker Creek (Mono Co.) from the Lee Vining Conduit to Rush Creek. Season: Last Saturday in Apr. through Nov. 15. Only artificial lures with barbless hooks may be used. 0 trout (2015) Walker River, East Fork (Mono Co.) From Bridgeport Dam to Nevada State Line. Season: Last Saturday in Apr. through Nov. 15. Minimum size limit: 18 inches total length. Only artificial lures with barbless hooks may be used. NOTE: BOW AND ARROW FISHING FOR CARP ONLY IS PERMITTED. 1 trout Season: Nov. 16 through the Friday preceding the last Saturday in Apr. Only artificial lures with barbless hooks may be used. 0 trout NOTE: BOW AND ARROW FISHING FOR CARP ONLY IS PERMITTED. 0 trout (205.5) West Walker River (Mono County) from the confluence with the Little Walker River (Hwy. 395 bridge at mile marker 96) downstream (north) to the inlet of Topaz Lake. Season: Nov. 16 through the Friday preceding the last Saturday in April. Only artificial lures with barbless hooks may be used. 0 trout (206) Walnut Creek (Contra Costa Co.). (A) Upstream of the confluence with Grayson Creek. 2 hatchery trout or hatchery steelhead.** 4 hatchery trout or hatchery steelhead.** (B) Downstream of the confluence with Grayson Creek. 2 hatchery trout or hatchery steelhead.** 4 hatchery trout or hatchery steelhead.** 4 hatchery trout or hatchery	Mar. 31. Only artificial lures with barbless hooks may be used from the fourth Saturday in May through Oct. 31. Only barbless hooks	hatchery steelhead.** 4 hatchery trout or hatchery			
Season: Closed to all fishing all year. (204.5) Walker Creek (Mono Co.) from the Lee Vining Conduit to Rush Creek. Season: Last Saturday in Apr. through Nov. 15. Only artificial lures with barbless hooks may be used. 0 trout (205) Walker River, East Fork (Mono Co.) From Bridgeport Dam to Nevada State Line. Season: Last Saturday in Apr. through Nov. 15. Minimum size limit: 18 inches total length. Only artificial lures with barbless hooks may be used. NOTE: BOW AND ARROW FISHING FOR CARP ONLY IS PERMITTED. 1 trout Season: Nov. 16 through the Friday preceding the last Saturday in Apr. Only artificial lures with barbless hooks may be used. 0 trout NOTE: BOW AND ARROW FISHING FOR CARP ONLY IS PERMITTED. 0 trout (205.5) West Walker River (Mono County) from the confluence with the Little Walker River (Hwy. 395 bridge at mile marker 96) downstream (north) to the inlet of Topaz Lake. Season: Nov. 16 through the Friday preceding the last Saturday in April. Only artificial lures with barbless hooks may be used. 0 trout (206) Walnut Creek (Contra Costa Co.). (A) Upstream of the confluence with Grayson Creek. 2 hatchery trout or hatchery steelhead.** 4 hatchery trout or hatchery steelhead** in possession. (B) Downstream of the confluence with Grayson Creek. 2 hatchery trout or hatchery steelhead.** 4 hatchery tout or natchery steelhead.** 4 hatchery tout or natchery		d all Walker Creek tributaries.			
Season: Last Saturday in Apr. through Nov. 15. Only artificial lures with barbless hooks may be used. 0 trout (205) Walker River, East Fork (Mono Co.) From Bridgeport Dam to Nevada State Line. Season: Last Saturday in Apr. through Nov. 15. Minimum size limit: 18 inches total length. Only artificial lures with barbless hooks may be used. NOTE: BOW AND ARROW FISHING FOR CARP ONLY IS PERMITTED. 1 trout Season: Nov. 16 through the Friday preceding the last Saturday in Apr. Only artificial lures with barbless hooks may be used. 0 trout NOTE: BOW AND ARROW FISHING FOR CARP ONLY IS PERMITTED. 0 trout (205.5) West Walker River (Mono County) from the confluence with the Little Walker River (Hwy. 395 bridge at mile marker 96) downstream (north) to the inlet of Topaz Lake. 0 trout Season: Nov. 16 through the Friday preceding the last Saturday in April. Only artificial lures with barbless hooks may be used. 0 trout (206) Walnut Creek (Contra Costa Co.). 0 trout 0 trout (A) Upstream of the confluence with Grayson Creek. 2 hatchery trout or hatchery steelhead.** 4 hatchery trout or hatchery steelhead** in possession. (B) Downstream of the confluence with Grayson Creek. 2 hatchery trout or hatchery steelhead.** 4 hatchery trout or hatchery steelhead.** 4 hatchery trout or hatchery steelhead.** 4 hatchery trout or hatchery		it to Rush Creek.			
Season: Last Saturday in Apr. through Nov. 15. Minimum size limit: 18 inches total length. Only artificial lures with barbless hooks may be used. NOTE: BOW AND ARROW FISHING FOR CARP ONLY IS PERMITTED. Season: Nov. 16 through the Friday preceding the last Saturday in Apr. Only artificial lures with barbless hooks may be used. NOTE: BOW AND ARROW FISHING FOR CARP ONLY IS PERMITTED. (205.5) West Walker River (Mono County) from the confluence with the Little Walker River (Hwy. 395 bridge at mile marker 96) downstream (north) to the inlet of Topaz Lake. Season: Nov. 16 through the Friday preceding the last Saturday in April. Only artificial lures with barbless with barbless hooks may be used. (205.5) West Walker River (Mono County) from the confluence with the Little Walker River (Hwy. 395 bridge at mile marker 96) downstream (north) to the inlet of Topaz Lake. Season: Nov. 16 through the Friday preceding the last Saturday in April. Only artificial lures with barbless hooks may be used. 0 trout (206) Walnut Creek (Contra Costa Co.). (A) Upstream of the confluence with Grayson Creek. 2 hatchery trout or hatchery steelhead.** 4 hatchery steelhead.**	Only artificial lures with barbless hooks may	0 trout			
15. Minimum size limit: 18 inches total length. Only artificial lures with barbless hooks may be used. NOTE: BOW AND ARROW FISHING FOR CARP ONLY IS PERMITTED. 1 trout Season: Nov. 16 through the Friday preceding the last Saturday in Apr. Only artificial lures with barbless hooks may be used. 0 trout NOTE: BOW AND ARROW FISHING FOR CARP ONLY IS PERMITTED. 0 trout (205.5) West Walker River (Mono County) from the confluence with the Little Walker River (Hwy. 395 bridge at mile marker 96) downstream (north) to the inlet of Topaz Lake. 0 trout Season: Nov. 16 through the Friday preceding the last Saturday in April. Only artificial lures with barbless hooks may be used. 0 trout (205.5) West Walker River (Mono County) from the confluence with the Little Walker River (Hwy. 395 bridge at mile marker 96) downstream (north) to the inlet of Topaz Lake. 0 trout Season: Nov. 16 through the Friday preceding the last Saturday in April. Only artificial lures with barbless hooks may be used. 0 trout (206) Walnut Creek (Contra Costa Co.). (A) Upstream of the confluence with Grayson Creek. 2 hatchery trout or hatchery steelhead.** 4 hatchery trout or hatchery steelhead** in possession. (B) Downstream of the confluence with Grayson Creek. 2 hatchery trout or hatchery steelhead.** 4 hatchery steelhead.** 4 hatchery trout or hatchery steelhead.** 4 hatchery trout or hatchery	(205) Walker River, East Fork (Mono Co.) From Bridgeport D	am to Nevada State Line.			
the last Saturday in Apr. Only artificial lures with barbless hooks may be used. 0 trout NOTE: BOW AND ARROW FISHING FOR CARP ONLY IS PERMITTED. 0 trout (205.5) West Walker River (Mono County) from the confluence with the Little Walker River (Hwy. 395 bridge at mile marker 96) downstream (north) to the inlet of Topaz Lake. 0 trout Season: Nov. 16 through the Friday preceding the last Saturday in April. Only artificial lures with barbless hooks may be used. 0 trout (206) Walnut Creek (Contra Costa Co.). (A) Upstream of the confluence with Grayson Creek. 2 hatchery trout or hatchery steelhead.** Season: Fourth Saturday in May through Mar. 31. Only artificial lures with barbless hooks may be used. 2 hatchery trout or hatchery steelhead.** (B) Downstream of the confluence with Grayson Creek. 2 hatchery trout or hatchery steelhead.** Season: All year. 4 hatchery trout or hatchery steelhead.**	15. Minimum size limit: 18 inches total length. Only artificial lures with barbless hooks may be used. NOTE: BOW AND ARROW FISHING	1 trout			
(205.5) West Walker River (Mono County) from the confluence with the Little Walker River (Hwy. 395 bridge at mile marker 96) downstream (north) to the inlet of Topaz Lake. Season: Nov. 16 through the Friday preceding the last Saturday in April. Only artificial lures with barbless hooks may be used. 0 trout (206) Walnut Creek (Contra Costa Co.). (A) Upstream of the confluence with Grayson Creek. 2 hatchery trout or hatchery steelhead.** Season: Fourth Saturday in May through Mar. 31. Only artificial lures with barbless hooks may be used. 2 hatchery trout or hatchery steelhead.** (B) Downstream of the confluence with Grayson Creek. 2 hatchery trout or hatchery steelhead.** Season: All year. 2 hatchery trout or hatchery trout or hatchery trout or hatchery trout or hatchery steelhead.**	the last Saturday in Apr. Only artificial lures with barbless hooks may be used.	0 trout			
Season: Nov. 16 through the Friday preceding the last Saturday in April. Only artificial lures with barbless hooks may be used. 0 trout (206) Walnut Creek (Contra Costa Co.). (A) Upstream of the confluence with Grayson Creek. 2 hatchery trout or hatchery steelhead.** Season: Fourth Saturday in May through Mar. 31. Only artificial lures with barbless hooks may be used. 2 hatchery trout or hatchery steelhead.** (B) Downstream of the confluence with Grayson Creek. 2 hatchery trout or hatchery steelhead** in possession. (B) Downstream of the confluence with Grayson Creek. 2 hatchery trout or hatchery steelhead.** Season: All year. 4 hatchery trout or hatchery trout or hatchery	(205.5) West Walker River (Mono County) from the confluen	ce with the Little Walker River (Hwy.			
with barbless hooks may be used. (206) Walnut Creek (Contra Costa Co.). (A) Upstream of the confluence with Grayson Creek. Season: Fourth Saturday in May through Mar. 31. Only artificial lures with barbless hooks may be used. 2 hatchery trout or hatchery steelhead.** (B) Downstream of the confluence with Grayson Creek. 2 hatchery trout or hatchery steelhead** in possession. (B) Downstream of the confluence with Grayson Creek. 2 hatchery trout or hatchery steelhead.** Season: All year. 4 hatchery trout or hatchery steelhead.**	Season: Nov. 16 through the Friday preceding				
 (A) Upstream of the confluence with Grayson Creek. Season: Fourth Saturday in May through Mar. 31. Only artificial lures with barbless hooks may be used. (B) Downstream of the confluence with Grayson Creek. 2 hatchery trout or hatchery steelhead** in possession. (B) Downstream of the confluence with Grayson Creek. 2 hatchery trout or hatchery steelhead.** 4 hatchery trout or hatchery trout or hatchery trout or hatchery trout or hatchery trout or hatchery trout or hatchery 	with barbless hooks may be used.				
Season: All year. Season: All year.	(A) Upstream of the confluence with Grayson Creek.				
2 hatchery trout or hatchery steelhead.** 4 hatchery trout or hatchery	Mar. 31. Only artificial lures with barbless	hatchery steelhead.** 4 hatchery trout or hatchery			
Season: All year. hatchery steelhead.** 4 hatchery trout or hatchery	(B) Downstream of the confluence with Grayson				
	Season: All year.	hatchery steelhead.**			

AREA OR BODY OF WATER, OPEN SEASON, And special reglations	DAILY BAG AND Possession limit	AREA OR BODY OF WATER, OPEN SEASON, And special reglations	DAILY BAG AND Possession limit
(206.5) Whiskey Creek (Mono Co.).		(211) Yuba River, North Fork (Sierra and Yuba cos.)	
(A) Whiskey Creek downstream from Crowley La	ke Drive (old Highway 395).	(A) From the western boundary of Sierra City to th	ne confluence with Ladies
Season: Last Saturday in Apr. through the Friday preceding Memorial Day and Oct.		Canyon Creek. Season: Last Saturday in Apr. through Nov.	
1 through Nov. 15. Minimum size limit: 18 inches total length. Only artificial lures with barbless hooks may be used.	2 trout	15. Only artificial lures with barbless hooks may be used.	2 trout
Season: Saturday preceding Memorial Day through Sept. 30.	5 trout per day. 10 trout in possession.	Season: Nov. 16 through the Friday preceding the last Saturday in Apr. Only artificial lures with barbless hooks may be used.	0 trout
(B) Whiskey Creek upstream from Crowley Lake	Drive.	(B) From Ladies Canyon Creek downstream to Ne	ew Bullards Bar Reservoir.
Season: Last Saturday in Apr. through	5 trout per day. 10 trout in	Season: Last Saturday in Apr. through Nov. 15.	5 trout
Nov. 15. (207) Wildcat Creek and tributaries (Contra Costa Co.).	possession.	Season: Nov. 16 through the Friday preceding the last Saturday in Apr. Only artificial lures	0 trout
Season: Closed to all fishing all year.		with barbless hooks may be used.	
(208) Willow Creek and tributaries (tributary to Goose Lake,	Modoc Co.)	(212) Yuba River, from mouth to Englebright Dam (Yuba and N	levada cos.)
Season: Saturday preceding Memorial Day		(A) From mouth to Highway 20 bridge.	
through Nov. 15. Only artificial lures with barbless hooks may be used.	0 trout	Season: All year. Only artificial lures with	2 hatchery trout or hatchery steelhead.**
(208.5) Wolf Creek and tributaries (tributary to West Walker	^r River) (Mono Co.).		4 hatchery trout or hatchery
Season: August 1 through November 15. Only	0 trout		steelhead** in possession.
artificial flies with barbless hooks may be used.		(B) From Highway 20 bridge to Englebright Dam.	
208.6) Wolf Creek Lake (tributary to Wolf Creek) (Mono Cou	nty)	Season: Dec. 1 through Aug. 31. Only artificial	2 hatchery trout or hatchery steelhead.**
Season: Closed to all fishing all year.			4 hatchery trout or hatchery
(209) Yellow Creek (Plumas Co.) from Big Springs downstrea Humbug Meadow.	Im to the marker at the lower end of	* Wild Chinook salmon are those not showing a l	steelhead** in possession.
Season: Last Saturday in Apr. through Nov. 15.		not showing a healed left ventral fin clip.	nealeu aulpose illi clip allu
Maximum size limit: 10 inches total length. Only	2 trout	** Hatchery trout or steelhead in anadromous wa	
	artificial lures with barbless hooks may be used. 10) Yuba River, Middle Fork (Nevada and Sierra cos.) from Jackson Meadows Dam		
downstream to Milton Lake.	Jackson Weauows Dam	on Meadows Dam provided, all other trout and steelhead must be immediately released. Wild trout or steelhead are those not showing a healed adipose fin clip	
Season: See Milton Lake 7.50(b)(120).		(adipose fin is present).	

ATTENTION ANGLERS!

Catch and Release Zero Limit Waters

In waters where the bag limit for trout is zero, fish for which the bag limit is zero must be released unharmed, and should not be removed from the water.

Angling Regulations in National Parks

Angling regulations in national parks may be more restrictive than State regulations. Anglers should check with the National Park Service to determine if seasons or bag limits differ from State regulations.


Coho Alert

Coho (silver) salmon may not be taken in any of the waters of the state, except in Lake Oroville, the Oroville-Thermalito Complex (Diversion Pool, Forebay, and Afterbay) and the Feather River from the Diversion Pool Dam to the Fish Barrier Dam. Incidentally hooked coho (silver) salmon, from all other waters must be immediately released unharmed to the waters where they are hooked.

Steelhead Anglers!

All wild steelhead caught must be released unharmed. Wild steelhead are identified by having an intact adipose fin.

Hatchery steelhead may be kept in selected waters. Hatchery steelhead are identified by a missing adipose fin and a healed scar in the location of the missing fin.



SUPPLEMENTAL REGULATIONS 43

ARTICLE 4. SUPPLEMENTAL REGULATIONS

8.00 . Low-Flow Restrictions.

(a) Eel River, Mad River, Mattole River, Redwood Creek, Smith River and Van Duzen River. Stream closures: Special Low Flow Conditions.

From September 1 for the Mad River only and October 1 for all other streams through January 31, any of the stream reaches listed in subsection (1) through (7) below shall be closed to all angling on Tuesday and Wednesday when the department determines that the flow on the previous Monday at any of the designated gauging stations is less than the minimum flows set forth in subsections (1) through (7); any of the stream reaches listed in subsections (1) through (7) below shall be closed to all angling on Thursday and Friday when the department determines that the flow on the previous Wednesday at any of the designated gauging stations is less than the minimum flows set forth in subsections (1) though (7); any of the stream reaches listed in subsections (1) through (7) below shall be closed to all angling from Saturday through Monday when the department determines that the flow on the previous Friday at any of the designated gauging stations is less than the minimum flows set forth in subsections (1) through (7). Notwithstanding this provision, the department may close or keep a stream reach closed to fishing when the minimum flow is exceeded on the scheduled flow determination day if the department is reasonably assured that the stream flow is likely to decrease below the minimum flow as specified in subsections (a)(1)-(7) of Section 8.00 before or on the next flow-determination date. In addition, the department may reopen a stream at any time during a closed period if the minimum flow as specified in subsections (a)(1)-(7) of Section 8.00 is exceeded and the department is reasonably assured that it will remain above the minimum flow until the next scheduled Monday, Wednesday, or Friday flow determination. The department shall make information available to the public by a telephone recorded message updated, as necessary, no later than 1:00 p.m. each Monday, Wednesday, and Friday as to whether any stream will be open or closed to fishing. It shall be the responsibility of the angler to use the telephone number designated in the sport fishing regulations booklet to obtain information on the status of any stream.

- The main stem Eel River from the paved junction of Fulmor Road with the Eel River to the South Fork Eel River. Minimum Flow: 350 cfs at the gauging station near Scotia.
- (2) The South Fork of the Eel River downstream from Rattlesnake Creek and the

Middle Fork Eel River downstream from the Bar Creek.

Minimum Flow: 340 cfs at the gauging station at Miranda.

(3) Van Duzen River: The main stem Van Duzen River from its junction with the Eel River to the end of Golden Gate Drive near Bridgeville (approximately 4,000 feet upstream from the Little Golden Gate Bridge).

Minimum Flow: 150 cfs at the gauging station near Grizzly Creek Redwood State Park.

- (4) Mad River: The main stem Mad River from the Hammond Trail Railroad Trestle to Cowan Creek. Minimum Flow: 200 cfs at the gauging station at the Highway 299 bridge.
- (5) Mattole River: The main stem of the Mattole River from the mouth to Honeydew Creek.

Minimum Flow: 320 cfs at the gauging station at Petrolia.

- (6) Redwood Creek: The main stem of Redwood Creek from the mouth to its confluence with Bond Creek. Minimum Flow: 300 cfs at the gauging station near the Highway 101 bridge.
- (7) Smith River: The main stem Smith River from the mouth of Rowdy Creek to the mouth of Patrick Creek (tributary of the Middle Fork Smith River); the South Fork Smith River from the mouth upstream approximately 1000 feet to the County Road (George Tyron) bridge and Craigs Creek to its confluence with Jones Creek; and the North Fork Smith River from the mouth to its confluence with Stony Creek. Minimum Flow: 600 cfs at the Jedediah Smith Redwoods State Park gauging station.

The number to call for information is (707) 822-3164.

(b) Mendocino, Sonoma, and Marin County coastal streams: Stream Closures: Special Low Flow Conditions.

From October 1 through March 31 as follows:

Any of the stream reaches listed in subsections (1) through (4) below shall be closed to all angling on Tuesday and Wednesday when the department determines that the flow on the previous Monday at the applicable designated gauging stations is less than the minimum flows set forth in subsections (1) through (4).

Any of the stream reaches listed in subsections (1) through (4) below shall be closed to all angling on Thursday and Friday when the department determines that the flow on the previous Wednesday at the applicable designated gauging stations is less than the minimum flows set forth in subsections (1) though (4).

Any of the stream reaches listed in subsections (1) through (4) below shall be closed to all angling from Saturday through Monday when the department determines that the flow on the previous Friday at the applicable designated gauging stations is less than the minimum flows set forth in subsections (1) through (4).

Notwithstanding this provision, the department may close or keep a stream reach closed to fishing when the minimum flow is exceeded on the scheduled flow determination day if the department is reasonably assured that the stream flow is likely to decrease below the minimum flow as specified in the corresponding subsections (b)(1) through (4) before or on the next flow-determination date.

In addition, the department may reopen a stream at any time during a closed period if the minimum flow as specified in the corresponding subsections (b)(1) through (4) is exceeded and the department is reasonably assured that it will remain above the minimum flow until the next scheduled Monday, Wednesday, or Friday flow determination.

The department shall make information available to the public by a telephone recorded message updated, as necessary, no later than 1:00 p.m. each Monday, Wednesday, and Friday as to whether any stream will be open or closed to fishing. It shall be the responsibility of the angler to use the telephone number designated in the sport fishing regulations booklet to obtain information on the status of any stream.

The number to call for information is (707) 822-3164 for Mendocino County and (707) 944-5533 for Sonoma, Marin, and Napa counties.

- All streams tributary to the Pacific Ocean (and its bays) in Mendocino County, except for the Russian and Gualala rivers. Minimum Flow: 200 cfs at the USGS gauging station on the main stem Navarro River near Navarro, CA.
- (2) All streams tributary to the Pacific Ocean (and its bays) in Sonoma and Marin counties, except for the Russian River. Minimum Flow: 150 cfs at the gauging station on the South Fork Gualala River near Sea Ranch (Sonoma County).
- (3) Russian River main stem below the confluence of the East Branch Russian River (Mendocino and Sonoma counties), Laguna de Santa Rosa, and Santa Rosa Creek.

Minimum Flow: 300 cfs at the gauging station located on the main stem Russian River near Guerneville (Sonoma County).

(4) The Napa River (Napa County) between Trancas Avenue in Napa and Oakville Cross Bridge near Yountville.

Minimum Flow: 15 cfs at the gauging station at the Oak Knoll Bridge on the main stem Napa River.

(c) South Central Coast Streams - Special Low Flow Closures:

During December 1 through March 7 the following streams (subsections (1) through (7)) will be closed to fishing when the department determines that stream flows are inadequate to provide fish passage for migrating steelhead trout and salmon. Closed streams will be reopened when the department determines flows are adequate for fish passage.

- Upper Penitencia Ck. (Santa Clara Co.) and Lower Coyote Ck. below its confluence with Upper Penitencia Ck (U.S.G.S. gauging station on lower Coyote Ck. above St. Highway 237 in Milpitas).
- (2) Pescadero Creek and all anadromous reaches of San Mateo Co. coastal streams normally open for fishing, from Elliot Ck. through Milagro Ck., shall be closed to all fishing when the department deter-

mines that the Pescadero Ck. flows are impeding fish passage. (U.S.G.S. gauging station is on Pescadero Ck.)

- (3) The San Lorenzo River and all its tributaries, as well as all anadromous reaches of coastal streams normally open for fishing in Santa Cruz Co. from the San Lorenzo R. on North through Wadell Ck., shall be closed to all fishing when the department determines that the San Lorenzo flows are impeding fish passage. (U.S.G.S. gauging station in Henry Cowell Redwood State Park).
- (4) Aptos and Soquel Creeks (Santa Cruz Co.) shall be closed to all fishing when the department determines that the Soquel Ck. flows are impeding fish passage. (U. S. G. S. gauging station on Soquel Ck.).





- (5) The Pajaro River and Uvas, Llagas, and Corralitos Creeks, (Santa Cruz, Monterey, & Santa Clara Co.) shall be closed to all fishing when the department determines that the Pajaro River flows are impeding fish passage. (U.S.G.S. gauging station on the lower Pajaro River).
- (6) The main stem of the Salinas River (Monterey Co.), below its confluence with the Arroyo Seco River shall be closed to all fishing when the department determines that the flows are impeding fish passage (U.S.G.S. Spreckels gauging station on the Salinas R.).
- (7) The Arroyo Seco River (Monterey Co.) shall be closed to all fishing when the department determines that the flows are impeding fish passage. (Flows to be evaluated at U.S.G.S. Spreckels gauging station on the Salinas R. and the U.S.G.S. gauging station near Geenfield on the Arroyo Seco R.).
- (8) The Carmel River main stem, and the adjacent waters of San Jose, Gibson, Malpaso, Soberanes creeks that are West of Highway 1 (Monterey Co.), shall be closed to all fishing when the department determines that the flow at the U.S.G.S. gauging station near Carmel is less than 80 cfs.
- (9) The Big Sur River main stem west of the Highway 1 bridge, all of Limekiln Ck and its tributaries, and the anadromous portions of all other Big Sur Coast streams west of Highway 1 in Monterey Co., from Granite Ck. south to Salmon Ck., shall be closed to all fishing when the department determines that the flow at the U.S.G.S. gauging station on the Big Sur River is less than 40 cfs.

The stream flow gauges referred to above in subsections (8) and (9) will be checked on Tuesday and Friday of each week. The decision as to whether these rivers will be open or closed to fishing will take place only on Tuesday and Friday of each week. In the event that river flow differs later in the week, the fishing status for each specific river will not change until the day following the next scheduled reading. It shall be the responsibility of the angler to use the telephone number designated in the sport fishing regulations booklet to obtain information on the status of any of the rivers or creeks listed above in subsections (1) through (9). The number to call for information is (831) 649-2886.

8.10. Youth Fishing Derby, Susan River (Lassen County).

The Susan River, from the second railroad tunnel (the westernmost) on the Biz Johnson Trail downstream to the Riverside bridge in the City of Susanville, is open to fishing on the Saturday preceding the last Saturday in April, only to persons under 16 years of age who are registered for the fishing Derby sponsored by the Lassen County Sportsmen's Club.

FISH CONSUMPTION

SAFE EATING GUIDELINES

OEHHA gives special guidelines for women ages 18-45 and children 1-17 years because children and fetuses are more sensitive to chemicals. Women 46 years and over and men 18 years and older have less risk and can safely eat more fish, as shown below.

The consumption guidelines in the tables below are based on the chemicals noted in each table. Fish consumption recommendations in the following tables are provided as the number of servings per week. A serving is about the size and thickness of your hand. Give children smaller servings.

The consumption guidelines that follow for each species and area assume that no other fish are being eaten in the same week.

The following safe eating guidelines are for freshwater and anadromous waters only.

OEHHA's guidelines for marine waters can be found in the California Department of Fish and Wildlife Ocean Sport Fishing Regulations at *www.wildlife.ca.gov/Regulations*.

If you do not see the water body where you fish in the following tables. Please visit the OEHHA website at www.oehha.ca.gov/fish for additional water bodies.

FISH ARE NUTRITIOUS AND GOOD FOR YOU TO EAT

Fish are an excellent source of protein and beneficial fats, and are recommended as part of a healthy, balanced diet. It is important, however, to choose the fish you eat wisely.

The Office of Environmental Health Hazard Assessment (OEHHA) provides the guidelines below. For more information, visit the OEHHA website at *www.oehha.ca.gov/fish* or call (916) 324-7572.

The U.S. Food and Drug Administration (FDA) and the U.S. Environmental Protection Agency (EPA) issued a joint Federal Advisory for Mercury in Fish for fish you buy at stores at stores and restaurants. The federal advisory can be found at *http://www.fda.gov/food/resourcesforyou/consumers/ucm110591.htm*.

FISH PREPARATION AND CONSUMPTION

- Eat only the fillet portions of fish and the meat of crabs. Cook the fish thoroughly and allow juice to drain away. Do not eat the guts or internal organs because chemicals usually concentrate in these parts. Also, avoid frequent consumption of any reproductive parts such as eggs or roe. If you make stews or chowders, use fillet parts.
- Many chemicals are stored in the fat. When advisories are based on PCBs or pesticides (DDTs or dieldrin), skin the fish, when possible, do not eat the skin, and trim any visible fat to reduce the levels of these chemicals. Removing fat will not reduce mercury levels.

PROTECT OUR RIVERS, PRESERVE OUR FISH

Rock Snot (Didymo) is an invasive freshwater alga that smothers streambeds and decreases fishing opportunities. Rock Snot clings to fishing gear, waders, boots, and boats.

Always CLEAN, DRAIN, & DRY.

Clean gear thoroughly before leaving every waterbody. Freeze gear a minimum of eight hours at 26° F OR dry completely and wait an additional 24 hours prior to the next use. For more information on invasive species visit *wildlife.ca.gov/Conservation/Invasives*



STATEWIDE ADVICE FOR EATING FISH FROM LAKES AND RESERVOIRS WITHOUT SITE-SPECIFIC ADVICE

	SERVINGS PER WEEK	
SPECIES	WOMEN AGES 18-45 AND Children 1-17 years	WOMEN 46 YEARS AND Older and men 18 Years and older
Non-Anadromous Fish**		
ADVICE BASED ON MERCURY		
Black bass, carp, or brown trout over 16 inches or	0	1
Bullhead, catfish, bluegill or other sunfish, or brown trout 16 inches or less or	1	2
Rainbow trout	2	6

	SERVINGS PER WEEK	
SPECIES	WOMEN AGES 18-45 AND Children 1-17 years	WOMEN 46 YEARS AND Older and men 18 Years and older
Anadromous Fish**	Advise based on mercury or PCBs	
ADVICE BASED ON MERCURY OR PCBs		
White sturgeon or	0	1
Striped bass or	0	2
Chinook (king) salmon or steelhead trout* or	2	7
American shad	3	7
This advise does not apply to these fish when sought in lakes or		

This advice does not apply to these fish when caught in lakes or reservoirs.

* Note: It is only legal to keep hatchery fish and only in select waters.

** Anadromous fish migrate between ocean and fresh waters.

SAFE EATING GUIDELINES FOR SPECIFIC WATER BODIES

	SERVINGS PER WEEK		
SPECIES	WOMEN AGES 18-45 AND Children 1-17 years	WOMEN 46 YEARS AND Older and men 18 Years and older	
Alamo River (Imperial County)			
ADVICE BASED ON M	IERCURY DDTs, PCBs, OR SEI	3	
Carp or tilapia	3	3	
American River, Lower (Sacramer	nto County)		
	SED ON MERCURY OR PCBs		
Black bass or pikemin- now or	0	1	
Striped bass or	0	2	
Sucker, white catfish, or redear or other sunfish or	1	2	
Chinook king salmon or steelhead trout* or	2	7	
American shad	3	7	
*Note: It is only legal to keep ha	atchery fish and only in a	select waters.	
Anderson Reservoir (Santa Clara (County) SED ON MERCURY OR PCBs		
Black bass or		1	
Carp or crappie	1	2	
Bear Creek (Colusa County)			
Because of elevated levels of mercury, no one should eat any fish or shellfish from Bear Creek			
Black Butte Reservoir (Glenn and	Tehama Counties)		
	E BASED ON MERCURY		
Black bass or channel catfish	0	1	
Bon Tempe Reservoir (Marin Cour	ity) E BASED ON MERCURY		
Black bass	0	1	
Cache Creek (Lake, Yolo, and Colu	usa Counties)		
	E BASED ON MERCURY		
Crappie, black bass, pikeminnow	0	1	
Bluegill or other sunfish, carp, catfish, hardhead, or sucker or	1	2	
Mosquitofish	2	7	
Camanche Reservoir (Amador, Ca Advice	laveras, and San Joaquin BASED ON MERCURY	Counties)	
Black bass	0	1	
Catfish, carp, or hardhead	1	2	
Sunfish	1	3	
Camp Far West (Yuba, Nevada and Advice	d Placer Counties) E based on mercury		
Black bass or catfish or	0	1	
Bluegill or other sunfish	1	3	

ILU		
	SERVINGS PER WEEK	
SPECIES	WOMEN AGES 18-45 AND Children 1-17 years	WOMEN 46 YEARS AND Older and men 18 Years and older
Clear Lake (Lake County)	•	
ADVICE Black bass or	E BASED ON MERCURY	1
Blackfish, bluegill or other	0	
sunfish, bullhead, carp, catfish, crappie, crayfish, hitch, mosquitofish, or prickly sculpin or	1	3
Inland silverside or thread- fin shad or	3	7
Clams or mussels	7	7
Cosumnes River, Lower, and Near		Sacramento County)
ADVICE B	ASED ON MERCURY PCBs	0
Black bass, catfish, or white sturgeon or	0	1
Striped bass or	0	2
Carp, crayfish, redear or other sunfish, or sucker or	1	2
Chinook king salmon or steelhead trout* or	2	7
American shad or	3	7
Clams	7	7
*Note: It is only legal to keep ha	atchery fish and only in a	select waters.
Del Valle Reservoir (Alameda County)		
	SED ON MERCURY OR PCBs	
Black bass or	0	1
Channel catfish or	1	2
Bluegill or other sunfish	1	3
Delta, Central and South including Stockton to Pittsburg and all other Sacramento River)		
	SED ON MERCURY OR PCBs	
White sturgeon or	0	1
Striped bass or	0	2
Black bass or sucker or	1	2
Carp or crappie or	1	2
Catfish or	2	5
Crayfish or	2	5
Bluegill or other sunfish, Chinook king salmon, or steelhead trout* or	2	7
American shad or	2	7
Clams	7	7
*Note: It is only legal to keep hatchery fish and only in select waters. No one should eat any fish or shellfish from the Port of Stockton		
Donner Lake (Nevada County)		

Donner Lake (Nevada County)		
ADVICE BASED ON MERCURY OR PCBs		
Brown trout or lake trout or	1	1
Kokanee or	2	2
Rainbow trout	4	7

SAFE EATING GUIDELINES FOR SPECIFIC WATER BODIES (CONT.)

	SERVINGS PER WEEK	
SPECIES	WOMEN AGES 18-45 AND Children 1-17 years	WOMEN 46 YEARS AND Older and men 18 Years and older
East Park Reservoir (Colusa Coun		
	BASED ON MERCURY	
Black bass or	1	2
Channel catfish, carp, or goldfish or	1	3
Bluegill or other sunfish	3	7
Englebright Lake (Yuba and Nevad	la County)	
ADVICE	BASED ON MERCURY	
Black bass or	0	1
Bluegill or other sunfish or	1	2
Trout	2	7
Feather River, Lower (Butte, Yuba	and Sutter Counties)	
ADVICE BAS	ED ON MERCURY OR PCBs	
Black bass, catfish, pikeminnow, or white sturgeon or	0	1
Striped bass or	0	2
Carp, hardhead, or sucker or	1	2
Redear or other sunfish or	1	3
Chinook king salmon or steelhead trout* or	2	7
American shad	3	7

*Note: It is only legal to keep hatchery fish and only in select waters.

Feather River, Upper (Butte and Plumas Counties)			
	BASED ON MERCURY		
Pikeminnow or	0	1	
Black bass or	1	2	
Rainbow, brook, or brown trout	3	7	
Folsom Lake (Sacramento County)		
ADVICE	BASED ON MERCURY		
Catfish, black bass, Chinook (king) salmon, or trout over 16 inches or	0	1	
Trout 16 inches or less or bluegill or other sunfish	2	5	
French Meadows Reservoir (Placer County)			
ADVICE BASED ON MERCURY			
Brown trout or	1	3	
Crayfish species or	2	7	
Rainbow trout	3	7	
Grasslands (Merced County)			

Follow the advice for the San Joaquin River from Friant Dam to the Port of Stockton.

Guadalupe Reservoir, Calero Reservoir, Almaden Reservoir, Guadalupe River, Guadalupe Creek, Alamitos Creek, and the Associated Percolation Ponds Along the River and Creeks (Santa Clara County)

Because of elevated levels of mercury, no one should eat any fish or shellfish from these water bodies.

	SERVINGS PER WEEK	
SPECIES	WOMEN AGES 18-45 AND Children 1-17 years	WOMEN 46 YEARS AND Older and men 18 Years and older
Hell Hole Reservoir (Placer Count		
Brown trout over 16 inches or	BASED ON MERCURY	0
Lake trout or	0	1
Crayfish species or	1	2
Brown trout 16 inches or	1	3
less or kokanee salmon		3
Lafayette Reservoir (Contra Costa ADVICE BAS	ED ON MERCURY OR PCBs	
Goldfish or	0	1
Black bass or	1	2
Crappie	4	7
Lake Berryessa (Napa County)		
ADVICE Black bass, catfish, or	BASED ON MERCURY	
Chinook (king) salmon or	0	1
Rainbow Trout	1	3
Lake Chabot (Alameda County)	ED ON MERCURY OR PCBs	
ADVICE BAS	O ON MERCURY OR PCBs	0
Black bass or	0	1
Channel catfish or	1	1
Redear or other sunfish	2	4
Lake Combie (Placer and Nevada (Counties)	
	BASED ON MERCURY	
Black bass or sucker	0	1
Lake Evans (Riverside County)	ADVICE BASED ON PCBs	
Catfish	0	0
Lake Gregory (San Bernardino Co		
ADVICE Black bass or	BASED ON MERCURY	2
Crappie or	1	3
Tule perch or	2	5
Bullhead or	6	7
Carp	7	7
Lake Herman (Solano County)		
ADVICE	BASED ON MERCURY	
Black bass	0	1
Lake McClure (Mariposa County) Advice	BASED ON MERCURY	
Largemouth or spotted bass, channel catfish, or Chinook (king) salmon or	0	1
Bluegill or	1	3
Carp or kokanee or	2	4
Rainbow trout	2	7
Lake McSwain (Mariposa County)		
ADVICE	BASED ON MERCURY	
Largemouth or spotted bass or	0	1
Sucker or	1	3
Rainbow trout	2	7

SAFE EATING GUIDELINES FOR SPECIFIC WATER BODIES (CONT.)

	SERVINGS PER WEEK	
	WOMEN AGES 18-45 AND	WOMEN 46 YEARS AND
SPECIES	CHILDREN 1-17 YEARS	OLDER AND MEN 18 Years and older
Lake Mendocino (Mendocino Cou		-
Black bass or striped bass or	E BASED ON MERCURY	1
Bedear or other sunfish	1	2
Lake Nacimiento (San Luis Obispo		2
	E BASED ON MERCURY	
Black bass, carp, crappie, channel catfish, or white bass or	0	1
Bluegill or other sunfish or Sacramento sucker	1	2
Lake Natoma (Sacramento County		
Catfish	E BASED ON MERCURY	0
Black bass, Chinook	0	U
(king) salmon, or trout over 16 inches or	0	1
Trout 16 inches or less or bluegill or other sunfish or	2	5
Lake Oroville (Butte County)		
	SED ON MERCURY OR PCBs	
Black bass, channel cat- fish, or white catfish or	0	1
Carp or Coho salmon or	1	2
Bluegill or green sunfish	2	5
Lake Pillsbury (Lake County)	E BASED ON MERCURY	
Black bass or pikeminnow	0	0
Green or other sunfish or	0	1
Rainbow trout	1	3
Lake Piru (Ventura County)		
	E BASED ON MERCURY	
Black bass	0	1
Sunfish	2	7
Brown bullhead Lake Sonoma (Sonoma County)	2	7
	E BASED ON MERCURY	
Black bass or	0	1
Redear or other sunfish or crappie	1	2
Lewiston Lake, Carrville Pond, an TROUT (Trinity County)	Id Trinity River upstream	
Trinity River upstream of Trinity Lake or	3	7
Lewiston Lake or	5	7
Carrville Pond	7	7
Lexington Reservoir (Santa Clara	County) E based on mercury	
Black bass or	0	1
Sunfish or	1	3
Inland silverside or thread-	2	7
fin shad or		
Rainbow trout	7	7

	SERVINGS	PER WEEK	
SPECIES	WOMEN AGES 18-45 AND Children 1-17 years	WOMEN 46 YEARS AND Older and men 18 Years and older	
Little Rock Reservoir (Los Angele	s County) Sed on mercury or pcbs		
Black bass, catfish, or carp or	0	1	
Bluegill or green sunfish, crappie, or	1	2	
Rainbow trout	1	3	
Magic Johnson Lakes (Los Angele	es County) Sed on mercury or pcbs		
Carp		0	
Black bass or	0	1	
Bluegill or other sunfish or	1	3	
Catfish or	2	7	
Trout	5	5	
Mokelumne River, Lower (Sacram	ento and San Joaquin Cou SED ON MERCURY OR PCBs	unties)	
Black bass, pikeminnow, or white sturgeon or	0	1	
Striped bass or	0	2	
Bluegill or other sunfish, catfish, or crayfish or	1	2	
Chinook king salmon or steelhead trout* or	2	7	
American shad or	3	7	
Clams	7	7	
*Note: It is only legal to keep ha	atchery fish and only in	select waters.	
Mokelumne River at Lodi Lake (San Joaquin County) Advice Based on MERCURY			
Black bass or sucker or	1	2	
Chinook king salmon or steelhead trout* or	2	7	
Rainbow trout	5	7	
*Note: It is only legal to keep ha	atchery fish and only in	select waters.	
New Melones Reservoir (Calavera advice	s and Tuolomne counties) E BASED ON MERCURY		
Black bass	0	1	
Carp	1	2	
Catfish	2	5	
New River (Imperial County) Advice based on mercury, ddts, pcbs, or selenium			
Channel catfish or	0	1	
Carp or	1	2	
Tilapia	4	4	
Nicasio Reservoir (Marin County)			
ADVICE BASED ON MERCURY Black bass or 0 1			
Carp or	1	2	
		2	

3

1

Bluegill or other sunfish

SAFE EATING GUIDELINES FOR SPECIFIC WATER BODIES (CONT.)

	SERVINGS PER WEEK	
SPECIES	WOMEN AGES 18-45 AND Children 1-17 years	WOMEN 46 YEARS AND Older and men 18 Years and older
Oso Flaco Lake (San Luis Obispo		
ADVICE BASED O Goldfish	N MERCURY, DDTs, OR DIELE	0 0
Largemouth bass or	1	2
Bluegill or hitch	7	7
Putah Creek, including Lake Sola	no (Napa, Yolo, and Soland	-
	E BASED ON MERCURY	
Black bass or pikemin- now or	0	1
Carp, crappie, crayfish, or sucker or	1	3
Blackfish, bluegill or other sunfish, catfish, hitch, or trout	2	5
Pyramid Lake (Los Angeles Count	y) SED ON MERCURY OR PCBs	
ADVICE BAS	O ON MERCURY OR PCBs	0
Black bass	0	1
Channel catfish	1	2
Rainbow trout	7	7
Rollins Reservoir (Nevada and Pla		
ADVICE	E BASED ON MERCURY	0
Sacramento River and North Delt	1 a (from helow Shaeta Laka	2 a to Pittsburg) and the
northern Delta (other water bodies	in the Delta north of High	
ADVICE BASED ON MERCURY OR PCBs		
Black bass, pikeminnow, or white sturgeon or	0	1
Striped bass or	0	2
Catfish, carp, goldfish, crappie, crayfish, hard- head, hitch, sucker, or bluegill or other sunfish or	1	3
Chinook (king) salmon or steelhead trout* or	2	7
American shad or rainbow trout or	3	7
Clams	7	7
* Note: It is only legal to keep h	atchery fish and only in	select waters.
Salton Sea (Imperial and Riverside	e Counties)	
Fish from the Salton Sea may a advice is based on selenium.	pe eaten two servings p	er week. This
San Joaquin River from Friant Dan Advice BAS	m to the Port of Stockton SED ON MERCURY OR PCBS	
Black bass or white stur- geon or	0	1
Striped bass or	0	2
Carp, catfish, or sucker or	1	2
Bluegill or other sunfish or	2	5
Chinook king salmon or steelhead trout* or	2	7
American shad	3	7
*Note: It is only legal to keep ha	atchery fish and only in	select waters. No

*Note: It is only legal to keep hatchery fish and only in select waters. No one should eat any fish or shellfish from the Port of Stockton.

	SERVINGS PER WEEK	
SPECIES	WOMEN AGES 18-45 AND Children 1-17 years	WOMEN 46 YEARS AND Older and men 18 Years and older
San Pablo Reservoir (Contra Costa County) Advice Based on Mercury or Dieldrin		
Carp or catfish		0
Black bass or	0	1
Crappie or	2	5
Trout	5	5
Shadow Cliffs Lake (Alameda County) Advice based on mercury or pcbs		
Black bass or	0	1
Carp or	1	1
Catfish or sunfish	2	6
Silverwood Lake (San Bernardino		
ADVICE BASED ON MERCURY OR PCBs		
Blackfish, Tui chub, or striped bass	0	0
Black bass, bluegill, or channel catfish, or	0	1
Tule perch or	1	1
Rainbow trout	7	7
Soulajule Reservoir (Marin County) Advice based on mercury or pcbs		
Black bass or	0	1
Crappie	1	2
Stevens Creek Reservoir (Santa Clara County)		
	SED ON MERCURY OR PCBs	
Black bass	0	0
Crappie Stony Gorge Reservoir (Glenn Cou	-	1
ADVICE BASED ON MERCURY		
Black bass, carp, or goldfish or	1	2
Channel catfish or	1	3
Bluegill or other sunfish	2	5
Thermalito Forebay And Afterbay (Butte County) Advice based on Mercury or PCBs		
Pikeminnow	0	0
Carp or	0	1
Black bass or	1	2
Bluegill or redear sunfish or	2	7
Crayfish	7	7
Trinity Lake including East Fork T	rinity River (Trinity Count based on mercury	y)
Black bass or	0	1
Catfish or trout	2	5
Vasona Lake And Camden Ponds (Santa Clara County) Advice BASED ON MERCURY OR PCBs		
Goldfish or carp or		1
Catfish or	1	2
Black bass or	1	3
Bluegill or other sunfish or	2	6
Rainbow trout	7	7

Experience a NEW Breed of Fishing Tools.

When hiking into a spot, I only carry gear that pulls double-duty. The LineDriver is accessible and easy to use, making managing line and switching up flies a breeze...

See Full Collection: GERBERFISHING.COM

ARMED:

LineDriver Line Management Tool Defender Compact Tether Gutsy Compact Processing Tool

SPECIES: Trout

LOCALE: Deschutes River, OR SITUATION: Mountain Fly Fishing CALLING: Central Oregon Lady Anglers HANDLE: Mandi Robertson

MandeRobertson

UNSTOPPABLE JGERBER

GERBERGEAR.COM I #HELLOTROUBLE