Prepared For: Lawyers Title Lawyers Title Co.

# **Lawyers Title**

9095 Rio San Diego 4th Fl San Diego, CA 92108 Phone: (800) 464-8444 Fax: (858) 650-3939

Property Address: 17088 LAWSON VALLEY RD

**JAMUL, CA 91935** 

Assessor's Parcel No: 522-030-14-00

Title Representative:

# Thank You For Choosing Lawyers Title

This title information has been furnished without charge by Lawyers Title in conformance with the rules established by the California Insurance Commissioner, who urges you to shop for the best service available and compare charges and fees for title insurance and other services associated with the purchase or sale of a home.

This information is provided as an accommodation only. The infomation contained herein is not a complete statement or representation of the status of title to the property in question and no assurances are made or liability assumed as to the accuracy thereof. If you wish protection against loss with respect to the status of title, you should obtain a commitment, binder or policy of title insurance.

Data Deemed Reliable, But Not Guaranteed.
Copyright © 2004-2020 Lender Processing Services, Inc. All Rights Reserved.
All other trademarks and copyrights are the property of their respective holders.



# **Property Information**

Primary Owner: DUNN FAMILY TRUST (05-13-70)

Secondary Owner: N/A

Site Address: 17088 LAWSON VALLEY RD

JAMUL, CA 91935-2531

Mailing Address: 2864 WILDWIND DR

EL CAJON, CA 92019

Assessor Parcel Number: 522-030-14-00

CountyName: San Diego

Tax Account ID:

Phone: N/A
Census Tract: 0213.02

Housing Tract Number: N/A

Lot Number: N/A

Page Grid: 1274-A3

Legal Description: Abbreviated Description: SEC/TWN/RNG/MER:SEC 28 TWN 16 RNG 02E

SEC 28-16-2E\*NW 1/4 OF\*POR SE 1/4 OF\*

# **Property Characteristics**

Bedrooms: 0 Year Built: N/A Square Feet: 0

Bathrooms: 0.0 Garage: N/A Lot size: 4.34 AC

Partial Bath: 0 Fireplace: N/A Number of Units: 0

Total Rooms: 0 Pool/Spa: N Use Code: Residential-Vacant Land

Zoning: R-1:SINGLE

### Sale/Loan Information -

Transfer Date: 03/29/2010 Document #: 2010-0151700

Transfer Value: \$73,000 Cost/Sq Feet: N/A

First Loan Amt: N/A Lender:

# **Assessment/Tax Information -**

Land Value: \$86,155 Tax Status: Current Improvement Value: \$0 Tax Rate Area: 79-011

Percent Improvement: 0 % Homeowner Exemption: N



### **Prior Transfer**

Recording Date: 03/29/2010 2010-0151700 Document #: Price: \$73,000 Document Type: **Grant Deed** Type of Sale:

First TD:

Lender Name:

Buyer Name: DUNN, PAUL W; DUNN, JOAN M

Buyer Vesting: Family Trust

INDYMAC VENTURE LLC, Sell Name:

City/Muni/Twp: **EL CAJON** 

CITY:LAWSON VALLEY ROAD SEC/TWN/RNG/MER:SE4NW4 S28T16SR02E SBM Legal:

**Prior Transfer** 

Recording Date: 02/08/2010 2010-0063580 Document #: Price: Document Type: Trustee's Deed \$133,673 Type of Sale:

First TD: Lender Name:

Buyer Name: INDYMAC VENTURE LLC,

**Buyer Vesting:** 

VILLALOBOS, MANUEL; VILLALOBOS, EVA Sell Name:

City/Muni/Twp:

SEC/TWN/RNG/MER:SE4NW4 S28T16SR02E SBM Legal:

Foreclosure Record

Recording Date: 01/15/2010 Document #: 2010-0022104

Mortgage Doc: 2007-0446867 Notice of Sale (aka Notice of Trustee's Sale) Document Type:

Auction Location: 250 E MAIN ST Auction Time: 02/03/2010 1000A

Auction Min Bid: \$231,211

Delinq \$: Unpaid \$:

As Of:

Foreclosure Record

10/13/2009 Recording Date: Document #: 2009-0567028 Mortgage Doc: 2007-0446867 Document Type: Notice of Default TS #: 20090159909996 Truster Name: VILLALOBOS, MANUEL;

Trustee/Contact **ONEWEST BANK FSB** 

Mailing Address: 15000 SURVEYOR BLVD 500 ADDISON TX 75001 Phone #:866-795-1852

C/O: Attn NDEX WEST LLC Deling \$: \$5,851 Unpaid \$: ONEWEST BANK FSB Beneficiary

As Of: 10/08/2009

Date 07/03/2007; Amount \$220,500 I can:

Mortgage Record

Recording Date: 03/28/2008 2008-0164667 Document #: Loan Amount: \$30,000 Loan Type: Unknown

TD Due Date:

Lender Name: JONATHAN JORDAN Lender Type: Private Party (individual) Buyer Vesting: HUSS, RICHARD

Vesting:

### **Prior Transfer**

Type of Financing:

Recording Date: 02/01/2008 2008-0051855 Document #:

Price: Document Type: Intrafamily Transfer & Dissolution Type of Sale: Non-Arms Length Transfer First TD:

Lender Name:

Buyer Name: VILLALOBOS, MANUEL; VILLALOBOS, EVA **Buyer Vesting:** Community Property(Marital Community) VILLALOBOS, MANUEL; VILLALOBOS, EVA Sell Name:

City/Muni/Twp:

Legal: SEC/TWN/RNG/MER:POR SE4NW4 S28T16SR02E SBM

**Prior Transfer** 

Recording Date: 07/03/2007 2007-0446866 Document #: \$245,000 Document Type: **Grant Deed** Price: Full-Computed from Transfer Tax

Type of Sale: First TD: \$220,500

Lender Name: INDYMAC BANK FSB

VILLALOBOS, MANUEL; VILLALOBOS, EVA Buyer Name: Buyer Vesting: Community Property(Marital Community) HUSS, RICHARD W; HUSS, JANET Sell Name:

City/Muni/Twp:

SEC/TWN/RNG/MER:POR SE4NW4 S28T16SR02E SBM Legal:

Mortgage Record

Recording Date: 10/31/2006 2006-0774219 Document #: Loan Amount: \$70,000 Stand Alone Second Loan Type:

Type of Financing:

TD Due Date:

THE ROBINSON INTER VIVOS TRUST Lender Name:

Private Party (individual) Lender Type:

HUSS, RICHARD W; HUSS, JANET **Buyer Vesting:** Community Property(Marital Community) Vesting:

**Prior Transfer** 

Recording Date: 10/31/2006 2006-0774217 Document #: Price: \$700,000 Document Type: **Grant Deed** Type of Sale:

First TD: \$280,000

HOME BANK OF CALIFORNIA Lender Name: Buver Name: HUSS, RICHARD W: HUSS, JANET Buyer Vesting: Community Property(Marital Community)

ROBINSON, BILLY WAYNE: ROBINSON, ANN MCKINNEY Sell Name:

City/Muni/Twp: JAMUL

Legal: SEC/TWN/RNG/MER:POR SE4NW4 S28T16SR02E SBM

**Prior Transfer** 

Recording Date: 12/17/1997 Document #: 1997-0640883

Price: Document Type: Intrafamily Transfer & Dissolution

Type of Sale: First TD:

Lender Name:

ROBINSON, BILLY WAYNE; ROBINSON, ANN MCKINNEY Buyer Name:

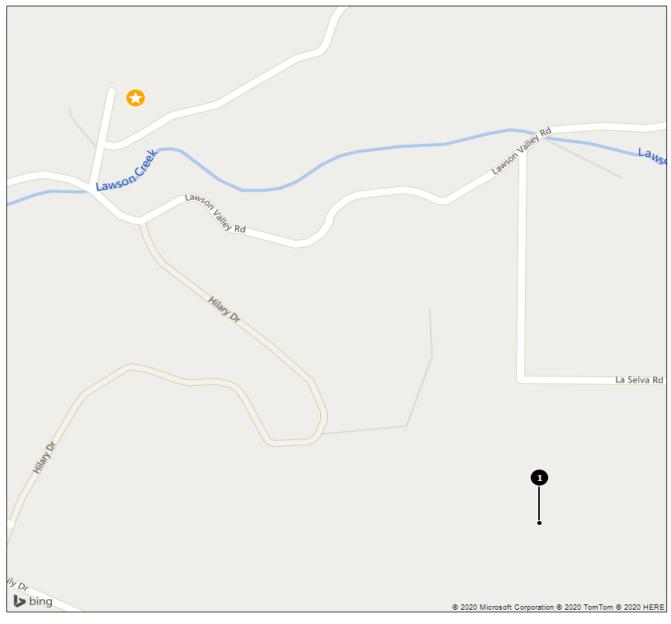
**Buyer Vesting:** Trust

, ROBINSON ANN M Sell Name:

City/Muni/Twp: **CAMARILLO** 

Legal: CITY:LAWSON VALLEY POR SE 1/4 OF NW 1/4 OF SEC 28-16-2E

### 17088 LAWSON VALLEY RD JAMUL, CA 91935-2531



1. 4757 La Selva Rd, Jamul

06/19/2020

\$130,000



### Criteria Selected:

Searched by Radius: 1 Mile

Date Range: 5/17/2019 to 11/7/2020

Land Use: Same as Subject

### Area Sales Analysis

	Low	Median	High	
Bedrooms:	0	0	0	
Baths:	0	0	0	
Lot Size:	11	11	11	
Living Area (SqFt):				
Sale Price:	\$130,000	\$130,000	\$130,000	
Year Built:				
Age:				

### **Subject Property**

 Sale Date:
 03/29/2010
 Year Built:
 N/A
 Price:
 \$73,000
 Pool:
 N

 Lot Size:
 4.34 AC
 Square Feet:
 N/A
 \$/SF:
 N/A
 BR/Bth: 0/0.0

### Comparable Sales Data

No.	Address	Date	Price	Loan	\$/SF	SqFt	BR/Bth	Year Built	Lot Size	Pool
1	4757 LA SELVA RD JAMUL, CA 91935	06/19/2020	\$130,000	\$0	\$0	0	0		10.67 SF	N/A
	Owner: LUTTRELL, F APN: 522-042-52-0 Legal: Lot:1 Subdivis Land Use: Residential-Va	0 sion:PARCEL MAF	P 18368 Map	Ref:DOC 99	ent #: 20 9-740856	20-032 City/Μι	ıni/Twp:U			erty.

**HUSS JANET M** 

17088 LAWSON VALLEY RD

JAMUL, CA 91935

 APN: 522-261-02-00
 Bedrooms: 2

 Telephone: 619-445-5296
 Bathrooms: 1

 Square Feet: 780
 Lot size: 3

 Year Built: 1932
 Garage:

Sale Date:

Land Use: Single Family Residential

COVARRUBIAS JESUS & MARYANA

17090 LAWSON VALLEY RD

JAMUL, CA 91935

APN: 522-260-04-00 Bedrooms: 3
Telephone: Bathrooms: 2
Square Feet: 1,848 Lot size: 5
Year Built: 1986 Garage: G

Sale Date:

Land Use: Mobile home

KELPIN SUSAN J

17140 LAWSON VALLEY RD

**JAMUL, CA 91935** 

 APN: 522-261-21-00
 Bedrooms: 2

 Telephone: 619-446-7116
 Bathrooms: 1

 Square Feet: 1,147
 Lot size: 2

 Year Built: 1973
 Garage:

Year Built: 1973 Sale Date: 09/21/2010

Sale Date: 09/21/2010
Land Use: Single Family Residential

STATE OF CALIFORNIA

CHOUKAIR DR

JAMUL, CA 91935 APN: 522-010-11-00

APN: 522-010-11-00 Bedrooms: 0
Telephone: Bathrooms: 0
Square Feet: 0 Lot size: 52

Year Built: Garage:

Sale Date: 04/09/1996

Land Use: Governmental/Public Use(General)

STATE OF CALIFORNIA

CHOUKAIR DR JAMUL, CA 91935

APN: 522-010-14-00 Bedrooms: 0
Telephone: Bathrooms: 0
Square Feet: 0 Lot size: 121

Year Built: Garage:

Sale Date: 07/10/1998

Land Use: Governmental/Public Use(General)

STATE OF CALIFORNIA

LAWSON VALLEY RD

JAMUL, CA 91935 APN: 522-010-04-00

APN: 522-010-04-00 Bedrooms: 0
Telephone: Bathrooms: 0
Square Feet: 0 Lot size: 40

Year Built: Garage:

Sale Date: 07/19/1995

Land Use: Governmental/Public Use(General)

STATE OF CALIFORNIA

CHOUKAIR DR JAMUL, CA 91935

 APN: 522-010-15-00
 Bedrooms: 0

 Telephone:
 Bathrooms: 0

 Square Feet: 0
 Lot size: 40

Year Built: Garage:

Sale Date: 06/23/1997

Land Use: Governmental/Public Use(General)

STATE OF CALIFORNIA

CHOUKAIR DR JAMUL. CA 91935

 APN: 522-010-13-00
 Bedrooms: 0

 Telephone:
 Bathrooms: 0

 Square Feet: 0
 Lot size: 130

Year Built: Garage:

Sale Date: 07/10/1998

Land Use: Governmental/Public Use(General)

STATE OF CALIFORNIA

CHOUKAIR DR JAMUL, CA 91935

APN: 522-010-12-00 Bedrooms: 0
Telephone: Bathrooms: 0
Square Feet: 0 Lot size: 118

Year Built: Garage:

Sale Date: 06/23/1997

Land Use: Governmental/Public Use(General)

ATWATER DENNIS F & BEVERLY J

CHOUKAIR DR JAMUL, CA 91935


APN: 522-010-03-00 Bedrooms: 0
Telephone: Bathrooms: 0
Square Feet: 0 Lot size: 42

Year Built: Garage:

Sale Date: 10/30/1985

Land Use: Agricultural-Unimproved Vacant Land





17088 LAWSON VALLEY RD JAMUL, CA 91935-2531

## **Tax Search**



San Diego, California
Searched: 522-030-14-00

Non-Order Search

Tax Year: 2020-2021
Tax Cover: 10/30/2020
Searched By: ASHWINI KV
Searched On: 11/6/2020 3:35 PM

Company: LAWYERS TITLE INSURANCE COMPANY | 6303-SAN DIEGO OPS | 01 | CRN: 00063-00003

APN: **522-030-14-00** 

Described As: POR SE 1/4 OF NW 1/4 OF SEC 28-16-2E

Address: LAWSON VALLEY RD

City: UNINCORPORATED - COUNTY OF SAN DIEGO
Billing Address: 2864 WILDWIND DR EL CAJON CA 92019

Assessed Owner(s): **DUNN FAMILY TRUST 05-13-70** 

Search As: Tax ID 522-30 Parcel 14

Tax Rate Area: 79011	Value		Conveyance Date:	03/29/2010
	Land: 86,15	55.00	Conveying Instrument:	151700
Use Code:	Improvements:		Date Transfer Acquired:	
	Personal Property:		Vesting:	
Region Code:	Fixtures:		Year Built:	
Flood Zone:	Inventory:		Year Last Modified:	
Zoning Code:				
Taxability Code:	Exemptions			
	Homeowner:		Square Footage	
Tax Rate: 1.182590 %	Inventory:		Land:	
	Personal Property:		Improvements:	
	Religious:			
Bill #:	All Other:		Tax Defaulted:	
Issue Date:	Net Taxable Value: 86,15	55.00	Total Tax:	1,023.22

Installment	Amount	Penalty	Due Date	Status	Payment Date	Balance
1st	511.61	51.16	12/10/2020	UNPAID		511.61
2nd	511.61	61.16	04/10/2021	UNPAID		511.61
					Total Balance:	1,023.22

Parcel Status:	Exempt: NO	Common Area:	
Account	Special Lien Description		Amount
511913	CO MOSQUITO/RAT CTRL		2.28
511014	MOSOLUTO VECTOR CONT		2.08

THE INFORMATION PROVIDED IS A SUMMARIZED SEARCH OF OUR RECORDS. BLACK KNIGHT DOES NOT WARRANT NOR GUARANTEE THE ACCURACY NOR COMPLETENESS OF THE INFORMATION SHOWN. A FULL/EXTENDED TAX SEARCH IS RECOMMENDED.

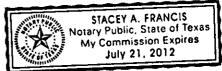
\*\*\* END OF REPORT \*\*\*

,	1	•		DOC#	2010-0151
ار ا	.SI Title Agency	•			
C'RE	CORDING REQUESTED BY:		<b>,</b>	MAD	0.000
<del>-€.3</del>	crow of the West	Pb		MAR 2	<b>29, 2010 8:00 A</b> OFFICIAL RECORDS
	D WHEN RECORDED MAIL TO	);			GO COUNTY RECORDER'S OF
	IUL W. DUNN, TRUSTEE 64 WILDWIND DRIVE	AD		DAVID L FEES:	BUTLER, COUNTY RECORD 108.30
	CAJON, CA 92019	111		OC:	OC
Or	der No. 100127954	UT	F 4 0		PAGES:
	crow No. 8961-GO		540		
Pa	rcel No. 522-030-14	11			144 <b>- 1</b> 400 - 1400 - 1400 - 1400 - 1400 - 1400 - 1400 - 1400 - 1400 - 1400 - 1400 - 1400 - 1400 - 1400 - 1400 - 
			<u> </u>	SPACE ABOVE THIS LINE FOR	RECORDER'S USE
			GRANT (	DEED	
ТH	E UNDERSIGNED GRANTO	OR(S) DECLARE	(S) THAT DOCU	MENTARY TRANSFER TAX IS	S \$80.30 and CITY \$
	🗵 - computed on full valu	ue of property of	conveyed, or		
	<ul><li>computed on full value</li><li>unincorporated area:</li></ul>		encumbrances    X   Lawson	remaining at the time of sale.  Nalley Road, and	10.
,			_	·	
	OR A VALUABLE CONSID	DERATION, red	eipt of which is	nereby acknowledged,	
inc	dyMac Venture, LLC Paul	1 W. Dunn	and Joan M	,	of the Dunn Family
inc	dvMac Venture, LLC	1 W. Dunn	and Joan M	,	of the Dunn Family
inc hea	dyMac Venture, LLC Paul reby GRANT(S) to date	1 W. Dunn ed 05/13/1 of Lawson Valle	and Joan M .970 W Road, Count	4. Dunn, Trustees of the design of the desig	lifornia, described as:
inc he the LE	dyMac Venture, LLC Pau: reby GRANT(S) to date real property in the City of GAL DESCRIPTION ATT	1 W. Dunn ed 05/13/1 of Lawson Valle ACHED HER	and Joan M 970 W Road, Count TO AS EXHIBI	1. Dunn, Trustees of ty of San Diego. State of Ca T "A" AND MADE A PART	lifornia, described as:
inc the LE Als	dyMac Venture, LLC Pau: reby GRANT(S) to date real property in the City of GAL DESCRIPTION ATT so Known as: (Vacant Lan	1 W. Dunn ed 05/13/1 of Lawson Valle ACHED HER	and Joan M 970 W Road, Count TO AS EXHIBI	1. Dunn, Trustees of ty of San Diego. State of Ca T "A" AND MADE A PART	lifornia, described as:
inc hea the LE Als	dyMac Venture, LLC Pau: reby GRANT(S) to date real property in the City of GAL DESCRIPTION ATT	1 W. Dunn ed 05/13/1 of Lawson Valle ACHED HER	and Joan M 970 W Road, Count TO AS EXHIBI	1. Dunn, Trustees of ty of San Diego. State of Ca T "A" AND MADE A PART	lifornia, described as:
the the LE Ats	reby GRANT(S) to date real property in the City of GAL DESCRIPTION ATT so Known as: (Vacant Landare March 3, 2010	1 W. Dunn ed 05/13/1 of Lawson Valle ACHED HER	and Joan M 970 W Road, Count TO AS EXHIBI	1. Dunn, Trustees of ty of San Diego. State of Ca T "A" AND MADE A PART	lifornia, described as:
the the LE Als	dyMac Venture, LLC Pau: reby GRANT(S) to date real property in the City of GAL DESCRIPTION ATT so Known as: (Vacant Lan	1 W. Dunn ed 05/13/1 of Lawson Valle ACHED HER	and Joan M 970 W Road, Count TO AS EXHIBI	1. Dunn, Trustees of ty of San Diego. State of Ca T "A" AND MADE A PART	lifornia, described as:
he the LE Ats	dyMac Venture, LLC Paul reby GRANT(S) to date real property in the City of GAL DESCRIPTION ATT so Known as: (Vacant Lan de March 3, 2010 dy Mac Venture, I Le	1 W. Dunn ed 05/13/1 of Lawson Valle ACHED HERM ad) APN:527-0	and Joan M 970 W Road, Count TO AS EXHIBI	1. Dunn, Trustees of ty of San Diego. State of Ca T "A" AND MADE A PART	lifornia, described as:
ind the LE Als	dyMac Venture, LLC Paulreby GRANT(S) to Bate real property in the City of GAL DESCRIPTION ATT so Known as: (Vacant Landate March 3, 2010 dyMac Venture, I Lei	1 W. Dunn ed 05/13/1 of Lawson Valle ACHED HERM ad) APN:527-0	and Joan M 970 W Road, Count TO AS EXHIBI	1. Dunn, Trustees of ty of San Diego. State of Ca T "A" AND MADE A PART	lifornia, described as:
he the LE Als Da	dyMac Venture, LLC Paul reby GRANT(S) to date real property in the City of GAL DESCRIPTION ATT so Known as: (Vacant Lan de March 3, 2010 dy Mac Venture, I Le	1 W. Dunn ed 05/13/1 of Lawson Valle ACHED HERM ad) APN:527-0	and Joan M 970 W Road, Count TO AS EXHIBI	1. Dunn, Trustees of ty of San Diego. State of Ca T "A" AND MADE A PART	lifornia, described as:
her the LE Ats  Da	dyMac Venture, LLC Paul reby GRANT(S) to date real property in the City of GAL DESCRIPTION ATT so Known as: (Vacant Lan de March 3, 2010 dy Mac Venture, I Le	1 W. Dunn ed 05/13/1 of Lawson Vall ACHED HERM ad) APN:52/-0	and Joan M 970 W Road, Count TO AS EXHIBI	1. Dunn, Trustees of ty of San Diego. State of Ca T "A" AND MADE A PART	lifornia, described as:
her the LE Ats Da	dyMac Venture, LLC Paulreby GRANT(S) to date real property in the City of GAL DESCRIPTION ATT so Known as: (Vacant Landate March 3, 2010  dy Mac Venture, LLE	1 W. Dunn ed 05/13/1 of Lawson Valle ACHED HERM ad) APN:527-0	and Joan M 970 W Road, Count TO AS EXHIBI	1. Dunn, Trustees of ty of San Diego. State of Ca T "A" AND MADE A PART	lifornia, described as:
he the LE Ats Da	reby GRANT(S) to date real property in the City of GRANT (S) to date real property in the City of GRAL DESCRIPTION ATT so Known as: (Vacant Landale March 3, 2010 dy Mac Venture, I Letter TERRI HUNTATE OF TEXAS	1 W. Dunn ed 05/13/1 of Lawson Vall ACHED HERM ad) APN:52/-0	and Joan M 970 970 97 Road, Count TO AS EXHIBI 30-14, Lawson	1. Dunn, Trustees of the state of Can T "A" AND MADE A PART Vailey Road. CA 91935	lifornia, described as:
her the LE Ats Da	reby GRANT(S) to Bate real property in the City of GAL DESCRIPTION ATT so Known as: (Vacant Landale March 3, 2010 dy Mac Venture, I Letter TERRI HUNTER OF TEXAS	1 W. Dunn ed 05/13/1 of Lawson Valle ACHED HERM nd) APN:527-0 TER, VP	and Joan M 970 970 97 Road, Count TO AS EXHIBI 30-14, Lawson	1. Dunn, Trustees of ty of San Diego. State of Ca T "A" AND MADE A PART	lifornia, described as:
her the LE Ats Da Inco	reby GRANT(S) to date real property in the City of GAL DESCRIPTION ATT SO Known as: (Vacant Landate March 3, 2010 dy Mac Venture, I Letter TERRI HUMP TERR	1 W. Dunn ed 05/13/1 of Lawson Valle ACHED HERM nd) APN:527-0 TER, VP  } S.S. }	and Joan M 970 97 Road, Count TO AS EXHIBI 30-14, Lawson	1. Dunn, Trustees of the state of Can T "A" AND MADE A PART Vailey Road. CA 91935	lifornia, described as: HEREOF

I certify under PENALTY OF PERJURY under the laws of the State of  $\underline{\text{Texas}}$  that the foregoing paragraph is true and correct.

WITNESS my hand and official seal.

Signature (Seal



Mail Lix Statement to SAME AS ABOVE or Audices Note, Be or

# TRUE COPY CERTIFICATION

(Government Code 27361.7)

San Diego	
Place of Execution	

I certify under penalty of perjury that this material is a true copy of the original material contained in this document.

Date Signature of Declarant

Type or Print Name

RECORDING REQUESTED BY: Escrow of the West AND WHEN RECORDED MAIL TO: **DUNN FAMILY TRUST DATED** 05/13/1970 2864 WILDWIND DR. **EL CAJON, CA 92019** Order No. 100127954 Escrow No. 8961-GO Parcel No. 522-030-14 SPACE ABOVE THIS LINE FOR RECORDER'S USE **GRANT DEED** THE UNDERSIGNED GRANTOR(S) DECLARE(S) THAT DOCUMENTARY TRANSFER TAX IS \$80.30 and CITY \$ computed on full value of property conveyed, or computed on full value less liens or encumbrances remaining at the time of sale. unincorporated area: FOR A VALUABLE CONSIDERATION, receipt of which is hereby acknowledged, IndyMac Venture, LLC hereby GRANT(S) to Paul W. Dunn and Joan M. Dunn, Trustees of the Dunn Family Trust dated 05/13/1970 the real property in the City of Lawson Valley Road, County of San Diego, State of California, described as: LEGAL DESCRIPTION ATTACHED HERETO AS EXHIBIT "A" AND MADE A PART HEREOF Also Known as: (Vacant Land) APN:522-030-14, Lawson Valley Road, CA 91935 Date IndyMac Venture, LLC STATE OF TEXAS } S.S. **COUNTY OF Travis** \_, before me,\_ On\_ a notary public in and for said State, personally appeared is personally known to me (Preroversity as an institution of statistic to be the person(s) whose name(s) is/are subscribed to the within instrument and acknowledged to me that he/she/they executed the same in his/her/their authorized capacity(ies), and that by his/her/their signature(s) on the instrument the person(s), or the entity upon behalf of which the person(s) acted, executed the instrument. I certify under PENALTY OF PERJURY under the laws of the State of Texas that the foregoing paragraph is true and correct. WITNESS my hand and official seal.

(Seal)

# LEGAL DESCRIPTION EXHIBIT "QUE"

THAT PORTION OF THE SOUTHEAST QUARTER OF NORTHWEST QUARTER OF SECTION 28, TOWNSHIP 16 SOUTH, RANGE 2 EAST, SAN BERNARDINO MERIDIAN, IN THE COUNTY OF SAN DIEGO, STATE OF CALIFORNIA, ACCORDING TO OFFICIAL UNITED STATES GOVERNMENT SURVEY, APPROVED, SEPTEMBER 4, 1880, PARTICULARLY DESCRIBED AS FOLLOWS:

BEGINNING AT A POINT IN THE NORTH LINE OF SAID SOUTHEAST QUARTER OF NORTHWEST QUARTER, SECTION 28, DISTANT THEREON SOUTH 89° 44' WEST, A DISTANCE OF 330.00 FEET FROM THE NORTHEAST CORNER OF SAID SOUTHEAST QUARTER OF NORTHWEST QUARTER, SAID POINT BEING THE NORTHWEST CORNER OF LAND DESCRIBED IN DEED TO E.L. CHANDLER, ET UX, DATED OCTOBER 31, 1940 AND RECORDED NOVEMBER 2, 1940 IN BOOK 1079, PAGE 471 OF OFFICIAL RECORDS OF SAID COUNTY; THENCE SOUTH ALONG THE WEST LINE OF SAID LAND DESCRIBED IN DEED TO E.L. CHANDLER, ET UX, A DISTANCE OF 487.30 FEET TO AN IRON PIPE; THENCE SOUTH 68° 51' WEST, 353.84 FEET; THENCE WEST 70.00 FEET; THENCE NORTH 613.10 FEET TO THE SAID NORTH LINE OF SAID SOUTHEAST QUARTER OF THE NORTHWEST QUARTER OF SECTION 28; THENCE NORTH 89° 44' EAST ALONG SAID NORTH LINE 400 FEET TO THE POINT OF BEGINNING.

EXCEPTING THEREFROM THAT PORTION LYING WITHIN GRANT DEED, RECORDED JANUARY 3, 1968 AS FILE NO. 923 OF OFFICIAL RECORDS.

Requested By: LAWYER IN BLUE JEANS

When recorded, mail original deed and Tax Statements to:

Joan Marie Dunn, Trustee 2864 Wildwind Drive El Cajon, CA 92019 DOC# 2020-0135552

Mar 16, 2020 03:35 PM
OFFICIAL RECORDS
Ernest J. Dronenburg, Jr.,
SAN DIEGO COUNTY RECORDER
FEES: \$281.00 (SB2 Atkins: \$225.00)
PCOR: YES
PAGES: 15

[Space above this line for Recorder's use]

# AFFIDAVIT OF DEATH OF TRUSTEE

Joan Marie Dunn, of legal age, being first duly sworn, deposes and says:

- 1. That Paul Walter Dunn, the decedent mentioned in the attached certified copy of Certificate of Death, is the same person named as a Trustee of that certain Declaration of Trust dated May 13, 1970 (as first amended and restated on October 18, 2010, and further amended and restated on December 2, 2016) known as the Paul and Joan Dunn Trust, executed by Paul Walter Dunn and Joan Marie Dunn, as settlors and trustees.
- 2. At the time of the decedent's death, decedent was the owner, as co-trustee, of certain real property acquired by a certain Grant Deed executed by the relevant Grantor(s), as listed with their respective APN and property descriptions, conveyed to Paul Walter Dunn and Joan Marie Dunn, Trustees of the Paul and Joan Dunn Trust dated May 13, 1970, recorded as listed below, in Official Records of San Diego County, California, covering the described property situated in the County of San Diego, State of California:
  - APN: 468-540-15-00, Address: 9735 Alamo Way, La Mesa, CA 91942 Grantors: Robert C. Craven, Jr. and Annette I. Craven, Husband and wife as Joint Tenants Recording Date: April 23, 2019, Document No. 2019-0147817 Property description: Parcel 2 of Parcel Map No. 8717, in the County of San Diego, State of California, filed in the Office of the County Recorder of San Diego County May 17, 1979.
  - APN: 329-030-01-00, empty lot on Baron Road in Lakeside, CA 92040
     Grantors: Paul W. Dunn, Inc., a California Corporation
     Recording Date: April 29, 1993, Instrument No. 1993-0265801
     Property description: The Northwest quarter of Fractional Section Sixteen (16).
     Township Fourteen (14), South Range One (1) East, San Bernardino Base and Meridian, together with all right, title and interest in and to the Kimball Baron Road, lying within Sections 8 and 16 of said Township.
  - APN: 492-320-14-25, Address: 1000 Estes Street, Unit 20, El Cajon, CA 92020 Grantor: Judy R. Johnson, an unmarried woman Recording date: October 21, 2010, Document No. 2010-0565499 Property description: Attached hereto as Exhibit "A"
  - APN: 492-320-14-34, Address: 1000 Estes Street, Unit 34, El Cajon, CA 92020
     Grantors: Kenneth D. Fonda and Patricia A. Fonda, trustees of the Fonda Family Trust dated April 24, 2001
     Recording date: February 28, 2012, Document No. 2012-0111598
     Property description: Attached hereto as Exhibit "B"
  - APN: 521-100-15-00, empty lot in Jamul, CA 91935 Grantors: John R. Carson and Judy C. Carson, husband and wife Recording date: October 2, 2002, Document No. 2002-0850399 Property description: The East 1/2 of the Southwest 1/4 of the Northwest 1/4, Section 21 Township 16 South Range 2 East, San Bernardino base and meridian, according to US Government Survey approved September 4, 1880.

APN: 596-062-51-00, empty lot in Jamul, CA 91935 Grantors: Henry C. Milam Sr. and Bertha R. Milam, husband and wife Recording date: April 27, 1979, Instrument No. 79-174692 Property description: Attached hereto as Exhibit "C"

APN: 522-030-14-00, Address: 17088 Lawson Valley Road, Jamul, CA 91935

Grantor: IndyMac Venture, LLC

Recording date: March 29, 2010, Document No. 2010-0151700

Property description: Attached hereto as Exhibit "D"

APNs: 522-030-13-00 and 522-030-02-00, empty lot on Lawson Valley Road in Jamul, CA 91935

Grantors: Richard W. Huss and Janet Huss, husband and wife Recording date: May 12, 2008, Document No. 2008-0254142

Property description: Attached hereto as Exhibit "E"

APN: 521-150-05-00, empty lot on Lazaroff Lane in Jamul, CA 91935 Grantor: Chabad of California, a California nonprofit corporation Recording date: October 23, 2018, Document No. 2018-0440458 Property Description: Attached hereto as Exhibit "F"

APN: 400-031-12-00, Address: 8205 Melrose Lane, El Cajon, CA 92021 Grantor: Deborah Lynne Jackson, a widow

Recording date: May 7, 2018, Document No. 2018-0090078 Property description: Attached hereto as Exhibit "G"

APN: 521-040-21-00, empty lot on Montiel Truck Trail, Jamul, CA 91935

Grantor: Emil Thiefes, a single man

Recording date: October 9, 2008, Document No. 2008-0530085

Property description: Attached hereto as Exhibit "H"

APNs: 521-150-01-00 and 521-150-20-00, empty lot on Montiel Truck Trail, Jamul, CA 91935

Grantor: Chabad of California, a California nonprofit corporation Recording date: February 1, 2016, Document No. 2016-0045209

Property description: Attached hereto as Exhibit "I"

APNs: 521-110-62-00; 521-110-60-00; 521-100-02-00; 521-100-03-00 and 521-100-37-00, empty lot on Montiel Truck Trail, Jamul, CA 91935

Grantor: Alborg Family Partners

Recording date: May 17, 2002, Document No. 2002-0418812

Property description: Attached hereto as Exhibit "J"

APNs: 521-040-22-00 and 521-040-23-00, empty lot on Montiel Truck Trail, Jamul, CA 91935

Grantor: Arnold B. Steiner, trustee under declaration of trust dated May 24, 1976

Recording date: May 1, 1979, Document No. 79-177617

Property description: The Southeast Quarter of the Southwest Quarter of Section 15, Township 16 South, Range 2 East, San Bernardino Base and Meridian, in the County of San Diego, State of California.

APN: 519-270-26-00, Address: 2864 Wildwind Drive, El Cajon, CA 92019 Grantors: Paul Walter Dunn, also known as Paul W. Dunn, and Joan Marie Dunn, also known as John M. Dunn, as settlors and trustees

Recording date: January 12, 1995, Document No. 1995-0015015

Property description: Lot 26 of County of San Diego Tract No. 3732, in the County of San Diego, State of California, according to Map thereof No. 9491, filed in the Office of the County Recorder of San Diego County December 12, 1979.

I declare under penalty of perjury under the laws of the State of California that the foregoing is true and correct. Dated: February 28, 2020 A notary public or other officer completing this certificate verifies only the identity of the individual who signed the document to which this certificate is attached, and not the truthfulness, accuracy, or validity of that document. STATE OF CALIFORNIA SS. COUNTY OF SAN DIEGO Subscribed and sworm to (or affirmed) before me on this 28th day of February, 2020, by Joan Marie Dunn, who proved to me on the basis of satisfactory evidence to be the person who appeared before me. Witness my hand and official seal. JUSTIN ISAAC Notary Public - California (Seal) Signature San Diego County Commission # 2170179 My Comm. Expires Oct 31, 2020

That Joan Marie Dunn now serves as the acting sole Successor Trustee of the referenced Trust.

3.

# LEGAL DESCRIPTION



THE LAND REFERRED TO HEREIN BELOW IS SITUATED IN THE CITY OF EL CAJON, COUNTY OF SAN DIEGO, STATE OF CALIFORNIA, AND IS DESCRIBED AS FOLLOWS:

A Condominium Composed Of:

### Parcel 1:

An undivided One-Fifth-Eighth (1/58th) interest as tenant-in-common in and to the real property described as follows:

Lot 1 of Subdivision Map No. 499, in the City of El Cajon, County of San Diego, State of California, according to Map thereof No. 14857, filed in the Office of the County Recorder of San Diego County, on April 16, 2004.

Excepting therefrom the following:

- (A) All Living Units shown upon Paseo Del Sol Villas Condominium Plan recorded September 2, 2004 as File No 2004-0840391 and First Amendment recorded October 14, 2004 as File No. 2004-0976954, both of Official Records, San Diego County, California ("Condominium Plan").
- (B) The exclusive right to possession of all those designated areas as Exclusive Use Common Area Patio, Balcony, Garage and Parking Space as shown upon the Condominium Plan referred to hereinabove.

### Parcel 2:

Living Unit L-20 as shown on the Condominium Plan referred to hereinabove.

### Parcel 3:

The exclusive right to the use, possession and occupancy of those portions of the real property referred to in Parcel 1 above, designated as Exclusive Use Common Area Patio or Exclusive Use Common Area Balcony, as applicable, bearing the same number designation as the Living Unit referred to in Parcel 2 and appurtenant to Parcels 1 and 2 above described.

### Parcel 4:

The exclusive right to the use, possession and occupancy of those portions of the real property referred to in Parcel 1 above, designated as Exclusive Use Common Area Garage N/A and appurtenant to Parcels 1, 2 and 3 above described.

### Parcel 5:

The exclusive right to the use, possession and occupancy of those portions of the real property referred to in Parcel 1 above, designated as Exclusive Use Common Area Parking Space PS-141 and PS-142 and appurtenant to Parcels 1, 2, 3 and 4 above described.

Assessor's Parcel No: 492-320-14-25

# Exhibit "B"

# A Condominium Composed Of:

#### Parcel 1:

An undivided one-fifty-eighth (1/58th) interest as tenant-in-common in and to the real property described as follows:

Lot 1 of Subdivision Map No. 499, in the City of El Cajon, County of San Diego, State of California, according to Map thereof No. 14857, filed in the Office of the County Recorder of San Diego County, April 16, 2004.

# Excepting therefrom the following:

- (a) All Living Units as shown upon the Paseo Del Sol Villas Condominium Plan recorded September 2, 2004 as File No. 2004-0840391 and First Amendment recorded October 14, 2004 as instrument no. 2004-096954, both of Official Records, San Diego County, California ("Condominium Plan").
- (b) The exclusive right to possession of all those areas designated as Exclusive Use Common Area Patio, Balcony, Garage, Parking Space and shown upon the Condominium Plan referred to hereinabove.

### Parcel 2:

Living Unit L-34, as shown on the Condominium Plan referred to hereinabove.

### Parcel 3:

The exclusive right to the use, possession and occupancy of those portions of the real property referred to in parcel 1 above, designated as exclusive use common area patio or exclusive use common area balcony, as applicable, bearing the same number designation as the living unit referred to in Parcel 2 and appurtenant to Parcels 1 and 2 above described.

### Parcel 4:

The exclusive right to the use, possession and occupancy of those portions of the real property referred to in parcel 1 above, designated as exclusive use common area garage n/a and appurtenant to Parcels 1, 2 and 3 above described.

### Parcel 5:

The exclusive right to the use, possession and occupancy of those portions of the real property referred to in Parcel 1 above, designated as Exclusive Use Common Area Parking Space PS-165 & PS-166 and appurtenant to Parcels 1, 2, 3 and 4 above described.

# Exhibit "C"

That portion of the East half of Lot 8 in Section 4, township 17 South, Range 1 East, San Bernardino Meridian, in the County of San Diego, State of California, according to official plat thereof, described as follows:

Beginning at the Southwest corner of said East half of Lot 8; thence Northerly along the West Line of said East half 700.00 feet to the true point of beginning; thence Southeasterly in a straight line to a point in the Northwesterly line of county road survey No. 705 as described in deed to the county of San Diego and recorded in Book 5832, Page 416 of Official records, distant thereon 250.00 feet Southwesterly from the point of intersection of said Northwesterly line with the Southwesterly line of the land described in deed to Myron H. Riddels, et ux, recorded in Book 6400, Page 563 of Official Records; thence continuing Southeasterly along said last mentioned straight line to the center line of said county road, being also a point in the Northwesterly line of the land described in deed to George C. Mowry, recorded September 21, 1955 in Book 5800, Page 207 of Official Records; thence Southwesterly along said Northwesterly line 30.00 feet more or less to the most Easterly corner of land described in deed to Paul W. Dunn, et ux, recorded August 15, 1973 as File No. 227576 of Official Records; thence Northwesterly along the Northeasterly line of said Dunn land to the true point of beginning.

APN: 596-062-51-00

# 

THAT PORTION OF THE SOUTHEAST QUARTER OF NORTHWEST QUARTER OF SECTION 28, TOWNSHIP 16 SOUTH, RANGE 2 EAST, SAN BERNARDINO MERIDIAN, IN THE COUNTY OF SAN DIEGO, STATE OF CALIFORNIA, ACCORDING TO OFFICIAL UNITED STATES GOVERNMENT SURVEY, APPROVED, SEPTEMBER 4, 1880, PARTICULARLY DESCRIBED AS FOLLOWS:

BEGINNING AT A POINT IN THE NORTH LINE OF SAID SOUTHEAST QUARTER OF NORTHWEST QUARTER, SECTION 28, DISTANT THEREON SOUTH 89° 44′ WEST, A DISTANCE OF 330.00 FEET FROM THE NORTHEAST CORNER OF SAID SOUTHEAST QUARTER OF NORTHWEST QUARTER, SAID POINT BEING THE NORTHWEST CORNER OF LAND DESCRIBED IN DEED TO E.L. CHANDLER, ET UX, DATED OCTOBER 31, 1940 AND RECORDED NOVEMBER 2, 1940 IN BOOK 1079, PAGE 471 OF OFFICIAL RECORDS OF SAID COUNTY; THENCE SOUTH ALONG THE WEST LINE OF SAID LAND DESCRIBED IN DEED TO E.L. CHANDLER, ET UX, A DISTANCE OF 487.30 FEET TO AN IRON PIPE; THENCE SOUTH 68° 51′ WEST, 353.84 FEET; THENCE WEST 70.00 FEET; THENCE NORTH 613.10 FEET TO THE SAID NORTH LINE OF SAID SOUTHEAST QUARTER OF THE NORTHWEST QUARTER OF SECTION 28; THENCE NORTH 89° 44′ EAST ALONG SAID NORTH LINE 400 FEET TO THE POINT OF BEGINNING.

EXCEPTING THEREFROM THAT PORTION LYING WITHIN GRANT DEED, RECORDED JANUARY 3, 1968 AS FILE NO. 923 OF OFFICIAL RECORDS.

PARCEL 1: APN <u>522-030-13</u>

THAT PORTION OF THE SOUTHEAST QUARTER OF NORTHWEST QUARTER OF SECTION 28, TOWNSHIP 16 SOUTH, RANGE 2 EAST, SAN BERNARDINO MERIDIAN, IN THE COUNTY OF SAN DIEGO, STATE OF CALIFORNIA, ACCORDING TO OFFICIAL PLAT THEREOF, DESCRIBED AS FOLLOWS:

BEGINNING AT A POINT IN THE NORTH LINE OF SAID SOUTHEAST QUARTER OF THE NORTHWEST QUARTER OF SAID SECTION 28, DISTANT THEREON SOUTH 89°44' WEST, A DISTANCE OF 330 FEET FROM THE NORTHEAST CORNER OF SAID SOUTHEAST QUARTER OF THE NORTHWEST QUARTER, SAID POINT BEING THE NORTHWEST CORNER OF THE LAND DESCRIBED IN DEED TO E. L. CHANDLER, ET UX, DATED OCTOBER 31, 1940 AND RECORDED NOVEMBER 2, 1940 IN BOOK 1079, PAGE 471 OF OFFICIAL RECORDS OF SAID COUNTY; THENCE SOUTH ALONG THE WEST LINE OF SAID LAND DESCRIBED IN DEED E. L. CHANDLER, ET UX, A DISTANCE OF 487.30 FEET; THENCE SOUTH 68°51' WEST, 353.84 FEET; THENCE WEST 70 FEET TO THE TRUE POINT OF BEGINNING; THENCE CONTINUING WEST 125 FEET; THENCE NORTH 41°40' WEST, 550 FEET; THENCE NORTH 200 FEET TO SAID NORTH LINE OF SAID SOUTHEAST QUARTER OF THE NORTHWEST QUARTER OF SECTION 28; THENCE NORTH 89°44' EAST ALONG SAID NORTH LINE 490.6 FEET TO A LINE WHICH BEARS NORTH FROM THE TRUE POINT OF BEGINNING; THENCE SOUTH 613.10 FEET TO THE TRUE POINT OF BEGINNING.

### PARCEL 2: APN <u>522-030-02</u>

THE NORTHEASTERLY QUARTER OF THE NORTHWEST QUARTER, ALL IN SECTION 28, TOWNSHIP 16 SOUTH RANGE 2 EAST, SAN BERNARDINO MERIDIAN, IN THE COUNTY OF SAN DIEGO, STATE OF CALIFORNIA, ACCORDING TO OFFICIAL PLAT THEREOF.

### PARCEL 3:

AN EASEMENT AND RIGHT OF WAY FOR INGRESS AND EGRESS FOR ROAD PURPOSES OVER, ALONG AND ACROSS A STRIP OF LAND WITHIN THE NORTHWEST QUARTER OF THE SOUTHWEST QUARTER OF THE NORTHEAST QUARTER OF SECTION 28, TOWNSHIP 16 SOUTH, RANGE 2 EAST, SAN BERNARDINO MERIDIAN, IN THE COUNTY OF SAN DIEGO, STATE OF CALIFORNIA, ACCORDING TO OFFICIAL PLAT THEREOF, SAID STRIP OF LAND BEING 24.00 FEET WIDE, 12.00 FEET ON EACH SIDE OF THE FOLLOWING DESCRIBED CENTER LINES IN PARCELS A AND B:

### PARCEL A:

BEGINNING AT A POINT ON THE WEST LINE OF SAID NORTHWEST QUARTER OF THE SOUTHWEST QUARTER OF THE NORTHEAST QUARTER OF SECTION 28, DISTANT THEREON SOUTH 0°42'59" EAST (RECORD SOUTH 0°39'42" EAST), 933.47 FEET FROM THE NORTHWEST CORNER OF THE SOUTHWEST QUARTER OF THE NORTHWEST QUARTER OF THE NORTHWEST QUARTER OF SECTION 28; THENCE LEAVING SAID WEST LINE SOUTH 46°19'23" EAST, 28.42 FEET; THENCE SOUTH 60030'54" EAST, 38.15 FEET; THENCE SOUTH 10°40'51" WEST, 51.80 FEET; THENCE SOUTH 47°14'55" WEST, 57.95 FEET TO A POINT OF INTERSECTION ON SAID WEST LINE, DISTANT THEREON SOUTH 0°42'59" EAST, 128.65 FEET FROM THE POINT OF BEGINNING.

THE SIDELINES OF SAID EASEMENT ARE TO BE PROLONGED OR SHORTENED ON THE NORTH AND SOUTH SO AS TO TERMINATE AT SAID WEST LINE OF THE NORTHWEST QUARTER OF THE NORTHWEST QUARTER OF SECTION 28.

### PARCEL B:

COMMENCING AT THE NORTHWEST CORNER OF THE SOUTHWEST QUARTER OF THE NORTHWEST QUARTER OF THE NORTHEAST QUARTER OF SAID SECTION 28, BEING ALSO THE NORTHWEST CORNER OF THAT PARCEL OF LAND DESCRIBED IN A DEED TO CHARLES D. OLSEN AND CLARICE A. JOST, FILED IN THE OFFICE OF THE COUNTY RECORDER OF SAN DIEGO COUNTY, NOVEMBER 24, 1969 AS FILE/PAGE NO. 215094, SERIES 10, BOOK 1969 OF OFFICIAL RECORDS; FROM WHICH CORNER THE NORTH LINE OF SAID OLSEN AND JOST LAND BEARS SOUTH 89°35'08" EAST; THENCE SOUTH 0°42'59" EAST, (RECORD SOUTH 0°39'42" EAST), ALONG THE WEST LINE OF SAID OLSEN AND JOST LAND 188.85 FEET TO THE SOUTHWESTERLY CORNER THEREOF; THENCE SOUTH 89°35'08" EAST ALONG THE SOUTH LINE OF SAID OLSEN AND JOST LAND 76.82 FEET TO A POINT OF INTERSECTION ON THE ARC OF A 210.00 FOOT RADIUS CURVE, CONCAVE SOUTHEASTERLY, TO WHICH POINT A RADIAL LINE OF SAID CURVE BEARS NORTH 58°54'57" WEST; THENCE LEAVING SAID SOUTH LINE OF OLSEN AND JOST LAND, SOUTH WESTERLY ALONG THE ARC OF SAID CURVE THROUGH A CENTRAL ANGLE OF 2°47'00" A DISTANCE OF 10.20 FEET; THENCE SOUTH 28°18'03" WEST, 49.34 FEET; THENCE SOUTH 27°21'00" WEST, 101.39 FEET TO A POINT OF INTERSECTION WITH THE EAST LINE OF THE NORTHWEST QUARTER OF SAID SECTION 28 AND THE POINT OF BEGINNING OF THE HEREIN DESCRIBED CENTER LINE; THENCE CONTINUING SOUTH 27°21'00" WEST, 78.18 FEET; THENCE SOUTH 4°12'00" WEST, 46.50 FEET; THENCE SOUTH 4°37'41" EAST, 63.21 FEET; THENCE SOUTH 12°28'48" EAST, 53.27 FEET TO THE POINT OF BEGINNING OF A NON-TANGENT 50.00 FOOT RADIUS CURVE, CONCAVE WESTERLY AND TO WHICH POINT RADIAL LINE OF SAID CURVE BEARS NORTH 59002'34" EAST; THENCE SOUTHERLY AND SOUTHWESTERLY ALONG THE ARC OF SAID CURVE THROUGH A CENTRAL ANGLE OF 85°58'33", A DISTANCE OF 75.02 FEET TO A POINT OF REVERSE CURVATURE WITH A 36.333 FOOT RADIUS CURVE, CONCAVE EASTERLY; THENCE SOUTHWESTERLY, SOUTHERLY AND SOUTHEASTERLY ALONG THE ARC OF SAID 36.333 FOOT RADIUS CURVE THROUGH A CENTRAL ANGLE OF 98°20'51" A DISTANCE OF 62.37 FEET; THENCE SOUTH 43°19'44" EAST, 8.53 FEET TO A POINT ON THE ARC OF A 45.00 FOOT RADIUS CURVE, CONCAVE SOUTHEASTERLY, TO WHICH POINT A RADIAL LINE OF SAID CURVE BEARS NORTH 43°19'44" WEST; THENCE SOUTHWESTERLY AND SOUTHERLY ALONG THE ARC OF SAID 45.00 FOOT RADIUS CURVE THROUGH A CENTRAL ANGLE OF 45°10'41" A DISTANCE OF 35.48 FEET; THENCE SOUTH 1°29'35" WEST, 76.22 FEET TO THE BEGINNING OF A 170.00 FOOT RADIUS CURVE, CONCAVE NORTHEASTERLY; THENCE SOUTHERLY AND SOUTHEASTERLY ALONG THE ARC OF SAID CURVE THROUGH A CENTRAL ANGLE OF 47°48'58" A DISTANCE OF 141.87 FEET; THENCE SOUTH 46°19'23" EAST, 11.75 FEET TO A POINT OF INTERSECTION ON THE EAST LINE OF THE NORTHWEST QUARTER OF SECTION 28, WHICH POINT OF INTERSECTION IS SOUTH 0°42'59" EAST, ALONG SAID EAST LINE, 933.47 FEET FROM THE NORTHWEST CORNER OF THE SOUTHWEST QUARTER OF THE NORTHWEST QUARTER OF THE NORTHEAST QUARTER OF SAID SECTION 28.

THE SIDELINES OF SAID EASEMENT ARE TO BE PROLONGED OR SHORTENED SAID AS TO TERMINATE ON THE NORTH AND SOUTH AT THE EAST LINE OF THE NORTHWEST QUARTER OF SECTION 28.

# EXHIBIT "F" LEGAL DESCRIPTION

THE LAND REFERRED TO HEREIN BELOW IS SITUATED , IN THE COUNTY OF SAN DIEGO, STATE OF CALIFORNIA, AND IS DESCRIBED AS FOLLOWS:

#### PARCEL 1:

LOT 5 OF COUNTY OF SAN DIEGO <u>TRACT NO. 4842-1</u>, IN THE COUNTY OF SAN DIEGO, SAVINGS AND LOAN, ACCORDING TO <u>MAP THEREOF NO. 13674</u>, FILED IN THE OFFICE OF THE COUNTY RECORDER OF SAN DIEGO COUNTY NOVEMBER 3, 1998.

AN EASEMENT AND RIGHT OF WAY FOR ROAD AND UTILITY PURPOSES OVER A STRIP OF LAND 60 FEET IN WIDTH, BEING IN THE NORTHEAST QUARTER OF THE NORTHEAST QUARTER OF SECTION 28, TOWNSHIP 16 SOUTH, RANGE 2 EAST, SAN BERNARDINO BASE AND MERIDIAN, IN THE COUNTY OF SAN DIEGO, STATE 16 SOUTH, RANGE 2 EAST, SAN BERNARDINO BASE AND MERIDIAN, IN THE COUNTY OF SAN DIEGO, STATE OF CALIFORNIA, ACCORDING TO THE OFFICIAL PLAT THEREOF, THE CENTER LINE OF SAID STRIP OF LAND BEING DESCRIBED AS FOLLOWS: BEGINNING AT THE SOUTHEAST CORNER OF SAID NORTHEAST QUARTER OF THE NORTHEAST QUARTER; THENCE ALONG THE SOUTH LINE THEREOF NORTH 89° 31' 06" WEST 238.50 FEET TO THE TRUE POINT OF BEGINNING; THENCE NORTH 10° 30' WEST 70.34 FEET; THENCE NORTH 9° 55' EAST 321.03 FEET; THENCE NORTH 20° 55' EAST 180.85 FEET; THENCE NORTH 9° 05' WEST 252.12 FEET; THENCE NORTH 17° 35' WEST 195.57 FEET; THENCE NORTH 28° 55' WEST 160.13 FEET TO POINT "A" OF THIS DESCRIPTION; THENCE NORTH 6° 25' EAST 50 FEET; THENCE NORTH 26° 25' EAST 114.05 FEET TO THE NORTHERLY LINE OF SAID SECTION.

#### PARCEL 3:

AN EASEMENT AND RIGHT OF WAY FOR ROAD AND UTILITY PURPOSES OVER A STRIP OF LAND 60 FEET IN WIDTH, BEING IN THE NORTHEAST QUARTER OF THE NORTHEAST QUARTER OF SECTION 28, TOWNSHIP 16 SOUTH, RANGE 2 EAST, SAN BERNARDINO BASE AND MERIDIAN, IN THE COUNTY OF SAN DIEGO, STATE OF CALIFORNIA, ACCORDING TO THE OFFICIAL PLAT THEREOF, THE CENTER LINE OF SAID STRIP OF LAND BEING DESCRIBED AS FOLLOWS: BEGINNING AT SAID POINT "A", THENCE NORTH 50° 35' 20" WEST 140.29 FEET; THENCE NORTH 41° 17' 49" WEST 127.30 FEET TO THE NORTHERLY LINE OF SAID SECTION.

#### PARCEL 4:

AN EASEMENT AND RIGHT OF WAY FOR ROAD AND UTILITY PURPOSES OVER A STRIP OF LAND 60 FEET IN WIDTH LYING WITHIN THE SOUTHEAST QUARTER OF THE NORTHEAST QUARTER OF SECTION 28, TOWNSHIP 16 SOUTH, RANGE 2 EAST, SAN BERNARDINO MERIDIAN, IN THE COUNTY OF SAN DIEGO, STATE OF CALIFORNIA, ACCORDING TO THE OFFICIAL PLAT THEREOF, THE CENTER LINE OF SAID STRIP OF LAND BEING DESCRIBED AS FOLLOWS:

BEGINNING AT THE NORTHEAST CORNER OF SAID SOUTHEAST QUARTER OF THE NORTHEAST QUARTER; THENCE ALONG THE NORTH LINE THEREOF; NORTH 89° 31' 06" WEST 238.50 FEET TO THE TRUE POINT OF BEGINNING; THENCE SOUTH 10° 30' EAST 125 FEET TO THE NORTHERLY LINE OF LAWSON VALLEY ROAD.

# EXHIBIT "6"

### **LEGAL DESCRIPTION**

THE LAND REFERRED TO HEREIN BELOW IS SITUATED IN THE COUNTY OF SAN DIEGO, STATE OF CALIFORNIA, AND IS DESCRIBED AS FOLLOWS:

Those portions of Lots 9 and 10 of Peerless Orange Lands, in the County of San Diego, State of California, according to Map thereof No. 1247, filed in the Office of County Recorder of San Diego County, April 11, 1910, described as follows:

Commencing at the Southeast corner of Lot 11 of said Peerless Orange Lands; thence due west along the south line thereof, a distance of 262.86 feet to the southeast corner of land conveyed to James H. Sherwood and wife, by deed dated January 10, 1955 and recorded in Book 5503, Page 492 of Official Records; thence along the east line of said Sherwood's Land North 0°00'45" East, - record Equals North 0°02'50" East 375.69 feet to the Northeast corner thereof; thence along the North line of said land South 89°58'15" West - record equals North 89°58' West - 194,92 feet to the Southeast corner of land conveyed to Clayton O. Heffner and Wife, by Deed dated September 18, 1952 and recorded in Book 4597, Page 284 of Official Records; thence along the East line of said Heffner's Land North 00°03'30" East - record equals North 0°02' East - 100.00 feet to the Northeast Corner thereof, thence along the north line of said Heffner's Land North 89°56'30" West, 385.65 feet - record equals North 89°58' West, 385.85 feet - to the intersection with the Northwesterly line of said Lot 9; thence along said Northwesterly line North 44°53'30" East - record equals North 44°53'20" East - 31.01 feet to an intersection with a line which is parallel with and 22.00 feet Northerly of measured at right angles to said north line of Heffner's land; thence along said parallel line South 89°56'30" East, 270.78 feet; thence North 0°03'30" East, 60.00 feet to the true point of beginning; thence North 89°56'30" West 93.00 feet; thence North 73°25' West 95.15 feet to the intersection with said Northwesterly line of Lot 3; thence along said Northwestern with west line North 44°53'30" East, 110.00 feet to the Northwest corner of said Lot 10; thence along the North line of said Lot 10 South 89°57'30" East - record equals South 89° 58' East - 106.67 feet to an intersection with a line which bears North 0°03-30" East from the true point of beginning;" thence South 0°03'30" West, 105.09 feet to the true point of beginning.

APN: 400-031-12-00

# Exhibit "H"

### PARCEL A:

PARCEL 2 OF PARCEL MAP 15070, IN THE COUNTY OF SAN DIEGO, STATE OF CALIFORNIA, ACCORDING TO MAP THEREOF FILED IN THE OFFICE OF THE COUNTY RECORDER OF SAN DIEGO COUNTY, DECEMBER 18, 1987.

RESERVING THEREFROM AN EASEMENT FOR ROAD AND UTILITIES, OVER, UNDER, AND ACROSS THAT PORTION OF SAID PARCEL 2 DESIGNATED AND DELINEATED AS "PROPOSED 60.00' PRIVATE ROAD EASEMENT",

### PARCEL B:

AN EASEMENT FOR ROAD AND UTILITY PURPOSES OVER, UNDER AND ACROSS THOSE PORTIONS OF PARCELS 1, 3 AND 4 OF PARCEL MAP 15070, IN THE COUNTY OF SAN DIEGO, STATE OF CALIFORNIA, FILED IN THE OFFICE OF THE COUNTY RECORDER OF SAN DIEGO COUNTY, DECEMBER 18, 1987, DESIGNATED AND DELINEATED AS "PROPOSED 60.00" PRIVATE ROAD EASEMENT".

# EXHIBIT "\[ \sum\_{11}"

### LEGAL DESCRIPTION

THE LAND REFERRED TO HEREIN BELOW IS SITUATED IN THE COUNTY OF SAN DIEGO, STATE OF CALIFORNIA, AND IS DESCRIBED AS FOLLOWS:

### PARCEL 1:

LOTS 1 AND 20 OF COUNTY OF SAN DIEGO TRACI NO. 4842-1, IN THE COUNTY OF SAN DIEGO, STATE OF CALIFORNIA, SAVINGS AND LOAN, ACCORDING TO MAP THEREOF NO, 13674, FILED IN THE OFFICE OF THE COUNTY RECORDER OF SAN DIEGO COUNTY NOVEMBER 3, 1998.

#### PARCEL 2:

AN EASEMENT AND RIGHT OF WAY FOR ROAD AND UTILITY PURPOSES OVER A STRIP OF LAND 60 FEET IN WIDTH, BEING IN THE NORTHEAST QUARTER OF THE NORTHEAST QUARTER OF SECTION 28, TOWNSHIP 16 SOUTH, RANGE 2 EAST, SAN BERNARDINO BASE AND MERIDIAN, IN THE COUNTY OF SAN DIEGO, STATE OF CALIFORNIA, ACCORDING TO THE OFFICIAL PLAT THEREOF, THE CENTER LINE OF SAID STRIP OF LAND BEING DESCRIBED AS FOLLOWS: BEGINNING AT THE SOUTHEAST CORNER OF SAID NORTHEAST QUARTER OF THE NORTHEAST QUARTER; THENCE ALONG THE SOUTH LINE THEREOF NORTH 89° 31' 06" WEST 238.50 FEET TO THE TRUE POINT OF BEGINNING; THENCE NORTH 10° 30' WEST 70.34 FEET, THENCE NORTH 9° 55' EAST 321.03 FEET; THENCE NORTH 20° 55' EAST 180.85 FEET; THENCE NORTH 9° 05' WEST 252.12 FEET; THENCE NORTH 17° 35' WEST 195.57 FEET; THENCE NORTH 28° 55' WEST 160.13 FEET TO POINT "A" OF THIS DESCRIPTION; THENCE NORTH 6° 25' EAST 50 FEET; THENCE NORTH 26° 25' EAST 114.05 FEET TO THE NORTHERLY LINE OF SAID SECTION.

### PARCEL 3:

AN EASEMENT AND RIGHT OF WAY FOR ROAD AND UTILITY PURPOSES OVER A STRIP OF LAND 60 FEET IN WIDTH, BEING IN THE NORTHEAST QUARTER OF THE NORTHEAST QUARTER OF SECTION 28, TOWNSHIP 16 SOUTH, RANGE 2 EAST, SAN BERNARDINO BASE AND MERIDIAN, IN THE COUNTY OF SAN DIEGO. STATE OF CALIFORNIA, ACCORDING TO THE OFFICIAL PLAT THEREOF, THE CENTER LINE OF SAID STRIP OF LAND BEING DESCRIBED AS FOLLOWS: BEGINNING AT SAID POINT "A"; THENCE NORTH 50° 35' 20" WEST 140.29 FEET; THENCE NORTH 41° 17' 49' WEST 127.30 FEET TO THE NORTHERLY LINE OF SAID SECTION.

### PARCEL 4:

AN EASEMENT AND RIGHT OF WAY FOR ROAD AND UTILITY PURPOSES OVER A STRIP OF LAND 60 FEET IN WIDTH LYING WITHIN THE SOUTHEAST QUARTER OF THE NORTHEAST QUARTER OF SECTION 28, TOWNSHIP 28, TOWNSHIP 16 SOUTH, RANGE 2 EAST, SAN BERNARDINO MERIDIAN, IN THE COUNTY OF SAN DIEGO, STATE OF CALIFORNIA, ACCORDING TO THE OFFICIAL PLAT THEREOF, THE CENTER LINE OF SAID STRIP OF LAND BEING DESCRIBED AS FOLLOWS:

BEGINNING AT THE NORTHEAST CORNER OF SAID SOUTHEAST QUARTER OF THE NORTHEAST QUARTER; THENCE ALONG THE NORTH LINE THEREOF; NORTH 89° 31' 06" WEST 238.50 FEET TO THE TRUE POINT OF BEGINNING; THENCE SOUTH 10° 30' EAST 125 FEET TO THE NORTHERLY LINE OF LAWSON VALLEY ROAD.

# Exhibit "J"

### PARCEL A:

THE NORTHEAST QUARTER OF THE NORTHWEST QUARTER OF SECTION 21, TOWNSHIP 16 SOUTH, RANGE 2 EAST, SAN BERNARDINO MERIDIAN, IN THE COUNTY OF SAN DIEGO, STATE OF CALIFORNIA, ACCORDING TO THE OFFICIAL PLAT THEREOF, AS DESCRIBED IN PARCEL "A" OF CERTIFICATE OF COMPLIANCE RECORDED DECEMBER 19, 1991 AS FILE NO. 1991-0659901 OF OFFICIAL RECORDS.

### PARCEL B-1:

THE SOUTHWEST QUARTER OF THE NORTHEAST QUARTER, AND THE EAST QUARTER OF THE SOUTHEAST QUARTER OF THE NORTHWEST QUARTER OF SECTION 21, TOWNSHIP 16 SOUTH, RANGE 2 EAST, SAN BERNARDINO MERIDIAN, IN THE COUNTY OF SAN DIEGO, STATE OF CALIFORNIA, ACCORDING TO THE OFFICIAL PLAT THEREOF, TOGETHER WITH THE SOUTHERLY 150 FEET OF THE SOUTHEAST QUARTER OF THE NORTHEAST QUARTER OF SECTION 21, TOWNSHIP 16 SOUTH, RANGE 2 EAST, AND THE SOUTHERLY 150 FEET OF THE WEST HALF OF THE SOUTHWEST QUARTER OF THE NORTHWEST QUARTER OF SECTION 22, TOWNSHIP 16 SOUTH, RANGE 2 EAST, SAN BERNARDINO MERIDIAN, IN SAID COUNTY OF SAN DIEGO, STATE OF CALIFORNIA, ACCORDING TO THE OFFICIAL PLAT THEREOF.

ALSO TOGETHER WITH THE SOUTHERLY 150 FEET OF THE WESTERLY 300 FEET (MEASURED ALONG THE SOUTHERLY LINE) OF THE EAST HALF OF THE SOUTHWEST QUARTER OF THE NORTHWEST QUARTER OF SECTION 22, TOWNSHIP 16 SOUTH, RANGE 2 EAST, SAN BERNARDINO MERIDIAN, IN THE COUNTY OF SAN DIEGO, STATE OF CALIFORNIA, ACCORDING TO THE OFFICIAL PLAT THEREOF.

SAID PARCEL BEING DESCRIBED AS PARCEL "B" OF CERTIFICATE OF COMPLIANCE RECORDED DECEMBER 19, 1991 AS FILE NO. 1991-0659901 OF OFFICIAL RECORDS.

### PARCEL B-2:

AN EASEMENT AND RIGHT OF WAY FOR ROAD PURPOSES OVER A STRIP OF LAND 30 FEET IN WIDTH LYING 15 FEET ON EACH SIDE OF THE CENTER LINE OF THAT CERTAIN TRAVELED ROAD (AS SAID ROAD WAS LOCATED ON JANUARY 4, 1957), CROSSING THE SOUTHERLY PORTION OF THE EAST HALF OF THE SOUTHWEST QUARTER OF THE NORTHWEST QUARTER OF SECTION 22, TOWNSHIP 16 SOUTH, RANGE 2 EAST, SAN BERNARDINO BASE AND MERIDIAN, IN THE COUNTY OF SAN DIEGO, STATE OF CALIFORNIA, ACCORDING TO THE OFFICIAL PLAT THEREOF, IN A GENERAL EASTERLY AND WESTERLY DIRECTION.

EXCEPTING THEREFROM ANY PORTION THEREOF LYING WITHIN THAT PORTION OF THE EAST HALF OF THE SOUTHWEST QUARTER OF SAID NORTHWEST QUARTER DESCRIBED AS FOLLOWS:

BEGINNING AT A POINT ON THE WESTERLY LINE OF THE EAST HALF OF THE SOUTHWEST QUARTER OF THE NORTHWEST QUARTER OF SAID SECTION 22 DISTANT THEREON 1300 FEET NORTHERLY FROM THE SOUTHWEST CORNER OF SAID EAST HALF; THENCE EASTERLY ALONG A LINE PARALLEL WITH THE SOUTHERLY LINE OF SAID NORTHWEST QUARTER A DISTANCE OF 262.00 FEET; THENCE SOUTHWESTERLY ALONG A STRAIGHT LINE 362 FEET TO A POINT ON THE WESTERLY LINE OF THE EAST HALF OF THE SOUTHWEST QUARTER OF THE NORTHWEST QUARTER OF SAID SECTION 22 DISTANT THEREON 250 FEET SOUTHERLY FROM THE POINT OF BEGINNING; THENCE NORTHERLY ALONG SAID WESTERLY LINE 250 FEET TO THE POINT OF BEGINNING.

SAID EASEMENT AND RIGHT OF WAY IS HEREBY DECLARED TO BE APPURTENANT TO AND IS FOR THE USE AND BENEFIT OF THE PRESENT AND FUTURE OWNER OR OWNERS, OF ALL OR ANY PART OR PORTIONS OF THE SOUTHEAST QUARTER OF THE NORTHEAST QUARTER OF SECTION 21, AND THE WEST HALF OF THE SOUTHWEST QUARTER OF THE NORTHWEST QUARTER OF SECTION 22 IN SAID TOWNSHIP 16 SOUTH, RANGE 2 EAST.