Prepared For: Lawyers Title Lawyers Title Co.

Lawyers Title

9095 Rio San Diego 4th Fl San Diego, CA 92108 Phone: (800) 464-8444 Fax: (858) 650-3939

Property Address:

DOUBLE LYNN LN

JAMUL, CA 91935

Assessor's Parcel No: 599-290-07-00

Title Representative:

Thank You For Choosing Lawyers Title

This title information has been furnished without charge by Lawyers Title in conformance with the rules established by the California Insurance Commissioner, who urges you to shop for the best service available and compare charges and fees for title insurance and other services associated with the purchase or sale of a home.

This information is provided as an accommodation only. The infomation contained herein is not a complete statement or representation of the status of title to the property in question and no assurances are made or liability assumed as to the accuracy thereof. If you wish protection against loss with respect to the status of title, you should obtain a commitment, binder or policy of title insurance.

Data Deemed Reliable, But Not Guaranteed. Copyright © 2004-2020 Lender Processing Services, Inc. All Rights Reserved. All other trademarks and copyrights are the property of their respective holders.

Customer Service Rep: Vijayakumar Nalipireddy



Property Information

Primary Owner : Secondary Owner : Site Address : Mailing Address :	FIRST AMERICAN TRUST TR NO (82-0255) 00 N/A DOUBLE LYNN LN JAMUL, CA 91935- PO BOX 267 SANTA ANA, CA 92702	
Assessor Parcel Number :	599-290-07-00	
CountyName :	San Diego	
Tax Account ID :		
Phone :	N/A	
Census Tract :	N/A	
Housing Tract Number :	14533	
Lot Number :	7	
Page Grid :	-	
Legal Description :	Lot: 7 ; Tract No: 14533 ; Abbreviated Description: LOT:7 TR 14533 LOT 7 MAP REF:014533	TR#:14533

Property Characteristics

Bedrooms :	0	Year Built :	N/A	Square Feet :	0
Bathrooms :	0.0	Garage :	N/A	Lot size :	8.17 AC
Partial Bath :	0	Fireplace :	N/A	Number of Units :	0
Total Rooms :	0	Pool/Spa :	Ν	Use Code :	Residential-Vacant Land
Zoning :	R-1:SINGLE				

- Sale/Loan Information

Transfer Date : Transfer Value : N/A First Loan Amt : N/A Document # : Cost/Sq Feet : N/A Lender :

Assessment/Tax Information -

Assessed Value :	\$31,248	Tax Amount :	\$373.88
Land Value :	\$31,248	Tax Status :	Current
Improvement Value :	\$0	Tax Rate Area :	79-002
Percent Improvement :	0 %	Homeowner Exemption :	Ν

Data Deemed Reliable, But Not Guaranteed.

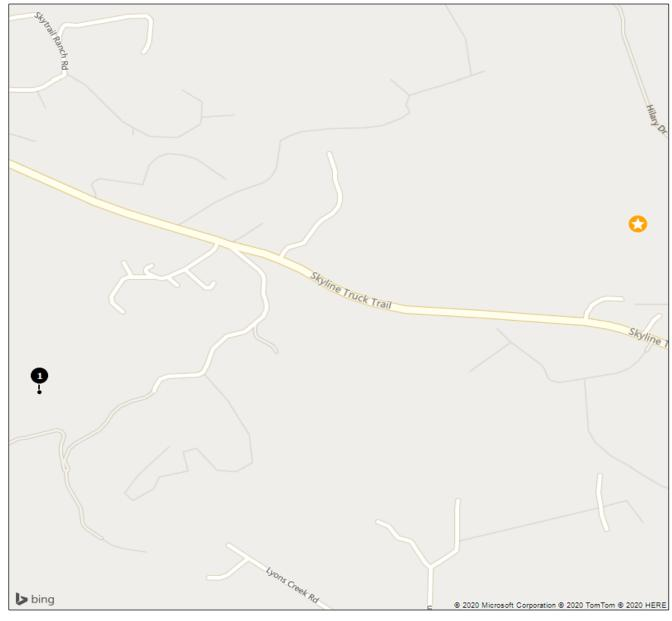
Copyright © 2004-2020 Lender Processing Services, Inc. All Rights Reserved. All other trademarks and copyrights are the property of their 11/07/2020 03:05:23 AM Customer Service Rep:Vijayakumar Nalipireddy



Prior Transfer

Recording Date: Price: First TD:	02/19/20	03	Document #: Document Type: Type of Sale:	N/A Price Per Public Records
Lender Name:	N/A			
Buyer Name: Buyer Vesting:	N/A			
Sell Name:	N/A			
City/Muni/Twp:	N/A			
Legal:	LOT:7	TR#:14533	TR 14533 LOT 7 MAP REF:014533	

DOUBLE LYNN LN JAMUL, CA 91935-



1. 17097 Skyline Truck Trl, Jamul 06/05/2020 \$215,000

Data Deemed Reliable, But Not Guaranteed.



Criteria Selected:

Searched by Radius: 1 Mile Date Range: 5/17/2019 to 11/7/2020 Land Use: Same as Subject

Area Sales Analysis

	Low	Median	High
Bedrooms:	0	0	0
Baths:	0	0	0
Lot Size:	8	8	8
Living Area (SqFt):			
Sale Price:	\$215,000	\$215,000	\$215,000
Year Built:			
Age:			

Sale Date:	N/A	Year Built:	N/A	Price:	N/A	Pool: N
Lot Size:	8.17 AC	Square Feet:	N/A	\$/SF:	N/A	BR/Bth: 0/0.0

Comparable Sales Data


No.	Address		Date	Price	Loan	\$/SF	SqFt	BR/Bth	Year Built	Lot Size	Pool
1	17097 SKYL JAMUL, CA	NE TRUCK TRL 91935	06/05/2020	\$215,000	\$0	\$0	0	0		8.23 SF	N/A
	Owner: APN: Legal: Land Use:	LEWALLEN, DAV 599-051-13-00 Lot:2 Subdivision Residential-Vaca	PARCEL MA	P NO 3224 M	lap Ref:DOC	ent #: 20 1974-30)20-028)1799	8547	CONSTRUCT		erty.



SAN DIEGO FINANCIAL SER AMMUNITION RD FALLBROOK, CA 92028 APN: 104-161-37-00 Telephone: Square Feet: 0 Year Built: Sale Date: Land Use: Industrial-Vacar	Bedrooms: Bathrooms: Lot size: Garage:	0 0 29,185	NEW DALE W & MARION HILBERT DR FALLBROOK, CA 92028 APN: 103-010-29-00 Telephone: Square Feet: 0 Year Built: Sale Date: 02/02/1979 Land Use: Agricultural	Bedrooms: 0 Bathrooms: 0 Lot size: 6 Garage:
MOON VALLEY NURSERY LU RAINBOW GLN FALLBROOK, CA 92028 APN: 102-721-05-00 Telephone: Square Feet: 0 Year Built: Sale Date: Land Use: Residential-Vac	Bedrooms: Bathrooms: Lot size: Garage:	0 0 5	MOON VALLEY NURSER RAINBOW GLEN RD FALLBROOK, CA 92028 APN: 102-721-04-00 Telephone: Square Feet: 0 Year Built: Sale Date: Land Use: Residential	-
MCCLAIN HALEY R GAVILAN MOUNTAIN RD FALLBROOK, CA 92028 APN: 102-640-05-00 Telephone: Square Feet: 0 Year Built: Sale Date: Land Use: Agricultural-Unit	Bedrooms: Bathrooms: Lot size: Garage: mproved Vacant L	5	PATTON RICHARD D GAVILAN MOUNTAIN RI FALLBROOK, CA 92028 APN: 102-640-03-00 Telephone: Square Feet: 0 Year Built: Sale Date: 12/31/1976 Land Use: Orchard (fr	Bedrooms: 0 Bathrooms: 0 Lot size: 22 Garage:
EVANS CLAUDIA A GAVILAN MOUNTAIN RD FALLBROOK, CA 92028 APN: 102-620-19-00 Telephone: Square Feet: 0 Year Built: Sale Date: 08/30/2002 Land Use: Residential-Vac	Bedrooms: Bathrooms: Lot size: Garage: ant Land	0 0 5	LOOKOUT MOUNTAIN R FALLBROOK, CA 92028 APN: 102-571-04-00 Telephone: Square Feet: 0 Year Built: Sale Date: 05/29/1997	Bedrooms: 0 Bathrooms: 0 Lot size: 11 Garage:
CZIRAKI FAMILY TRUST (04- 5TH ST FALLBROOK, CA 92028 APN: 102-530-18-00 Telephone: Square Feet: 0 Year Built: Sale Date: 04/24/2007 Land Use: Agricultural-Unit	23-07) Bedrooms: Bathrooms: Lot size: Garage: mproved Vacant L	10	ALLISON FAMILY TRUST VISTA DEL RIO FALLBROOK, CA 92028 APN: 102-521-28-00 Telephone: Square Feet: 0 Year Built: Sale Date: Land Use: Residential	

Data Deemed Reliable, But Not Guaranteed.





DOUBLE LYNN LN JAMUL, CA 91935-

 Data Deemed Reliable, But Not Guaranteed.

 Copyright © 2004-2020 Lender Processing Services, Inc. All Rights Reserved. All other trademarks and copyrights are the property of their respective holders.

 11/07/2020 03:05:24 AM
 Customer Service Rep: Vijayakumar

San Diego, California Searched: 599-290-07-00 Non-Order Search Tax Year: Tax Cover: Searched By: Searched On: 2020-2021 10/30/2020 RAJASEKHARA REDDY 11/6/2020 2:40 PM

Company: LAWYERS TITLE INSURANCE COMPANY | 6303-SAN DIEGO OPS | 31 | CRN: 00063-00003

APN:	599-290-07-00							
	CO OF SD TCT#5002-	1 014533 LOT	7					
	DOUBLE LYNN LN	101000 201						
	UNINCORPORATED - COUNTY OF SAN DIEGO							
2	P O BOX 267 SANTA ANA CA 92702							
_	FIRST AMERICAN T							
	Lot 7 Tract 14533							
	-0000					00/10/0000		
Tax Rate Area:	79002	T 1	Value	21 2 40 00	Conveyance Date:	02/19/2003		
		Land:		31,248.00		184098		
Use Code:		Improvements			Date Transfer Acquired:			
		Personal Prope	erty:		Vesting:			
Region Code:		Fixtures:			Year Built:			
Flood Zone:		Inventory:			Year Last Modified:			
Zoning Code:								
Taxability Code:			Exemptions					
		Homeowner:			Square Foota	ge		
Tax Rate:	1.182590 %	Inventory:			Land:			
		Personal Prope	erty:		Improvements:			
		Religious:						
Bill #:		All Other:			Tax Defaulted:			
Issue Date:		Net Taxable	e Value:	31,248.00	Total Tax:	373.88		
Installment	Amount	Penalty	Due Date	Status	Payment Date	Balance		
1st	186.94	18.69	12/10/2020	UNPAI	,	186.94		
2nd	186.94	28.69	04/10/2021	UNPAI		186.94		
	2000 -	_0.02	0 11 201 2022	0112122	Total Balance:	373.88		
		_						
Parcel Status:		Exempt: N	NO	С	ommon Area:			
Account	Special Lier	n Description				Amount		
511913	CO MOSQ	UITO/RAT C	TRL			2.28		
511914	MOSQUIT	O VECTOR O	CONT			2.08		
Underlying Parcels:		Future Parcels:			Related Parcels:			
599-061-27-00								
Open Orders								
Company	Department	Title	Unit	Order No	o. Date Crea	nted		
Lawyers Title Insuranc	e 6303-SAN DIEGO	OPS 31		32033448	81 08/14/2020	0		
Company								

THE INFORMATION PROVIDED IS A SUMMARIZED SEARCH OF OUR RECORDS. BLACK KNIGHT DOES NOT WARR

ANT NOR GUARANTEE THE ACCURACY NOR COMPLETENESS OF THE INFORMATION SHOWN. A FULL/EXTENDED TAX SEARCH IS RECOMMENDED.

*** END OF REPORT ***

RECORDING REQUESTED BY:	
Clerk of the Board of Supervisors	DOC # 2003-0184098
AND WHEN RECORDED, MAIL TO:	FEB 19, 2003 9:46 AM
The Mail Stop: A-45	SAN DIEGO COUNTY RECORDER'S OFFICE GREGORY J. SMITH, COUNTY RECORDER FEES: 0.00
FOR THE BENEFIT OF THE COUNTY	This space for recorder's use only
County of San Diego Tract	DEED, TAX APN: 599-061-27-00 No. 5002-1, Dulzura, 1/15/03 (8) I document title on this line)

This page added to provide adequate space for recording information (Additional recording fee applies)

02/98 Rec. From #R25 I.

-

10159

UPON RECORDING RETURN TO:

E. A. Markworth, Trust Officer First American Trust, FSB P. O. Box 267 Santa Ana, CA 92701 (714) 647-2756 TAX APN: 599-06/-27

THE UNDERSIGNED GRANTOR DECLARES DOCUMENTARY TRANSFER TAX IS S Not Applicable

_____ computed on full value of property conveyed, or,

computed on full value less value of liens or encumbrances remaining at time of sale,

unincorporated area; City of _____, and

GRANT DEED

(Transfer to a Land Trust)

FOR VALUABLE CONSIDERATION, Receipt of which is hereby acknowledged,

Paul W. Dunn and Joan M. Dunn, Trustees of the Paul W. Dunn and Joan M. Dunn Trust, U/D/T May 13, 1970

does hereby remise(s), release(s) and forever deed to:

FIRST AMERICAN TRUST, FSB, Trustee under Trust No. 82-0255-00

the following described real property in the, County of San Diego, State of California:

AS DESCRIBED ON EXHIBIT "A" ATTACHED HERETO AND MADE A PART HEREOF


December 10,2002 Dated:

STATE OF CALIFORNIA) SS COUNTY OF SAN DIEGO

Paul W. Dunn and Joan M. Dunn, Trustees of the Paul W. Dunn and Joan M. Dunn Trust U/D/T May 13, 1970

Rv^{*} Trustee

Joan M. Dunn, Trustee



personally known to me (or proved to me on the basis of satisfactory evidence) to be the person(s) whose name(s) jd/are subscribed to the within instrument and acknowledged to me that be/stac/they executed the same in be/stac/their authorized capacity(ies), and that by hts/her/their signature(s) on the instrument the person(s) or the entity upon behalf of which the person(s) acted, executed the instrument.

WITNESS my hand and official seal Signature

MAIL TAX STATEMENTS TO: Same as Above





ATTACHMENT E

10160

EXHIBIT "A"

PARCEL A:

PARCEL B:

AN EASEMENT FOR ROAD AND UTILITY PURPOSES OVER THE PORTION OF PARCEL 1 OF PARCEL MAP NO. 15068, IN THE COUNTY OF SAN DIEGO, STATE OF CALIFORNIA, FILED IN THE OFFICE OF THE COUNTY RECORDER OF SAN DIEGO COUNTY, DESIGNATED WISECARVER LANE 40 FEET WIDE AND THE PORTION OF SAID PARCEL 1 DESIGNATED WISECARVER TRUCK TRAIL 40 FEET WIDE, LYING SOUTHWESTERLY OF A RADIAL LINE BEING NORTH 31° 53' 06" WEST TO A 300 FOOT RADIUS CURVE AS SHOWN ON SAID PARCEL MAP.