Prepared For: Lawyers Title Lawyers Title Co.

Lawyers Title

9095 Rio San Diego 4th Fl San Diego, CA 92108 Phone: (800) 464-8444 Fax: (858) 650-3939

Property Address:

LAZAROFF LN

JAMUL, CA 91935

Assessor's Parcel No: 521-150-05-00

Title Representative:

Thank You For Choosing Lawyers Title

This title information has been furnished without charge by Lawyers Title in conformance with the rules established by the California Insurance Commissioner, who urges you to shop for the best service available and compare charges and fees for title insurance and other services associated with the purchase or sale of a home.

This information is provided as an accommodation only. The infomation contained herein is not a complete statement or representation of the status of title to the property in question and no assurances are made or liability assumed as to the accuracy thereof. If you wish protection against loss with respect to the status of title, you should obtain a commitment, binder or policy of title insurance.

Data Deemed Reliable, But Not Guaranteed. Copyright © 2004-2020 Lender Processing Services, Inc. All Rights Reserved. All other trademarks and copyrights are the property of their respective holders.

Customer Service Rep: Vijayakumar Nalipireddy



Property Information

Primary Owner : Secondary Owner : Site Address : Mailing Address :	DUNN PAUL W & JOAN M TRUST (05-13-70) N/A LAZAROFF LN JAMUL, CA 91935- 2664 WILDWIND DR EL CAJON, CA 92019	
Assessor Parcel Number :	521-150-05-00	
CountyName :	San Diego	
Tax Account ID :		
Phone :	N/A	
Census Tract :	0213.02	
Housing Tract Number :	13674	
Lot Number :	5	
Page Grid :	• ·	
Legal Description :	Lot: 5 ; Tract No: 13674 ; Abbreviated Description: LOT:5 TR 13674 LOT 5 MAP REF:013674	TR#:13674

Property Characteristics

Bedrooms :	0	Year Built :	N/A	Square Feet :	0
Bathrooms :	0.0	Garage :	N/A	Lot size :	8.57 AC
Partial Bath :	0	Fireplace :	N/A	Number of Units :	0
Total Rooms :	0	Pool/Spa :	Ν	Use Code :	Residential-Vacant Land
Zoning :	R-1:SINGLE				

- Sale/Loan Information -

Transfer Date : 10/23/2018 Transfer Value : \$117,000 First Loan Amt : N/A Document # : 2018-0440458 Cost/Sq Feet : N/A Lender :

Assessment/Tax Information -

Assessed Value :	\$119,340	Tax Amount :	\$1,459.66
Land Value :	\$119,340	Tax Status :	Current
Improvement Value :	\$0	Tax Rate Area :	79-021
Percent Improvement :	0 %	Homeowner Exemption :	Ν

Data Deemed Reliable, But Not Guaranteed.

Copyright © 2004-2020 Lender Processing Services, Inc. All Rights Reserved. All other trademarks and copyrights are the property of their 11/07/2020 03:08:57 AM Customer Service Rep:Vijayakumar Nalipireddy



Rounded from Tax

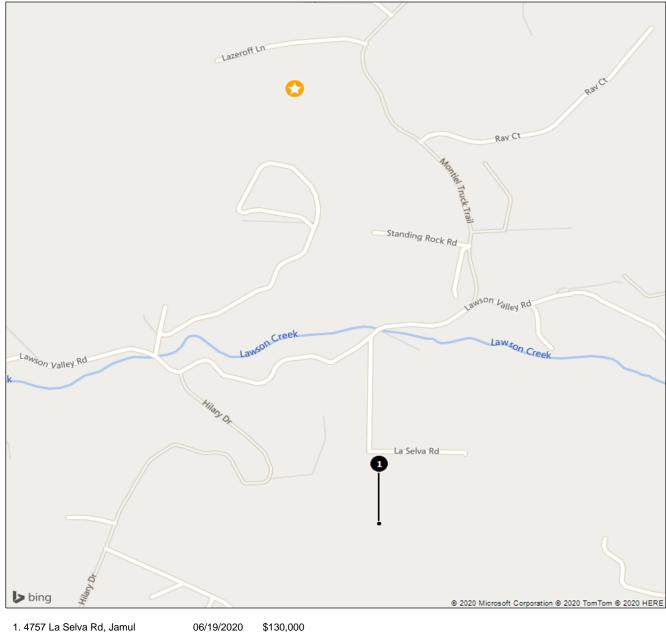
Prior Transfer

Recording Date: Price: First TD: Lender Name:	10/23/2018 \$117,000	Document #: Document Type: Type of Sale:	2018-0440458 Grant Deed Sales Price Rou
Buyer Name: Buyer Vesting: Sell Name: City/Muni/Twp: Legal:	DUNN, PAUL W; DUNN, JOAN M Trust CHABAD OF CALIFORNIA, EL CAJON LOT:5 CITY:UNINCORPORATED TR#:484	2-1 MAP REF:MAP	13674

Mortgage Record

0 0				
Recording Date: Loan Amount: TD Due Date:	07/11/2018 \$27,000	Document #: Loan Type: Type of Financing:	2018-0282318 Unknown	
Lender Name: Lender Type: Buyer Vesting: Vesting:	NORBERG REVOCABLE DECLATION OF Other (company or corporation) CHABACI OF CALIFORNIA,			

LAZAROFF LN JAMUL, CA 91935-



1. 4757 La Selva Rd, Jamul 06/19/2020

Data Deemed Reliable, But Not Guaranteed.



Criteria Selected:

Searched by Radius: 1 Mile Date Range: 5/17/2019 to 11/7/2020 Land Use: Same as Subject

Area Sales Analysis

	Low	Median	1	High				
Bedrooms:	0	C)	0				
Baths:	0	C)	0				
Lot Size:	11	11		11				
Living Area (SqFt):								
Sale Price:	\$130,000	\$130,000)	\$130,000				
Year Built:								
Age:								
Subject Property								
Sale Date: 10/23/2018	Year Built:	N/A	Price:	\$117,000	Pool	: N		
Lot Size: 8.57 AC	Square Feet:	N/A	\$/SF:	N/A	BR/E	3th: 0/0.0		
Comparable Sales Data								
No. Address	Date	Price	Loan	\$/SF SqFt	BR/Bth Y	ear Built	Lot Size	Pool

No.	Address		Date	Price	Loan	\$/SF	SqFt	BR/Bth	Year Built	Lot Size	Pool
1	4757 LA SEL JAMUL, CA		06/19/2020	\$130,000	\$0	\$0	0	0		10.67 SF	N/A
	Owner: APN: Legal: Land Use:	LUTTRELL, PAU 522-042-52-00 Lot:1 Subdivision Residential-Vaca	PARCEL MAI	P 18368 Map		ent #: 20 -740856	020-032 City/Mu	ini/Twp:U			erty.




CHABAD OF CALIFORNIA RAV CT JAMUL, CA 91935 APN: 521-150-11-00 Bedrooms: 0	CHABAD OF CALIFORNIA LAZAROFF LN JAMUL, CA 91935 APN: 521-150-04-00 Bedrooms: 0
Telephone:Bathrooms:0Square Feet:0Lot size:8Year Built:Garage:Sale Date:02/21/2008Land Use:Residential-Vacant Land	Telephone:Bathrooms:0Square Feet:0Lot size:9Year Built:Garage:Sale Date:02/21/2008Land Use:Residential-Vacant Land
ALONSO RODOLFO & ADELINALAZAROFF LNJAMUL, CA 91935APN: 521-150-02-00Bedrooms: 0Telephone:Bathrooms: 0Square Feet: 0Lot size: 9Year Built:Garage:Sale Date:Land Use:Residential-Vacant Land	CHABAD OF CALIFORNIARAV CTJAMUL, CA 91935APN: 521-150-12-00Bedrooms: 0Telephone:Bathrooms: 0Square Feet: 0Lot size: 8Year Built:Garage:Sale Date:02/21/2008Land Use:Residential-Vacant Land
WALLACE STEVEN & ARACELY17491 MONTIEL TRUCK TRLJAMUL, CA 91935APN: 521-150-06-00Bedrooms: 3Telephone:Bathrooms: 2Square Feet: 2,270Lot size: 9Year Built:2018Sale Date:Land Use:Land Use:Mobile home	CHABAD OF CALIFORNIALAZAROFF LNJAMUL, CA 91935APN: 521-150-03-00Bedrooms: 0Telephone:Bathrooms: 0Square Feet: 0Lot size: 9Year Built:Garage:Sale Date:02/21/2008Land Use:Residential-Vacant Land
RODRIGUEZ JUAN & SOFIA A DMONTIEL TRUCK TRLJAMUL, CA 91935APN: 521-150-16-00Bedrooms:0Telephone:Bathrooms:0Square Feet:0Lot size:9Year Built:Garage:Sale Date:Land Use:Residential-Vacant Land	CHABAD OF CALIFORNIARAV CTJAMUL, CA 91935APN: 521-150-10-00Bedrooms: 0Telephone:Bathrooms: 0Square Feet: 0Lot size: 13Year Built:Garage:Sale Date:02/21/2008Land Use:Residential-Vacant Land
CHABAD OF CALIFORNIARAV CTJAMUL, CA 91935APN: 521-150-09-00Bedrooms: 0Telephone:Bathrooms: 0Square Feet: 0Lot size: 16Year Built:Garage:Sale Date:02/21/2008Land Use:Residential-Vacant Land	CHABAD OF CALIFORNIARAV CTJAMUL, CA 91935APN: 521-150-07-00Bedrooms: 0Telephone:Bathrooms: 0Square Feet: 0Lot size: 10Year Built:Garage:Sale Date:02/21/2008Land Use:Residential-Vacant Land

Data Deemed Reliable, But Not Guaranteed.

Copyright © 2004-2020 Lender Processing Services, Inc. All Rights Reserved. All other trademarks and copyrights are the property of their respective holders. 11/07/2020 03:08:58 AM Customer Service Rep: Vijayakumar





LAZAROFF LN JAMUL, CA 91935-

Data Deemed Reliable, But Not Guaranteed. Copyright © 2004-2020 Lender Processing Services, Inc. All Rights Reserved. All other trademarks and copyrights are the property of their respective holders. 11/07/2020 03:08:58 AM Customer Service Rep: Vijayakumar San Diego, California Searched: 521-150-05-00 Non-Order Search



Tax Year: Tax Cover: Searched By: Searched On: 2020-2021 10/30/2020 RAJASEKHARA REDDY 11/6/2020 2:46 PM

Company: LAWYERS TITLE INSURANCE COMPANY | 6303-SAN DIEGO OPS | 31 | CRN: 00063-00003

APN:	521-150-05-00					
Described As:	CO OF SD TCT#4842-	.1 013674 LOT	5			
Address:	LAZAROFF LN	1013074 201	0			
City:	UNINCORPORATED		F SAN DIFCO			
Billing Address:	2864 WILDWIND DR					
Assessed Owner(s):	DUNN PAUL W & JO					
Search As:	Lot 5 Tract 13674		03-13-70			
Sourch Ths.	2000 11400 1007 1					
Tax Rate Area:	79021		Value		Conveyance Date:	10/23/2018
		Land:		119,340.00	Conveying Instrument:	440458
Use Code:	110	Improvements	:		Date Transfer Acquired:	
VACANT R	RESIDENTIAL	Personal Prope	erty:		Vesting:	
Region Code:		Fixtures:	-		Year Built:	
Flood Zone:		Inventory:			Year Last Modified:	
Zoning Code:	SINGLE FAMILY	-				
-	RESIDENTIAL		Exemptions			
Taxability Code:		Homeowner:	•		Square Foot	age
		Inventory:			Land:	-
Tax Rate:	1.182590 %	Personal Prope	erty:		Improvements:	
		Religious:	-		-	
		All Other:			Tax Defaulted:	
Bill #:		Net Taxable	e Value:	119,340.00	Total Tax:	1,459.66
Issue Date:						·
T 11	A	D 1(Dec Dete	<u><u>G</u>(- (</u>	December 1 Decks	D - 1
Installment	Amount	Penalty	Due Date	Status		Balance
1st	729.83	72.98	12/10/2020	UNPAI		729.83
2nd	729.83	82.98	04/10/2021	UNPAI		729.83
					Total Balance:	1,459.66
Parcel Status:		Exempt: N	10	С	ommon Area:	
		I				
Account	Special Lier	n Description				Amount
277701	MONTIEL	RD IMP/MA	INT			44.00
511913	CO MOSQ	UITO/RAT C	ГRL			2.28
511914	MOSQUII	O VECTOR O	CONT			2.08
Underlying Parcels:		Future Parcels:			Related Parcels:	
521-100-09-00		Future Farceis.			Related Farcels.	
Open Orders						
Company	Department	Title	Unit	Order N	o. Date Cre	eated
	Builder Services -					16

THE INFORMATION PROVIDED IS A SUMMARIZED SEARCH OF OUR RECORDS. BLACK KNIGHT DOES NOT WARRANT NOR GUARANTEE THE ACCURACY NOR COMPLETENESS OF THE INFORMATION SHOWN. A FULL/EXTENDED TAX SEARCH IS RECOMMENDED.

*** END OF REPORT ***

RECORDING REQUESTED BY FNTG Escrow No.: CL0005-006-EG3 Title No.: CL0005-KC

WHEN RECORDED MAIL DOCUMENT AND TAX STATEMENT TO: Paul W. Dunn Joan M. Dunn 2664 Wildwind Dr. El Cajon, CA 92019

DOC# 2018-0440458

Oct 23, 2018 08:00 AM OFFICIAL RECORDS Ernest J. Dronenburg, Jr., SAN DIEGO COUNTY RECORDER FEES: \$148.70 (SB2 Atkins: \$0.00) PCOR: YES PAGES: 3

, and

APN: 521-150-05-00

SPACE ABOVE THIS LINE FOR RECORDER'S USE

The undersigned declares exemption under the following:

Exempt from fee per GC 27388.1 (a) (2); recorded in connection with a transfer subject to the imposition of documentary transfer tax

CITY TAX \$ 0.00

GRANT DEED

THE UNDERSIGNED GRANTOR(s) DECLARE(s) DOCUMENTARY TRANSFER TAX is \$ 128.70

computed on full value of interest or property conveyed, or х

computed on full value of items or encumbrances remaining at time of sale, 😿 Unincorporated area City of

FOR A VALUABLE CONSIDERATION, receipt of which is hereby acknowledged,

Chabad of California, a California nonprofit corporation

hereby GRANT(s) to

Paul W. Dunn and Joan M. Dunn, Trustees of the Paul W. Dunn and Joan M. Dunn Trust dated 5/13/70 the following real property in the County of San Diego, State of California:

Legal Description attached hereto and made a part hereof. See Exhibit A Document Date: October 16, 2018

Grant Deed GRANTDEE (DSI Rev. 07/26/18)

Pagé 1

Last Saved: 10/16/2018 3:20 PM by EG3 Escrow No.: CL0005-006-EG3

GRANTOR alifornia nonprofit Chabad а corporta by: **P**resident Soruch S. Cunin by: Rabbi Yosef N. Cunin, Secretary A notary public or other officer completing this certificate verifies only the identity of the individual who signed the document to which this certificate is attached, and not the truthfulness, accuracy, or validity of that document. State of California SS: County of LOS ANGELES before me, YOEL S. EDELSON On OCTOBER 17 2018 RABBI YOSEF CUNIN AND S N. CUNIN who proved to me on the basis of satisfactory evidence to be the person(s) whose name(s) is/are subscribed to the within instrument and acknowledged to me that he/she/they executed the same in his/her/their authorized capacity(ies), and that by his/her/their signature(s) on the instrument the person(s), or the entity upon behalf of which the person(s) acted, executed the instrument. I certify under PENALTY OF PERJURY under the laws of the State of California that the foregoing paragraph is true and correct. WITNESS my hand and official seal. (Seal) Signature YOEL S EDELSON YOEL S EDELSON COMM. # 2240360 COMM. # 2240360 LOS ANGELES COUNTY LOS ANGELES COUNTY NOTARY PUBLIC-CALIFORNIAZ MY COMMISSION EXPIRES MY COMMISSION EXPIRES MAY 26, 2022 MAY 26, 2022 Last Saved: 10/16/2018.3:20 PM by EG3 Escrow No.: CL0005-006-EG3 Grant Deed GRANTDEE (DSI Rev. 07/26/18) Page 2

EXHIBIT A

LEGAL DESCRIPTION

THE LAND REFERRED TO HEREIN BELOW IS SITUATED , IN THE COUNTY OF SAN DIEGO, STATE OF CALIFORNIA, AND IS DESCRIBED AS FOLLOWS:

PARCEL 1:

LOT 5 OF COUNTY OF SAN DIEGO <u>TRACT NO. 4842-1</u>, IN THE COUNTY OF SAN DIEGO, SAVINGS AND LOAN, ACCORDING TO <u>MAP THEREOF NO. 13674</u>, FILED IN THE OFFICE OF THE COUNTY RECORDER OF SAN DIEGO COUNTY NOVEMBER 3, 1998.

PARCEL 2:

AN EASEMENT AND RIGHT OF WAY FOR ROAD AND UTILITY PURPOSES OVER A STRIP OF LAND 60 FEET IN WIDTH, BEING IN THE NORTHEAST QUARTER OF THE NORTHEAST QUARTER OF SECTION 28, TOWNSHIP 16 SOUTH, RANGE 2 EAST, SAN BERNARDINO BASE AND MERDIAN, IN THE COUNTY OF SAN DIEGO, STATE OF CALIFORNIA, ACCORDING TO THE OFFICIAL PLAT THEREOF, THE CENTER LINE OF SAID STRIP OF LAND BEING DESCRIBED AS FOLLOWS: BEGINNING AT THE SOUTHEAST CORNER OF SAID NORTHEAST QUARTER OF THE NORTHEAST QUARTER, THENCE ALONG THE SOUTH LINE THEREOF NORTH 89° 31' 06" WEST 238.50 FEET TO THE TRUE POINT OF BEGINNING; THENCE NORTH 10° 30' WEST 70.34 FEET; THENCE NORTH 9° 55' EAST 321.03 FEET; THENCE NORTH 20° 55' EAST 180.85 FEET; THENCE NORTH 9° 05' WEST 252.12 FEET; THENCE NORTH 17° 35' WEST 195.57 FEET; THENCE NORTH 28° 55' WEST 160.13 FEET TO POINT 'A" OF THIS DESCRIPTION; THENCE NORTH 6° 25' EAST 50 FEET; THENCE NORTH 26° 25' EAST 114.05 FEET TO THE NORTHERLY LINE OF SAID SECTION.

PARCEL 3:

AN EASEMENT AND RIGHT OF WAY FOR ROAD AND UTILITY PURPOSES OVER A STRIP OF LAND 60 FEET IN WIDTH, BEING IN THE NORTHEAST QUARTER OF THE NORTHEAST QUARTER OF SECTION 28, TOWNSHIP 16 SOUTH, RANGE 2 EAST, SAN BERNARDINO BASE AND MERDIAN, IN THE COUNTY OF SAN DIEGO, STATE OF CALIFORNIA, ACCORDING TO THE OFFICIAL PLAT THEREOF, THE CENTER LINE OF SAID STRIP OF LAND BEING DESCRIBED AS FOLLOWS: BEGINNING AT SAID POINT "A", THENCE NORTH 50° 35° 20" WEST 140.29 FEET; THENCE NORTH 41° 17' 49" WEST 127.30 FEET TO THE NORTHERLY LINE OF SAID SECTION.

PARCEL 4:

AN EASEMENT AND RIGHT OF WAY FOR ROAD AND UTILITY PURPOSES OVER A STRIP OF LAND 60 FEET IN WIDTH LYING WITHIN THE SOUTHEAST QUARTER OF THE NORTHEAST QUARTER OF SECTION 28, TOWNSHIP 28, TOWNSHIP 16 SOUTH, RANGE 2 EAST, SAN BERNARDINO MERIDIAN, IN THE COUNTY OF SAN DIEGO, STATE OF CALIFORNIA, ACCORDING TO THE OFFICIAL PLAT THEREOF, THE CENTER LINE OF SAID STRIP OF LAND BEING DESCRIBED AS FOLLOWS:

BEGINNING AT THE NORTHEAST CORNER OF SAID SOUTHEAST QUARTER OF THE NORTHEAST QUARTER; THENCE ALONG THE NORTH LINE THEREOF; NORTH 89° 31' 06" WEST 238.50 FEET TO THE TRUE POINT OF BEGINNING; THENCE SOUTH 10° 30' EAST 125 FEET TO THE NORTHERLY LINE OF LAWSON VALLEY ROAD.

Grant Deed GRANTDEE (DSI Rev. 07/26/18)

Page 3

Last Saved: 10/16/2018 3:20 PM by EG3 Escrow No.: CL0005-006-EG3

Requested By: LAWYER IN BLUE JEANS

When recorded, mail original deed and Tax Statements to:

Joan Marie Dunn, Trustee 2864 Wildwind Drive El Cajon, CA 92019

DOC# 2020-0135552 Mar 16, 2020 03:35 PM OFFICIAL RECORDS Ernest J. Dronenburg, Jr., SAN DIEGO COUNTY RECORDER FEES: \$281.00 (SB2 Atkins: \$225.00) PCOR: YES PAGES: 15

[Space above this line for Recorder's use]

AFFIDAVIT OF DEATH OF TRUSTEE

Joan Marie Dunn, of legal age, being first duly sworn, deposes and says:

- 1. That Paul Walter Dunn, the decedent mentioned in the attached certified copy of Certificate of Death, is the same person named as a Trustee of that certain Declaration of Trust dated May 13, 1970 (as first amended and restated on October 18, 2010, and further amended and restated on December 2, 2016) known as the Paul and Joan Dunn Trust, executed by Paul Walter Dunn and Joan Marie Dunn, as settlors and trustees.
- 2. At the time of the decedent's death, decedent was the owner, as co-trustee, of certain real property acquired by a certain Grant Deed executed by the relevant Grantor(s), as listed with their respective APN and property descriptions, conveyed to Paul Walter Dunn and Joan Marie Dunn, Trustees of the Paul and Joan Dunn Trust dated May 13, 1970, recorded as listed below, in Official Records of San Diego County, California, covering the described property situated in the County of San Diego, State of California:
 - APN: 468-540-15-00, Address: 9735 Alamo Way, La Mesa, CA 91942
 Grantors: Robert C. Craven, Jr. and Annette I. Craven, Husband and wife as Joint Tenants
 Recording Date: April 23, 2019, Document No. 2019-0147817

Property description: Parcel 2 of Parcel Map No. 8717, in the County of San Diego, State of California, filed in the Office of the County Recorder of San Diego County May 17, 1979.

- APN: 329-030-01-00, empty lot on Baron Road in Lakeside, CA 92040
 Grantors: Paul W. Dunn, Inc., a California Corporation
 Recording Date: April 29, 1993, Instrument No. 1993-0265801
 Property description: The Northwest quarter of Fractional Section Sixteen (16).
 Township Fourteen (14), South Range One (1) East, San Bernardino Base and
 Meridian, together with all right, title and interest in and to the Kimball Baron Road,
 lying within Sections 8 and 16 of said Township.
- APN: 492-320-14-25, Address: 1000 Estes Street, Unit 20, El Cajon, CA 92020 Grantor: Judy R. Johnson, an unmarried woman Recording date: October 21, 2010, Document No. 2010-0565499 Property description: Attached hereto as Exhibit "A"
- APN: 492-320-14-34, Address: 1000 Estes Street, Unit 34, El Cajon, CA 92020
 Grantors: Kenneth D. Fonda and Patricia A. Fonda, trustees of the Fonda Family Trust dated April 24, 2001
 Recording date: February 28, 2012, Document No. 2012-0111598
 Property description: Attached hereto as Exhibit "B"
- APN: 521-100-15-00, empty lot in Jamul, CA 91935
 Grantors: John R. Carson and Judy C. Carson, husband and wife
 Recording date: October 2, 2002, Document No. 2002-0850399
 Property description: The East 1/2 of the Southwest 1/4 of the Northwest 1/4, Section 21 Township 16 South Range 2 East, San Bernardino base and meridian, according to US Government Survey approved September 4, 1880.

- APN: 596-062-51-00, empty lot in Jamul, CA 91935
 Grantors: Henry C. Milam Sr. and Bertha R. Milam, husband and wife Recording date: April 27, 1979, Instrument No. 79-174692
 Property description: Attached hereto as Exhibit "C"
- APN: 522-030-14-00, Address: 17088 Lawson Valley Road, Jamul, CA 91935 Grantor: IndyMac Venture, LLC Recording date: March 29, 2010, Document No. 2010-0151700 Property description: Attached hereto as Exhibit "D"
- APNs: 522-030-13-00 and 522-030-02-00, empty lot on Lawson Valley Road in Jamul, CA 91935
 Grantors: Richard W. Huss and Janet Huss, husband and wife Recording date: May 12, 2008, Document No. 2008-0254142
 Property description: Attached hereto as Exhibit "E"
- APN: 521-150-05-00, empty lot on Lazaroff Lane in Jamul, CA 91935 Grantor: Chabad of California, a California nonprofit corporation Recording date: October 23, 2018, Document No. 2018-0440458 Property Description: Attached hereto as Exhibit "F"
- APN: 400-031-12-00, Address: 8205 Melrose Lane, El Cajon, CA 92021 Grantor: Deborah Lynne Jackson, a widow Recording date: May 7, 2018, Document No. 2018-0090078 Property description: Attached hereto as Exhibit "G"
- APN: 521-040-21-00, empty lot on Montiel Truck Trail, Jamul, CA 91935 Grantor: Emil Thiefes, a single man Recording date: October 9, 2008, Document No. 2008-0530085 Property description: Attached hereto as Exhibit "H"
- APNs: 521-150-01-00 and 521-150-20-00, empty lot on Montiel Truck Trail, Jamul, CA 91935
 Grantor: Chabad of California, a California nonprofit corporation Recording date: February 1, 2016, Document No. 2016-0045209
- APNs: 521-110-62-00; 521-110-60-00; 521-100-02-00; 521-100-03-00 and 521-100-37-00, empty lot on Montiel Truck Trail, Janul, CA 91935
 Grantor: Alborg Family Partners
 Recording date: May 17, 2002, Document No. 2002-0418812
 Property description: Attached hereto as Exhibit "J"

Property description: Attached hereto as Exhibit "I"

- APNs: 521-040-22-00 and 521-040-23-00, empty lot on Montiel Truck Trail, Jamul, CA 91935
 Grantor: Arnold B. Steiner, trustee under declaration of trust dated May 24, 1976
 Recording date: May 1, 1979, Document No. 79-177617
 Property description: The Southeast Quarter of the Southwest Quarter of Section 15, Township 16 South, Range 2 East, San Bernardino Base and Meridian, in the County of San Diego, State of California.
- APN: 519-270-26-00, Address: 2864 Wildwind Drive, El Cajon, CA 92019 Grantors: Paul Walter Dunn, also known as Paul W. Dunn, and Joan Marie Dunn, also known as John M. Dunn, as settlors and trustees Recording date: January 12, 1995, Document No. 1995-0015015 Property description: Lot 26 of County of San Diego Tract No. 3732, in the County of San Diego, State of California, according to Map thereof No. 9491, filed in the Office of the County Recorder of San Diego County December 12, 1979.

That Joan Marie Dunn now serves as the acting sole Successor Trustee of the referenced Trust. 3.

I declare under penalty of perjury under the laws of the State of California that the foregoing is true and correct.

Dated: February 28, 2020

ran M. Dunn

JUSTIN ISAAC Notary Public - California


San Diego County Commission # 2170179

A notary public or other officer completing this certificate verifies only the identity of the individual who signed the document to which this certificate is attached, and not the truthfulness, accuracy, or validity of that document.

STATE OF CALIFORNIA

COUNTY OF SAN DIEGO

Subscribed and sworth to (or affirmed) before me on this 28th day of February, 2020, by Joan Marie Dunn, who proved to me on the basis of satisfactory evidence to be the person who appeared before me.



ss.)

)

LEGAL DESCRIPTION

EXHIBIT "A"

THE LAND REFERRED TO HEREIN BELOW IS SITUATED IN THE CITY OF EL CAJON, COUNTY OF SAN DIEGO, STATE OF CALIFORNIA, AND IS DESCRIBED AS FOLLOWS:

A Condominium Composed Of:

Parcel 1:

An undivided One-Fifth-Eighth (1/58th) interest as tenant-in-common in and to the real property described as follows:

Lot 1 of Subdivision Map No. 499, in the City of El Cajon, County of San Diego, State of California, according to Map thereof No. 14857, filed in the Office of the County Recorder of San Diego County, on April 16, 2004.

Excepting therefrom the following:

(A) All Living Units shown upon Paseo Del Sol Villas Condominium Plan recorded September 2, 2004 as File No 2004-0840391 and First Amendment recorded October 14, 2004 as File No. 2004-0976954, both of Official Records, San Diego County, California ("Condominium Plan").

(8) The exclusive right to possession of all those designated areas as Exclusive Use Common Area Patio, Balcony, Garage and Parking Space as shown upon the Condominium Plan referred to hereinabove.

Parcel 2:

Living Unit L-20 as shown on the Condominium Plan referred to hereinabove.

Parcel 3:

The exclusive right to the use, possession and occupancy of those portions of the real property referred to in Parcel 1 above, designated as Exclusive Use Common Area Patio or Exclusive Use Common Area Balcony, as applicable, bearing the same number designation as the Living Unit referred to in Parcel 2 and appurtenant to Parcels 1 and 2 above described.

Parcel 4:

The exclusive right to the use, possession and occupancy of those portions of the real property referred to in Parcel 1 above, designated as Exclusive Use Common Area Garage N/A and appurtenant to Parcels 1, 2 and 3 above described.

Parcel 5:

The exclusive right to the use, possession and occupancy of those portions of the real property referred to in Parcel 1 above, designated as Exclusive Use Common Area Parking Space PS-141 and PS-142 and appurtenant to Parcels 1, 2, 3 and 4 above described.

Assessor's Parcel No: 492-320-14-25

Exhibit "B"

A Condominium Composed Of:

Parcel 1:

An undivided one-fifty-eighth (1/58th) interest as tenant-in-common in and to the real property described as follows:

Lot 1 of Subdivision Map No. 499, in the City of El Cajon, County of San Diego, State of California, according to Map thereof No. 14857, filed in the Office of the County Recorder of San Diego County, April 16, 2004.

Excepting therefrom the following:

(a) All Living Units as shown upon the Paseo Del Sol Villas Condominium Plan recorded September 2, 2004 as File No. 2004-0840391 and First Amendment recorded October 14, 2004 as instrument no. 2004-096954, both of Official Records, San Diego County, California ("Condominium Plan").

(b) The exclusive right to possession of all those areas designated as Exclusive Use Common Area Patio, Balcony, Garage, Parking Space and shown upon the Condominium Plan referred to hereinabove.

Parcel 2:

Living Unit L-34, as shown on the Condominium Plan referred to hereinabove.

Parcel 3:

The exclusive right to the use, possession and occupancy of those portions of the real property referred to in parcel 1 above, designated as exclusive use common area patio or exclusive use common area balcony, as applicable, bearing the same number designation as the living unit referred to in Parcel 2 and appurtenant to Parcels 1 and 2 above described.

Parcel 4:

The exclusive right to the use, possession and occupancy of those portions of the real property referred to in parcel 1 above, designated as exclusive use common area garage n/a and appurtenant to Parcels 1, 2 and 3 above described.

Parcel 5:

The exclusive right to the use, possession and occupancy of those portions of the real property referred to in Parcel 1 above, designated as Exclusive Use Common Area Parking Space PS-165 & PS-166 and appurtenant to Parcels 1, 2, 3 and 4 above described.

Exhibit "C"

That portion of the East half of Lot 8 in Section 4, township 17 South, Range 1 East, San Bernardino Meridian, in the County of San Diego, State of California, according to official plat thereof, described as follows:

Beginning at the Southwest corner of said East half of Lot 8; thence Northerly along the West Line of said East half 700.00 feet to the true point of beginning; thence Southeasterly in a straight line to a point in the Northwesterly line of county road survey No. 705 as described in deed to the county of San Diego and recorded in Book 5832, Page 416 of Official records, distant thereon 250.00 feet Southwesterly from the point of intersection of said Northwesterly line with the Southwesterly line of the land described in deed to Myron H. Riddels, et ux, recorded in Book 6400, Page 563 of Official Records; thence continuing Southeasterly along said last mentioned straight line to the center line of said county road, being also a point in the Northwesterly line of the land described in deed to George C. Mowry, recorded September 21, 1955 in Book 5800, Page 207 of Official Records; thence Southwesterly along said Northwesterly line 30.00 feet more or less to the most Easterly corner of land described in deed to Paul W. Dunn, et ux, recorded August 15, 1973 as File No. 227576 of Official Records; thence Northwesterly along the Northeasterly line of said Dunn land to the true point of beginning.

APN: 596-062-51-00

LEGAL DESCRIPTION

THAT PORTION OF THE SOUTHEAST QUARTER OF NORTHWEST QUARTER OF SECTION 28, TOWNSHIP 16 SOUTH, RANGE 2 EAST, SAN BERNARDINO MERIDIAN, IN THE COUNTY OF SAN DIEGO, STATE OF CALIFORNIA, ACCORDING TO OFFICIAL UNITED STATES GOVERNMENT SURVEY, APPROVED, SEPTEMBER 4, 1880, PARTICULARLY DESCRIBED AS FOLLOWS:

BEGINNING AT A POINT IN THE NORTH LINE OF SAID SOUTHEAST QUARTER OF NORTHWEST QUARTER, SECTION 28, DISTANT THEREON SOUTH 89° 44' WEST, A DISTANCE OF 330.00 FEET FROM THE NORTHEAST CORNER OF SAID SOUTHEAST QUARTER OF NORTHWEST QUARTER, SAID POINT BEING THE NORTHWEST CORNER OF LAND DESCRIBED IN DEED TO E.L. CHANDLER, ET UX, DATED OCTOBER 31, 1940 AND RECORDED NOVEMBER 2, 1940 IN BOOK 1079, PAGE 471 OF OFFICIAL RECORDS OF SAID COUNTY; THENCE SOUTH ALONG THE WEST LINE OF SAID LAND DESCRIBED IN DEED TO E.L. CHANDLER, ET UX, A DISTANCE OF 487.30 FEET TO AN IRON PIPE; THENCE SOUTH 68° 51' WEST, 353.84 FEET; THENCE WEST 70.00 FEET; THENCE NORTH 613.10 FEET TO THE SAID NORTH LINE OF SAID SOUTHEAST QUARTER OF THE NORTHWEST QUARTER OF SECTION 28; THENCE NORTH 89° 44' EAST ALONG SAID NORTH LINE 400 FEET TO THE POINT OF BEGINNING.

EXCEPTING THEREFROM THAT PORTION LYING WITHIN GRANT DEED, RECORDED JANUARY 3, 1968 AS FILE NO. 923 OF OFFICIAL RECORDS.

PARCEL 1: APN <u>522-030-13</u>

THAT PORTION OF THE SOUTHEAST QUARTER OF NORTHWEST QUARTER OF SECTION 28, TOWNSHIP 16 SOUTH, RANGE 2 EAST, SAN BERNARDINO MERIDIAN, IN THE COUNTY OF SAN DIEGO, STATE OF CALIFORNIA, ACCORDING TO OFFICIAL PLAT THEREOF, DESCRIBED AS FOLLOWS:

BEGINNING AT A POINT IN THE NORTH LINE OF SAID SOUTHEAST QUARTER OF THE NORTHWEST QUARTER OF SAID SECTION 28, DISTANT THEREON SOUTH 89°44' WEST, A DISTANCE OF 330 FEET FROM THE NORTHEAST CORNER OF SAID SOUTHEAST QUARTER OF THE NORTHWEST QUARTER, SAID POINT BEING THE NORTHWEST CORNER OF THE LAND DESCRIBED IN DEED TO E. L. CHANDLER, ET UX, DATED OCTOBER 31, 1940 AND RECORDED NOVEMBER 2, 1940 IN <u>BOOK 1079, PAGE 471</u> OF OFFICIAL RECORDS OF SAID COUNTY; THENCE SOUTH ALONG THE WEST LINE OF SAID LAND DESCRIBED IN DEED E. L. CHANDLER, ET UX, A DISTANCE OF 487.30 FEET; THENCE SOUTH 68°51' WEST, 353.84 FEET; THENCE WEST 70 FEET TO THE TRUE POINT OF BEGINNING; THENCE CONTINUING WEST 125 FEET; THENCE NORTH 41°40' WEST, 550 FEET; THENCE NORTH 200 FEET TO SAID NORTH LINE OF SAID SOUTHEAST QUARTER OF THE NORTHWEST QUARTER OF SECTION 28; THENCE NORTH 89°44' EAST ALONG SAID NORTH LINE 490.6 FEET TO A LINE WHICH BEARS NORTH FROM THE TRUE POINT OF BEGINNING; THENCE SOUTH 613.10 FEET TO THE TRUE POINT OF BEGINNING.

PARCEL 2: APN <u>522-030-02</u>

THE NORTHEASTERLY QUARTER OF THE NORTHWEST QUARTER, ALL IN SECTION 28, TOWNSHIP 16 SOUTH RANGE 2 EAST, SAN BERNARDINO MERIDIAN, IN THE COUNTY OF SAN DIEGO, STATE OF CALIFORNIA, ACCORDING TO OFFICIAL PLAT THEREOF.

PARCEL 3:

AN EASEMENT AND RIGHT OF WAY FOR INGRESS AND EGRESS FOR ROAD PURPOSES OVER, ALONG AND ACROSS A STRIP OF LAND WITHIN THE NORTHWEST QUARTER OF THE SOUTHWEST QUARTER OF THE NORTHEAST QUARTER OF SECTION 28, TOWNSHIP 16 SOUTH, RANGE 2 EAST, SAN BERNARDINO MERIDIAN, IN THE COUNTY OF SAN DIEGO, STATE OF CALIFORNIA, ACCORDING TO OFFICIAL PLAT THEREOF, SAID STRIP OF LAND BEING 24.00 FEET WIDE, 12.00 FEET ON EACH SIDE OF THE FOLLOWING DESCRIBED CENTER LINES IN PARCELS A AND B:

PARCEL A:

BEGINNING AT A POINT ON THE WEST LINE OF SAID NORTHWEST QUARTER OF THE SOUTHWEST QUARTER OF THE NORTHEAST QUARTER OF SECTION 28, DISTANT THEREON SOUTH 0°42'59" EAST (RECORD SOUTH 0°39'42" EAST), 933.47 FEET FROM THE NORTHWEST CORNER OF THE SOUTHWEST QUARTER OF THE NORTHWEST QUARTER OF THE NORTHEAST QUARTER OF SECTION 28; THENCE LEAVING SAID WEST LINE SOUTH 46°19'23" EAST, 28.42 FEET; THENCE SOUTH 60030'54" EAST, 38.15 FEET; THENCE SOUTH 10°40'51" WEST, 51.80 FEET; THENCE SOUTH 47°14'55" WEST, 57.95 FEET TO A POINT OF INTERSECTION ON SAID WEST LINE, DISTANT THEREON SOUTH 0°42'59" EAST, 128.65 FEET FROM THE POINT OF BEGINNING. THE SIDELINES OF SAID EASEMENT ARE TO BE PROLONGED OR SHORTENED ON THE NORTH AND SOUTH SO AS TO TERMINATE AT SAID WEST LINE OF THE NORTHWEST QUARTER OF THE NORTHWEST QUARTER OF THE NORTHEAST QUARTER OF SECTION 28.

PARCEL B:

COMMENCING AT THE NORTHWEST CORNER OF THE SOUTHWEST QUARTER OF THE NORTHWEST QUARTER OF THE NORTHEAST QUARTER OF SAID SECTION 28, BEING ALSO THE NORTHWEST CORNER OF THAT PARCEL OF LAND DESCRIBED IN A DEED TO CHARLES D. OLSEN AND CLARICE A. JOST, FILED IN THE OFFICE OF THE COUNTY RECORDER OF SAN DIEGO COUNTY, NOVEMBER 24, 1969 AS FILE/PAGE NO. 215094, SERIES 10, BOOK 1969 OF OFFICIAL RECORDS; FROM WHICH CORNER THE NORTH LINE OF SAID OLSEN AND JOST LAND BEARS SOUTH 89°35'08" EAST; THENCE SOUTH 0°42'59" EAST, (RECORD SOUTH 0°39'42" EAST), ALONG THE WEST LINE OF SAID OLSEN AND JOST LAND 188.85 FEET TO THE SOUTHWESTERLY CORNER THEREOF; THENCE SOUTH 89°35'08" EAST ALONG THE SOUTH LINE OF SAID OLSEN AND JOST LAND 76.82 FEET TO A POINT OF INTERSECTION ON THE ARC OF A 210.00 FOOT RADIUS CURVE, CONCAVE SOUTHEASTERLY, TO WHICH POINT A RADIAL LINE OF SAID CURVE BEARS NORTH 58°54'57" WEST; THENCE LEAVING SAID SOUTH LINE OF OLSEN AND JOST LAND, SOUTH WESTERLY ALONG THE ARC OF SAID CURVE THROUGH A CENTRAL ANGLE OF 2°47'00" A DISTANCE OF 10.20 FEET; THENCE SOUTH 28°18'03" WEST, 49.34 FEET; THENCE SOUTH 27°21'00" WEST, 101.39 FEET TO A POINT OF INTERSECTION WITH THE EAST LINE OF THE NORTHWEST QUARTER OF SAID SECTION 28 AND THE POINT OF BEGINNING OF THE HEREIN DESCRIBED CENTER LINE; THENCE CONTINUING SOUTH 27°21'00" WEST, 78.18 FEET; THENCE SOUTH 4°12'00" WEST, 46.50 FEET; THENCE SOUTH 4°37'41" EAST, 63.21 FEET; THENCE SOUTH 12°28'48" EAST, 53.27 FEET TO THE POINT OF BEGINNING OF A NON-TANGENT 50.00 FOOT RADIUS CURVE, CONCAVE WESTERLY AND TO WHICH POINT RADIAL LINE OF SAID CURVE BEARS NORTH 59002'34" EAST; THENCE SOUTHERLY AND SOUTHWESTERLY ALONG THE ARC OF SAID CURVE THROUGH A CENTRAL ANGLE OF 85°58'33", A DISTANCE OF 75.02 FEET TO A POINT OF REVERSE CURVATURE WITH A 36.333 FOOT RADIUS CURVE, CONCAVE EASTERLY; THENCE SOUTHWESTERLY, SOUTHERLY AND SOUTHEASTERLY ALONG THE ARC OF SAID 36.333 FOOT RADIUS CURVE THROUGH A CENTRAL ANGLE OF 98°20'51" A DISTANCE OF 62.37 FEET; THENCE SOUTH 43°19'44" EAST, 8.53 FEET TO A POINT ON THE ARC OF A 45.00 FOOT RADIUS CURVE, CONCAVE SOUTHEASTERLY, TO WHICH POINT A RADIAL LINE OF SAID CURVE BEARS NORTH 43°19'44" WEST; THENCE SOUTHWESTERLY AND SOUTHERLY ALONG THE ARC OF SAID 45.00 FOOT RADIUS CURVE THROUGH A CENTRAL ANGLE OF 45°10'41" A DISTANCE OF 35.48 FEET; THENCE SOUTH 1°29'35" WEST, 76.22 FEET TO THE BEGINNING OF A 170.00 FOOT RADIUS CURVE, CONCAVE NORTHEASTERLY; THENCE SOUTHERLY AND SOUTHEASTERLY ALONG THE ARC OF SAID CURVE THROUGH A CENTRAL ANGLE OF 47°48'58" A DISTANCE OF 141.87 FEET; THENCE SOUTH 46°19'23" EAST, 11.75 FEET TO A POINT OF INTERSECTION ON THE EAST LINE OF THE NORTHWEST QUARTER OF SECTION 28, WHICH POINT OF INTERSECTION IS SOUTH 0°42'59" EAST, ALONG SAID EAST LINE, 933.47 FEET FROM THE NORTHWEST CORNER OF THE SOUTHWEST QUARTER OF THE NORTHWEST QUARTER OF THE NORTHEAST QUARTER OF SAID SECTION 28.

THE SIDELINES OF SAID EASEMENT ARE TO BE PROLONGED OR SHORTENED SAID AS TO TERMINATE ON THE NORTH AND SOUTH AT THE EAST LINE OF THE NORTHWEST QUARTER OF SECTION 28.

LEGAL DESCRIPTION

THE LAND REFERRED TO HEREIN BELOW IS SITUATED , IN THE COUNTY OF SAN DIEGO, STATE OF CALIFORNIA, AND IS DESCRIBED AS FOLLOWS:

PARCEL 1:

LOT 5 OF COUNTY OF SAN DIEGO <u>TRACT NO. 4842-1</u>, IN THE COUNTY OF SAN DIEGO, SAVINGS AND LOAN, ACCORDING TO <u>MAP THEREOF NO. 13674</u>, FILED IN THE OFFICE OF THE COUNTY RECORDER OF SAN DIEGO COUNTY NOVEMBER 3, 1998.

PARCEL 2:

AN EASEMENT AND RIGHT OF WAY FOR ROAD AND UTILITY PURPOSES OVER A STRIP OF LAND 60 FEET IN WIDTH, BEING IN THE NORTHEAST QUARTER OF THE NORTHEAST QUARTER OF SECTION 28, TOWNSHIP 16 SOUTH, RANGE 2 EAST, SAN BERNARDINO BASE AND MERIDIAN, IN THE COUNTY OF SAN DIEGO, STATE OF CALIFORNIA, ACCORDING TO THE OFFICIAL PLAT THEREOF, THE CENTER LINE OF SAID STRIP OF LAND BEING DESCRIBED AS FOLLOWS: BEGINNING AT THE SOUTHEAST CORNER OF SAID NORTHEAST QUARTER OF THE NORTHEAST QUARTER; THENCE ALONG THE SOUTH LINE THEREOF NORTH 89° 31' 08'' WEST 238.50 FEET TO THE TRUE POINT OF BEGINNING; THENCE NORTH 10° 30' WEST 70.34 FEET; THENCE NORTH 9° 55' EAST 321.03 FEET; THENCE NORTH 20° 55' EAST 180.85 FEET; THENCE NORTH 9° 05 WEST 252.12 FEET; THENCE NORTH 17° 35' WEST 195.57 FEET; THENCE NORTH 28° 55' WEST 160.13 FEET TO POINT 'A'' OF THIS DESCRIPTION; THENCE NORTH 6° 25' EAST 50 FEET; THENCE NORTH 26° 25' EAST 114.05 FEET TO THE NORTHERLY LINE OF SAID SECTION. FEET TO THE NORTHERLY LINE OF SAID SECTION.

PARCEL 3:

AN EASEMENT AND RIGHT OF WAY FOR ROAD AND UTILITY PURPOSES OVER A STRIP OF LAND 60 FEET IN WIDTH, BEING IN THE NORTHEAST QUARTER OF THE NORTHEAST QUARTER OF SECTION 28, TOWNSHIP 16 SOUTH, RANGE 2 EAST, SAN BERNARDINO BASE AND MERIDIAN, IN THE COUNTY OF SAN DIEGO, STATE OF CALIFORNIA, ACCORDING TO THE OFFICIAL PLAT THEREOF, THE CENTER LINE OF SAID STRIP OF LAND BEING DESCRIBED AS FOLLOWS: BEGINNING AT SAID POINT "A"; THENCE NORTH 50° 35' 20' WEST 140.29 EFET. THENCE NORTH 41° 17' 40' WEST 127 30 EFET TO THE NORTHER VINE OF SAID SECTION FEET; THENCE NORTH 41° 17' 49" WEST 127.30 FEET TO THE NORTHERLY LINE OF SAID SECTION.

PARCEL 4:

AN EASEMENT AND RIGHT OF WAY FOR ROAD AND UTILITY PURPOSES OVER A STRIP OF LAND 50 FEET IN WIDTH LYING WITHIN THE SOUTHEAST QUARTER OF THE NORTHEAST QUARTER OF SECTION 28, TOWNSHIP 28, TOWNSHIP 16 SOUTH, RANGE 2 EAST, SAN BERNARDINO MERIDIAN, IN THE COUNTY OF SAN DIEGO, STATE OF CALIFORNIA, ACCORDING TO THE OFFICIAL PLAT THEREOF, THE CENTER LINE OF SAID STRIP OF LAND BEING DESCRIBED AS FOLLOWS:

BEGINNING AT THE NORTHEAST CORNER OF SAID SOUTHEAST QUARTER OF THE NORTHEAST QUARTER; THENCE ALONG THE NORTH LINE THEREOF; NORTH 89° 31' 06" WEST 238.50 FEET TO THE TRUE POINT OF BEGINNING; THENCE SOUTH 10° 30' EAST 125 FEET TO THE NORTHERLY LINE OF LAWSON VALLEY ROAD.

EXHIBIT "G"

LEGAL DESCRIPTION

THE LAND REFERRED TO HEREIN BELOW IS SITUATED IN THE COUNTY OF SAN DIEGO, STATE OF CALIFORNIA, AND IS DESCRIBED AS FOLLOWS:

Those portions of Lots 9 and 10 of Peerless Orange Lands, in the County of San Diego, State of California, according to Map thereof No. 1247, filed in the Office of County Recorder of San Diego County, April 11, 1910, described as follows:

Commencing at the Southeast corner of Lot 11 of said Peerless Orange Lands; thence due west along the south line thereof, a distance of 262.86 feet to the southeast corner of land conveyed to James H. Sherwood and wife, by deed dated January 10, 1955 and recorded in Book 5503, Page 492 of Official Records; thence along the east line of said Sherwood's Land North 0°00'45" East, - record Equals North 0°02'50" East 375.69 feet to the Northeast corner thereof; thence along the North line of said land South 89°58'15" West - record equals North 89°58' West - 194.92 feet to the Southeast corner of land conveyed to Clayton O. Heffner and Wife, by Deed dated September 18, 1952 and recorded in Book 4597, Page 284 of Official Records; thence along the East line of said Heffner's Land North 00°03'30" East - record equals North 0°02' East - 100.00 feet to the Northeast Corner thereof; thence along the north line of said Heffner's Land North 89°56'30" West, 385.65 feet - record equals North 89°58' West, 385.85 feet - to the intersection with the Northwesterly line of said Lot 9; thence along said Northwesterly line North 44°53'30" East - record equals North 44°53'20" East - 31.01 feet to an intersection with a line which is parallel with and 22.00 feet Northerly of measured at right angles to said north line of Heffner's land; thence along said parallel line South 89°56'30" East, 270.78 feet; thence North 0°03'30" East, 60.00 feet to the true point of beginning; thence North 89°56'30" West 93.00 feet; thence North 73°25' West 95.15 feet to the intersection with said Northwesterly line of Lot 3; thence along said Northwestern with west line North 44°53'30" East, 110.00 feet to the Northwest corner of said Lot 10; thence along the North line of said Lot 10 South 89°57'30" East - record equals South 89° 58' East - 106.67 feet to an intersection with a line which bears North 0°03-30" East from the true point of beginning;" thence South 0°03'30" West, 105.09 feet to the true point of beginning.

APN: 400-031-12-00

Non-Order Search Doc: SD:2020 00135552 Page 11 of 15

Requested By: rajasekhara.reddy, Printed: 11/7/2020 1:20 AM

Exhibit "H"

PARCEL A:

FARCEL 2 OF PARCEL MAP 15070, IN THE COUNTY OF SAN DIEGO, STATE OF CALIFORNIA, ACCORDING TO MAP THEREOF FILED IN THE OFFICE OF THE COUNTY RECORDER OF SAN DIEGO COUNTY, DECEMBER 18, 1987.

RESERVING THEREFROM AN EASEMENT FOR ROAD AND UTILITIES, OVER, UNDER, AND ACROSS THAT PORTION OF SAID PARCEL 2 DESIGNATED AND DELINEATED AS "PROPOSED 60.00' PRIVATE ROAD EASEMENT",

PARCEL B:

AN EASEMENT FOR ROAD AND UTILITY PURPOSES OVER, UNDER AND ACROSS THOSE FORTIONS OF PARCELS 1, 3 AND 4 OF PARCEL MAP 15070, IN THE COUNTY OF SAN DIEGO, STATE OF CALIFORNIA, FILED IN THE OFFICE OF THE COUNTY RECORDER OF SAN DIEGO COUNTY, DECEMBER 18, 1987, DESIGNATED AND DELINEATED AS "PROPOSED 60.00' PRIVATE ROAD EASEMENT".

LEGAL DESCRIPTION

EXHIBIT

THE LAND REFERRED TO HEREIN BELOW IS SITUATED IN THE COUNTY OF SAN DIEGO, STATE OF CALIFORNIA, AND IS DESCRIBED AS FOLLOWS:

PARCEL I:

LOTS 1 AND 20 OF COUNTY OF SAN DIEGO TRACI NO. 4842-1, IN THE COUNTY OF SAN DIEGO, STATE OF CALIFORNIA, SAVINGS AND LOAN, ACCORDING TO MAP THEREOF NO, 13674, FILED IN THE OFFICE OF THE COUNTY RECORDER OF SAN DIEGO COUNTY NOVEMBER 3, 1998.

PARCEL 2:

AN EASEMENT AND RIGHT OF WAY FOR ROAD AND UTILITY PURPOSES OVER A STRIP OF LAND 60 FEET IN WIDTH, BEING IN THE NORTHEAST QUARTER OF THE NORTHEAST QUARTER OF SECTION 28, TOWNSHIP 16 SOUTH, RANGE 2 EAST, SAN BERNARDINO BASE AND MERIDIAN, IN THE COUNTY OF SAN DIEGO, STATE OF CALIFORNIA, ACCORDING TO THE OFFICIAL PLAT THEREOF, THE CENTER LINE OF SAID STRIP OF LAND BEING DESCRIBED AS FOLLOWS: BEGINNING AT THE SOUTHEAST CORNER OF SAID NORTHEAST QUARTER OF THE NORTHEAST QUARTER; THENCE ALONG THE SOUTH LINE THEREOF NORTH 89° 31' 06" WEST 238.50 FEET TO THE TRUE POINT OF BEGINNING; THENCE NORTH 10° 30' WEST 70.34 FEET, THENCE NORTH 9° 55' EAST 321.03 FEET; THENCE NORTH 20° 55' EAST 180.85 FEET; THENCE NORTH 9° 05' WEST 252.12 FEET; THENCE NORTH 17° 35' WEST 195.57 FEET; THENCE NORTH 28° 55' WEST 160.13 FEET TO POINT "A" OF THIS DESCRIPTION; THENCE NORTH 6° 25' EAST 50 FEET; THENCE NORTH 26° 25' EAST 114.05 FEET TO THE NORTHERLY LINE OF SAID SECTION.

PARCEL 3:

AN EASEMENT AND RIGHT OF WAY FOR ROAD AND UTILITY PURPOSES OVER A STRIP OF LAND 60 FEET IN WIDTH, BEING IN THE NORTHEAST QUARTER OF THE NORTHEAST QUARTER OF SECTION 28, TOWNSHIP 16 SOUTH, RANGE 2 EAST, SAN BERNARDINO BASE AND MERIDIAN, IN THE COUNTY OF SAN DIEGO. STATE OF CALIFORNIA, ACCORDING TO THE OFFICIAL PLAT THEREOF, THE CENTER LINE OF SAID STRIP OF LAND BEING DESCRIBED AS FOLLOWS: BEGINNING AT SAID POINT "A"; THENCE NORTH 50° 35' 20" WEST 140.29 FEET; THENCE NORTH 41° 17' 49' WEST 127.30 FEET TO THE NORTHERLY LINE OF SAID SECTION.

PARCEL 4:

AN EASEMENT AND RIGHT OF WAY FOR ROAD AND UTILITY PURPOSES OVER A STRIP OF LAND 60 FEET IN WIDTH LYING WITHIN THE SOUTHEAST QUARTER OF THE NORTHEAST QUARTER OF SECTION 28, TOWNSHIP 28, TOWNSHIP 16 SOUTH, RANGE 2 EAST, SAN BERNARDINO MERIDIAN, IN THE COUNTY OF SAN DIEGO, STATE OF CALIFORNIA, ACCORDING TO THE OFFICIAL PLAT THEREOF, THE CENTER LINE OF SAID STRIP OF LAND BEING DESCRIBED AS FOLLOWS:

BEGINNING AT THE NORTHEAST CORNER OF SAID SOUTHEAST QUARTER OF THE NORTHEAST QUARTER; THENCE ALONG THE NORTH LINE THEREOF; NORTH 89° 31' 06" WEST 238.50 FEET TO THE TRUE POINT OF BEGINNING; THENCE SOUTH 10° 30' EAST 125 FEET TO THE NORTHERLY LINE OF LAWSON VALLEY ROAD.

Exhibit "J"

PARCEL A:

THE NORTHEAST QUARTER OF THE NORTHWEST QUARTER OF SECTION 21, TOWNSHIP 16 SOUTH, RANGE 2 EAST, SAN BERNARDINO MERIDIAN, IÑ THE COUNTY OF SAN DIEGO, STATE OF CALIFORNIA, ACCORDING TO THE OFFICIAL PLAT THEREOF, AS DESCRIBED IN PARCEL "A" OF CERTIFICATE OF COMPLIANCE RECORDED DECEMBER 19, 1991 AS FILE NO. 1991-0659901 OF OFFICIAL RECORDS.

PARCEL B-1:

THE SOUTHWEST QUARTER OF THE NORTHEAST QUARTER, AND THE EAST QUARTER OF THE SOUTHEAST QUARTER OF THE NORTHWEST QUARTER OF SECTION 21, TOWNSHIP 16 SOUTH, RANGE 2 EAST, SAN BERNARDINO MERIDIAN, IN THE COUNTY OF SAN DIEGO, STATE OF CALIFORNIA, ACCORDING TO THE OFFICIAL PLAT THEREOF, TOGETHER WITH THE SOUTHERLY 150 FEET OF THE SOUTHEAST QUARTER OF THE NORTHEAST QUARTER OF SECTION 21, TOWNSHIP 16 SOUTH, RANGE 2 EAST, AND THE SOUTHERLY 150 FEET OF THE WEST HALF OF THE SOUTHWEST QUARTER OF THE NORTHWEST QUARTER OF SECTION 22, TOWNSHIP 16 SOUTH, RANGE 2 EAST, SAN BERNARDINO MERIDIAN, IN SAID COUNTY OF SAN DIEGO, STATE OF CALIFORNIA, ACCORDING TO THE OFFICIAL PLAT THEREOF.

ALSO TOGETHER WITH THE SOUTHERLY 150 FEET OF THE WESTERLY 300 FEET (MEASURED ALONG THE SOUTHERLY LINE) OF THE EAST HALF OF THE SOUTHWEST QUARTER OF THE NORTHWEST QUARTER OF SECTION 22, TOWNSHIP 16 SOUTH, RANGE 2 EAST, SAN BERNARDINO MERIDIAN, IN THE COUNTY OF SAN DIEGO, STATE OF CALIFORNIA, ACCORDING TO THE OFFICIAL PLAT THEREOF.

SAID PARCEL BEING DESCRIBED AS PARCEL "B" OF CERTIFICATE OF COMPLIANCE RECORDED DECEMBER 19, 1991 AS FILE NO. 1991-0659901 OF OFFICIAL RECORDS.

PARCEL B-2:

AN EASEMENT AND RIGHT OF WAY FOR ROAD PURPOSES OVER A STRIP OF LAND 30 FEET IN WIDTH LYING 15 FEET ON EACH SIDE OF THE CENTER LINE OF THAT CERTAIN TRAVELED ROAD (AS SAID ROAD WAS LOCATED ON JANUARY 4, 1957), CROSSING THE SOUTHERLY PORTION OF THE EAST HALF OF THE SOUTHWEST QUARTER OF THE NORTHWEST QUARTER OF SECTION 22, TOWNSHIP 16 SOUTH, RANGE 2 EAST, SAN BERNARDINO BASE AND MERIDIAN, IN THE COUNTY OF SAN DIEGO, STATE OF CALIFORNIA, ACCORDING TO THE OFFICIAL PLAT THEREOF, IN A GENERAL EASTERLY AND WESTERLY DIRECTION.

EXCEPTING THEREFROM ANY PORTION THEREOF LYING WITHIN THAT PORTION OF THE EAST HALF OF THE SOUTHWEST QUARTER OF SAID NORTHWEST QUARTER DESCRIBED AS FOLLOWS:

BEGINNING AT A POINT ON THE WESTERLY LINE OF THE EAST HALF OF THE SOUTHWEST QUARTER OF THE NORTHWEST QUARTER OF SAID SECTION 22 DISTANT THEREON 1300 FEET NORTHERLY FROM THE SOUTHWEST CORNER OF SAID EAST HALF; THENCE EASTERLY ALONG A LINE PARALLEL WITH THE SOUTHERLY LINE OF SAID NORTHWEST QUARTER A DISTANCE OF 262.00 FEET; THENCE SOUTHWESTERLY ALONG A STRAIGHT LINE 362 FEET TO A POINT ON THE WESTERLY LINE OF THE EAST HALF OF THE SOUTHWEST QUARTER OF THE NORTHWEST QUARTER OF SAID SECTION 22 DISTANT THEREON 250 FEET SOUTHERLY FROM THE POINT OF BEGINNING; THENCE NORTHERLY ALONG SAID WESTERLY LINE 250 FEET TO THE POINT OF BEGINNING.

SAID EASEMENT AND RIGHT OF WAY IS HEREBY DECLARED TO BE APPURTENANT TO AND IS FOR THE USE AND BENEFIT OF THE PRESENT AND FUTURE OWNER OR OWNERS, OF ALL OR ANY PART OR PORTIONS OF THE SOUTHEAST QUARTER OF THE NORTHEAST QUARTER OF SECTION 21, AND THE WEST HALF OF THE SOUTHWEST QUARTER OF THE NORTHWEST QUARTER OF SECTION 22 IN SAID TOWNSHIP 16 SOUTH, RANGE 2 EAST.