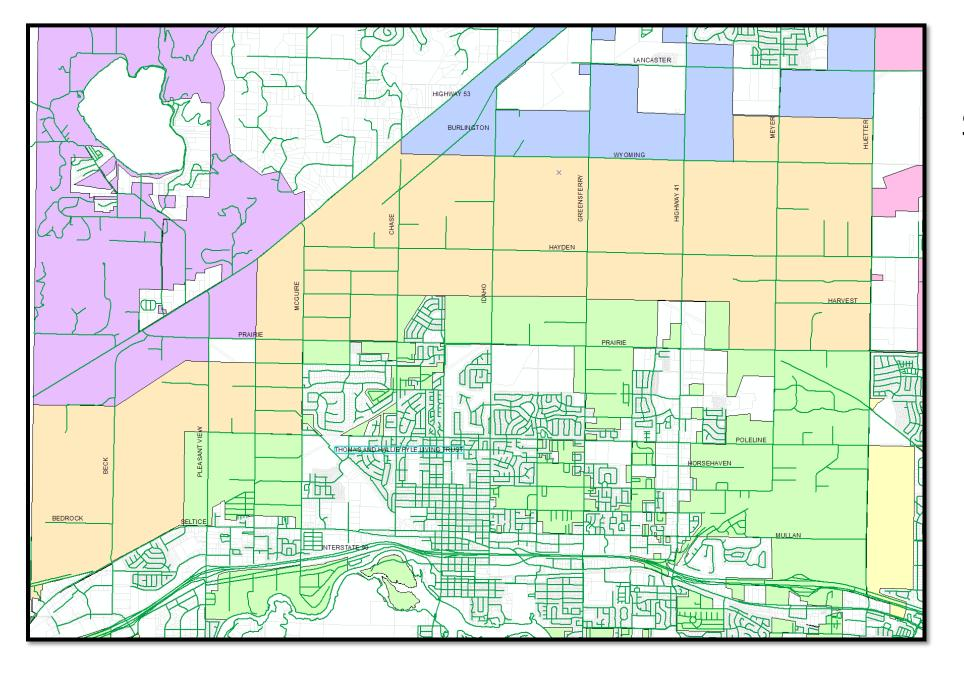
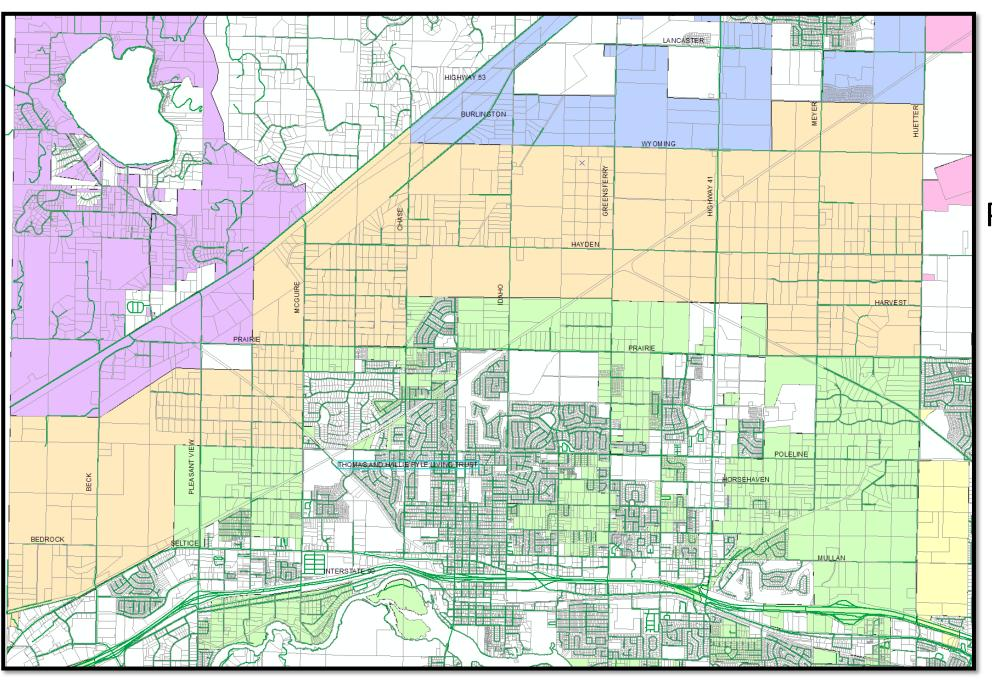
### Shared Tier Analysis



## Shared Tier & Surrounding Cities

Area of City Impact

- CDA
- HAUSER
- HAYDEN
- ☐ POST FALLS
- RATHDRUM
- SHARED TIER

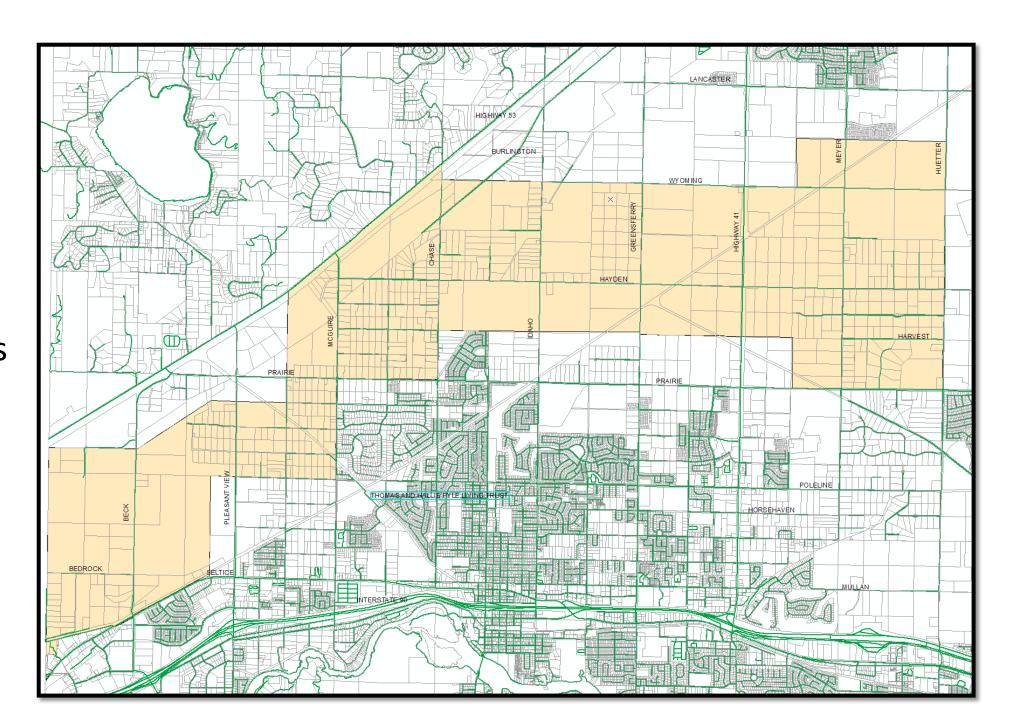


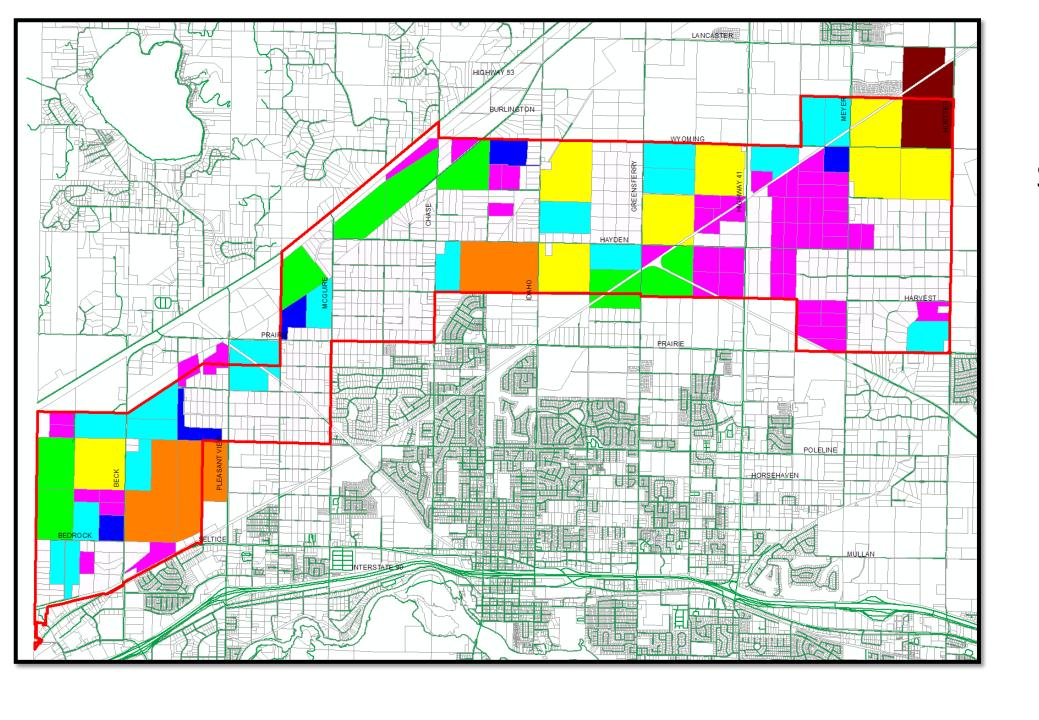
# Shared Tier including Property Lines

Area of City Impact

- CDA
- HAUSER
- HAYDEN
- ☐ POST FALLS
- RATHDRUM
- SHARED TIER

Shared Tier including Property Lines

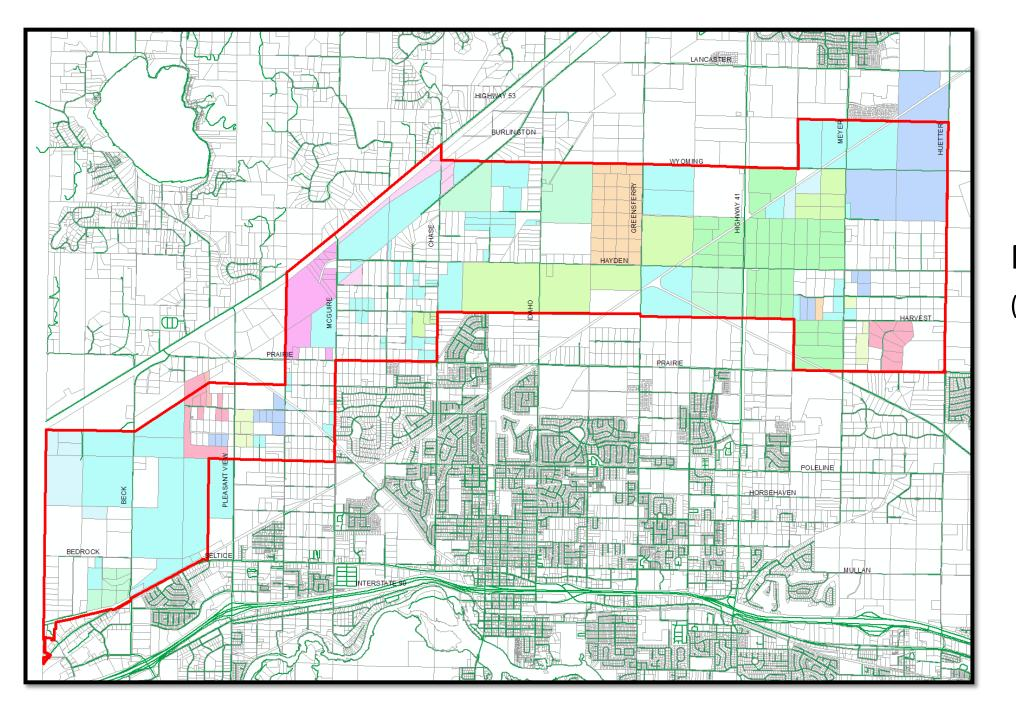




## Shared Tier Properties


#### **ACRES**

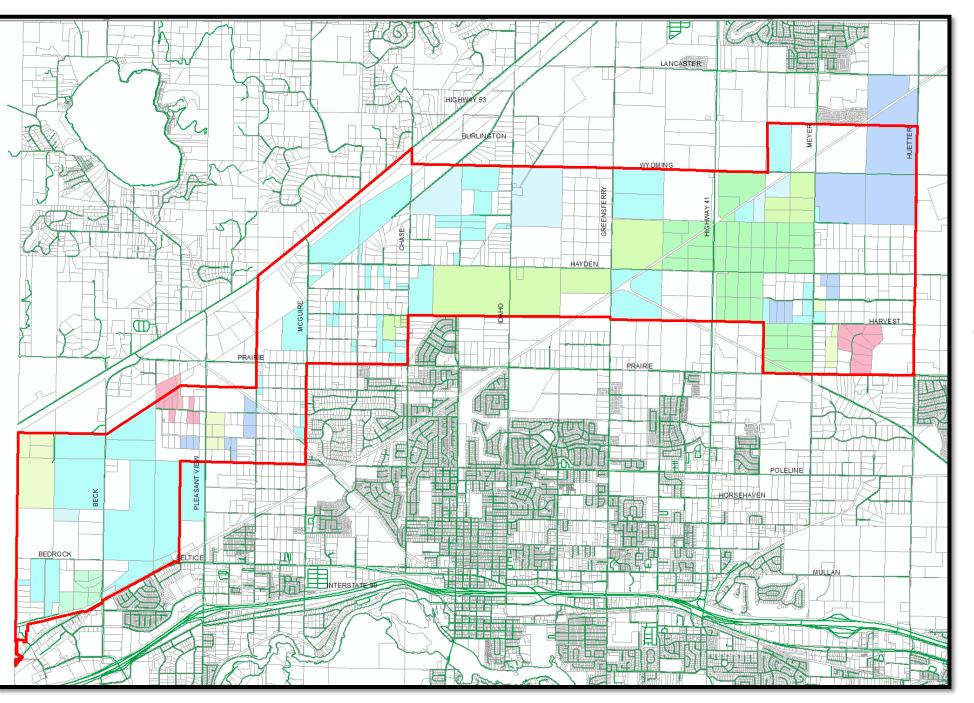
- **0.0 19.9**
- 20.0 39.9
- 40.0 59.9
- 60.0 99.9
- **100 .0- 149.9**
- **150.0 199.9**
- 200.0 249.9
- **250.0 299.9**



Number of
Shared Tier
Properties
Owned by
Same Entity
No Matter Size

(# of Parcels Owned)





Number of
Shared Tier
Properties
Owned by Same
Entity

Removing
Properties Annexed
by Cities

(# of Parcels Owned)

\_ 3

\_\_ 4

**6** 

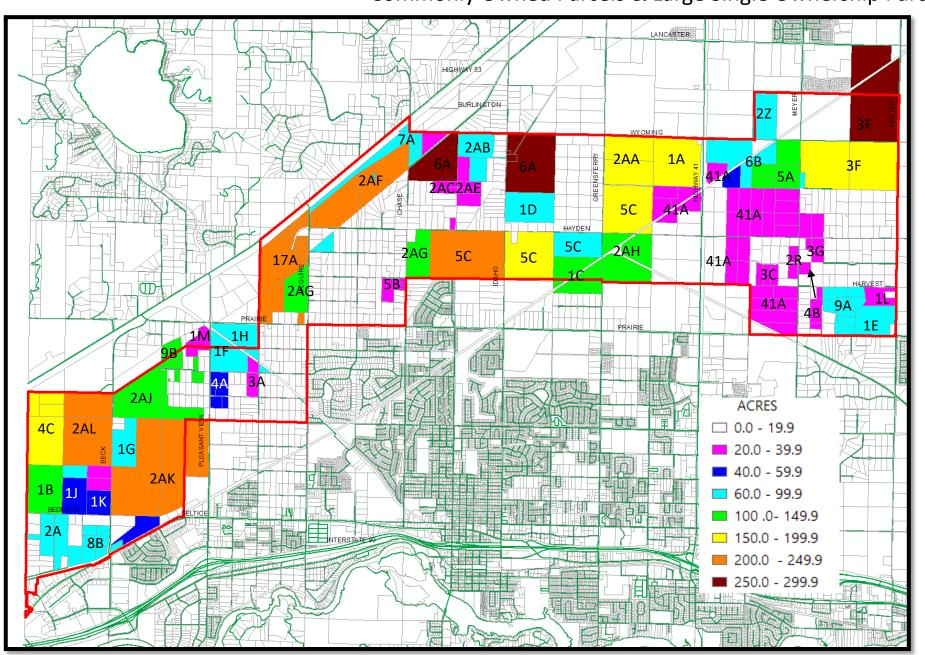
\_\_ 8 \_\_ 0

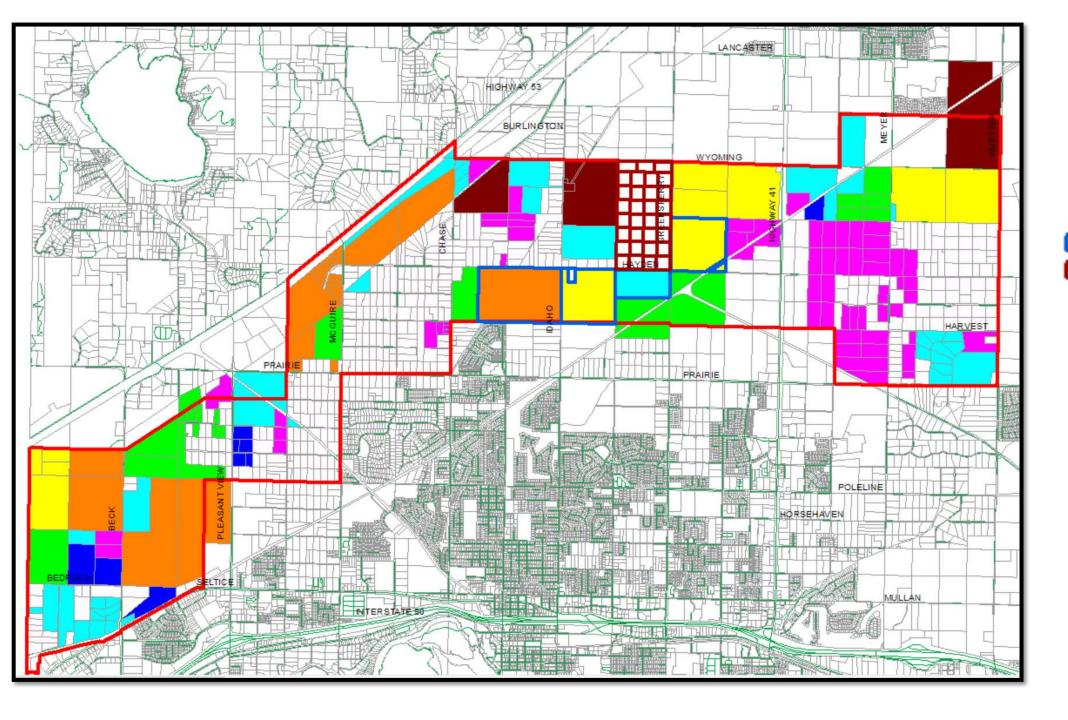
\_\_\_ 19

31

**41** 

#### Commonly Owned Parcels & Large Single Ownership Parcels





Those
Properties
Owned by
Cities

Property Owner
POST FALLS
RATHDRUM