acstro

July 2023 Transport Statement

Residential Development Sandy Lane Ystradowen Vale of Glamorgan

Table of Contents

1	Introduction	1
2	Policy Context	3
3	Existing Conditions	6
4	Proposed Development	9
5	Summary & Conclusion	.11

Appendices

Appendix 1 Sandy Lane traffic Survey
Appendix 2 Proposed Access Arrangement
Appendix 3 TRICS Trip Rate Data

Revision History

Α	4 th July 2023	First Issue
В	13 th July 2023	Speed Survey Results Included

1679-ACS-ZZ-XX-RP-T-001-B Transport Statement.docx

This report has been prepared for the exclusive use of our client and unless otherwise agreed in writing by Acstro Limited, no other party may copy, reproduce, distribute, make use of, or rely on the contents of the report. Acstro Limited assumes no responsibility to any other party in respect of or arising out of or in connection with this document and/or its content.

© 2023 Acstro Limited



1 Introduction

- 1.1 Acstro has been appointed to produce a Transport Statement to support a planning application for the construction of 46 homes, including 19 affordable homes, on land at Sandy Lane, Ystradowen, Vale of Glamorgan.
- 1.2 The site's location and extent is shown in Figure 1 below.



Figure 1 Location Plan

- 1.3 This document considers the transport implications of the proposed development. It demonstrates that the site is in a sustainable location that is closely related to existing facilities and services and is accessible to pedestrians, cyclists and public transport users. It is also demonstrated that safe vehicular access to the site can be provided and adequate parking provision is made for the future occupiers and users of the site.
- 1.4 The structure of the Transport Statement is as follows:
 - Section 2 describes the relevant planning policy context that is relevant in terms of transport issues;
 - Section 3 describes the site's location, its proximity to services and facilities and its accessibility by all forms of transport.

- Section 4 describes the proposed development and its access arrangements. An
 estimate of the likely trip generation of the proposed development of the land is
 also provided.
- Section 5 provides a summary and conclusion.



2 Policy Context

Future Wales - The National Plan 2040

- 2.1 This is the national development framework that sets out the direction for development in Wales to 2040.
- 2.2 Policies 11 and 12 relate to national and regional connectivity, respectively. These seek to encourage longer-distance trips to be made by public transport, while also making longer journeys possible by electric vehicles. In urban areas, to support sustainable growth and regeneration, the priorities are improving and integrating active travel and public transport. In rural areas the priorities are supporting the uptake of ultra-low emission vehicles and diversifying and sustaining local bus services. Active travel must be an essential and integral component of all new developments.
- 2.3 Planning authorities must act to reduce levels of car parking in urban areas, including supporting car-free developments in accessible locations and developments with car parking spaces that allow them to be converted to other uses over time. Where car parking is provided for new non-residential development, planning authorities should seek a minimum of 10% of car parking spaces to have electric vehicle charging points.

Planning Policy Wales (11th Edition)

- 2.4 Planning Policy Wales (PPW) sets out the land use planning policies of the Welsh Government. The primary objective of PPW is to ensure that the planning system contributes towards the delivery of sustainable development and improves the social, economic, environmental and cultural well-being of Wales.
- 2.5 In terms of transport related policies paragraph 4.1.1 states that "the planning system should enable people to access jobs and services through shorter, more efficient and sustainable journeys, by walking, cycling and public transport".
- 2.6 Paragraph 4.1.10 states that "the planning system has a key role to play in reducing the need to travel and supporting sustainable transport, by facilitating developments which:
 - are sited in the right locations, where they can be easily accessed by sustainable modes of travel and without the need for a car;
 - are designed in a way which integrates them with existing land uses and neighbourhoods; and
 - make it possible for all short journeys within and beyond the development to be easily made by walking and cycling."
- 2.7 PPW advocates a sustainable transport hierarchy for planning, the hierarchy being, from top to bottom:
 - Walking and Cycling
 - Public Transport
 - Ultra Low Emission Vehicles
 - Other Private Motor Vehicles
- 2.8 It is Welsh Government policy to require the use of a sustainable transport hierarchy in relation to new development, which prioritises walking, cycling and public transport ahead of the private motor vehicles.

acstro

- 2.9 The transport hierarchy recognises that Ultra Low Emission Vehicles (ULEV) also have an important role to play in the decarbonisation of transport, particularly in rural areas with limited public transport services. To this end the provision of ULEV charging points is encouraged within new developments.
- 2.10 PPW recommends (4.1.50) that "a design-led approach to the provision of car parking should be taken, which ensures an appropriate level of car parking is integrated in a way which does not dominate the development. Parking provision should be informed by the local context, including public transport accessibility, urban design principles and the objective of reducing reliance on the private car and supporting a modal shift to walking, cycling and public transport. Planning authorities must support schemes which keep parking levels down, especially off-street parking, when well designed".

TAN18 Transportation

- 2.11 Planning Policy Wales Technical Advice Note 18 (TAN18) details the Welsh Government Government's policies in terms of transportation and repeats the general principles advocated in PPW i.e. that development is encouraged in sustainable, accessible, locations that will reduce the need to travel by car. Its aim is to promote an efficient and sustainable transport system and to counter the negative impacts associated with road traffic growth, for example increased air pollution, green house gases and congestion (2.1). It sees the integration of transport and land use planning as key (2.3) in achieving the Welsh Government Governments' sustainable development policy objectives by:
 - · promoting travel efficient settlement patterns;
 - ensuring new development is located where there is good access by public transport, walking and cycling thereby minimizing the need for travel and fostering social inclusion;
 - managing parking provision;
 - ensuring that new development includes appropriate provision for pedestrians, cycling, public transport, and traffic management and parking/servicing;
 - encouraging the location of development near other related uses to encourage multi-purpose trips; and
 - ensuring that transport infrastructure necessary to serve new development allows existing transport networks to continue to perform their identified functions.
- 2.12 The needs of walkers and cyclists must be taken into consideration and the use of these most sustainable forms of transport encouraged in all developments (TAN18 Chapter 6). Similarly, all development should be accessible by public transport (Chapter 7).

The Active Travel (Wales) Act 2013

- 2.13 The Active Travel (Wales) Act 2013 is Welsh Government legislation aimed to support an increase in the level of walking and cycling in Wales; to encourage a shift in travel behaviour to active travel modes, and to facilitate the building of walking and cycling infrastructure.
- 2.14 The Active Travel (Wales) Act 2013 requires local authorities in Wales to produce maps of walking and cycling networks in their local area, known as Active Travel Network Maps (ATNMs). These maps are designed to show two main things:

- Existing routes those current walking and cycling routes that already meet
 Welsh Government active travel standards, meaning they can be readily used for everyday journeys, and
- **Future routes** new routes that the local authority proposes to create in the future, as well as current routes that are planned for improvement to bring them up to the standards.



Figure 2 Extract from Active Travel Network Map (Source: DataMapWales)

2.15 There is future walking and cycling route shown running through Ystradowen, along Cowbridge Road. The future route links the village to Talbot Green to the north and Cowbridge to the south. The route is identified as being delivered in the medium-term.

3 Existing Conditions

- 3.1 The site is located in Ystradowen, a village located approximately 4km north of Cowbridge and 5km south of Pontyclun.
- 3.2 The amenities located within the village include a public house, church, village hall, children's park and a garage / filling station with an associated convenience store.
- 3.3 A wider range of services and facilities are available in Cowbridge, which is some 4km to the south of the site, or Pontyclun / Talbot Green, some 6km to the north.

Active Travel

- 3.4 The village's amenities are within a short walk of the site. The site is accessed on foot via the existing footways that run alongside Sandy Lane, St Owain's Crescent and Cowbridge Road. The footway on Sandy Lane currently terminates at the site's south western corner. This will be extended into the site as part of the development.
- 3.5 Figure 3 shows the areas that can be accessed within a 30-minute cycle of the application site. It is considered feasible that some journeys from the site to locations within this catchment area can be made by bike. This includes Cowbridge to the south and Talbot Green to the north. The delivery of the proposed Active Travel Route between Cowbridge and Talbot Green will enhance provision for cyclists and encourage more use of this form of transport.

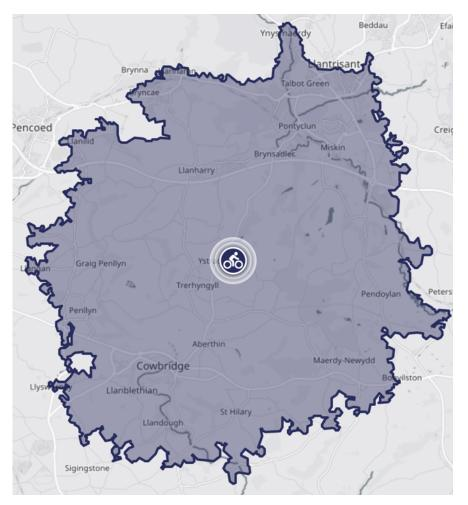


Figure 3 30-Minute Cycle Catchment

Public Transport

3.6 The nearest bus stop to the site are located on Cowbridge Road (Tymawr Close stops). They are a 350m / 4 minute walk from the site and provide access to the 321 (Llantwit Major – Talbot Green) bus service. This runs every two hours, in each direction, Mondays to Saturdays. Journey times to Cowbridge are around 10 minutes and to Talbot Green are around 15 minutes.



Figure 4 Bus Stop Locations

Highway Access

- 3.7 The site is located adjacent to and will be accessed from Sandy Lane. To the west of the site, Sandy Lane has residential properties on both sides. It has. 5.5m to 6m wide carriageway with 2m wide footways on both sides. It is currently subject to a 30mph speed limit and it is assumed that this will reduce to 20mph when this becomes the default speed limit for restricted roads in Wales in September 2023.
- 3.8 Adjacent to the site, Sandy Lane is subject to national speed limits. There are no segregated footways on the northern side of the road. The footway on the southern side of the road extends some 35m to the east of the site's south western corner before terminating. Continuing eastwards along the site's frontage the carriageway narrows to around 3m in places, allowing single file traffic movement only.
- 3.9 A 7-day traffic speed and volume survey was undertaken on Sandy Lane, adjacent to the site, commencing 4th July 2023. The results are provided in full in Appendix 1 and summarised below.

Appendix 1 Sandy Lane traffic Survey

	Southwest bound	Northeast bound	Two- Way
Average Weekday Daily (24 Hr) Flow	205	207	412
Average Weekday am Peak Hour Flow	18	32	50
Average Weekday pm Peak Hour Flow	28	18	44
Average Weekday 85 th Percentile Speed	26.8mph	25.6mph	26.2mph

Table 1 Traffic Survey Summary

- 3.10 Traffic speed (85th percentile) for southwest bound movements was recorded at 26.8mph. Stopping sight distance (SSD) for this speed is calculated¹ as being 37m.
- 3.11 Sandy Lane connects to St Owain's Crescent some 60m to the west of the site. St Owain's Crescent is a residential street and has a 6m wide carriageway with footways on both sides. It, in turn links with Cowbridge Road (A4222), the main street that run through the village.
- 3.12 The roads around the site have a good safety record with no recorded injury accidents within the latest five-year period for which data is available (2017 to 2021 inclusive).



Figure 5 Injury Accident Location & Severity 2017 - 2021

¹ Calculation based on 'Manual for Streets 2' para. 10.1.5

4 Proposed Development

4.1 The planning application is for the construction of 46 homes, including 19 affordable homes.



Figure 6 Proposed Development

4.2 The site's access arrangements are shown in Appendix 2.

Appendix 2 Proposed Access Arrangement

- 4.3 The main body of the site will be served by an adoptable estate road that has a 5.5m wide carriageway and 2m footways on both sides. At the northern end of the site, this leads to a 6.8m wide shared surface street that serves plots 16 to 21 and a pumping station. Swept path analysis has been undertaken to ensure that the layout can accommodate and provide adequate turning space for a 11.2m long refuse vehicle.
- 4.4 Visibility splays of at least 2.4m x 43m are available from the site's access, which exceed the 2.4m x 37m requirement that is based on the recorded 85th percentile speed (see3.10). It is proposed that the speed limit sign will be relocated to the site's south eastern corner, subject to any necessary Traffic Regulation Order, in order that the site's frontage is contained within the urban speed limit area.

4.5 Nine properties will be accessed directly from Sandy Lane. Sandy Lane will be widened across the whole of the frontage of the site to provide a 5.5m wide carriageway and a new 2m wide footway along its northern side. The new footway will provide safe pedestrian access to all of these properties and provides future proofing of active travel provision and connectivity to the wider area. Vehicle crossovers with dropped-kerbs will be provided where new driveways are accessed by crossing the new footway.

Trip Generation

- 4.6 The potential trip generation of the proposed development of the sites has been estimated by reference to the TRICS trip rate database, a database of over 8,000 traffic surveys of various types of development throughout the UK and Ireland.
- 4.7 From the TRICS database evidence of the trip rates of privately owned housing developments in suburban and edge of town locations in mainland Britain (excluding Greater London) have been analysed. The detailed TRICS output is provided as Appendix 3 and summarised in the following tables.

Appendix 3 TRICS Trip Rate Data

	Trip I	Rate per Dwell	ling	Trip Generation (46 Dwellings)			
Time Range	Arrivals	Departures	Total	Arrivals	Departures	Total	
am peak Hour 08:00-09:00	0.137	0.37	0.507	6	17	23	
pm Peak Hour 17:00-18:00	0.341	0.16	0.501	16	7	23	

Table 2 Vehicle Trip Rates & Proposed Development Trip Generation

4.8 The TRICS data suggests that the site has the potential to generate around 23 peak hour vehicle movements. This equates to no more than one additional vehicle movement every 2 to 3 minutes on average during the busiest hours and is not considered to be significant.

5 Summary & Conclusion

- 5.1 In summary this Transport Statement has demonstrated that:
 - The proposed development is in an appropriate location that is accessible to pedestrians, cyclists and public transport users.
 - The amenities available within the village are accessible on foot. A wider range of services and facilities is available in Cowbridge and Talbot Green, both of which are within cycling distance to the site and are connected to Ystradowen by the 321 bus service.
 - Users of the development could therefore access it by sustainable modes of transport and would not be reliant on the car.
 - A safe and appropriate access to the site can be provided from Sandy Lane.
 - It is estimated that the site has the potential to generate around 23 peak hour vehicle movements. This equates to no more than one additional vehicle movement every 2 to 3 minutes on average during the busiest hours and is not considered to be significant.
- 5.2 It is considered that the application site meets planning policy requirements in terms of being in an appropriate location that is safely accessible by all forms of transport and that the impacts of the development on the continued operation and safety of the surrounding highway network would be acceptable.
- 5.3 It is concluded therefore that there are no transport related issues that should prevent planning permission for the proposed development from being granted.



Appendix 1 Sandy Lane traffic Survey

Ystradowen ATC, Sandy Lane

Direction: Southwestbound

Direction: Northeastbound

Direction: Total Flow



Hour Beginning	Tue 04/07/2023	Wed 05/07/2023	Thu 06/07/2023	Fri 07/07/2023	Sat 08/07/2023	Sun 09/07/2023	Mon 10/07/2023	5-Day Ave.	7-Day Ave.
							.,		
00:00	0	0	0	1	0	1	0	0	0
01:00	0	0	0	0	1	0	0	0	0
02:00						0		0	0
03:00	0	1	0	0	0	0	1		0
04:00 05:00	0	1	0 2	0	1	2	0	0	1
06:00	1	1	0		1 2	0	0	1	1
	5	7		1 9				1	1
07:00 08:00	11	16	6 12	40	2	2 6	6 12	7 18	5 14
09:00	14	16	15	21	7	7	20	17	14
10:00	14	16 8	15 16	13	8	11	9	17	14
11:00 12:00	10 9	12 9	10 7	14 28	13 17	11 11	16 13	12 13	12 13
13:00	9	9	10	20	13		12	12	12
14:00	12	9	9	20	3	8		12	10
15:00	28	22	24	20 44	10	10	9 24	28	23
16:00	13	19	16	18	9	5	10	15	13
15:00	16	17	18	18 36	15	4	10 25	22	13
18:00	16	17	18	17	15 8	4 11	25 11	14	19
	7	8	7	7	6			7	7
19:00		8				12	5		
20:00 21:00	19 3	3	4	5 3	5 3	6 1	3 1	7	7 2
22:00	2	2	4	5	1	1	2	3	2
23:00	0	1	5	0	0	1	0	1	1
23:00	U	1	,	U	U	1	U	1	1
Total									
12H(7-19)	150	156	160	280	108	94	167	183	159
16H(6-22)	180	172	174	296	124	113	176	200	176
18H(6-24)	182	175	183	301	125	115	178	204	180
24H(0-24)	183	177	185	302	128	118	179	205	182
2411(0-24)	103	1//	103	302	120	110	1/5	203	102
AM Peak	09:00	08:00	10:00	08:00	11:00	10:00	09:00	08:00	08:00
A. Peak	14	16	16	40	13	11	20	18	14
		20	20				20	-0	
PM Peak	15:00	15:00	15:00	15:00	12:00	19:00	17:00	15:00	15:00
-	28	22	24	44	17	12	25	28	23

Hour Beginning	Tue 04/07/2023	Wed 05/07/2023	Thu 06/07/2023	Fri 07/07/2023	Sat 08/07/2023	Sun 09/07/2023	Mon 10/07/2023	5-Day Ave.	7-Day Ave.
00:00	0	0	0	0	2	0	0	0	0
01:00	1	0	1	0	0	0	0	0	0
02:00	0	0	0	1	0	0	0	0	0
03:00	0	0	0	0	0	0	1	0	0
04:00	0	1	0	0	1	0	0	0	0
05:00	3	2	1	2	0	1	2	2	2
06:00	4	3	5	3	0	0	2	3	2
07:00	12	13	13	23	7	5	11	14	12
08:00	28	27	28	40	5	4	35	32	24
09:00	15	17	10	26	9	11	16	17	15
10:00	13	14	17	19	20	16	11	15	16
11:00	8	12	10	12	8	9	10	10	10
12:00	6	10	17	20	7	6	8	12	11
13:00	13	8	11	14	7	7	9	11	10
14:00	17	12	11	18	6	12	13	14	13
15:00	17	17	10	25	11	7	11	16	14
16:00	18	18	16	25	9	7	11	18	15
17:00	12	7	13	14	8	8	18	13	11
18:00	16	5	11	13	4	11	14	12	11
19:00	10	4	7	4	7	5	6	6	6
20:00	4	9	5	3	2	2	6	5	4
21:00	3	2	3	0	3	0	1	2	2
22:00	2	0	5	6	2	1	0	3	2
23:00	0	0	2	1	1	0	0	1	1
Total									
12H(7-19)	175	160	167	249	101	103	167	184	160
16H(6-22)	196	178	187	259	113	110	182	200	175
18H(6-24)	198	178	194	266	116	111	182	204	178
24H(0-24)	202	181	196	269	119	112	185	207	181
AM Peak	08:00	08:00	08:00	08:00	10:00	10:00	08:00	08:00	08:00
	28	27	28	40	20	16	35	32	24
PM Peak	16:00	16:00	12:00	15:00	15:00	14:00	17:00	16:00	16:00
	18	18	17	25	11	12	18	18	15

Hour Beginning	Tue 04/07/2023	Wed 05/07/2023	Thu 06/07/2023	Fri 07/07/2023	Sat 08/07/2023	Sun 09/07/2023	Mon 10/07/2023	5-Day Ave.	7-Day Ave.
00:00	0	0	0	1	2	1	0	0	1
01:00	1	0	1	0	1	0	0	0	0
02:00	0	0	0	1	0	0	0	0	0
03:00	0	1	0	0	0	0	2	1	0
04:00	0	2	0	0	2	2	0	0	1
05:00	4	2	3	2	1	1	2	3	2
06:00	5	4	5	4	2	0	2	4	3
07:00	17	20	19	32	9	7	17	21	17
08:00	39	43	40	80	8	10	47	50	38
09:00	29	33	25	47	16	18	36	34	29
10:00	25	22	33	32	28	27	20	26	27
11:00	18	24	20	26	21	20	26	23	22
12:00	15	19	24	48	24	17	21	25	24
13:00	22	17	21	34	20	15	21	23	21
14:00	29	21	20	38	9	20	22	26	23
15:00	45	39	34	69	21	17	35	44	37
16:00	31	37	32	43	18	12	21	33	28
17:00	28	24	31	50	23	12	43	35	30
18:00	27	17	28	30	12	22	25	25	23
19:00	17	12	14	11	13	17	11	13	14
20:00	23	13	9	8	7	8	9	12	11
21:00	6	5	6	3	6	1	2	4	4
22:00	4	2	9	11	3	2	2	6	5
23:00	0	1	7	1	1	1	0	2	2
	l								
Total									
12H(7-19)	325	316	327	529	209	197	334	366	320
16H(6-22)	376	350	361 377	555 567	237 241	223	358 360	400	351
18H(6-24)	380	353	377	567	241	226 230	364	407	358
24H(0-24)	385	358	381	5/1	247	230	364	412	362
AM Peak	08:00	08:00	08:00	08:00	10:00	10:00	08:00	08:00	08:00
AIVI PEAK	39	43	40	80	28	27	47	50	38
	39	43	40	80	40	27	47	30	38
PM Peak	15:00	15:00	15:00	15:00	12:00	18:00	17:00	15:00	15:00
- IIII Cuk	45	39	34	69	24	22	43	44	37

Paul Castle Associates

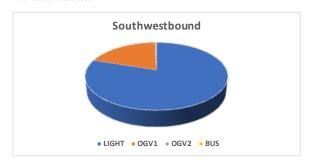
Ystradowen ATC, Sandy Lane

Direction: Southwestbound

	Total				
	Volume	LIGHT	OGV1	OGV2	BUS
Tue 4 Jul 2023	183	144	39	0	0
Wed 5 Jul 2023	177	141	36	0	0
Thu 6 Jul 2023	185	149	36	0	0
Fri 7 Jul 2023	302	222	76	2	2
Sat 8 Jul 2023	128	109	18	1	0
Sun 9 Jul 2023	118	103	14	1	0
Mon 10 Jul 2023	179	150	29	0	0
5 Day Ave.	205	161	43	0	0
7 Day Ave.	182	145	35	1	0

	Total Volume	LIGHT	OGV1	OGV2	BUS
Tue 4 Jul 2023	100.0%	78.7%	21.3%	0.0%	0.0%
Wed 5 Jul 2023	100.0%	79.7%	20.3%	0.0%	0.0%
Thu 6 Jul 2023	100.0%	80.5%	19.5%	0.0%	0.0%
Fri 7 Jul 2023	100.0%	73.5%	25.2%	0.7%	0.7%
Sat 8 Jul 2023	100.0%	85.2%	14.1%	0.8%	0.0%
Sun 9 Jul 2023	100.0%	87.3%	11.9%	0.8%	0.0%
Mon 10 Jul 2023	100.0%	83.8%	16.2%	0.0%	0.0%
5 Day Ave.	100.0%	78.6%	21.1%	0.2%	0.2%
7 Day Ave.	100.0%	80.0%	19.5%	0.3%	0.2%

Paul Castle Associates

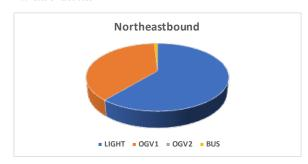


Direction: Northeastbound

	Total Volume	LIGHT	OGV1	OGV2	BUS
Tue 4 Jul 2023	202	162	40	0	0
Wed 5 Jul 2023	181	112	67	0	2
Thu 6 Jul 2023	196	109	85	0	2
Fri 7 Jul 2023	269	147	118	0	4
Sat 8 Jul 2023	119	77	42	0	0
Sun 9 Jul 2023	112	66	46	0	0
Mon 10 Jul 2023	185	100	82	0	3
5 Day Ave.	207	126	78	0	2
7 Day Ave.	181	110	69	0	2

	Total Volume	LIGHT	OGV1	OGV2	BUS
Tue 4 Jul 2023	100.0%	80.2%	19.8%	0.0%	0.0%
Wed 5 Jul 2023	100.0%	61.9%	37.0%	0.0%	1.1%
Thu 6 Jul 2023	100.0%	55.6%	43.4%	0.0%	1.0%
Fri 7 Jul 2023	100.0%	54.6%	43.9%	0.0%	1.5%
Sat 8 Jul 2023	100.0%	64.7%	35.3%	0.0%	0.0%
Sun 9 Jul 2023	100.0%	58.9%	41.1%	0.0%	0.0%
Mon 10 Jul 2023	100.0%	54.1%	44.3%	0.0%	1.6%
5 Day Ave.	100.0%	61.0%	37.9%	0.0%	1.1%
7 Day Ave.	100.0%	61.2%	38.0%	0.0%	0.9%

Paul Castle Associates

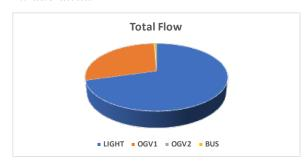


Direction: Total Flow

	Total	LICUT	001/4	ocva	DUC
	Volume	LIGHT	OGV1	OGV2	BUS
Tue 4 Jul 2023	385	306	79	0	0
Wed 5 Jul 2023	358	253	103	0	2
Thu 6 Jul 2023	381	258	121	0	2
Fri 7 Jul 2023	571	369	194	2	6
Sat 8 Jul 2023	247	186	60	1	0
Sun 9 Jul 2023	230	169	60	1	0
Mon 10 Jul 2023	364	250	111	0	3
5 Day Ave.	412	287	122	0	3
7 Day Ave.	362	256	104	1	2

	Total Volume	LIGHT	OGV1	OGV2	BUS
Tue 4 Jul 2023	100.0%	79.5%	20.5%	0.0%	0.0%
Wed 5 Jul 2023	100.0%	70.7%	28.8%	0.0%	0.6%
Thu 6 Jul 2023	100.0%	67.7%	31.8%	0.0%	0.5%
Fri 7 Jul 2023	100.0%	64.6%	34.0%	0.4%	1.1%
Sat 8 Jul 2023	100.0%	75.3%	24.3%	0.4%	0.0%
Sun 9 Jul 2023	100.0%	73.5%	26.1%	0.4%	0.0%
Mon 10 Jul 2023	100.0%	68.7%	30.5%	0.0%	0.8%
5 Day Ave.	100.0%	69.7%	29.5%	0.1%	0.6%
7 Day Ave.	100.0%	70.6%	28.7%	0.2%	0.5%

Paul Castle Associates



Ystradowen ATC, Sandy Lane

Direction: Southwestbound

		Total Volume	85th Percentile	Mean Average	Standard Deviation	Bin 1 <10mph	Bin 2 10<15	Bin 3 15<20	Bin 4 20<25	Bin 5 25<30	Bin 6 30<35	Bin 7 35<40	Bin 8 40<45	Bin 9 45<50	Bin 10 50<55	Bin 11 55<60	Bin 12 >=60
Tue 4 Jul 2	2023	183	26.4	21.4	4.8	6	8	49	78	41	1	0	0	0	0	0	0
Wed 5 Jul	2023	177	28.0	22.7	5.1	3	12	27	76	52	6	1	0	0	0	0	0
Thu 6 Jul 2	2023	185	27.1	21.8	5.1	5	13	39	82	40	6	0	0	0	0	0	0
Fri 7 Jul 2	023	302	27.0	21.1	5.7	17	30	59	119	72	5	0	0	0	0	0	0
Sat 8 Jul 2	2023	128	25.2	20.1	5.0	6	12	38	57	13	2	0	0	0	0	0	0
Sun 9 Jul 2	2023	118	25.6	20.6	4.8	5	8	31	59	13	2	0	0	0	0	0	0
Mon 10 Jul	12023	179	25.7	20.8	4.8	4	18	46	81	29	1	0	0	0	0	0	0
5 Day A	ve.	205	26.8	21.5	5.1	7	16	44	87	47	4	0	0	0	0	0	0
7 Day A	ve.	182	26.4	21.2	5.0	7	14	41	79	37	3	0	0	0	0	0	0

Paul Castle Associates

Direction: Northeastbound

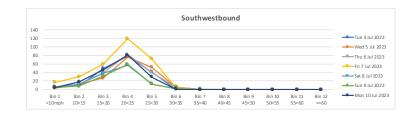
	Total Volume	85th Percentile	Mean Average	Standard Deviation	Bin 1 <10mph	Bin 2 10<15	Bin 3 15<20	Bin 4 20<25	Bin 5 25<30	Bin 6 30<35	Bin 7 35<40	Bin 8 40<45	Bin 9 45<50	Bin 10 50<55	Bin 11 55<60	Bin 12 >=60
Tue 4 Jul 2023	202	24.2	19.8	4.2	3	20	80	80	19	0	0	0	0	0	0	0
Wed 5 Jul 2023	181	25.5	21.4	4.0	1	10	46	96	28	0	ō	0	ō	0	ō	0
Thu 6 Jul 2023	196	26.1	21.3	4.6	1	17	50	91	33	4	0	0	0	0	0	0
Fri 7 Jul 2023	269	26.3	21.6	4.6	0	19	75	124	40	11	0	0	0	0	0	0
Sat 8 Jul 2023	119	25.5	21.1	4.3	0	10	32	60	15	2	0	0	0	0	0	0
Sun 9 Jul 2023	112	25.1	20.6	4.4	1	9	39	47	15	1	0	0	0	0	0	0
Mon 10 Jul 2023	185	25.9	21.3	4.5	3	10	49	93	26	4	0	0	0	0	0	0
5 Day Ave.	207	25.6	21.1	4.4	2	15	60	97	29	4	0	0	0	0	0	0
7 Day Ave.	181	25.5	21.0	4.4	1	14	53	84	25	3	0	0	0	0	0	0

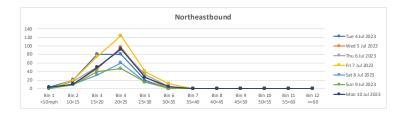
Paul Castle Associates

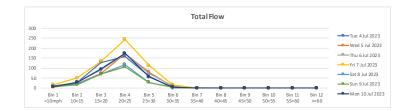
Direction: Total Flow

	Total Volume	85th Percentile	Mean Average	Standard Deviation	Bin 1 <10mph	Bin 2 10<15	Bin 3 15<20	Bin 4 20<25	Bin 5 25<30	Bin 6 30<35	Bin 7 35<40	Bin 8 40<45	Bin 9 45<50	Bin 10 50<55	Bin 11 55<60	Bin 12 >=60
Tue 4 Jul 2023	385	25.3	20.6	4.6	9	28	129	158	60	1	0	0	0	0	0	0
Wed 5 Jul 2023	358	26.8	22.0	4.6	4	22	73	172	80	6	1	0	0	0	0	0
Thu 6 Jul 2023	381	26.6	21.5	4.9	6	30	89	173	73	10	0	0	0	0	0	0
Fri 7 Jul 2023	571	26.7	21.3	5.2	17	49	134	243	112	16	0	0	0	0	0	0
Sat 8 Jul 2023	247	25.4	20.6	4.7	6	22	70	117	28	4	0	0	0	0	0	0
Sun 9 Jul 2023	230	25.4	20.6	4.6	6	17	70	106	28	3	0	0	0	0	0	0
Mon 10 Jul 2023	364	25.8	21.0	4.6	7	28	95	174	55	5	0	0	0	0	0	0
5 Day Ave.	412	26.2	21.3	4.8	9	31	104	184	76	8	0	0	0	0	0	0
7 Day Ave.	362	26.0	21.1	4.7	8	28	94	163	62	6	0	0	0	0	0	0

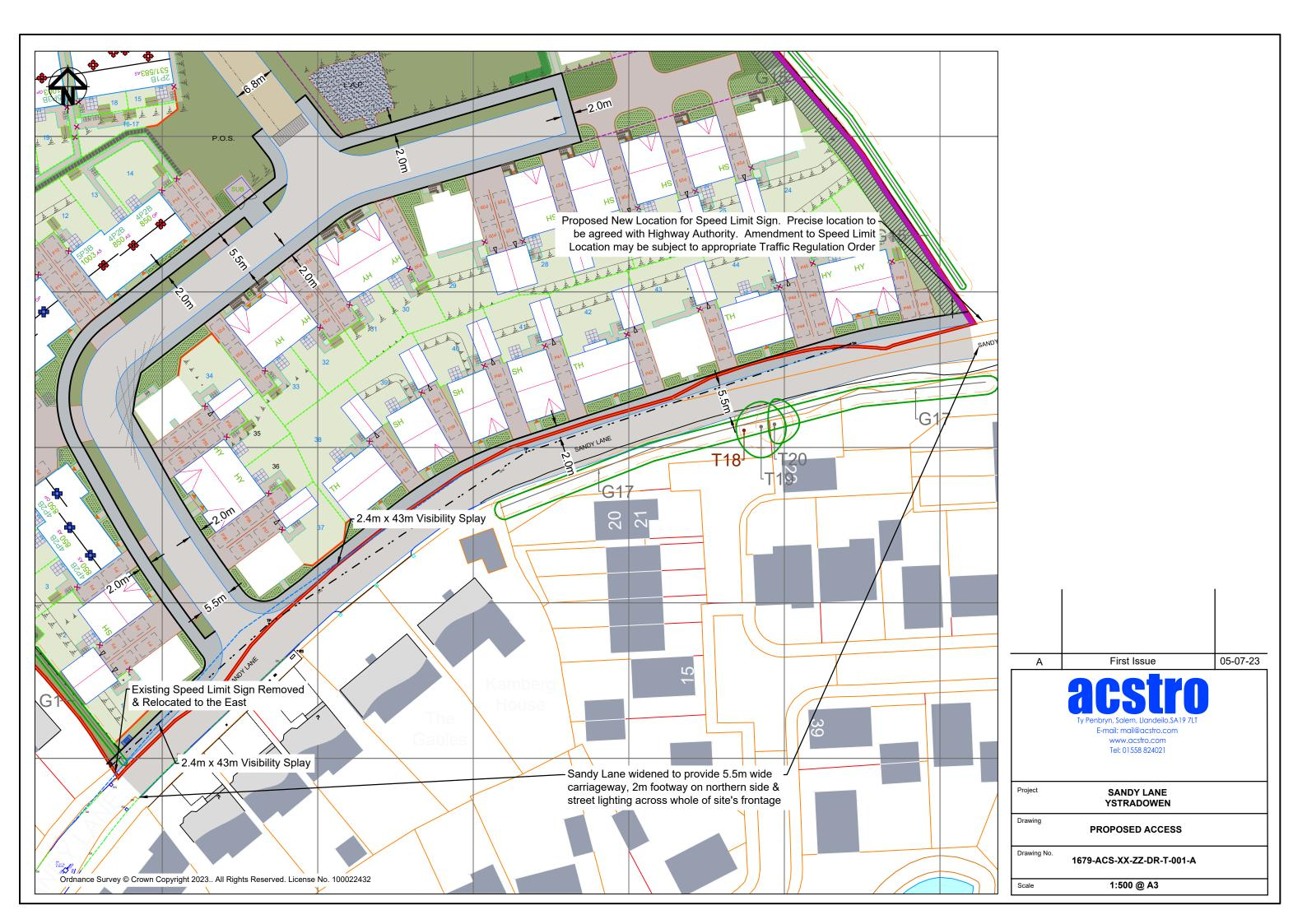
Paul Castle Associates

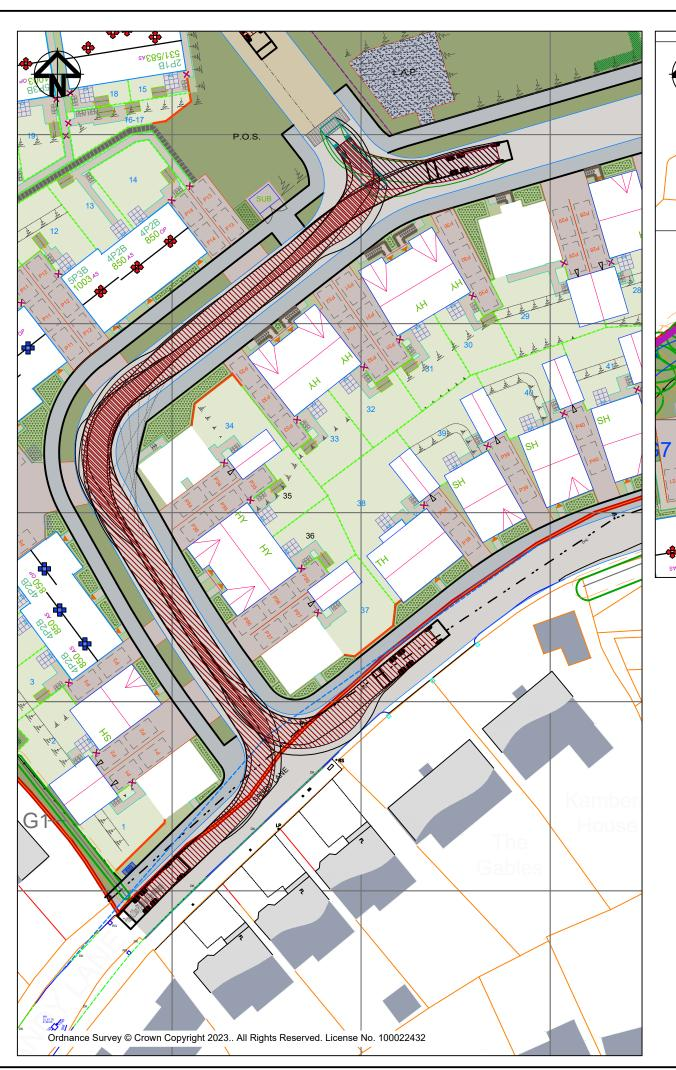




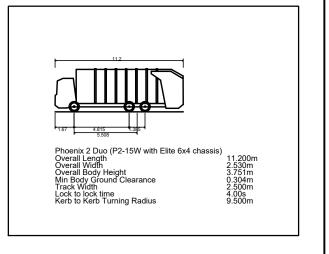


Appendix 2 Proposed Access Arrangement











Appendix 3 TRICS Trip Rate Data

Calculation Reference: AUDIT-648801-221207-1248

Acstro Ltd Salem Llandeilo Licence No: 648801

TRIP RATE CALCULATION SELECTION PARAMETERS:

Land Use : 03 - RESIDENTIAL

Category : A - HOUSES PRIVATELY OWNED TOTAL VEHICLES

VG

VALE OF GLAMORGAN

101	AL VLITICELS	
Cala	atad ragions and areas.	
	cted regions and areas:	
02	SOUTH EAST	1 days
	BO BEDFORD	1 days
	CT CENTRAL BEDFORDSHIRE	1 days
	ES EAST SUSSEX	4 days
	EX ESSEX	2 days
	HC HAMPSHIRE	8 days
	HF HERTFORDSHIRE	2 days
	KC KENT	5 days
	MW MEDWAY	1 days
	SC SURREY	3 days
	SP SOUTHAMPTON	1 days
	WS WEST SUSSEX	5 days
03	SOUTH WEST	3
	BC BOURNEMOUTH CHRISTCHURCH & POOLE	1 days
	DC DORSET	1 days
	DV DEVON	2 days
	SD SWINDON	1 days
	SM SOMERSET	1 days
	TB TORBAY	1 days
04	EAST ANGLIA	1 days
04	NF NORFOLK	10 days
	PB PETERBOROUGH	1 days
OF		3 days
05	EAST MIDLANDS	1
	DY DERBY	1 days
	LN LINCOLNSHIRE	1 days
	NT NOTTINGHAMSHIRE	1 days
06	WEST MIDLANDS	
	SH SHROPSHIRE	1 days
	ST STAFFORDSHIRE	3 days
	WK WARWICKSHIRE	2 days
	WM WEST MIDLANDS	1 days
	WO WORCESTERSHIRE	1 days
07	YORKSHIRE & NORTH LINCOLNSHIRE	
	NE NORTH EAST LINCOLNSHIRE	1 days
	NY NORTH YORKSHIRE	3 days
80	NORTH WEST	_
	AC CHESHIRE WEST & CHESTER	1 days
	EC CHESHIRE EAST	1 days
	LC LANCASHIRE	1 days
09	NORTH	
	CB CUMBRIA	1 days
	DH DURHAM	2 days
10	WALES	z days
	PS POWYS	2 days
	ro vale of clamopean	2 uays

This section displays the number of survey days per TRICS® sub-region in the selected set

1 days

TRICS 7.9.3 071022 B20.58 Database right of TRICS Consortium Limited, 2022. All rights reserved

Wednesday 07/12/22

Page 2

Acstro Ltd Salem Llandeilo Licence No: 648801

Primary Filtering selection:

This data displays the chosen trip rate parameter and its selected range. Only sites that fall within the parameter range are included in the trip rate calculation.

Parameter: No of Dwellings Actual Range: 8 to 371 (units:) Range Selected by User: 6 to 400 (units:)

Parking Spaces Range: All Surveys Included

Parking Spaces per Dwelling Range: All Surveys Included

Bedrooms per Dwelling Range: All Surveys Included

Percentage of dwellings privately owned: All Surveys Included

Public Transport Provision:

Selection by: Include all surveys

Date Range: 01/01/14 to 30/06/22

This data displays the range of survey dates selected. Only surveys that were conducted within this date range are included in the trip rate calculation.

Selected survey days:

 Monday
 18 days

 Tuesday
 13 days

 Wednesday
 23 days

 Thursday
 15 days

 Friday
 9 days

This data displays the number of selected surveys by day of the week.

Selected survey types:

Manual count 72 days
Directional ATC Count 6 days

This data displays the number of manual classified surveys and the number of unclassified ATC surveys, the total adding up to the overall number of surveys in the selected set. Manual surveys are undertaken using staff, whilst ATC surveys are undertaking using machines.

Selected Locations:

Edge of Town Centre	7
Suburban Area (PPS6 Out of Centre)	14
Edge of Town	57

This data displays the number of surveys per main location category within the selected set. The main location categories consist of Free Standing, Edge of Town, Suburban Area, Neighbourhood Centre, Edge of Town Centre, Town Centre and Not Known.

Selected Location Sub Categories:

Residential Zone	
Village	1
Out of Town	3
No Sub Category	2

This data displays the number of surveys per location sub-category within the selected set. The location sub-categories consist of Commercial Zone, Industrial Zone, Development Zone, Residential Zone, Retail Zone, Built-Up Zone, Village, Out of Town, High Street and No Sub Category.

Secondary Filtering selection:

Use Class:

C3 78 days

This data displays the number of surveys per Use Class classification within the selected set. The Use Classes Order 2005 has been used for this purpose, which can be found within the Library module of TRICS®.

Population within 500m Range:

All Surveys Included

Page

Acstro Ltd Salem Llandeilo Licence No: 648801

Secondary Filtering selection (Cont.):

Population within 1 mile:

1,000 or Less	1 days
1,001 to 5,000	5 days
5,001 to 10,000	18 days
10,001 to 15,000	26 days
15,001 to 20,000	10 days
20,001 to 25,000	10 days
25,001 to 50,000	8 days

This data displays the number of selected surveys within stated 1-mile radii of population.

Population within 5 miles:

14 days
7 days
9 days
12 days
2 days
25 days
9 days

This data displays the number of selected surveys within stated 5-mile radii of population.

Car ownership within 5 miles:

0.5 or Less	1 days
0.6 to 1.0	21 days
1.1 to 1.5	53 days
1.6 to 2.0	3 days

This data displays the number of selected surveys within stated ranges of average cars owned per residential dwelling, within a radius of 5-miles of selected survey sites.

Travel Plan:

Yes	32 days
No	46 days

This data displays the number of surveys within the selected set that were undertaken at sites with Travel Plans in place, and the number of surveys that were undertaken at sites without Travel Plans.

PTAL Rating:

No PTAL Present	77 days
2 Poor	1 days

This data displays the number of selected surveys with PTAL Ratings.

Covid-19 Restrictions Yes At least one surv

At least one survey within the selected data set was undertaken at a time of Covid-19 restrictions

Licence No: 648801 Acstro Ltd Salem Llandeilo

LIST OF SITES relevant to selection parameters

CHESHIRE WEST & CHESTER AC-03-A-04 **TOWN HOUSES**

LONDON ROAD NORTHWICH LEFTWICH

Suburban Area (PPS6 Out of Centre)

Residential Zone

Total No of Dwellings: 24

Survey date: THURSDAY 06/06/19 Survey Type: MANUAL

BC-03-A-02 BOURNEMOUTH CHRISTCHURCH & POOLE **BUNGALOWS**

HURSTDENE ROAD **BOURNEMOUTH** CASTLE LANE WEST Edge of Town Residential Zone

Total No of Dwellings: 28

24/03/14 Survey date: MONDAY Survey Type: MANUAL

3 BO-03-A-01 **DETACHED HOUSES** BEDFORD

CARNOUSTIE DRIVE

BEDFORD GREAT DENHAM Edge of Town Residential Zone

Total No of Dwellings: 30

Survey date: THURSDAY 15/10/20 Survey Type: MANUAL

CB-03-A-05 DETACHED/TERRACED HOUSING CUMBRIA

MACADAM WAY **PENRITH**

Edge of Town Centre Residential Zone

Total No of Dwellings: 50

Survey Type: MANUAL Survey date: TUESDAY 21/06/16 CENTRAL BEDFORDSHIRE

5 CT-03-A-01 MIXED HOUSES

ARLESEY ROAD **STOTFOLD**

Edge of Town Residential Zone

Total No of Dwellings: 46

Survey date: WEDNESDAY 22/06/22 Survey Type: MANUAL

DC-03-A-09 MIXED HOUSES **DORSET**

A350

SHAFTESBURY

Edge of Town No Sub Category

Total No of Dwellings: 50

Survey date: FRIDAY 19/11/21 Survey Type: MANUAL

DH-03-A-01 SEMI DETACHED DURHAM

GREENFIELDS ROAD **BISHOP AUCKLAND**

Suburban Area (PPS6 Out of Centre)

Residential Zone

Total No of Dwellings: 50

Survey date: TUESDAY 28/03/17 Survey Type: MANUAL

Acstro Ltd Salem Llandeilo Licence No: 648801

LIST OF SITES relevant to selection parameters (Cont.)

8 DH-03-A-03 SEMI-DETACHED & TERRACED DURHAM

PILGRIMS WAY DURHAM

Edge of Town Residential Zone

Total No of Dwellings: 57

Survey date: FRIDAY 19/10/18 Survey Type: MANUAL

DV-03-A-02 HOUSES & BUNGALOWS DEVON

MILLHEAD ROAD HONITON

Suburban Area (PPS6 Out of Centre)

Residential Zone

Total No of Dwellings: 116

Survey date: FRIDAY 25/09/15 Survey Type: MANUAL

10 DV-03-A-03 TERRACED & SEMI DETACHED DEVON

LOWER BRAND LANE

HONITON

Suburban Area (PPS6 Out of Centre)

Residential Zone

Total No of Dwellings: 70

Survey date: MONDAY 28/09/15 Survey Type: MANUAL

11 DY-03-A-01 MI XED HOUSES DERBY

RADBOURNE LANE

DERBY

Edge of Town Residential Zone

Total No of Dwellings: 371

Survey date: TUESDAY 10/07/18 Survey Type: MANUAL

12 EC-03-A-06 TERRACED HOUSES CHESHI RE ÉAST

GREYSTOKE ROAD MACCLESFIELD HURDSFIELD Edge of Town Residential Zone

Total No of Dwellings: 24

Survey date: MONDAY 24/11/14 Survey Type: MANUAL

13 ES-03-A-03 MI XED HOUSES & FLATS EAST SUSSEX

SHEPHAM LANE POLEGATE

Edge of Town Residential Zone

Total No of Dwellings: 212

Survey datë: MONDAY 11/07/16 Survey Type: MANUAL

14 ES-03-A-04 MI XED HOUSES & FLATS EAST SUSSEX

NEW LYDD ROAD

CAMBER

Edge of Town Residential Zone

Total No of Dwellings: 134

Survey date: FRIDAY 15/07/16 Survey Type: MANUAL

Acstro Ltd Salem Llandeilo Licence No: 648801

LIST OF SITES relevant to selection parameters (Cont.)

15 ES-03-A-05 MI XED HOUSES & FLATS EAST SUSSEX

RATTLE ROAD
NEAR EASTBOURNE
STONE CROSS
Edge of Town
Residential Zone

Total No of Dwellings: 99

Survey date: WEDNESDAY 05/06/19 Survey Type: MANUAL

16 ES-03-A-07 MI XED HOUSES & FLATS EAST SUSSEX

NEW ROAD HAILSHAM HELLINGLY Edge of Town Residential Zone

Total No of Dwellings: 91

Survey date: THURSDAY 07/11/19 Survey Type: MANUAL

17 EX-03-A-02 DETACHED & SEMI-DETACHED ESSEX

MANOR ROAD CHIGWELL GRANGE HILL Edge of Town Residential Zone

Total No of Dwellings: 97

Survey date: MONDAY 27/11/17 Survey Type: MANUAL

18 EX-03-A-03 MI XED HOUSES ESSEX

KESTREL GROVE RAYLEIGH

> Edge of Town Residential Zone

Total No of Dwellings: 123

Survey date: MONDAY 27/09/21 Survey Type: MANUAL

19 HC-03-A-21 TERRACED & SEMI-DETACHED HAMPSHIRE

PRIESTLEY ROAD BASINGSTOKE HOUNDMILLS Edge of Town Residential Zone

Total No of Dwellings: 39

Survey date: TUESDAY 13/11/18 Survey Type: MANUAL

20 HC-03-A-22 MI XED HOUSES HAMPSHI RE

BOW LAKE GARDENS NEAR EASTLEIGH BISHOPSTOKE Edge of Town Residential Zone

Total No of Dwellings: 40

Survey daté: WEDNESDAY 31/10/18 Survey Type: MANUAL

21 HC-03-A-23 HOUSES & FLATS HAMPSHIRE

CANADA WAY LIPHOOK

Suburban Area (PPS6 Out of Centre)

Residential Zone

Total No of Dwellings: 62

Survey date: TUESDAY 19/11/19 Survey Type: MANUAL

Acstro Ltd Salem Llandeilo Licence No: 648801

LIST OF SITES relevant to selection parameters (Cont.)

22 HC-03-A-24 MI XED HOUSES & FLATS HAMPSHIRE

STONEHAM LANE EASTLEIGH

Edge of Town Residential Zone

Total No of Dwellings: 243

Survey date: WEDNESDAY 10/11/21 Survey Type: MANUAL

23 HC-03-A-26 MI XED HOUSES & FLATS HAMPSHI RE

BOTLEY ROAD WHITELEY

Edge of Town Out of Town

Total No of Dwellings: 270

Survey date: THURSDAY 24/06/21 Survey Type: MANUAL

24 HC-03-A-27 MI XED HOUSES HAMPSHÎ RÊ

DAIRY ROAD

ANDOVER

Edge of Town Residential Zone

Total No of Dwellings: 73

Survey date: TUESDAY 16/11/21 Survey Type: MANUAL

25 HC-03-A-28 MI XED HOUSES & FLATS HAMPSHI RE

EAGLE AVENUE WATERLOOVILLE LOVEDEAN Edge of Town Residential Zone

Total No of Dwellings: 125

Survey date: MONDAY 08/11/21 Survey Type: MANUAL

26 HC-03-A-29 MI XED HOUSES & FLATS HAMPSHÍ RÉ

CROW LANE RINGWOOD CROW Edge of Town Residential Zone

Total No of Dwellings: 195

Survey date: THURSDAY 30/06/22 Survey Type: MANUAL

27 HF-03-A-03 MI XED HOUSES HERTFORDSHI RE

HARE STREET ROAD BUNTINGFORD

Edge of Town Residential Zone

Total No of Dwellings: 160

Survey date: MONDAY 08/07/19 Survey Type: MANUAL

28 HF-03-A-04 TERRACED HOUSES HERTFORDSHIRE

HOLMSIDE RISE WATFORD SOUTH OXHEY Edge of Town Residential Zone Total No of Dwellings:

Total No of Dwellings: 8

Survey date: TUESDAY 08/06/21 Survey Type: MANUAL

Acstro Ltd Salem Llandeilo Licence No: 648801

LIST OF SITES relevant to selection parameters (Cont.)

29 KC-03-A-03 MI XED HOUSES & FLATS KENT

HYTHE ROAD ASHFORD

WILLESBOROUGH Suburban Area (PPS6 Out of Centre)

Residential Zone

Total No of Dwellings: 51

Survey date: THURSDAY 14/07/16 Survey Type: MANUAL

30 KC-03-A-04 SEMI-DETACHED & TERRACED KENT

KILN BARN ROAD AYLESFORD DITTON Edge of Town Residential Zone

Total No of Dwellings: 110

Survey date: FRIDAY 22/09/17 Survey Type: MANUAL

31 KC-03-A-06 MI XED HOUSES & FLATS KENT

MARGATE ROAD HERNE BAY

Suburban Area (PPS6 Out of Centre)

Residential Zone

Total No of Dwellings: 363

Survey date: WEDNESDAY 27/09/17 Survey Type: MANUAL

32 KC-03-A-07 MI XED HOUSES KENT

RECULVER ROAD HERNE BAY

> Edge of Town Residential Zone

Total No of Dwellings: 288

Survey date: WEDNESDAY 27/09/17 Survey Type: MANUAL

33 KC-03-A-09 MI XED HOUSES & FLATS KENT

WESTERN LINK FAVERSHAM DAVINGTON Edge of Town Residential Zone

Total No of Dwellings: 14

Survey date: WEDNESDAY 09/06/21 Survey Type: MANUAL

34 LC-03-A-31 DETACHED HOUSES LANCASHIRE

GREENSIDE PRESTON COTTAM Edge of Town Residential Zone

Total No of Dwellings: 32

Survey daté: FRIDAY 17/11/17 Survey Type: MANUAL

35 LN-03-A-04 DETACHED & SEMI-DETACHED LINCOLNSHIRE

EGERTON ROAD LINCOLN

Edge of Town Centre Residential Zone

Total No of Dwellings: 30

Survey date: MONDAY 29/06/15 Survey Type: MANUAL

Licence No: 648801 Acstro Ltd Salem Llandeilo

LIST OF SITES relevant to selection parameters (Cont.)

MEDWAY MW-03-A-02 MI XED HOUSES

OTTERHAM QUAY LANE

RAINHAM

Edge of Town Residential Zone

Total No of Dwellings: 19

Survey date: MONDAY 06/06/22 Survey Type: MANUAL NORTH EAST LINCOLNSHIRE

37 NE-03-A-03 PRIVATE HOUSES

STATION ROAD **SCUNTHORPE**

Edge of Town Centre Residential Zone

Total No of Dwellings: 180

Survey date: TUESDAY 20/05/14 Survey Type: MANUAL

38 NF-03-A-03 **DETACHED HOUSES** NORFOLK

HALING WAY **THETFORD**

Edge of Town Residential Zone

Total No of Dwellings: 10

> Survey date: WEDNESDAY 16/09/15 Survey Type: MANUAL

NF-03-A-06 NORFOLK MI XED HOUSES

BEAUFORT WAY GREAT YARMOUTH BRADWELL

Edge of Town Residential Zone

Total No of Dwellings: 275

Survey date: MONDAY 23/09/19 Survey Type: MANUAL

40 NF-03-A-07 MIXED HOUSES & FLATS NORFOLK

SILFIELD ROAD **WYMONDHAM**

Edge of Town Out of Town

297 Total No of Dwellings:

Survey date: FRIDAY 20/09/19 Survey Type: DIRECTIONAL ATC COUNT

NF-03-A-10 NORFOLK MIXED HOUSES & FLATS

HUNSTANTON ROAD HUNSTANTON

Edge of Town Residential Zone

Total No of Dwellings: 17

Survey date: WEDNESDAY 12/09/18 Survey Type: DIRECTIONAL ATC COUNT

NF-03-A-16 42 MIXED HOUSES & FLATS NORFOLK

NORWICH COMMON **WYMONDHAM**

Edge of Town Residential Zone

Total No of Dwellings: 138

Survey date: TUESDAY 20/10/15 Survey Type: DIRECTIONAL ATC COUNT

43 NF-03-A-24 MIXED HOUSES & FLATS NORFOLK

HUNSTANTON ROAD HUNSTANTON

> Edge of Town Residential Zone

Total No of Dwellings: 127

22/09/21 Survey date: WEDNESDAY Survey Type: DIRECTIONAL ATC COUNT

Licence No: 648801 Acstro Ltd Salem Llandeilo

LIST OF SITES relevant to selection parameters (Cont.)

NORFOLK NF-03-A-25 MIXED HOUSES & FLATS

WOODFARM LANE GORLESTON-ON-SEA

Edge of Town Residential Zone

Total No of Dwellings: 55

Survey date: TUESDAY 21/09/21 Survey Type: MANUAL

NF-03-A-26 45 MI XED HOUSES NORFOLK

HEATH DRIVE

HOLT

Edge of Town Residential Zone

Total No of Dwellings:

22/09/21 Survey date: WEDNESDAY Survey Type: DIRECTIONAL ATC COUNT

46 NF-03-A-28 MIXED HOUSES NORFOLK

NORTH WALSHAM ROAD

NORTH WALSHAM

Edge of Town Residential Zone

Total No of Dwellings:

100 Survey date: WEDNESDAY 22/09/21

Survey Type: DIRECTIONAL ATC COUNT

NF-03-A-30 MIXED HOUSES NORFOLK

BRANDON ROAD SWAFFHAM

> Edge of Town Residential Zone

Total No of Dwellings: 266

Survey date: THURSDAY 23/09/21 Survey Type: MANUAL

NOTTI NGHAMSHI RE 48 NT-03-A-08 **DETACHED HOUSES**

WIGHAY ROAD HUCKNALL

> Edge of Town Residential Zone

Total No of Dwellings: 36

Survey date: MONDAY 18/10/21 Survey Type: MANUAL NY-03-A-12 **TOWN HOUSES** NORTH YORKSHIRE 49

RACECOURSE LANE

NORTHALLERTON

Edge of Town Centre Residential Zone

Total No of Dwellings: 47

Survey date: TUESDAY 27/09/16 Survey Type: MANUAL NORTH YORKSHIRE

50 NY-03-A-13 **TERRACED HOUSES** CATTERICK ROAD

> CATTERICK GARRISON OLD HOSPITAL COMPOUND

Suburban Area (PPS6 Out of Centre)

Residential Zone

Total No of Dwellings: 10

Survey date: WEDNESDAY 10/05/17 Survey Type: MANUAL

Licence No: 648801

LIST OF SITES relevant to selection parameters (Cont.)

NORTH YORKSHIRE NY-03-A-14 **DETACHED & BUNGALOWS**

PALACE ROAD **RIPON**

Salem

Acstro Ltd

Edge of Town Residential Zone

Llandeilo

Total No of Dwellings: 45

Survey date: WEDNESDAY 18/05/22 Survey Type: MANUAL

PETERBÖRŐÚGH 52 PB-03-A-04 **DETACHED HOUSES**

EASTFIELD ROAD PETERBOROUGH

Suburban Area (PPS6 Out of Centre)

Residential Zone

Total No of Dwellings: 28

> Survey date: MONDAY 17/10/16 Survey Type: MANUAL

PS-03-A-01 53 MIXED HOUSES **POWYS**

BRYN GLAS WELSHPOOL

Edge of Town Centre Residential Zone

Total No of Dwellings: 16

Survey date: MONDAY 11/05/15 Survey Type: MANUAL

PS-03-A-02 DETACHED/SEMI-DETACHED **POWYS**

GUNROG ROAD WELSHPOOL

Suburban Area (PPS6 Out of Centre)

Residential Zone

Total No of Dwellings: 28

Survey date: MONDAY 11/05/15 Survey Type: MANUAL

SC-03-A-04 **DETACHED & TERRACED SURREY**

HIGH ROAD **BYFLEET**

Edge of Town Residential Zone

Total No of Dwellings: 71

Survey date: THURSDAY 23/01/14 Survey Type: MANUAL

SC-03-A-05 MIXED HOUSES **SURREY** 56

REIGATE ROAD

HORLEY

Edge of Town Residential Zone

Total No of Dwellings: 207

Survey date: MONDAY 01/04/19 Survey Type: MANUAL

SC-03-A-07 MI XED HOUSES SURREY

FOLLY HILL FARNHAM

Edge of Town Residential Zone

Total No of Dwellings:

Survey date: WEDNESDAY 11/05/22 Survey Type: MANUAL

Llandeilo Licence No: 648801 Acstro Ltd Salem

LIST OF SITES relevant to selection parameters (Cont.)

SWINDON 58 SD-03-A-01 SEMI DETACHED

HEADLANDS GROVE

SWINDON

Suburban Area (PPS6 Out of Centre)

Residential Zone

Total No of Dwellings: 27

Survey date: THURSDAY 22/09/16 Survey Type: MANUAL

SUFFOLK 59 SF-03-A-05 **DETACHED HOUSES**

VALE LANE

BURY ST EDMUNDS

Edge of Town Residential Zone

Total No of Dwellings: 18

> Survey date: WEDNESDAY 09/09/15 Survey Type: MANUAL

60 SF-03-A-09 MIXED HOUSES & FLATS SUFFOLK

FOXHALL ROAD **IPSWICH**

Suburban Area (PPS6 Out of Centre)

Residential Zone

Total No of Dwellings: 179

Survey date: THURSDAY 24/06/21 Survey Type: MANUAL

SF-03-A-10 TERRACED & SEMI-DETACHED SUFFOLK

LOVETOFTS DRIVE

IPSWICH

WHITEHOUSE

Edge of Town

Residential Zone

Total No of Dwellings: 149

Survey Type: MANUAL Survey date: TUESDAY 22/06/21

62 SH-03-A-06 **BUNGALOWS SHROPSHIRE**

ELLESMERE ROAD

SHREWSBURY

Edge of Town

Residential Zone

Total No of Dwellings: 16

Survey date: THURSDAY 22/05/14 Survey Type: MANUAL

DETACHED & SEMI SOMERSET 63 SM-03-A-01

WEMBDON ROAD **BRIDGWATER**

NORTHFIELD

Edge of Town

Residential Zone

Total No of Dwellings: 33

Survey date: THURSDAY 24/09/15 Survey Type: MANUAL

SP-03-A-02 SOUTHAMPTON MIXED HOUSES & FLATS 64

BARNFIELD WAY

NEAR SOUTHAMPTON

HEDGE END

Edge of Town

Out of Town

Total No of Dwellings: 250

Survey date: TUESDAY 12/10/21 Survey Type: MANUAL

STAFFORDSHI RE ST-03-A-06 SEMI-DET. & TERRACED 65

STANFORD ROAD

WOLVERHAMPTON

BLAKENHALL

Edge of Town Centre

No Sub Category

Total No of Dwellings: 17

Survey date: FRIDAY 09/05/14 Survey Type: MANUAL

Llandeilo Licence No: 648801 Acstro Ltd Salem

LIST OF SITES relevant to selection parameters (Cont.)

STAFFORDSHI RE ST-03-A-07 **DETACHED & SEMI-DETACHED**

BEACONSIDE STAFFORD MARSTON GATE Edge of Town

Residential Zone Total No of Dwellings: 248

Survey date: WEDNESDAY 22/11/17 Survey Type: MANUAL

67 ST-03-A-08 **DETACHED HOUSES** STAFFORDSHI RE

SILKMORE CRESCENT **STAFFORD**

MEADOWCROFT PARK

Edge of Town Residential Zone

Total No of Dwellings: 26

Survey date: WEDNESDAY 22/11/17 Survey Type: MANUAL

68 TB-03-A-01 **TERRACED HOUSES TORBAY**

BRONSHILL ROAD

TORQUAY

Suburban Area (PPS6 Out of Centre)

Residential Zone

Total No of Dwellings:

Survey date: WEDNESDAY 30/09/15 Survey Type: MANUAL VG-03-A-01 SEMI-DETACHED & TERRACED VALE OF GLAMORGAN

ARTHUR STREET

BARRY

Edge of Town Residential Zone

Total No of Dwellings: 12

Survey Type: MANUAL Survey date: MONDAY 08/05/17

WARWIČKŚHIRE WK-03-A-03 **DETACHED HOUSES**

BRESE AVENUE WARWICK **GUYS CLIFFE**

Suburban Area (PPS6 Out of Centre)

Residential Zone

Total No of Dwellings: 23

Survey date: WEDNESDAY 25/09/19 Survey Type: MANUAL

WK-03-A-04 **DETACHED HOUSES** WARWICKSHIRE

DALEHOUSE LANE **KENILWORTH**

> Edge of Town Residential Zone

Total No of Dwellings: 49

> Survey date: FRIDAY 27/09/19 Survey Type: MANUAL

WEST MIDLANDS 72 WM-03-A-05 TERRACED & DETACHED

COUNDON ROAD COVENTRY

Edge of Town Centre Residential Zone

Total No of Dwellings: 89

Survey Type: MANUAL Survey date: MONDAY 21/11/16

WO-03-A-07 MIXED HOUSES & FLATS **WORCESTERSHIRE** 73

RYE GRASS LANE

REDDITCH

Edge of Town Residential Zone

Total No of Dwellings: 47

01/10/20 Survey date: THURSDAY Survey Type: MANUAL

Acstro Ltd Salem Llandeilo Licence No: 648801

LIST OF SITES relevant to selection parameters (Cont.)

74 WS-03-A-04 MIXED HOUSES WEST SUSSEX

HILLS FARM LANE

HORSHAM

BROADBRIDGE HEATH

Edge of Town Residential Zone

Total No of Dwellings: 151

Survey date: THURSDAY 11/12/14 Survey Type: MANUAL

75 WS-03-A-08 MI XED HOUSES WEST SUSSEX

ROUNDSTONE LANE

ANGMERING

Edge of Town Residential Zone

Total No of Dwellings: 180

Survey date: THURSDAY 19/04/18 Survey Type: MANUAL

76 WS-03-A-12 MI XED HOUSES WEST SUSSEX

MADGWICK LANE CHICHESTER WESTHAMPNETT Edge of Town Village

Total No of Dwellings: 152

Survey date: WEDNESDAY 16/06/21 Survey Type: MANUAL

77 WS-03-A-13 MI XED HOUSES & FLATS WEST SÜSSÉX

LITTLEHAMPTON ROAD

WORTHING

WEST DURRINGTON Edge of Town

Residential Zone

Total No of Dwellings: 197

Survey date: WEDNESDAY 23/06/21 Survey Type: MANUAL

8 WS-03-A-14 MIXED HOUSES

TODDINGTON LANE LITTLEHAMPTON

LIIILE

WICK

Edge of Town Residential Zone

Total No of Dwellings: 117

Survey date: WEDNESDAY 20/10/21 Survey Type: MANUAL

This section provides a list of all survey sites and days in the selected set. For each individual survey site, it displays a unique site reference code and site address, the selected trip rate calculation parameter and its value, the day of the week and date of each survey, and whether the survey was a manual classified count or an ATC count.

WEST SUSSEX

Acstro Ltd Salem Llandeilo Licence No: 648801

TRIP RATE for Land Use 03 - RESIDENTIAL/A - HOUSES PRIVATELY OWNED

TOTAL VEHICLES

Calculation factor: 1 DWELLS

BOLD print indicates peak (busiest) period

	ARRIVALS			DEPARTURES			TOTALS		
	No.	Ave.	Trip	No.	Ave.	Trip	No.	Ave.	Trip
Time Range	Days	DWELLS	Rate	Days	DWELLS	Rate	Days	DWELLS	Rate
00:00 - 01:00									
01:00 - 02:00									
02:00 - 03:00									
03:00 - 04:00									
04:00 - 05:00									
05:00 - 06:00									
06:00 - 07:00									
07:00 - 08:00	78	101	0.083	78	101	0.300	78	101	0.383
08:00 - 09:00	78	101	0.137	78	101	0.370	78	101	0.507
09:00 - 10:00	78	101	0.135	78	101	0.172	78	101	0.307
10:00 - 11:00	78	101	0.129	78	101	0.156	78	101	0.285
11:00 - 12:00	78	101	0.137	78	101	0.150	78	101	0.287
12:00 - 13:00	78	101	0.155	78	101	0.159	78	101	0.314
13:00 - 14:00	78	101	0.165	78	101	0.149	78	101	0.314
14:00 - 15:00	78	101	0.158	78	101	0.185	78	101	0.343
15:00 - 16:00	78	101	0.259	78	101	0.169	78	101	0.428
16:00 - 17:00	78	101	0.277	78	101	0.162	78	101	0.439
17:00 - 18:00	78	101	0.341	78	101	0.160	78	101	0.501
18:00 - 19:00	78	101	0.268	78	101	0.152	78	101	0.420
19:00 - 20:00	1	97	0.062	1	97	0.052	1_	97	0.114
20:00 - 21:00	1	97	0.031	1	97	0.021	1	97	0.052
21:00 - 22:00									
22:00 - 23:00									
23:00 - 24:00									
Total Rates: 2.337						2.357			4.694

This section displays the trip rate results based on the selected set of surveys and the selected count type (shown just above the table). It is split by three main columns, representing arrivals trips, departures trips, and total trips (arrivals plus departures). Within each of these main columns are three sub-columns. These display the number of survey days where count data is included (per time period), the average value of the selected trip rate calculation parameter (per time period), and the trip rate result (per time period). Total trip rates (the sum of the column) are also displayed at the foot of the table.

To obtain a trip rate, the average (mean) trip rate parameter value (TRP) is first calculated for all selected survey days that have count data available for the stated time period. The average (mean) number of arrivals, departures or totals (whichever applies) is also calculated (COUNT) for all selected survey days that have count data available for the stated time period. Then, the average count is divided by the average trip rate parameter value, and multiplied by the stated calculation factor (shown just above the table and abbreviated here as FACT). So, the method is: COUNT/TRP*FACT. Trip rates are then rounded to 3 decimal places.

The survey data, graphs and all associated supporting information, contained within the TRICS Database are published by TRICS Consortium Limited ("the Company") and the Company claims copyright and database rights in this published work. The Company authorises those who possess a current TRICS licence to access the TRICS Database and copy the data contained within the TRICS Database for the licence holders' use only. Any resulting copy must retain all copyrights and other proprietary notices, and any disclaimer contained thereon.

The Company accepts no responsibility for loss which may arise from reliance on data contained in the TRICS Database. [No warranty of any kind, express or implied, is made as to the data contained in the TRICS Database.]

Parameter summary

Trip rate parameter range selected: 8 - 371 (units:)
Survey date date range: 01/01/14 - 30/06/22

Number of weekdays (Monday-Friday): 82
Number of Saturdays: 0
Number of Sundays: 0
Surveys automatically removed from selection: 12
Surveys manually removed from selection: 0

This section displays a quick summary of some of the data filtering selections made by the TRICS® user. The trip rate calculation parameter range of all selected surveys is displayed first, followed by the range of minimum and maximum survey dates selected by the user. Then, the total number of selected weekdays and weekend days in the selected set of surveys are show. Finally, the number of survey days that have been manually removed from the selected set outside of the standard filtering procedure are displayed.

acstro

Acstro Ltd., Unit 19, Yr Hen Farchnad, Carmarthen Road, Llandeilo, Carmarthenshire SA19 7LT