



Beer Can Island Route X  
N27.783512, W82.423441  
Bearing **321°** Distance **1.73 nm**

## Beer Can Island

Bayside beach Day.

**Departure Time:** 10:00 am

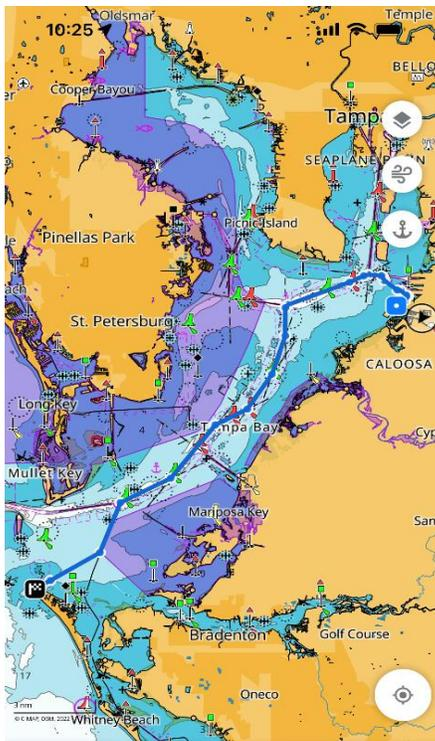
**Time to Destination:** 15 min.

**Time at Destination:** 2 hrs. 30 min.

**Return Time from Destination:** 15 min.

**Total Trip Time:** 3 hrs.

**Cost for Trip:** \$400



Anna Maria Island X  
N27.783512, W82.423441  
Bearing **230°** Distance **22.65 nm**

## Anna Maria Island

Oceanside beach day for adults.

**Departure Time:** 9:00 am

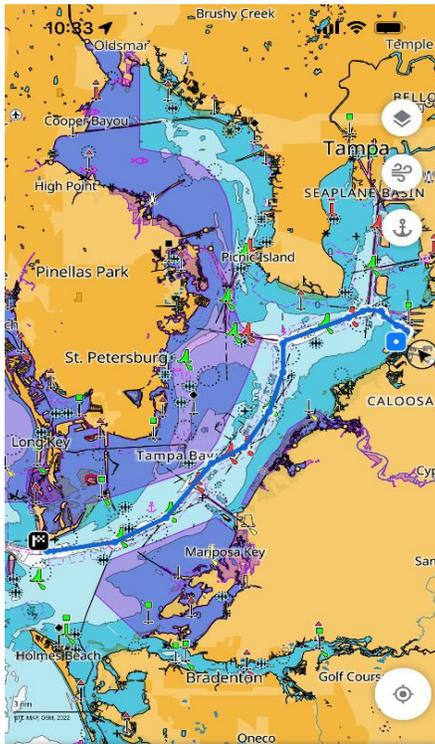
**Time to Destination:** 1 hr. 15 min.

**Time at Destination:** 2 hrs. 30 min.

**Return Time from Destination:** 1 hr. 15 min.

**Total Trip Time:** 5 hrs.

**Cost for Trip:** \$700



Mullet Key ✕  
N27.783512, W82.423441  
Bearing **239°** Distance **19.55 nm**

## Mullet Key

Oceanside Beach Day.

**Departure Time:** 9:00 am

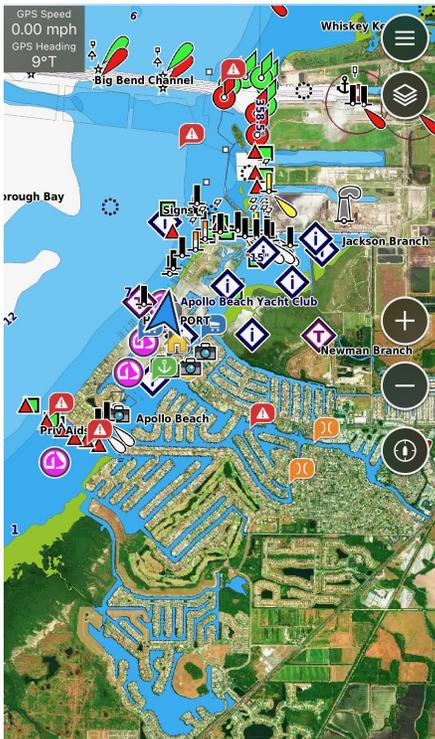
**Time to Destination:** 1 hr. 15 min.

**Time at Destination:** 2 hrs. 30 min.

**Return Time from Destination:** 1 hr. 15 min.

**Total Trip Time:** 5 hrs.

**Cost for Trip:** \$700



## Apollo Beach Sunset Canal Cruise

Enjoy the Sunset, quick dip in the water and cruise the canals

**Departure Time:** 1 Hour before sunset

**Time to Destination:** NA

**Time at Destination:** NA

**Return Time from Destination:** NA

**Total Trip Time:** 3 hours

**Cost for Trip:** \$350



📍 Saint Pete Pier ✕  
N27.783512, W82.423441  
Bearing **267°** Distance **10.84 nm**

## Saint Pete Pier

Bayside dining and shopping.

**Departure Time:** 10:00 am

**Time to Destination:** 40 min.

**Time at Destination:** 2 hrs. 40 min.

**Return Time from Destination:** 40 min.

**Total Trip Time:** 4 hrs.

**Cost for Trip:** \$500



📍 TAW ✕  
N27.783512, W82.423441  
Bearing **348°** Distance **10.85 nm**

## Tampa Armature Works

Boat Ride to Tampa and Dining.

**Departure Time:** 10:00 am

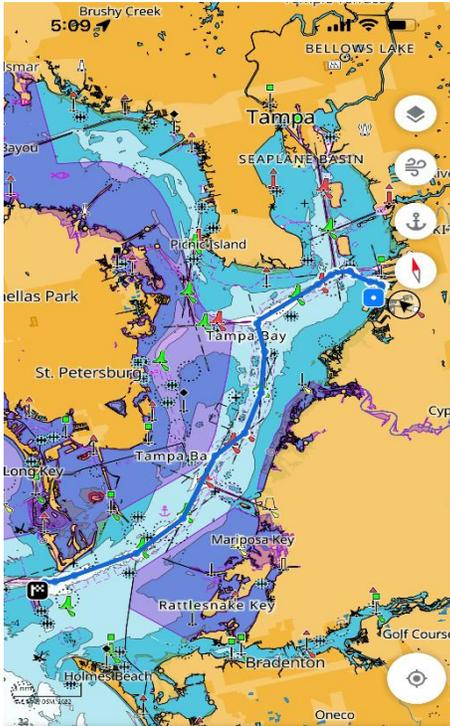
**Time to Destination:** 1 hr.

**Time at Destination:** 2 hrs.

**Return Time from Destination:** 1 hr.

**Total Trip Time:** 4 hrs.

**Cost for Trip:** \$500



 **Egmont Key Light Tower** 
  
 N27.783512, W82.423441
   
 Bearing **238°** Distance **20.95 nm**

## Egmont Key Light Tower

Explore Light Tower and Beach Day

**Departure Time:** 9:00 am

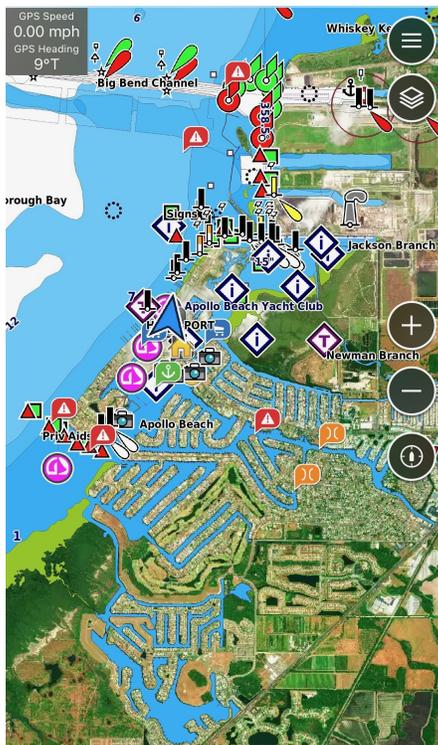
**Time to Destination:** 1 hr. 15min.

**Time at Destination:** 2 hrs. 30 min.

**Return Time from Destination:** 1 hr. 15min.

**Total Trip Time:** 5 hrs.

**Cost for Trip:** \$700



## Apollo Beach Canal Cruise

Cruise the local canals

**Departure Time:** Flexible

**Time to Destination:** NA

**Time at Destination:** NA

**Return Time from Destination:** NA

**Total Trip Time:** 2 hrs.

**Cost for Trip:** \$300