


Virtual Community Meeting

September 9, 2020

### **Project Background**

- What is the Stonecrest Transportation Master Plan?
- How will the plan address the City's transportation needs?
- What are potential transportation improvements for the City over the next 30 years?
- How will the City use the Stonecrest Transportation Master Plan?







## **Purpose of Transportation Master Plan**

- Address transportation issues and needs in the City of Stonecrest
- Establish study goals and objectives
- Identify mobility solutions and enhancements
- Create a 30-year vision for transportation
- Establish transportation policies, programs and projects
- Identify costs and funding opportunities
- Define actions to leverage funding and implement projects



#### Improve Connectivity for Live, Work and Play

Develop multi-modal transportation solutions that provides seamless connectivity for residents and visitors to access jobs and other activities.



#### **Reduce Traffic Congestion**

Enhance traffic capacity and travel flow along major roadways.



#### **Enhance Biking and Walking Access**

Identify bicycle and pedestrian infrastructure improvements that provide greater access to transit and recreational areas.



#### **Increase Travel Safety**

Incorporate design treatments and policy measures to increase mobility and safety.



# **Project Timeline**



We are here



### **Project Development Process**

### **Needs Identification**

- Technical Analysis
  - Needs Assessment Report
- Public & Stakeholder Identified Needs
  - Online Survey
  - Stakeholder Interviews
  - Community Pop-ups
- Project Management Team Coordination
  - Confirmation of Needs

### Potential Project List

- Roadway Improvements
- Transit Improvements
- Bicycle & Pedestrian Improvements

### **Project Prioritization**

- Revenue Projections
- Cost Estimates
- Project Goals & Measures

### **Recommended Plan**

- Short, Medium and Long-Range Improvements
- City-Wide Programs and Policies
- Implementation Action Plan



Land Use



**Economic Development** 


**Sustainability Goals** 



### **Stakeholder Interviews & Focus Groups**

- Total of 75 participants representing local and regional organizations including:
  - City of Stonecrest Elected Officials and Staff
  - Stonecrest Business Alliance
  - Chamber of Commerce
  - Lithonia Industrial Park
  - Snapfinger Woods Industrial Park
  - Arabia Mountain National Heritage Area
  - Allen Family Investments, LLC
  - Stonecrest Connect
  - DeKalb County
  - MARTA







### **Public Outreach Activities & Events**

- Online Survey 140 survey responses received
- Community Pop-Up Events 75 participants
  - Stonecrest Fest October 5, 2019
  - Browns Mill Community Center Re-Opening October 12, 2019
  - Stonecrest Mall November 21, 2019
  - Salem-Panola Library December 7, 2019
  - Stonecrest Library December 10, 2019
  - Browns Mill Community Center January 26, 2019
  - Stonecrest City Hall February 20, 2020

Land Use


Mobility

Virtual Transportation Summit (May 2020) – 54 participants

Livability

**Economic Development** 


**Sustainability Goals** 



Next Step Action Plan

# **Needs Assessment Key Takeaways**

- Prioritize maintenance of existing roadways and transportation infrastructure
- Identify intersection improvements that increase efficiency and address safety
- Expand transit service in unserved and underserved areas (south of Interstate 20)
- Construct new sidewalks to connect neighborhoods, schools, parks, community facilities and transit
- Extend multi-use paths between recreational, communities and new developments to encourage walking and biking
- Identify funding sources and program management structure and partnerships to deliver transportation improvements





# **Universe of Projects**





# **Current and Potential Funding**

- Current funding sources
  - City of Stonecrest SPLOST
  - GDOT Local Maintenance & Improvement Grant (LMIG)
- Available funding sources
  - GDOT Off-System Safety and Federal-Aid Program
  - ARC Transportation Improvement Program (TIP) and Livable Centers Initiative (LCI)
  - Congestion Mitigation & Air Quality (CMAQ)
  - MARTA Tax

Land Use

- Potential funding sources
  - State and Federal Infrastructure Funding
  - Georgia Transportation Infrastructure Bank (GTIB)

Next Step Action Plan

- Community Improvement District (CID)
- Impact Fees

Sustainability Goals

- Tax Allocation Districts (TAD)
- Bonding

Funding Source	2020 – 2024	2025 – 2029	2030 – 2039	2040-2050	Total
SPLOST	\$28,000,000	\$30,000,000	\$70,500,000	\$95,400,000	\$223,900,000
GDOT LMIG	\$3,100,000	\$3,600,000	\$8,300,000	\$11,200,000	\$26,200,000
Future Sources	\$6,200,000	\$11,500,000	\$26,700,000	\$36,100,000	\$80,500,000
Total	\$37,300,000	\$45,100,000	\$105,500,000	\$142,700,000	\$330,600,000

**Economic Development** 

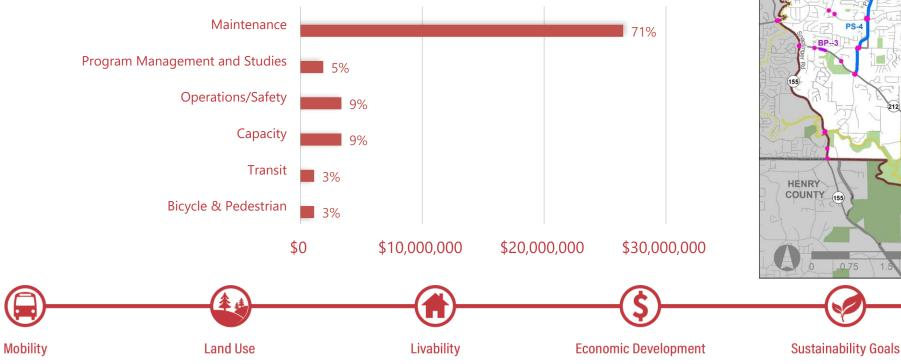
\$2,000,000 per year estimate for additional funding based on success in peer cities. Projected starting in 2022 and inflated 2% per year.

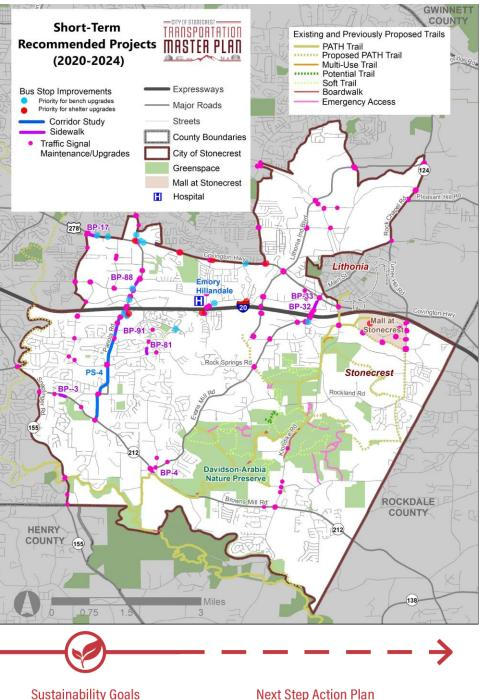
Livability

Mobility

# Short-Term Plan (2020-2024)

- Constrained list of lower-cost, higher priority projects
- Prioritize repaying and maintenance of existing roadways based on 5-year pavement rehabilitation program
- Smaller-scale improvements that address immediate safety and connectivity needs





# Short-Term Plan (2020-2024)

Project ID	Project Name	District
O-6	Quick Response Improvements	
M-1	Resurfacing/Bridge Maintenance Program*	
I-18	Traffic Signal Maintenance/Upgrades	
T-7	Bus Stop Enhancements	
PS-1	Gateway Bridges Study	
PS-2	Stonecrest Streetscape Design	Citywide
PS-3	Freight Traffic Ordinance	Citywide
PS-4	Panola Road Study	3,4
BP-3	Browns Mill ES Sidewalks	4
BP-4	Browns Mill Rd Sidewalks (Segment 1)	
BP-17	Covington Hwy Sidewalk - Miller Rd	
BP-32	Evans Mill Rd Sidewalks (Segment 1)	
BP-33	Evans Mill Rd Sidewalks (Segment 2)	5
BP-81	Ottawa Trl Sidewalk	3
BP-88	Panola Rd Sidewalks – North Segment 1	
BP-91	Panola Rd Sidewalk – Segment 1	2

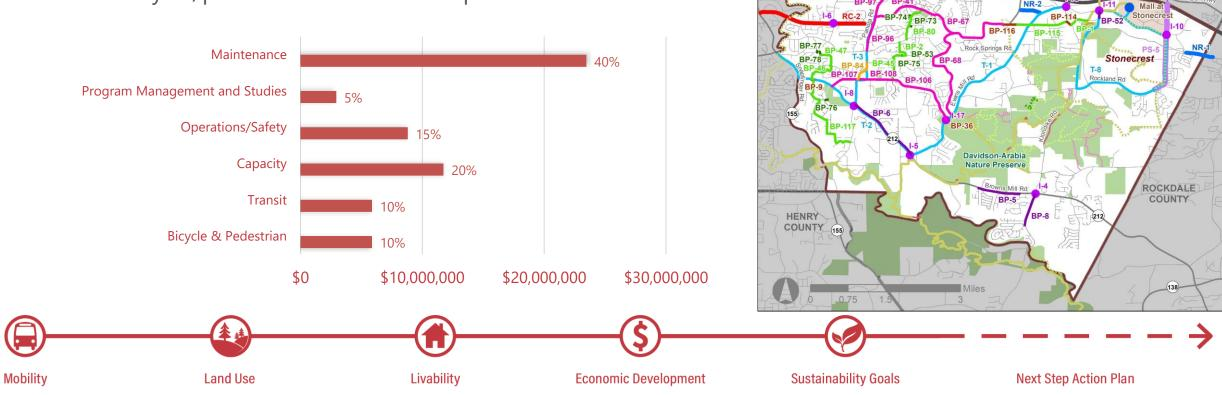
RC – Roadway Capacity NR – New Road O – Operational Improvements I – Intersection Improvement T – Transit PS – Planning Studies BP – Bicycle/Pedestrian

\*Based on proposed 5-year rehabilitation program in City of Stonecrest 2019 Pavement Management Analysis Report



# Mid-Term Plan (2025-2029)

- Constrained list of projects within projected available funding
- Capacity and operations project development and implementation
- Bicycle/pedestrian and transit expansion



Mid-Term

**Recommended Projects** 

(2025 - 2029)

Roadway Capacity

**County Boundaries** 

Corridor Study

Expresswavs

Major Roads

Streets

Stonecrest Transit Center

Intersection Improvements

New Roadway Connection

**Operational Improvements** 

Expanded Local Bus Service

RANSPORTATION

MASTER PLAN

Cul-de-sac Connector Neighborhood Greenway On-street Bike Lanes

BP-2

Shared-use Path

Sidewalk

**Bike-Ped Projects** 

City of Stonecrest

**BP-109** 

Greenspace Mall at Stonecrest

Hospital

H

GWINNET

Existing and Previously Proposed Trails

Proposed PATH Trail

Emergency Access

PATH Trail

Potential Trail

Soft Trail

Boardwalk

Lithonia

0-5

PI

Multi-Use Trail

# Mid-Term Plan (2025-2029)

Project ID	Project Name	District	Project ID	Project Name	District
RC-1	Panola Road Widening	2	BP-22	Covington Hwy Sidewalks – Central (Segment 4)	2
RC-2	Thompson Mill Road Widening	2,3	BP-23	Covington Hwy Sidewalks – East (Segment 1)	1
NR-1	Hayden Quarry Road/Sigman Road Extension	1	BP-24	Covington Hwy Sidewalks – East (Segment 2)	1
NR-2	East Glen Road Upgrade and Extension	5	BP-25	Covington Hwy Sidewalks – East (Segment 3)	1
O-4	Lithonia Industrial Boulevard (LIB) Operational Improvements (Segment 1)	1,2	BP-26	Covington Hwy Sidewalks - Central (North Side – Segment 1)	2
O-5	Lithonia Industrial Boulevard (LIB) Operational Improvements (Segment 2)	1,2	BP-36	Install shared-use path on Evans Mill Rd from Salem Rd to Pole Bridge Creek Path	5
I-2	Panola Road at US 278 (Covington Highway)	2	BP-41	Fairington Pkwy Path (Segment 1)	3
I-3	US 278 (Covington Highway) at Lithonia Industrial Boulevard	1,2	BP-45	Fannin Dr/Rock Pine Dr Neighborhood Greenway	4
1-4	Klondike Road at SR 212 (Browns Mill Road)	5	BP-46	Herrenbut Rd/Framington Dr Neighborhood Greenway (Segment 1)	4
I-5	Evans Mill Road at SR 212 (Browns Mill Road)	4,5	BP-47	Herrenbut Rd/Framingham Dr Neighborhood Greenway (Segment 2)	4
I-6	Miller Road at Thompson Mill Road	2	BP-53	Brisbane Way Neighborhood Greenway	4
I-8	Panola Road at US 212 (Browns Mill Road)	4	BP-67	Joels Lake Path	3,5
I-9	Evans Mill Road at US 278 (Covington Highway)	1,5	BP-68	Pole Bridge Creek Path	3,4
I-10	Mall Parkway at Turner Hill Road	1	BP-73	Aberdeen Way/Ottawa Trl Cul-de-sac Connector	3
I-11	Klondike Road at Mall Parkway	1	BP-74	Highland Park Cir/Ottawa Trl Cul-de-sac Connector	3
I-15	Mall Parkway at Evans Mill Road	1,5	BP-75	Rocky Pine Dr/La Fleur Trl Cul-de-sac Connector	4
I-17	Salem Road at Evans Mill Road	4,5	BP-76	Wolverton Dr Cul-de-sac Connector	4
T-1	Expanded Local Bus Service along Evans Mill Road	4,5	BP-77	Rondelay Dr Cul-de-sac Connector	4
T-2	Expanded Local Bus Service along SR 212 (Browns Mill Road) and SR 155 (Snapfinger Road)	4	BP-78	Herrenbut Rd Cul-de-sac Connector	4
T-3	Expanded Local Bus Service along Panola Road	3,4	BP-80	Ottawa Trl Neighborhood Greenway	3
T-6	Stonecrest Mobility Hub	1	BP-84	Panola Rd Bike Lanes	4
T-8	Expanded Local Bus Service along Rockland Road and Klondike Road	1,5	BP-85	Panola Road Sidewalks - North (West Side)	2
PS-5	Turner Hill Road Study	1	BP-86	Panola Rd Sidewalks (West Side)	2
BP-1	Arabian Woods Dr/Arabian Ter Neighborhood Greenway	1	BP-87	Panola Rd Sidewalks - North (East Side)	2
BP-2	Brisbane Way Neighborhood Greenway	4	BP-89	Panola Rd Sidewalks – North Segment 2	2
BP-5	Browns Mill Rd Sidewalk - East	5	BP-90	Panola Rd Sidewalks – East Segment 1	2
BP-6	Browns Mill Rd Sidewalks - North	4	BP-96	Panola Rd Shared-use Path - Central	3
BP-8	Klondike Rd Sidewalk - South	5	BP-97	Panola Rd Path Crossing	3
BP-9	Browns Mill Rd Path	4	BP-106	Salem Rd Path - East	4
BP-14	Covington Rd Sidewalks (South Side)	2	BP-107	Salem Rd Path - West	4
BP-15	Covington Hwy Sidewalks (North Side)	2	BP-108	Salem Rd Path - Central	4
BP-16	Covington Hwy Sidewalks - West (South Side)	2	BP-109	Snapfinger Woods Dr Sidewalk (Segment 1)	2
BP-18	Covington Hwy Sidewalks – Central (Segment 1)	2	BP-114	Woodrow Rd Path (Segment 1)	1,5
BP-19	Covington Hwy Sidewalks – Central (Segment 2)	2	BP-115	Woodrow Rd Neighborhood Greenway	5
BP-20	Covington Hwy Sidewalks - West (North Side)	2	BP-116	Woodrow Rd Path (Segment 2)	5
BP-21	Covington Hwy Sidewalks – Central (Segment 3)	2	BP-117	Sheffield Woods Neighborhood Greenway	5

RC – Roadway Capacity NR – New Road O – Operational Improvements I – Intersection Improvement T – Transit PS – Planning Studies BP – Bicycle/Pedestrian

Livability

Mobility

Land Use

Г

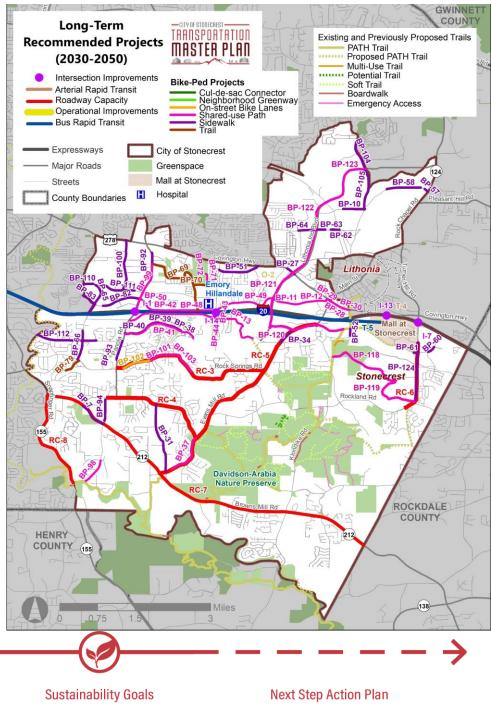
Sustainability Goals

Next Step Action Plan

# Long-Term Plan (2030-2050)

- Unconstrained "aspirational" list of projects beyond projected available funding
- Larger-scale capacity, operations, transit and bicycle and pedestrian improvements
- Reassessed and prioritized in future TMP updates






# Long-Term Plan (2030-2050)

Project II	Project Name	District	Project ID	Project Name	District
RC-3	Rock Springs Road Widening	3,4,5		Maddox Rd Sidewalks (Segment 2)	1
RC-4	Salem Road Widening	4	BP-60	Mall Pkwy Sidewalks (Segment 2)	1
RC-5	Evans Mill Road Widening	4,5		Mall Pkwy Sidewalks (Segment 3)	1
RC-6	Turner Hill Road Widening	1		Marbut Rd Sidewalks (Segment 1)	1
RC-7	SR 212 (Browns Mill Road) Widening	4,5	BP-63	Marbut Rd Sidewalks (Segment 2)	1
RC-8	SR 155 (Snapfinger Road) Widening	4	BP-64	Marbut Rd Sidewalks (Segment 3)	1
0-2	US 278 (Covington Highway) RTOP Corridor	1,2		Miller Rd Sidewalks	2
<b>O-3</b>	SE DeKalb Traffic Operations Center	Citywide		Miller Rd Sidewalks - South	2
I-1	Panola Road: Segment 3 Operations Improvements - Includes I-20 Interchange	2,3		Miller Grove Path - North	2
1-7	Turner Hill Road at I-20 East	1		Miller Grove HS Path	2
I-13	New I-20 East Express Lanes Access Point (Stonecrest Mall)	1		Southeast Athletic Complex/Miller Grive HS Connector	2
I-14	New I-20 East Express Lanes Access Point (Fairington Road)	2,3,5		Miller Grove Path - South	2
Т-4	US 278 (Covington Hwy) ART	1,2		Bouie Theme ES Trail	4
T-5	BRT (Bus Rapid Transit) to Downtown Atlanta	1,2,3,5		Panola Industrial Blvd Sidewalks (Segment 1)	2
BP-7	Browns Mill Rd Sidewalks - South	4		Panola Industrial Blvd Sidewalks (Segment 2)	2
BP-10	Chapman Rd Sidewalks	1		Panola Rd Sidewalks – East Segment 2	2
BP-11	Chupp Rd Path (Segment 1)	1		Panola Rd Sidewalks - West	3
BP-12	Chupp Rd Path (Segment 2)	1		Panola Rd Sidewalks - South	4
BP-13	Chupp Way Path	5	BP-98	Panola Rd Path - South	4
BP-27	Covington Hwy Sidewalks - Central (North Side – Segment 2)	2		Panola Rd Path - North	2
BP-28	Covington Hwy Path (Segment 1)	1	BP-100	Park Central Blvd Sidewalks	2
BP-29	Covington Hwy Path (Segment 2)	1	BP-101	Rock Springs Rd Path (Segment 1)	3,4
BP-30	Covington Hwy Path (Segment 3)	1		Rock Springs Rd Path (Segment 2)	3,4
BP-31	Crossvale Rd Sidewalks	4		Rock Springs Path - North	3
BP-34	Evans Mill Rd Sidewalks – North (Segment 1)	5	BP-104	Rogers Lake Rd Sidewalks (Segment 1)	1
BP-37	Evans Mill Rd Path (Segment 2)	4,5		Rogers Lake Rd Sidewalks (Segment 2)	1
BP-38	Fairington Pkwy Sidewalks (Segment 1)	3	BP-110	Snapfinger Woods Dr Sidewalks (Segment 2)	2
BP-39	Fairington Pkwy Sidewalks (Segment 2)	2	BP-111	Snapfinger Woods Dr Sidewalks (Segment 3)	2
BP-40	Fairington Pkwy Sidewalks (Segment 3)	2		Thompson Mill Rd Sidewalk	2,3
BP-41	Fairington Pkwy Path (Segment 1)	2	BP-113	Woodrow Dr Sidewalks	5
BP-42	Fairington Pkwy Path (Segment 2)	2	BP-118	Stonecrest Path (Segment 1)	1
BP-43	Fairington Rd Bridge Path	2,5		Stonecrest Path (Segment 2)	1
BP-48	Hillandale Dr Path (Segment 1)	2		PATH to LIB Connection Path	5
BP-49	Hillandale Dr Path (Segment 2)	2	BP-121	LIB Path (Segment 1)	1,2,5
BP-50	Hilllandale Dr Path (Segment 3)	2		LIB Path (Segment 2)	1,2
BP-51	Hillvale Rd Sidewalks	2	BP-123	LIB Path (Segment 3)	1
BP-52	Klondike Rd Sidewalks	1	BP-124	Turner Hill Sidewalks	1
BP-57	Maddox Rd Sidewalks (Segment 1)	1			
RC – Roadw	ay Capacity NR – New Road O – Operational Improvements I – Intersection Improve	ment T – Trans	sit <u>PS</u> – Planning	g Studies BP – Bicycle/Pedestrian	
)—			-(\$)		
lity	Land Use Livability	Econor	mic Developmei	nt Sustainability Goals	Next Step Action Plan

Mobility



**Questions and Discussion**