WASHINGTON

PARK GUIDE

waters we call home. And what better way success stories. to celebrate the natural beauty of our local proudly present our updated annual Washington Marine Parks Guide.

We often forget just how lucky we This guide highlights many spots all over the state marine parks, the State Parks' headquarare to boat in the Pacific North- state that can only be reached by boat. For ters in Olympia, and in the northwest regional west; our deep waters, countless most, the feeling of adventure when pulling office in Burlington. green islands, and hidden coves into a new harbor is why they got a boat in

charge a moorage fee can be obtained at those a great trip!

Remember that this guide is meant to are envied by many who come from all over the first place. The information in this guide supplement your navigational materials, not the world to cruise for a few days on the is meant to help turn these expeditions into replace them. We're keen for feedback, especially from those who've done it all and want Note that Washington's Discover Pass to share their invaluable local knowledge. waters than to get out there? In that spirit we for state parks does not cover moorage fees. The official Washington State Parks website Annual moorage permits for state parks that (parks.wa.gov) is also a great resource. Have

PUGET SOUND



PORT TOWNSEND





Saltwater Fishing

Freshwater Fishing

Personal Watercraft

Wildlife Watching







ACTIVITIES & AMENITIES

Picknicking

1. Fort Warden State Park

With its restored Victorian-era officers'

48°8'20.94" N | 122°46'10.02" W

ACTIVITIES/AMENITIES:



















2. Old Fort Townsend State Park

homes, hidden gun emplacements, and parade lawns, Fort Worden Historical State Park is a beautiful 433-acre, multi-use park with 48°4'23.33" N | 122°47'45.59" W over two miles of saltwater shoreline. The park This 414-acre marine camping park features rests on a high bluff overlooking Puget Sound 3,960' of saltwater shoreline on Port Townsend and, along with forts Flagler and Casev, make Bay. The park features a modern replica of up "The Triangle of Fire" built to defend Puget the historic 19th century stable, available for Sound in the late 1800s. A lodge is available weddings, company gatherings, and more.

Campgrounds are closed October 15 - May 1 for overnight accommodations. The park also offers alternative fitness classes, museums but the park is open year-round for day use. and a visitor center with gift shop.

Open: Summer 0800 hours-Dusk Open: Year-round for day use and overnights Moorage: Six moorage buoys and 120' of

Moorage: Moorage fees are charged year-round for mooring at docks, floats. nd buoys from 1300 hours to 0800 hours. Moorage permits can be obtained in the park. (360) 385-3595.







3. Mystery Bay State Park

48°3'27 00" N | 122°41'47 77" W


Featuring 685' of saltwater shoreline, Mystery Bay State Park on Marrowstone Island offers a fantastic view of the Olympic Mountain Range. This 10-acre, day-use marine park is reachable by car or boat via the channel through Kilisut Harbor, and reportedly has excellent crabbing offshore.

Open: Summer: 0630 hours-2200 hours; Winter: 0800 hours-1700 hours

Moorage: 683' of moorage, seven moorage buoys. There is one single lane launch ramp. Daily and annual permits available. (360)

ACTIVITIES/AMENITIES:





4. Fort Flagler State Park

48°5'27.96" N | 122°43'10.99" W


Established in the late 1890s to guard the nautical entrance of Puget Sound, Fort Flagler was purchased as a state park in 1955. It is a 1.454-acre marine camping park surrounded on three sides by 19,100' of saltwater shoreline. Visitors to the park can explore its military history in the onsite museum with guided tours of the gun emplacements and the military hospital during the summer. Kite flying is a popular activity here.

Open: Summer: 0630 hours-Dusk; Winter: 0800 hours-Dusk

Moorage: Two boat ramps, 256' of moorage dock, and seven mooring buoys. Moorage docks are seasonal and removed between September 30 and the first week of April each year, weather depending. Daily and annual permits available. (360) 385-1259.







5. Sequim Bay State Park

of saltwater coast in the Sequim "rain shadow just inside Puget Sound on the Olympic Peninsula. The park is open year-round for camping and day use, although some campsites are losed in winter. The park also features horseshoe pits, an amphitheater, and the paved Olympic Discovery Trail.

Open: Year round, 0800 hours - Dusk

year round for mooring at docks, floats, and buoys from 1300 hours to 0800 hours. Moorage comes to 424'. Daily and annual permits


ACTIVITIES/AMENITIES:



1,797' of saltwater shoreline, Kitsap Memorial State Park is 58 acres complete with camparounds including four cabins, and facilities for group and individual recreation, weddings and overnight stays. Two open grass fields are also available for Frisbees, croquet, kite flying,

charged year-round from 1300 hours to 0800 hours. (360) 779-3205.





48°0'10.45" N | 122°13'24.78" W

River, just north of the Port of Everett Marina. The marina and the park go hand-in hand. with the marina offering the amenities and the park offering nearby green space where one can use a picnic table and set camp.

Open: Year-round

Moorage: Overnight moorage is available. The guest dock is 6000' in length. (425) 259-6001.

ACTIVITIES/AMENITIES:





PUGET SOUND & HOOD CANAL

WASHINGTON MARINE PARK GUIDE 2019

8. Pleasant Harbor State Park

47°39'51.22" N | 122°13'24.78" W Pleasant Harbor is an overnight moorage facility only and located 2 miles south of Brinnon, off

Open: Summer: 0800 hours - 2200 hours; Winter: 0800 hours - 1700 hours

Moorage: 120' of moorage docks, Boaters may stay up to three consecutive nights. Moorage is on a first-come, first-serve basis. (360) 796-4415.

ACTIVITIES/AMENITIES:



9. Potlatch State Park

47°39'51.22" N | 122°13'24.78" W

A 125-acre camping park with 5.700' of saltwate shoreline on Hood Canal. The park's beautiful grounds are home to a variety of activities/ amenities, from interpretive programs to shellfish harvesting. Sites 59-93 close Sept. 17 and reopen April 15. Campsite reservations in effect May 15 through Sept. 17.

Open: Year-round, 0800 hours-Dusk

Moorage: Five mooring buoys available. Fees charged year-round from 1300 to 0800 hours. Daily and annual permits available (360) 796-4415.

ACTIVITIES/AMENITIES:

















10. Twanoh State Park

47°22'48.00" N | 122°58'30.00" W

Popular for shellfish harvesting, this 182-acre marine camping park features one of the warmest saltwater beaches in Washington State. The park has annually seeded oyster beds and winter smelt runs. Twanoh derives its name from the Twana tribe, better known as the Skokomish, who called the area home.

Open: Summer: 0630 hours - Dusk; Winter: 0800 hours - Dusk.

Moorage: 200' of moorage, 100' of dock. and one boat ramp. Daily and annual pe



11. Stretch Point State Park

47°19'46.55" N | 122°49'12.89" W This park is accessible only by boat and is a satellite of Jarrell Cove State Park.

Moorage: Buoys only. (360) 426-9226



47°16'54.99" N | 122°53'12.98" W

Named for Philura Jarrell, the first pioneer woman to settle on the island Jarrell Cove State Park features a 3,500' saltwater shoreline on the northwest end of Harstine Island in south Puget Sound. Open: Summer: 0630 hours-2200 hours: Winter: 0800 hours-1700 hours

Moorage: Moorage fees are charged year round for mooring at docks, floats, and 14 ouoys from 1300 hours to 0800 hours. There is 650' of dock and moorage space. Daily and annual permits are available. (360) 426-9226.

ACTIVITIES/AMENITIES:













SEABECK

Accessible only by boat and consisting of

Open: Summer: 0630 hours - Dusk

Moorage: Fees charged year-round for mooring at docks, floats, and five buoys from 1300 hours to 0800 hours 360-675-3767







ACTIVITIES & AMENITIES



Showers







Boat Launch

BELFAIR





1



Lat: 47°14'55.67" N | 122°51'51.85" W

Located in Mason County on South Puget Sound, McMicken Island visitors can explore the many hiking trails, view an active bald eagle nest, and harvest shellfish on the beach or wander the sandbar that appears at low tide between McMicken and Harstine Island

open: Year round, 0630 hours - Dusk Moorage: Five moorage buoys are available for overnight stays, charged 1300 hours to

0800 hours. (360) 426-9226 ACTIVITIES/AMENITIES:



14. Hope Island Marine Park

47°11'7 80" N | 122°56'0 99 W

200 acres in Skagit Bay, the island is forested with occasional meadows and rock outcroppings, and is a natural preserve to protect a rare Puget Sound ecosystem.

Winter: 0800 hours - Dusk

ACTIVITIES/AMENITIES:







13

BAINBRIDGE

ISLAND

2

23

VASHON

ISLAND

2



Personal Watercraft

(A) Campfires



20





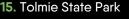
13

B





GIG HARBOR





47°7'24.96" N | 122°46'16.68" W

This location features an underwater park with an artificial reef built in cooperation with scuba divers, as well as a saltwater marsh, a forest, and abundant wildlife. The park contains 1,800' of saltwater shoreline on Puget Sound and is located on Nisqually Beach, a few miles from Olympia.

Winter: 0900 hours-Dusk, from Sept. 17 - April 15; open only on Wednesdays through Sundays Moorage: Moorage fees are charged year-

round for mooring at docks, floats, and four buoys from 1300 hours to 0800 hours. (360) 456-6464.

Open: Summer: 0800 hours-Dusk

ACTIVITIES/AMENITIES:

in e



17. Joemma Beach State Park

47°13'28.99" N | 122°48'27.72" W

TACOMA

16. Illahee State Park

trees in the nation

(360) 478-6460.

WEST

SEATTLE

ACTIVITIES/AMENITIES:

47°35'56.97" N | 122°35'31.92" W

With 1,785' of saltwater frontage on Port

Orchard Bay, Illahee State Park is a 75-acre

morial, the last stand of old-growth timber

in Kitsap County, and one of the largest yew

marine camping park featuring a war me-

Open: Year-round, 08:00 hours-Dusk

Moorage: The park offers a pier 356' of

moorage, 360' of dock, and five moor-

age buoys. Moorage fees are charged

and buoys from 1300 hours to 0800

launch permits available for purchase

year-round for mooring at docks, floats,

hours. There is only one boat ramp. Daily

SEATAC

22

This 122-acre forested park has two Cascadia Marine Trail sites available. Joemma Beach State Park fronts the southeast Key Peninsula with 3.000' of saltwater beach. The campground is closed from Nov. 1 – Feb. 28, but the day-use area is open throughout the winter.

Open: Summer: 0800 - 2130 hours Winter: 0800 - 1830 hours Moorage: One boat ramp and 500' of dock

space available. Docks are open from id-May through mid-October, offering 30' of moorage at low tide. Daily and annua permits available. (253) 884-1944

ACTIVITIES/AMENITIES:







18. Penrose Point State Park



47°15'16.97" N | 122°44'54.24" W

With over two miles of saltwater frontage on Mayo Cove and Carr Inlet. Penrose Point State Park is a 165-acre marine and camping park on the shores of Puget Sound offering visitors abundance of activities/amenities from biking to wildlife viewing. It features a short (.2 miles), self-guided interpretive trail called "A Touch of Nature."

Open: Year round, 0800 hours - Dusk

age: The park provides a 158' dock, 270' of moorage, and eight moorage buoys Moorage fees are charged year-round for mooring at docks, floats, and buoys from 1300 hours to 0800 hours. Daily and annual permits available. (253) 884-2514.

ACTIVITIES/AMENITIES



19. Eagle Island State Park

47°11'15 00" N | 122°41'41 01" W

Seated on Balch Passage between McNeil and Anderson Islands in South Puget Sound, Eagle Island State Park is a 10-acre park with 2,600' of saltwater shoreline. Visitors may picnic on the beach, and may even be lucky enough to see harbor seals on the shoal dur ina low tide.

Open: Year round, 0800 hours - Dusk

Moorage: Three moorage buoys available for overnight stays, fees are charged year-round for mooring at docks, floats, and buoys from 1300 hours to 0800 hours. (360) 426-9226.

ACTIVITIES/AMENITIES



20. Kopachuk State Park

47°18'51.84" N | 122°41'0.99" W

With scenic views of the Olympic Mountains and Puget Sound, Kopachuck State Park is a 109-acre marine park with 5.600' of saltwater shoreline on Henderson Bay. For the adven turous and reclusive. Cutts Island (also known as Deadman's Island) is a half-mile from shore and reachable only by boat. This park is part of the Cascade Marine Trail.

Open: Year-round 08:00 hour-Dusk

Moorage: Two moorage buoys, with a fee of \$15 per night. (253) 265-3606.

ACTIVITIES/AMENITIES:



21. Dockton County Park

47°22'13.25" N | 122°27'14.55" W

Located on Maury Island in Puget Sound. Dockton is a 23-acre park operated by King County Parks, It features forested trails and connects to the 275-acre Maury Island Natural Area. Dockton is reachable via the Vashon Island Ferry as well as by private vessel

Open: Year-round for day use Moorage: Boat launch & moorage (206) 205-5275 or (206) 618-4036.

ACTIVITIES/AMENITIES:



22. Saltwater State Park

47°22'29.00" N | 122°19'51.96" W

Famous for the literal burying of the hatchet between Seattle and Tacoma in 1926. Saltwater State Park is a camping park located halfway between the two cities. It features 1,445' of saltwater shoreline on Puget Sound, as well as an underwater artificial reef divers can explore.

Open: Year-round, 0800 hours-Dusk Moorage: Two day use moorage buoys are available, no overnight mooring.

ACTIVITIES/AMENITIES





23. Blake Island Marine State Park

47°32'33.00" N | 122°28'56.99" W

Accessible only by private or tour boats,

Open: Year round, 0800 hours - Dusk Moorage: 1,500' of moorage with 24 buoys. Moorage fees are charged year-round for mooring at docks, floats, and buovs from 1300 hours to 0800 hours. (360) 731-8330.





With 4.300' of saltwater shoreline on Rich

the Cascade Marine Trail. 0800 hours-Dusk







Fay Bainbridge Park is a 17-acre marine

Open: Year-round, 0800 hours - Dusk

ACTIVITIES/AMENITIES:







Blake Island Marine State Park is a 475-acre marine camping park with five miles of saltwater beach shoreline and stunning views of the Olympic Mountains and the Seattle skyline. The park has three Cascadia Marine Trail sites, and approximately eight miles of both hiking and biking trails.

ACTIVITIES/AMENITIES:



24. Fort Ward State Park

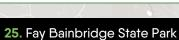
47°34'50.61" N | 122°31'21.069'

Passage, Fort Ward Park is a 137-acre marine park featuring an underwater park for scuba divers, view of the Olympic Mountains, and a variety of marine habitats. Two gun bat-teries are located in this former U.S. Navyoperated site. The park is a popular spot on

Open: Summer: 0800 hours-Dusk Winter: Upper day-use area closed Oct.

18 - April 8 Moorage: Boat ramp. (206) 842-4041.







47°42'11.51" N | 122°30'31.12" W

camping park with 1.420 feet of saltwater shoreline on the northeast corner of Bainbridge Island, Both Mount Rainier and Mount Baker are visible from the beach on clear days. The nearby Old Man House is located on the site of Chief Seattle's former home. A good spot for scuba diving.

Moorage: None



69 99 9





SAN JUAN ISLANDS WASHINGTON MARINE PARK GUIDE 2019 33 33 ROCHE **HARBOR** 2 29 **CYPRESS** ISLAND **SHAW ISLAND BLAKELY** SAN JUAN ISLAND **26**. Stuart Island State Park SLAND 3 (Reid and Prevost Harbors) 48°40'31.80" N | 123°11'55.68" W Stuart Island Marine State Park is located on one of the northernmost islands in the San **FRIDAY** Juans, and the 433-acre marine camping DECATUR **HARBOR** park with 33,030' of shoreline is part of the **ISLAND** Cascadia Marine Trail. It is accessible only by boat and offers camping and moorage at Reed and Prevost harbors. Some campsites are for the exclusive use of those arriving by non-motorized watercraft. Open: Summer: 0630 hours-Dusk Winter: 0800 hours-Dusk Moorage: 20 buoys and 448' of dock. Additionally, there are plenty of good anchorages the entire length of the harbor. (360) 378-2044. **LOPEZ ISLAND** Reid Harbor: 13 buoys and a 96' dock (192' total). Prevost Harbor: Seven buoys and a 128' dock (256' total). ACTIVITIES/AMENITIES: 29. Blind Island State Park **DECEPTION PASS** 27. Posey Island State Park 28. Jones Island State Park O. Turn Island State Park 33

48°35'3 84" N | 122°56'18 98" W

This 3-acre marine camping park is part of the Cascadia Marine Trail, and is located near

the entrance of Blind Bay on Shaw Island.

Open: Summer: 0630 hours - Dusk

orage: Four moorage buoys.

Winter: 0800 hours - Dusk

ACTIVITIES/AMENITIES:

(360) 378-2044.

Blind Bay is closed to commercial crabbing.

48°37'6.04" N | 123°10'3.85" W

Posey Island State Park is a small, one-acre marine camping park with 1.000' of shoreline. It is located a quarter mile north of Pear Island near Roche Harbor, and is part of the Cascadia Marine Trail. Orca whales can often be spotted in the waters off this island.

Open: Summer: 0630 hours - Dusk Winter: 0800 hours - Dusk

Moorage: There are no mooring buoys or docks. This is primarily a kayaking site. (360) 378-2044.

ACTIVITIES/AMENITIES:





48°37'4.99" N | 123°2'47.76" W Jones Island Marine State park is a 188-acre marine camping park with 25,000' of saltwater shoreline on the San Juan channel. The sland features a loop trail down the center o the island and around the western shore, and s home to a herd of black-tailed deer that has become acclimated to humans.

Doen: Summer: 0630 hours - Dusk Winter: 0800 hours - Dusk Moorage: 128 feet of dock and seven moor-

ing buoys. (360) 378-2044. **ACTIVITIES/AMENITIES:**



48°32'1.96" N | 122°58'27.00" W

This park is only accessible by boat: the closest access point is Jackson Beach on San Juan Island. The closest mainland access is Washington Park in Anacortes. The park is open year-round for camping, day use and moorage. No potable water. Reef in the west cove.

Open: Summer: 0630 hours - Dusk Winter: 0800 hours - Dusk Moorage: Three mooring buoys available. (360) 378-2044.

ACTIVITIES/AMENITIES:



31. Spencer Spit State Park

48°32'23.00" N | 122°51'15.84" W

Spencer Spit, named for lagoon-enclosing sand spit, is a 138-acre marine and camping park on Lopez Island in the Strait of Juan de Fuca. It is one of the few state marine parks in the San Juan Islands that is accessible by automobile. Kavak or bike tours of the island are available for a fee

Open: Summer: 0800 hours-Dusk; closed in winter

Moorage: 11 mooring buoys on the Cascadia Marine Trail, eight buoys on the north side of the spit and three on the south side. (360) 468-2251.

ACTIVITIES/AMENITIES:

GUEMES

ISLAND

ANACORTES



32. James Island State Park



48°30'46.98" N | 122°46'23.88" W Accessible only by boat, James Island Marine State Park is a 113-acre marine camping and moorage park with 12,335' of saltwater shoreline on Rosario Strait. The park features a beautiful western view of the San Juan Islands from a high bluff. Much of James Island has been designated a Natural Forest Area and is closed to public access except for designated recreational areas and trails. The park is open year-round for camping and day use. Open: Summer: 0630 hours - Dusk

Moorage: Four mooring buoys in the East Cove, available year-round. West Cove has a dock with a 44' moorage float. Dock is removed in October and installation begins at the end of March. All floats will be installed no later than May 1. No boats more than 45' are permitted on buoys. Please observe rafting limits posted on each buoy. (360) 376-2073



Winter: 0800 hours - Dusk

33. Deception Pass State Park

48°23'49.62" N | 122°39'16.031" W

Washington's most visited state park, Deception Pass State Park, is a 4,134-acre marine and camping park with 77,000' of saltwater shoreline and 33.900' of freshwater shoreline on three lakes. Featuring tide pools at Rosario Beach, boating at Cornet Bay, and the oldgrowth trees of Hoypus Forest, Deception Pass is popular with locals and tourists alike Open: Summer: 0630 hours - Dusk

Winter: 0800 hours - Dusk Moorage: With 1,980' of saltwater moorage, three 30' floating docks, 710' of saltwater docks, and 450' of freshwater docks. (360) 675-3767.

ACTIVITIES/AMENITIES:



34. Saddle Bag Island State Park

48°32'3 64" N | 122°33'1764" W Saddlebag Island (including Dot Island) is a 24-acre marine park located in Padilla Bay with 6,750' of shoreline. It is an excellent spot for wildlife viewing, due to the abundant harbor seal and river otter populations Named for the two rocky knobs separated by a narrow saddle of land, Saddlebag Island is a boat-in camping park within the San Juan Islands and is popular for crabbing.

Open: Summer: 0630 hours - Dusk Winter: 0800 hours - Dusk Moorage/Contact: There are no mooring

buoys or docks available at the park. (360)

ACTIVITIES/AMENITIES:



35. Obstruction Pass State Park

48°36'19.08" N | 122°49'38.84" W Located on the south side of Orcas Island, this 80-acre park offers access to over a mile of publicly-owned saltwater shoreline. A selfguided interpretive trail along the way to Obstruction Pass beach includes information about the geology, ecology, and cultural significance of Obstruction Pass and Orcas Island.

Open: Summer: 0630 hours - Dusk Winter: 0800 hours - Dusk Moorage: No moorage info available. (360) 902-8844

ACTIVITIES/AMENITIES:



36. Doe Island State Park

48°38'2.76" N | 122°47'12.84" W With views of the Salish Sea and surrounding and camping park has 2,049' of saltwater shoreline just southeast of Orcas Island. It is accessible only by boat and features two coves suitable for beaching kayaks.

Open: Summer: 0630 hours - Dusk Winter: 0800 hours - Dusk Moorage: 60' dock. (360) 376-2073.

ACTIVITIES/AMENITIES:



State Park

48°47'6.00" N | 122°57'58.68" W

Open: Summer: 0630 hours - Dusk Winter: 0800 hours - Dusk

Moorage: Two offshore mooring buoys.

Scuba diving is an option.

ACTIVITIES/AMENITIES:

(360) 376-2073.

Patos Island Marine State Park is a 207-acre

marine park with 20,000' of saltwater shore-

line. Tours of the lighthouse are offered most weekends from Memorial Day to Labor Day.

37. Patos Island Marine

O. Clark Island Marine State Park & Refuge

38. Sucia Island Marine

48°38'40.13" N | 122°57'0.52" W

Considered the crown jewel of Washington's

marine park system, and consistently ranked

as one of the top boating destinations in

the world. Sucia Island Marine State Park is a 564-acre marine park with 77,700' of

shoreline. Archeological evidence posits

that the island was occupied by the Coast

Salish tribes for thousands of years.

Open: Summer, 0630 hours - Dusk

Moorage: 48 mooring buoys, two linear

ber through March. (360) 376-2073.

moorage systems, and two docks are avail-

able; divided among six locations around

the island. Dock One is removed late Octo-

a. Echo Bay: 14 buoys and two linear moorage systems (800' linear) are available. 48°45'47.89" N/ 120°54'37" W

b. Ewing Cove: Four buoys are available

c. Fossil Bay: 16 buoys, and two moorage

docks (640' linear). One dock is removed

from late Oct. through March to prevent win

d. Fox Cove: Four buoys are available. 48°45'47.89" N/ 122°54'47.88" W. Shallow Bay:

Eight buoys are available. 48°45'43.92" N

f. Snoring Bay: Two buoys are available. 48°44'55.67" N/ 122°53'26.99" W

39. Matia Island Marine

48°44'56.98" N | 122°50'53.87" W

Open: Summer: 0630 hours - Dusk

Moorage: 128-foot dock, dock is 64',

provides 128' of overnight moorage. Two mooring buoys. (360) 376-2073.

an old-growth forest.

Winter: 0800 hours - Dusk

ACTIVITIES/AMENITIES

Matia Island is a 145-acre marine park with

20,676' of saltwater shoreline on the Strait of

Georgia, and is part of the San Juan National

Wildlife Refuge. The park features good fish-

well as remarkable geological formations and

ing and diving waters around the island, as

State Park & Refuge

48°45'0.00" N / 122°54'1.98" W

ter storm damage. 48°45'0.00" N / 122°54'1.98" W

ACTIVITIES/AMENITIES:

122°55'2.00" W

Winter, 0800 hours - Dusk

State Park

48°41'50.99" N | 122°45'49.96" W

Clark Island is a 55-acre marine camping park with 11,292' of saltwater shoreline on the Strait of Georgia. It has sandy beaches on the west side of the island and smooth pea gravel beaches on the east side. A popular kayaking site that provides an important camping and rest stop for paddlers traversing the northern San Juan Islands.

Open: Summer: 0630 hours - Dusk Winter: 0800 hours - Dusk

orage: Nine moorage buoys, six on the east side of the island and three on the west side. No vessels over 45' are permitted on buoys. (360) 376-2073.

ACTIVITIES/AMENITIES:


















Crabbing **Bike Trails**

Oystering # Hiking Bathrooms Fuel

Showers

(Lampfires

Boat Launch

Saltwater Fishing Freshwater Fishing Personal Watercraft

Wildlife Watching Pumpout