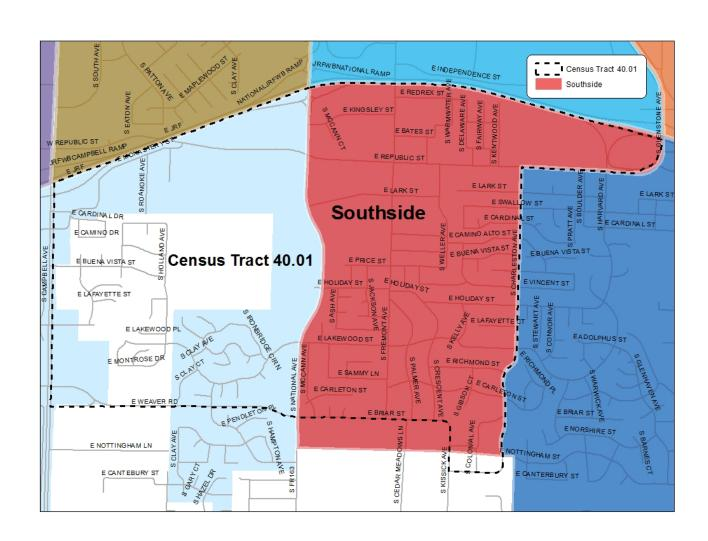
## **NEIGHBORHOOD DEMOGRAPHIC SNAPSHOT**

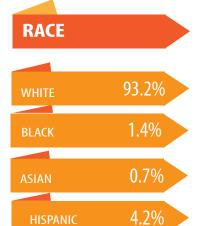


## **POPULATION**

| TOTAL      | 4,687        |   |
|------------|--------------|---|
| POPULATION | 1,007        |   |
| PERCENT    | E00/         |   |
| MALES      | 50%          |   |
| PERCENT    | <b>50</b> 0/ |   |
| FEMALES    | 50%          | • |
|            |              |   |
| MEDIAN     | 43           | • |
| AGE        |              |   |

## HOUSING

| TOTAL<br>HOUSING UNITS  | 2,800     |   |
|-------------------------|-----------|---|
| VACANT<br>HOUSING UNITS | 9%        | • |
| MEDIAN<br>HOME VALUE    | \$173,300 | • |
| MEDIAN<br>RENT          | \$736     |   |
| OWNER                   | 40.5%     | • |
| RENTER                  | 59.5%     | • |

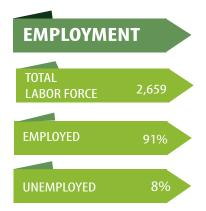


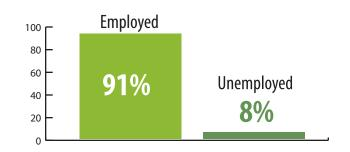
City of Springfield ■ Planning and Development 2008-2012 ACS Census Data

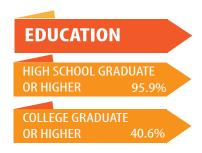
## **SOUTHSIDE**

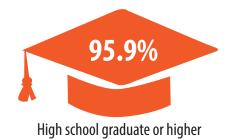














POVERTY

FAMILIES BELOW
POVERTY LEVEL

INDIVIDUALS BELOW
POVERTY LEVEL

13%

