



# **INVESTOR UPDATE**

ASX RELEASE 19 October 2022

COOLABAH METALS LIMITED ACN 652 352 228

Level 8, London House, 216 St George's Terrace PERTH WA 6000 Telephone: +61 (08) 9481 0389 www.coolabahmetals.com.au



Cameron Provost Managing Director cameron@coolabahmetals.com.au



DIRECTORS Cameron Provost Steve Woodham David Ward

TICKER

ASX:CBH

LOCATION: Gunpowder Creek, QLD

# Reverse circulation drilling commences at the Gunpowder Creek Project

Coolabah Metals Limited is pleased to announce an update regarding our maiden RC drilling program commencing at Gunpowder Creek EPM27733, located 45km north-west of Mt Isa, QLD.

Coolabah Metals Limited have commenced a RC program totalling 1,500m located at our Gunpowder Creek Project near Mount Isa, Queensland. The drillholes have been designed to follow-up the recently reported high-grade gold samples collected at historic gold workings situated along a north-north-west trending May Downs Fault.

Coolabah are following up on 251 rockchips collected during a reconnaissance sampling program, conducted during August 2022, designed to test the 26 historic gold workings and occurrences forming a >5km strike length parallel to the May Downs Fault on the western flank of the tenement area.

High grade rockchip samples from the Gunpowder Creek Project include<sup>1</sup>:

- 21.6 g/t gold (GCR0143)
- 18.5 g/t gold (GCR0123)
- 13.2 g/t gold (GCR0139)

The high-grade results have been collected from two groups of historic workings approximately 300m apart. Strike measurements and the orientation of the historic workings at Golden Sunset suggest that the unnamed workings are along strike to the south-south-west.

# Coolabah Metals Limited Managing Director, Cameron Provost, said:

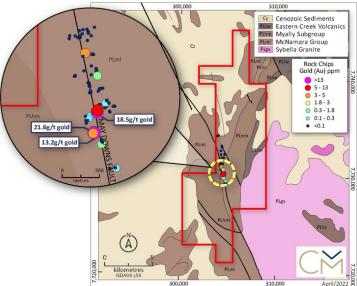
"I am pleased to announce to the market that we have commenced our maiden drill program at the Gunpowder Creek Project, near Mt Isa Queensland. We have found rockchip samples from the historic workings to have high-grade gold results. It is a big step forward for the exploration in this area."





# INVESTOR UPDATE





Golden Sunset rockchip sampling returned gold values of 18.5 g/t, 5.7 g/t, 5.9 g/t, 4.7 g/t, 4.1 g/t and 3.7 g/t. Unnamed workings along strike to the south-south-west returned gold values of 21.6 g/t, 13.2 g/t and 3.6g/t.

ASX RELEASE 19 October 2022

COOLABAH METALS LIMITED ACN 652 352 228

Level 8, London House, 216 St George's Terrace PERTH WA 6000 Telephone: +61 (08) 9481 0389 www.coolabahmetals.com.au

# CONTACT

Cameron Provost Managing Director cameron@coolabahmetals.com.au

DIRECTORS Cameron Provost Steve Woodham David Ward

TICKER ASX:CBH

For

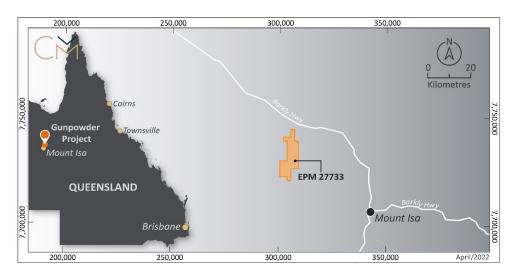




# **INVESTOR UPDATE**

st g t Au B g t Au B g t Au B t g

Planned RC holes and traces, rockchip sample results and interpreted strike.



Gunpowder Creek Project Tenement MT ISA, QLD

The Board of Directors of Coolabah Metals Limited authorised the release of this announcement.

# **Further information:**

Cameron Provost Managing Director cameron@coolabahmetals.com.au 0412 348 064

# www.coolabahmetals.com.au

ASX RELEASE

COOLABAH METALS LIMITED ACN 652 352 228

Level 8, London House, 216 St George's Terrace PERTH WA 6000 Telephone: +61 (08) 9481 0389 www.coolabahmetals.com.au

# CONTACT

Cameron Provost Managing Director cameron@coolabahmetals.com.au

DIRECTORS Cameron Provost Steve Woodham David Ward

TICKER ASX:CBH

For

# JORC Code, 2012 Edition – Table 1 report template



# **Section 1 Sampling Techniques and Data**

(Criteria in this section apply to all succeeding sections.)

Criteria	JORC Code explanation	Commentary
Sampling techniques	<ul> <li>Nature and quality of sampling (eg cut channels, random chips, or specific specialised industry standard measurement tools appropriate to the minerals under investigation, such as down hole gamma sondes, or handheld XRF instruments, etc). These examples should not be taken as limiting the broad meaning of sampling.</li> <li>Include reference to measures taken to ensure sample representivity and the appropriate calibration of any measurement tools or systems used.</li> <li>Aspects of the determination of mineralisation that are Material to the Public Report.</li> <li>In cases where 'industry standard' work has been done this would be relatively simple (eg 'reverse circulation drilling was used to obtain 1 m samples from which 3 kg was pulverised to produce a 30 g charge for fire assay'). In other cases more explanation may be required, such as where there is coarse gold that has inherent sampling problems. Unusual commodities or mineralisation types (eg submarine nodules) may warrant disclosure of detailed information.</li> </ul>	<ul> <li>The samples referred to in this release were rockchip samples collected by a trained geologist. A total of 251 samples were collected. Previously reported 19<sup>th</sup> September 2022.</li> <li>Samples were typically &gt;1kg.</li> <li>Gold was determined by 40g fire assay (method-Au-FA40) with a detection limit 0.01ppm. Multielement assaying was completed for 4 elements by 0.3g four-acid digest with ICPOES &amp; ICPMS determination (method ICPG400I &amp; ICPG400M).</li> </ul>
Drilling techniques	• Drill type (eg core, reverse circulation, open-hole hammer, rotary air blast, auger, Bangka, sonic, etc) and details (eg core diameter, triple or standard tube, depth of diamond tails, face-sampling bit or other type, whether core is oriented and if so, by what method, etc).	The current drill program is reverse circulation.
Drill sample recovery	<ul> <li>Method of recording and assessing core and chip sample recoveries and results assessed.</li> <li>Measures taken to maximise sample recovery and ensure representative nature of the samples.</li> <li>Whether a relationship exists between sample recovery and grade and whether sample bias may have occurred due to preferential loss/gain of fine/coarse material.</li> </ul>	<ul> <li>Reporting commencement of drilling only.</li> <li>Rockchip samples mentioned were reported in press dated 19<sup>th</sup> September 2022.</li> </ul>
Logging	<ul> <li>Whether core and chip samples have been geologically and geotechnically logged to a level of detail to support appropriate Mineral Resource estimation, mining studies and metallurgical studies.</li> <li>Whether logging is qualitative or quantitative in nature. Core (or</li> </ul>	<ul> <li>Reporting commencement of drilling only.</li> <li>Rockchip samples mentioned were reported in press dated 19<sup>th</sup> September 2022.</li> </ul>

Criteria	JORC Code explanation	Commentary
	<ul><li>costean, channel, etc) photography.</li><li>The total length and percentage of the relevant intersections logged.</li></ul>	
Sub-sampling techniques and sample preparation	<ul> <li>If core, whether cut or sawn and whether quarter, half or all core taken.</li> <li>If non-core, whether riffled, tube sampled, rotary split, etc and whether sampled wet or dry.</li> <li>For all sample types, the nature, quality and appropriateness of the sample preparation technique.</li> <li>Quality control procedures adopted for all sub-sampling stages to maximise representivity of samples.</li> <li>Measures taken to ensure that the sampling is representative of the in situ material collected, including for instance results for field duplicate/second-half sampling.</li> <li>Whether sample sizes are appropriate to the grain size of the material being sampled.</li> </ul>	<ul> <li>Reporting commencement of drilling only.</li> <li>Rockchip samples mentioned were reported in press dated 19<sup>th</sup> September 2022.</li> </ul>
Quality of assay data and laboratory tests	<ul> <li>The nature, quality and appropriateness of the assaying and laboratory procedures used and whether the technique is considered partial or total.</li> <li>For geophysical tools, spectrometers, handheld XRF instruments, etc, the parameters used in determining the analysis including instrument make and model, reading times, calibrations factors applied and their derivation, etc.</li> <li>Nature of quality control procedures adopted (eg standards, blanks, duplicates, external laboratory checks) and whether acceptable levels of accuracy (ie lack of bias) and precision have been established.</li> </ul>	<ul> <li>Reporting commencement of drilling only.</li> <li>Rockchip samples mentioned were reported in press dated 19<sup>th</sup> September 2022.</li> </ul>
Verification of sampling and assaying	<ul> <li>The verification of significant intersections by either independent or alternative company personnel.</li> <li>The use of twinned holes.</li> <li>Documentation of primary data, data entry procedures, data verification, data storage (physical and electronic) protocols.</li> <li>Discuss any adjustment to assay data.</li> </ul>	<ul> <li>Reporting commencement of drilling only.</li> <li>Rockchip samples mentioned were reported in press dated 19<sup>th</sup> September 2022.</li> </ul>
Location of data points	<ul> <li>Accuracy and quality of surveys used to locate drill holes (collar and down-hole surveys), trenches, mine workings and other locations used in Mineral Resource estimation.</li> <li>Specification of the grid system used.</li> <li>Quality and adequacy of topographic control.</li> </ul>	<ul> <li>Reporting commencement of drilling only.</li> <li>Rockchip samples mentioned were reported in press dated 19<sup>th</sup> September 2022.</li> <li>Drill collars will be located using a handheld GPS in Map Grid Australia Zone 55, Geodetic Datum of Australia 1994.</li> </ul>

Criteria	JORC Code explanation	Commentary
Data spacing and distribution	<ul> <li>Data spacing for reporting of Exploration Results.</li> <li>Whether the data spacing and distribution is sufficient to establish the degree of geological and grade continuity appropriate for the Mineral Resource and Ore Reserve estimation procedure(s) and classifications applied.</li> <li>Whether sample compositing has been applied.</li> </ul>	<ul> <li>Reporting commencement of drilling only.</li> <li>Rockchip samples mentioned were reported in press dated 19<sup>th</sup> September 2022.</li> </ul>
Orientation of data in relation to geological structure	<ul> <li>Whether the orientation of sampling achieves unbiased sampling of possible structures and the extent to which this is known, considering the deposit type.</li> <li>If the relationship between the drilling orientation and the orientation of key mineralised structures is considered to have introduced a sampling bias, this should be assessed and reported if material.</li> </ul>	<ul> <li>Samples were collected in and around historic workings and prospecting pits which are broadly oriented along the line of the north north-west striking May Downs Fault.</li> </ul>
Sample security	The measures taken to ensure sample security.	<ul> <li>Reporting commencement of drilling only.</li> <li>Rockchip samples mentioned were reported in press dated 19<sup>th</sup> September 2022.</li> </ul>
Audits or reviews	• The results of any audits or reviews of sampling techniques and data.	Data and sampling techniques have not been reviewed or audit.

# **Section 2 Reporting of Exploration Results**

(Criteria listed in the preceding section also apply to this section.)

3	Criteria	JORC Code explanation	Commentary
	Mineral tenement and land tenure status	<ul> <li>Type, reference name/number, location and ownership including agreements or material issues with third parties such as joint ventures, partnerships, overriding royalties, native title interests, historical sites, wilderness or national park and environmental settings.</li> <li>The security of the tenure held at the time of reporting along with any known impediments to obtaining a licence to operate in the area.</li> </ul>	<ul> <li>Gunpowder Creek Project EPM27733 is located 45km north-west of Mount Isa in north-west Queensland. Coolabah Metals Limited entered into a Tenement Sale Agreement which it has the option to acquire (subject to satisfaction of certain conditions precedent) a 100% legal and beneficial interest in the Project from Bacchus Resources Pty Ltd (Bacchus). Transfer of 100% of EPM27733 to Coolabah Metals Ltd was completed on the 5<sup>th</sup> October 2022.</li> <li>The Golden Sunset historic workings referred to in this press are alongside a 4-hectare mining license (ML5572) which is excluded from EPM27733.</li> </ul>

Criteria	JORC Code explanation	Commentary
Exploration done by other parties	Acknowledgment and appraisal of exploration by other parties.	<ul> <li>26 minor historic workings and prospecting pits are recorded in the Queensland mineral occurrence database (MINOCC).</li> <li>Freeport Australian Limited rockchip sampled some of the area in 1988 returning maximum Au value of 32.3ppm. GSQ Open Data Portal EPM4731 (Report CR18465_1)</li> </ul>
Geology	Deposit type, geological setting and style of mineralisation.	<ul> <li>The Gunpowder Creek Project area is located within the fault bound Western Succession of the Proterozoic Mount Isa Inlier and rests along the major, north-west trending May Downs Fault. The geology is structurally complex and at least two identified tectonic events deform the supracrustal units. The Gunpowder and Paradise Creek Formations represent the Carpentarian McNamara Group metasediments. They are believed to be a faulted and folded, steep dipping sequence of shales, siltstones, and fine-grained sandstones which are correlated with the Mount Isa Group metasediments. The Gunpowder Creek Project prospective for vein/fault hosted gold and Mt Isa type mineralisation.</li> </ul>
Drill hole Information	<ul> <li>A summary of all information material to the understanding of the exploration results including a tabulation of the following information for all Material drill holes: <ul> <li>easting and northing of the drill hole collar</li> <li>elevation or RL (Reduced Level – elevation above sea level in metres) of the drill hole collar</li> <li>dip and azimuth of the hole</li> <li>down hole length and interception depth</li> <li>hole length.</li> </ul> </li> <li>If the exclusion of this information is justified on the basis that the information is not Material and this exclusion does not detract from the understanding of the report, the Competent Person should clearly explain why this is the case.</li> </ul>	Reporting commencement of drilling only.
Data aggregation methods	<ul> <li>In reporting Exploration Results, weighting averaging techniques, maximum and/or minimum grade truncations (eg cutting of high grades) and cut-off grades are usually Material and should be stated.</li> <li>Where aggregate intercepts incorporate short lengths of high grade results and longer lengths of low grade results, the procedure used for such aggregation should be stated and some typical examples of such aggregations should be shown in detail.</li> <li>The assumptions used for any reporting of metal equivalent values should be clearly stated.</li> </ul>	No data aggregation, all results received are reported.

Criteria	JORC Code explanation	Commentary
Relationship between mineralisation widths and intercept lengths	<ul> <li>These relationships are particularly important in the reporting of Exploration Results.</li> <li>If the geometry of the mineralisation with respect to the drill hole angle is known, its nature should be reported.</li> <li>If it is not known and only the down hole lengths are reported, there should be a clear statement to this effect (eg 'down hole length, true width not known').</li> </ul>	<ul> <li>Reporting commencement of drilling only.</li> <li>Rockchip samples mentioned were reported in press dated 19<sup>th</sup> September 2022.</li> </ul>
Diagrams	<ul> <li>Appropriate maps and sections (with scales) and tabulations of intercepts should be included for any significant discovery being reported These should include, but not be limited to a plan view of drill hole collar locations and appropriate sectional views.</li> </ul>	<ul> <li>Reporting commencement of drilling only.</li> <li>Rockchip samples mentioned were reported in press dated 19<sup>th</sup> September 2022.</li> <li>Planned drillhole collars and traces are displayed in the body of the press.</li> </ul>
Balanced reporting	<ul> <li>Where comprehensive reporting of all Exploration Results is not practicable, representative reporting of both low and high grades and/or widths should be practiced to avoid misleading reporting of Exploration Results.</li> </ul>	<ul> <li>Reporting commencement of drilling only.</li> <li>Rockchip samples mentioned were reported in press dated 19<sup>th</sup> September 2022.</li> </ul>
Other substantive exploration data	<ul> <li>Other exploration data, if meaningful and material, should be reported including (but not limited to): geological observations; geophysical survey results; geochemical survey results; bulk samples – size and method of treatment; metallurgical test results; bulk density, groundwater, geotechnical and rock characteristics; potential deleterious or contaminating substances.</li> </ul>	All material results are shown in the body of the announcement.
Further work	<ul> <li>The nature and scale of planned further work (eg tests for lateral extensions or depth extensions or large-scale step-out drilling).</li> <li>Diagrams clearly highlighting the areas of possible extensions, including the main geological interpretations and future drilling areas, provided this information is not commercially sensitive.</li> </ul>	<ul> <li>Reporting commencement of drilling only.</li> <li>Rockchip samples mentioned were reported in press dated 19<sup>th</sup> September 2022.</li> <li>Interpreted strike of the mineralisation reported is to the south-southwest of the Golden Sunset workings as shown in the body of the press.</li> </ul>



# COOLABAH METALS

# **INVESTOR UPDATE**

ASX RELEASE 19 October 2022

# COOLABAH METALS LIMITED ACN 652 352 228

Level 8, London House, 216 St George's Terrace PERTH WA 6000 Telephone: +61 (08) 9481 0389 www.coolabahmetals.com.au



Cameron Provost Managing Director cameron@coolabahmetals.com.au



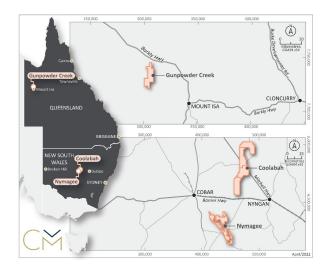
DIRECTORS Cameron Provost Steve Woodham David Ward

TICKER

ASX:CBH

## **About Coolabah Metals Limited**

Coolabah Metals Limited (ASX:CBH) is an ASX-listed minerals explorer with a focus on copper, gold and base metal assets throughout Australia. CBH aims to build shareholder wealth through the discovery and development of mineral deposits across various projects being the Coolabah Project, the Nymagee Project and the Gunpowder Creek Project (together, the Projects).



#### **Coolabah Project**

The Coolabah Project area comprised of 1,177km<sup>2</sup>, lies adjacent to the Girilambone copper deposits including Avoca Tank, Tritton and the newly discovered Constellation Deposit. The Coolabah Project is highly prospective given that geology structures / regional settings are similar to known deposits.

### Nymagee Project

The Nymagee Project area totals 533.3km<sup>2</sup> and is located amongst significant discoveries at Federation, Hera and Nymagee and is highly attractive for Cobar Style Deposits. The Nymagee Project lies on a major north-easterly structure prospective for gold, copper, lead and zinc mineralisation.

#### **Gunpowder Creek Project**

The Gunpowder Creek Project is located within the world class Mt Isa block, only 40km northwest of Mt Isa and is home to numerous historic workings over 5km and highlights high-grade rockchips up to 32g/t gold. The Gunpowder Creek Project is prospective for vein/fault hosted high grade gold and Mt Isa Copper-Lead-Zinc type mineralisation.

## **Competent Persons Statement**

The information in this document that relates to exploration targets, exploration results, mineral resources or ore reserves is based on information compiled by David Ward BSc, a Competent Person who is a Member of the Australasian Institute of Mining and Metallurgy (AUSIMM), (Member 228604). David Ward is a Director and shareholder of Coolabah Metals Ltd. David Ward has over 25 years of experience in metallic minerals mining, exploration and development and has sufficient experience that is relevant to the style of mineralisation and type of deposit under consideration and to the activity being undertaking to qualify as a 'Competent Person' as defined under the 2012 Edition of the 'Australasian Code for Reporting of Exploration Results, Mineral Resources and Ore Reserves'. Mr Ward consents to the inclusion in this report of the matters based on his information in the form and context in which it appears.

## **Forward-Looking Statement**

This document may include forward-looking statements. Forward-looking statements are only predictions and are subject to risks, uncertainties and assumptions which are outside the control of the Company. Actual values, results or events may be materially different to those expressed or implied in this document. Given these uncertainties, recipients are cautioned not to place reliance on forward looking statements. No representation is made that, in relation to the tenements the subject of this presentation, the Company has now or will at any time the future develop resources or reserves within the meaning of the Australasian Code for Reporting Exploration Results, Mineral Resources and Ore Reserves.

Any forward-looking statements in this presentation speak only at the date of issue of this document. Subject to any continuing obligations under applicable law, the Company does not undertake any obligation to update or revise any information or any of the forward-looking statements in this document or any changes in events, conditions, or circumstances on which any such forward looking statement is based.