Garden City Police 2021 Annual Report

`

### **Table of Contents**

Commissioner's Letter	1
Personnel Analysis	3
Staffing	4
Time Lost Due to Injury and Illness	5
Overtime	5
Education and Training	6
Activity Analysis	7
Crime-Arrest Analysis	9
Crimes Reported to the F.B.I.	
Burglary Analysis	11
Larceny Analysis	12
Arrest Analysis	13
D.W.I. Arrest Analysis	14
Youth Bureau	15
Youth Bureau Activities	16
Juvenile Custodials	17
Juvenile Activity Reports	18
Traffic Enforcement Analysis	19
Tickets Issued	21
Fines Collected	22
Seat Belt Enforcement	23
Truck Inspections	24
Auto Accident Analysis	25
Accident Totals	26
Collision With	26
Traffic Control	26
Road Conditions	26
Weather Conditions	27
Residents and Non-Residents	27
Pedestrian Analysis	27
Apparent Contributing Factors	28
Hour of the Day	29
Day of Week	29
Location List	30



KENNETH O. JACKSON POLICE COMMISSIONER



349 Stewart Avenue Garden City, NY 11530 **Police Department** 

Tele: (516) 465-4100 Fax: (516) 465-4095

As in 2020, 2021 proved to be a difficult year for all Police Departments due to the Covid Pandemic. However, the members of this Department carried on in an efficient, professional and safe manner. They all showed their dedication and commitment by continuing to respond for duty even if it meant putting themselves and their families at risk.

The following annual report for 2021 illustrates the achievements and contributions of the Department's Patrol, Traffic, Detective, Parking Enforcement and Youth Divisions. Garden City is a safe community as a result of the hard work and dedication of the members of the Police Department. Through their dedication to duty, and partnerships with the Village Board, the community and other village Departments, the Police Department has earned a reputation among its peers, the community they serve and other police agencies as a highly professional, proactive and service oriented police agency.

The information provided within this report includes the following:

- Personnel Analysis
- Crime/Arrest Analysis
- Police Activity
- Enforcement Efforts
- Community Programs
- A Comprehensive Auto Crash Analysis

This report is also designed to present a review of the various functions and commitments of the Department and provide a valuable resource for elected officials, residents, businesses and visitors to the Village.

Sincerely,

Kenneth O. Jackson Police Commissioner

Personnel Analysis

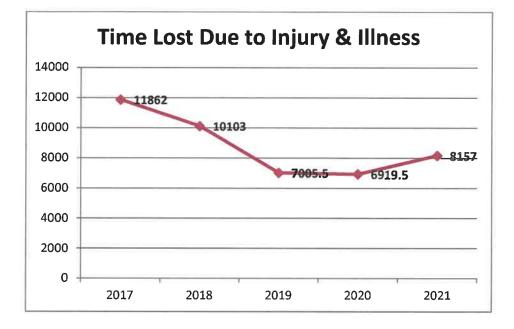
Staffing
(as of: 12/31/21)

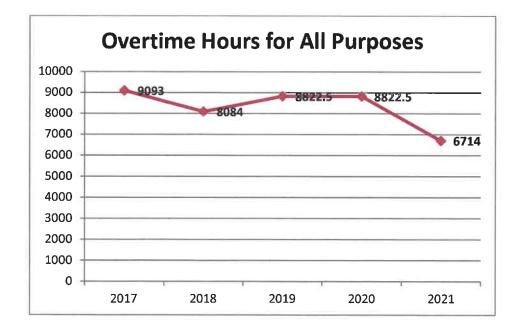
### **Sworn Member Positions:**

	One One Four Six One Three One	1 4 6 1 3 1	Police Commissioner Deputy Commanding Officer Lieutenants Sergeants Detective Sergeant Detectives Youth Bureau Detective
	Thirty-Five	35	Police Officers
Total		52	
<u>Civilian</u>	Employees:		
	One Six Seven	1 6 7	Secretary Civilian Dispatchers Police Aides
Total		14	
Civilian	Part-Time Employees:		
	Eleven One Four Five	11 1 4 5	School Crossing Guards Substitute Crossing Guard Vacancy Special Police Police Aides

Total

21





### Training

Training is a very important focus for the Garden City Police Department. Our members are dedicated to providing optimum service to the community. In 2021, the department dedicated over 2000 hours to training for specialized police topics such as, but not limited to:

**Basic Course in Police Supervision** School Resource Officer School Safety School Camera Monitoring System **Dispatcher In-Service Training DWI Enforcement** Impact User VCAD3 Computer Aided Dispatch **Executive Training** Firearms Training **Basic Police Communications Operator Training** Situational Awareness CPR, NARCAN and First Aid Patrol Rifle Course Radar/Lidar Speed Enforcement PESH Narcan (Naloxone) Administration Training Sexual Harassment in Workplace Workplace Violence/ Safety Training **Child Car Seat Installation Digital Training Bulletins** Monthly Testing on Policies and Procedures Ignition Interlock Devices Safety Training **Defensive Training Instructor** Using TraCs (New NYS Auto Accident Program) OEM Haz Mat Understanding Autism Spectrum Disorder Taser Training Threat Assessment Strategies for Schools of Higher Education Uniform Crime Reporting Use of Force Training Surrender, Search Seizure and Return of Firearms Hot Spot Mapping Unregistered ATV's and Dirt Bikes On Public Roads Vaccinate New York

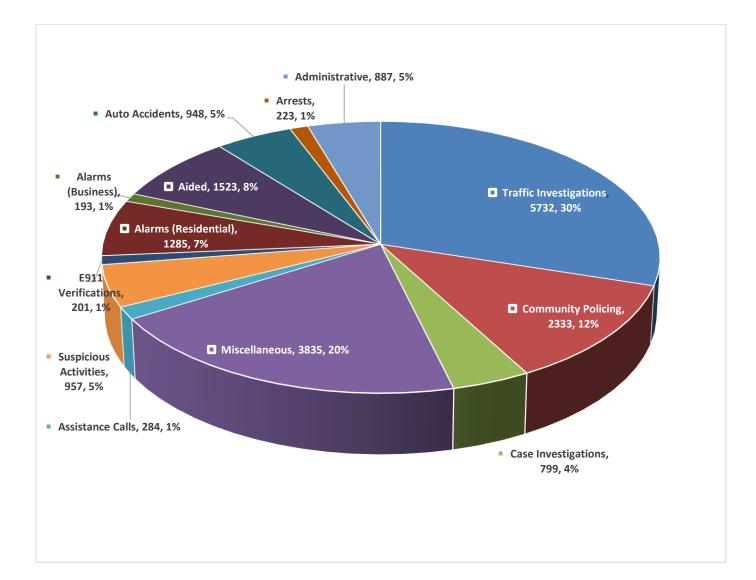
**Developing Effective Communication Skills** Cultural Diversity Training 360 Situational Awareness Analyzing Body Language 911 Emergency Operations Implicit Bias Police Reform **Disability Awareness De-Escalation** Field Training Officer School Missing Persons Search Conducting Traffic Stops Safety/Workplace Claims and Controls Averting Targeted School Violence NYS Marijuana Regulation And Tax Act Street Drugs And Driving Leadership Training **Basic Criminal Investigators Course** Armorer School Standardized Field Sobriety Testing

# Activity Analysis

### **ACTIVITY ANALYSIS**

### 2021

# **19,200 TOTAL INCIDENTS**

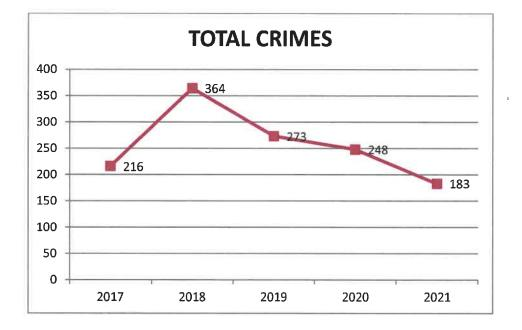


Crime-Arrest Analysis

# Crimes Reported to the F.B.I.

# **Crime Categories**

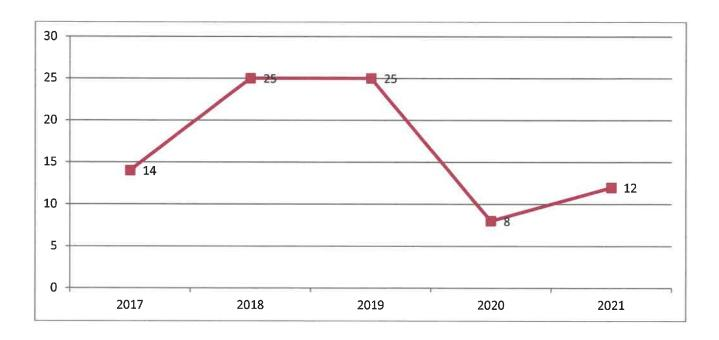
	2017	2018	2019	2020	2021
Murder-Manslaughter	0	0	0	0	1
Forcible Rape	0	0	0	0	0
Robbery	2	3	3	0	3
Burglary (Incl. Attempts)	14	25	25	8	12
Larceny	195	318	232	221	161
Assault	0	7	6	5	1
Auto Thefts	5	11	7	14	5
Total Crimes Reported	216	364	273	248	183



# **Burglary Analysis**

		2017	2018	2019	2020	2021
	NIGHT	6	5	12	1	2
RESIDENTIAL	DAY	4	5	3	1	3
	UNKNOWN	2	5	3	2	1
	NIGHT	2	10	4	3	4
NON- RESIDENTIAL	DAY	0	0	3	0	1
REGIDENTIAL	UNKNOWN	0	0	0	1	1
TOTAL BUR	GLARIES	14	25	25	8	12

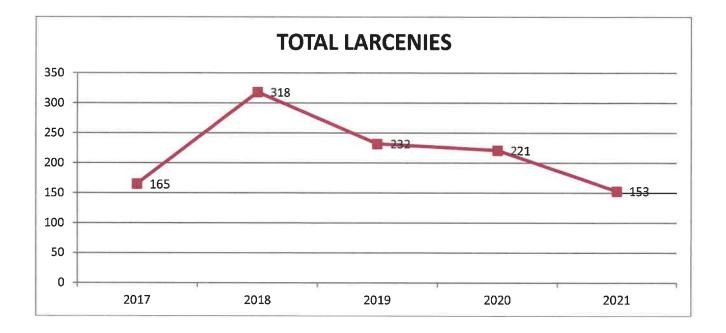
# **Residential v. Non-Residential**



# Larceny Analysis

# **Total Larcenies**

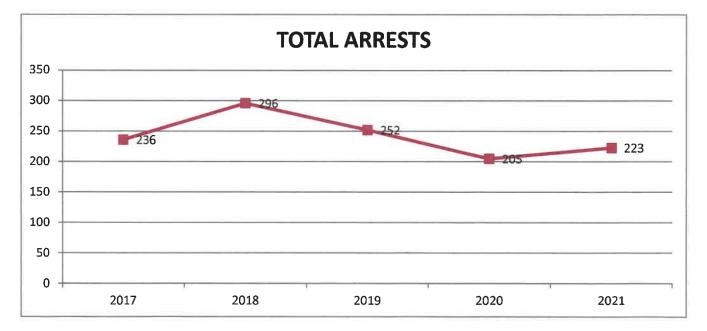
	2017	2018	2019	2020	2021
Pick-Pocketing	1	0	0	0	1
Purse Snatching	1	0	0	0	1
Shoplifting	20	46	30	18	23
From Motor Vehicles	63	133	55	54	23
Motor Vehicle Parts	12	5	5	3	1
Bicycles	19	11	12	10	13
From Buildings	14	39	28	16	23
All Other	35	84	102	120	68
Total Larcenies	165	318	232	221	153



# **Arrest Analysis**

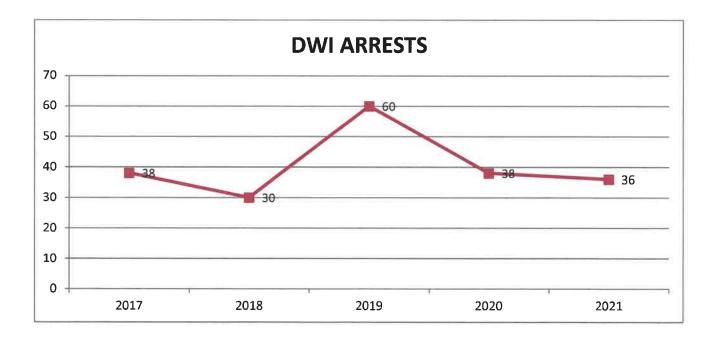
# **Offense Category**

	2017	2018	2019	2020	2021
MURDER	0	0	0	0	1
ROBBERY	2	1	1	1	2
ASSAULT	10	8	6	0	6
BURGLARY	5	4	14	1	5
SEX OFFENSES	1	1	2	3	0
LARCENY	34	67	42	40	22
AUTO THEFT	4	2	0	1	2
DRUG ABUSE	20	23	15	3	4
D.W.I.	38	19	60	38	36
DISORDERLY CONDUCT	0	1	0	0	2
AGG. UNLICENSED	77	34	38	4	38
WARRANTS	20	3	5	6	12
FORGERY	10	5	3	0	19
ARSON	0	0	0	0	0
ALL OTHER	15	128	66	108	74
TOTAL ARRESTS	236	296	252	205	223



# D.W.I. Arrests

	2017	2018	2019	2020	2021
JANUARY	4	0	2	8	1
FEBRUARY	4	2	6	2	1
MARCH	2	3	2	5	1
APRIL	3	3	10	2	0
MAY	3	3	4	2	3
JUNE	4	1	5	2	0
JULY	4	1	4	2	7
AUGUST	1	3	5	3	6
SEPTEMBER	3	7	3	3	5
OCTOBER	3	3	5	3	5
NOVEMBER	3	1	4	2	4
DECEMBER	4	3	10	4	3
	38	30	60	38	36



Youth Bureau Activities

## Project Pride (5<sup>th</sup> Grade)

A comprehensive course given to all 5<sup>th</sup> grade students in the Garden City School District, as well as local private schools.

The program explains the problems associated with drug and alcohol abuse.

### Drug and Alcohol Program (7<sup>th</sup>-12<sup>th</sup> Grade)

Conducts Drug and Alcohol programs for grades 7-12 students in the Garden City School District.

### Youth Conferences (All Grades)

Conducts conferences with children and their parents/guardians regarding various social issues.

## P.T.A. & School Functions

Attends PTA, Community Council and other school related events.

### **Safety Lectures**

Conducts safety lectures for Boy Scout and Girl Scout Troops in Garden City.

Internet Safety and Social Media lectures in the Garden City Schools, Garden City Library and private schools.

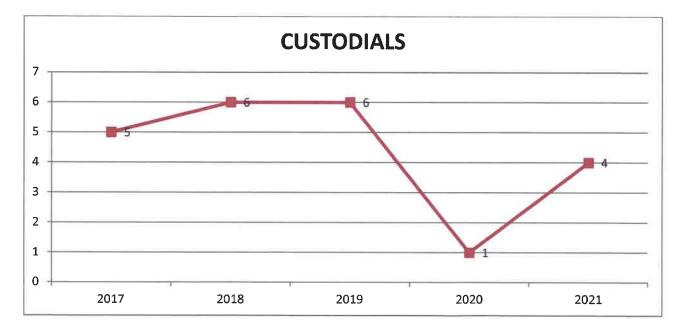
Bullying lectures in the Garden City Schools.

Conducts babysitting safety related lectures at the Library.

# **Juvenile Custodials**

A "custodial" is the taking into custody of a person, less than 18 years of age, for an act, which if committed by an adult would constitute a crime.

	2017	2018	2019	2020	2021
ARSON	0	0	0	0	0
BURGLARY	0	0	0	0	0
ROBBERY	0	0	0	0	0
ASSAULT	0	1	0	0	0
LARCENY	2	1	3	0	1
CRIMINAL MISCHIEF	2	0	1	0	0
ALL OTHER	1	4	2	1	3
TOTAL CUSTODIALS	5	6	6	1	4



### **Juvenile Activity Reports**

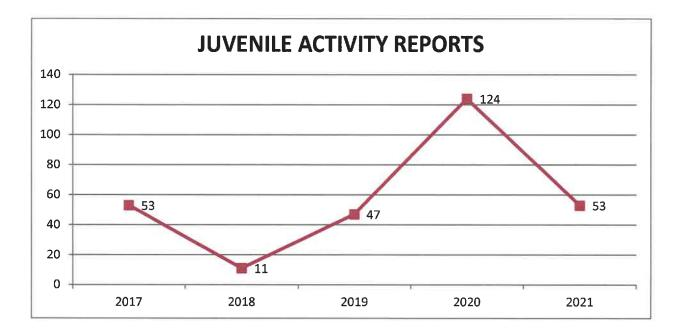
Non-Custodial situations include, but are not limited to, situations where a juvenile:

Engages in conduct which is illegal but does not constitutes a crime or

Engages in conduct which constitute a crime but, at the complainant's discretion (who in some cases will be the officer), will not be charged or

Is intoxicated or under the influence of illegal drugs.

In such cases a juvenile activity report is made.



**Traffic Enforcement** 

# **2021 TOTAL TICKETS ISSUED**

	Transportation	NYS Tax Law	Speeding	Other VTL's	Total VTL's	App. Tkts	Parking
JANUARY	82	5	134	721	942	4	1,832
FEBRUARY	63	ε	113	688	867	11	1,281
MARCH	70	9	132	784	992	2	1,977
APRIL	70	12	112	688	882	1	1,912
MAY	73	7	93	624	797	2	1,524
JUNE	61	7	160	748	976	9	1,620
JULY	20	0	196	563	779	4	1,684
AUGUST	43	2	242	634	921	9	1,434
SEPTEMBER	51	13	350	785	1,199	ŝ	1,323
OCTOBER	100	9	208	783	1,097	ŝ	1,337
NOVEMBER	65	5	171	755	966	ŝ	1,461
DECEMBER	74	5	111	646	836	ŝ	1,468
TOTALS	277	71	2,022	8,419	11,284	48	18,853

Summonses	Summonses	Fines		Surcharges	Parking	Parking	Fines	S		Total	Ē	Fines Plus
	Disposed	Collected	ъ	Collected	Issued	Disposed	Collected	ted		Fines	Sur	Surcharges
942	497	\$ 28,	,400	\$ 10,024	1,832	1,284	ŝ	\$ 58,765	Ŷ	87,165	Ş	97,189
867	492	\$ 30,	30,270	\$ 9,859	1,281	1,062	\$ \$	48,493	Ŷ	78,763	Ŷ	88,622
992	530	\$ 52,	,840	\$ 19,851	1,977	1,468	Ş	64,480	Ŷ	117,320	Ŷ	137,171
882	568	\$ 59,	59,720	\$ 17,891	1,912	1,384	\$ 0	62,830	Ş	122,550	Ŷ	140,441
797	471	\$ 55,	,275	\$ 16,426	1,524	1,288	Ş	62,765	Ŷ	118,040	Ŷ	134,466
976	584	\$ 66,	66,260	\$ 17,709	1,620	1,258	ى ب	53,645	Ş	119,905	Ş	137,614
779	450	\$ 55,	400	\$ 15,355	1,684	1,266	\$ S	56,105	Ş	111,505	Ŷ	126,860
921	529	\$ 83,	83,394	\$ 19,568	1,434	1,194	\$ S	50,640	Ş	134,034	Ş	153,602
1,199	672	\$ 54,	,225	\$ 15,146	1,323	1,002	\$ \$	42,450	Ş	96,675	Ŷ	111,821
1,097	503	\$ 75,	993	\$ 22,417	1,337	955	\$ \$	40,135	Ş	116,128	Ş	138,545
966	357	\$ 88,	,678	\$ 26,699	1,461	920	Ş	41,785	Ŷ	130,463	Ŷ	157,162
836	248	\$ 40,946	946	\$ 12,304	1,468	1,895	\$ 13	\$ 130,048	Ŷ	170,994	Ŷ	183,298
11,284	5,901	\$ 691,401		\$ 203,249	18,853	14,976	\$ 71	\$ 712,141	\$ 1,	\$ 1,403,542	\$1,	\$ 1,606,791

22

	Seat Belt	: Enforcem	ent Deta	ails	
Date	Location	Seatbelt Citations	Child Seat	Other Citations	Total Citations
5/24/2021	Nassau Blvd	17	0	20	37
5/26/2021	Clinton Rd	21	0	12	33
5/28/2021	New Hyde Park Rd	17	0	1	18
5/29/2021	Clinton Rd	5	0	13	18
6/4/2021	New Hyde Park Rd	11	0	30	41
<u>Totals</u>		<u>71</u>	<u>0</u>	<u>76</u>	<u>147</u>

	Commerci	al Vehicle	Inspectio	ons			
Date Trucks Inspected	Location	Number of Trucks Inspected	# Taken Out of Service	Tickets Issued	Overweight	Haz-Mat Violations	Unsecured Load Tickets
1/6/2021	NHPK Rd. & Manor Rd.	9	5	33	0	3	3
1/13/2021	Clinton Rd. & Commercial Ave.	13	3	45	18	0	1
3/2/2021	Clinton Rd. & Commercial Ave.	10	3	46	6	4	1
3/10/2021	Clinton Rd. & Commercial Ave.	11	5	42	1	3	0
4/22/2021	NHPK Rd. & Manor Rd.	10	7	45	0	0	1
4/29/2021	Clinton Rd. & Commercial Ave.	7	4	49	0	0	1
5/6/2021	Clinton Rd. & Commercial Ave.	11	5	64	10	0	3
5/24/2021	NHPK Rd. & Manor Rd.	10	3	32	0	3	1
6/11/2021	Clinton Rd. & Commercial Ave.	7	3	38	2	6	3
9/3/2021	Clinton Rd. & Commercial Ave.	5	2	28	5	3	2
10/8/2021	Clinton Rd. & Commercial Ave.	6	4	58	3	6	5
11/5/2021	Clinton Rd. & Commercial Ave.	13	6	45	0	0	0
11/9/2021	Clinton Rd. & Commercial Ave.	12	4	37	0	0	0
11/19/2021	Clinton Rd. & Commercial Ave.	10	4	64	11	0	0
12/17/2021	NHPK Rd. & Manor Rd.	12	5	38	0	10	5
<u>Totals</u>	-	<u>146</u>	<u>63</u>	<u>664</u>	<u>56</u>	<u>38</u>	<u>26</u>

Auto-Accident Analysis

# **Auto-Accident Totals**

Property Damage Accidents.    702      Personal Injury Accidents.    245      Fatal Accidents    1      Accident Reports (MV 104A completed)    896      Auto Accidents "No-Report"    52      Resident's Vehicles Involved    176      Non-Resident's Vehicles Involved    772	Total Auto Accidents	
Fatal Accidents    1      Accident Reports (MV 104A completed)    896      Auto Accidents "No-Report"    52      Resident's Vehicles Involved    176	Property Damage Accidents	
Accident Reports (MV 104A completed)	Personal Injury Accidents	
Auto Accidents "No-Report"	Fatal Accidents	1
Resident's Vehicles Involved	Accident Reports (MV 104A completed)	
	Auto Accidents "No-Report"	
Non-Resident's Vehicles Involved	Resident's Vehicles Involved	
	Non-Resident's Vehicles Involved	772

### **Collision with**

Auto vs. Auto	
Auto vs. Pedestrian	
Auto vs. Bicycle	6
Auto vs. Fixed Object	
Auto vs. Other	2
Auto vs. Train	0
Auto vs. Tree	
Auto vs. Animal	0

### Traffic Control (Does not include AA No-Report)

Traffic Signal    387      Stop Sign    84      Flashing Light    1      Yield Sign    5      RR Crossing Sign    0      RR Crossing Flashing Lights    0      RR Crossing Gates    1      Stopped School Bus    0      Highway Work Area    4      Officer    2      Other    33	None	
Flashing Light    1      Yield Sign    5      RR Crossing Sign    0      RR Crossing Flashing Lights    0      RR Crossing Gates    1      Stopped School Bus    0      Highway Work Area    4      Officer    2	Traffic Signal	
Yield Sign5RR Crossing Sign0RR Crossing Flashing Lights0RR Crossing Gates1Stopped School Bus0Highway Work Area4Officer2	Stop Sign	
RR Crossing Sign 0   RR Crossing Flashing Lights 0   RR Crossing Gates 1   Stopped School Bus 0   Highway Work Area 4   Officer 2	Flashing Light	
RR Crossing Flashing Lights 0   RR Crossing Gates 1   Stopped School Bus 0   Highway Work Area 4   Officer 2	Yield Sign	5
RR Crossing Gates 1   Stopped School Bus 0   Highway Work Area 4   Officer 2	RR Crossing Sign	0
Stopped School Bus    0      Highway Work Area    4      Officer    2	RR Crossing Flashing Lights	0
Highway Work Area	RR Crossing Gates	1
Officer2	Stopped School Bus	0
	Highway Work Area	4
Other	Officer	2
	Other	

### Road Conditions (Does not include AA No-Report)

Dry	
Wet	
Muddy	0
Ice/Snow	
Slush	4
Other	2

### Weather Conditions (Does not include AA No-Report)

35
22
0
2

### Pedestrian Analysis (Includes Collisions with Bicyclists)

Accidents Involving Pedestrians	22
Pedestrians Killed	1
Pedestrians Injured	21
On Foot	16
On Bicycle	6
At Intersection	13

### **Apparent Contributing Factors**

Does not include AA No-Report. Number of contributing factors may be greater than one for any given accident. Contributing factors may be unknown for any given accident.

Alcohol	16
Backing Unsafely	
Driver Inattention	
Driver Inexperience	11
Drugs (Illegal)	0
Failed to Yield Right of Way	
Fell Asleep	
Fatigued/Drowsy	
Failure to Keep to Right	0
Following Too Closely	
lliness	
Lost Consciousness	1
Passenger Distraction	
Passing or Lane Usage Improper	
Pedestrian's/Bicyclist Error/Confusion	
Physical Disability	
Prescription Medication	
Traffic Control Disregarded	106
Turning Improperly	74
Unsafe Speed	
Unsafe Lane Changing	101
Cell Phone Hand Held	0
Cell Phone Hands Free	0
Other Electronic Device	
Outside Car Distraction	2
Reaction to Other/Uninvolved Auto	
Aggressive Driving/Road Rage	
Accelerator Defective	
Brakes Defective	
Headlights Defective	0
Other Lighting Defects	0
Oversized Vehicle	2
Steering Failure	0
Tire Failure/Inadequate	
Tow Hitch Defective	0
Windshield Inadequate	0
Other Vehicular	17
Animal's Action	0
Glare	4
Lane Marking Improper/Inadequate	
Obstruction/Debris	2
Pavement Defective	
Pavement Slippery	39
Shoulders Defective/Improper	0
Traffic Control Device Improper/Not Working	11
View Obstructed/Limited	
	- a

# Hour of the Day (Includes AA No-Report)

10.00 ANA 1.00 ANA	0
12:00 AM - 1:00 AM	
1:00 AM - 2:00 AM	
2:00 AM - 3:00 AM	1
3:00 AM - 4:00 AM	
4:00 AM - 5:00 AM	
5:00 AM - 6:00 AM	
6:00 AM - 7:00 AM	
7:00 AM - 8:00 AM	
8:00 AM - 9:00 AM	
9:00 AM - 10:00 AM	
10:00 AM - 11:00 AM	
11:00 AM -12:00 PM	
12:00 PM - 1:00 PM	
1:00 PM - 2:00 PM	85
2:00 PM - 3:00 PM	
3:00 PM - 4:00 PM	
4:00 PM - 5:00 PM	
5:00 PM - 6:00 PM	
6:00 PM - 7:00 PM	
7:00 PM - 8:00 PM	
8:00 PM - 9:00 PM	
9:00 PM - 10:00 PM	
10:00 PM -11:00 PM	
11:00 PM - 11:59 PM.	
	••• are an an an area and a f

# Day of the Week

Sunday	
Monday	
Tuesday	
Wednesday	
Thursday	
Friday	
Saturday	

Street	Cross Street	# Injured	Accident Date	Weather Condition
1ST STREET	CAMBRIDGE AVE	0	7/30/2021	1 - CLEAR
1ST STREET	CATHEDRAL AVE	0	6/16/2021	1 - CLEAR
1ST STREET	CATHEDRAL AVE	0	2/17/2021	2 - CLOUDY
1ST STREET	CATHEDRAL AVE	0	9/2/2021	1 - CLEAR
1ST STREET	MAYFAIR AVE	0	6/16/2021	1 - CLEAR
1ST STREET	MAYFAIR AVE	0	12/13/2021	1 - CLEAR
1ST STREET	ROCKAWAY AVE	0	6/18/2021	1 - CLEAR
1ST STREET	WESTMINSTER RD	1	10/19/2021	2 - CLOUDY
2ND AVE	RAILROAD AVE	0	11/15/2021	2 - CLOUDY
2ND STREET	ROCKAWAY AVE	0	10/5/2021	1 - CLEAR
3RD STREET	HILTON AVE	0	5/6/2021	1 - CLEAR
3RD STREET	HILTON AVE	0	7/15/2021	2 - CLOUDY
4TH STREET	CATHEDRAL AVE	0	11/19/2021	1 - CLEAR
4TH STREET	CATHEDRAL AVE	0	11/17/2021	1 - CLEAR
4TH STREET	CATHEDRAL AVE	0	6/1/2021	1 - CLEAR
4TH STREET	HILTON AVE	0	1/11/2021	1 - CLEAR
4TH STREET	HILTON AVE	1	9/3/2021	1 - CLEAR
6TH STREET	FRANKLIN AVE	1	7/9/2021	1 - CLEAR
6TH STREET	FRANKLIN AVE	0	8/9/2021	1 - CLEAR
6TH STREET	FRANKLIN AVE	0	8/9/2021	1 - CLEAR
6TH STREET	FRANKLIN AVE	1	8/31/2021	1 - CLEAR
6TH STREET	HILTON AVE	0	7/21/2021	3 - RAIN
7TH STREET	CATHEDRAL AVE	0	8/10/2021	1 - CLEAR
7TH STREET	FRANKLIN AVE	0	1/29/2021	2 - CLOUDY
7TH STREET	FRANKLIN AVE	0	2/25/2021	1 - CLEAR
7TH STREET	FRANKLIN AVE	0	4/8/2021	1 - CLEAR
7TH STREET	FRANKLIN AVE	0	5/25/2021	1 - CLEAR
7TH STREET	FRANKLIN AVE	1	6/18/2021	1 - CLEAR
7TH STREET	FRANKLIN AVE	1	9/13/2021	1 - CLEAR
7TH STREET	FRANKLIN AVE	0	10/12/2021	2 - CLOUDY
7TH STREET	FRANKLIN AVE	0	7/28/2021	1 - CLEAR
7TH STREET	FRANKLIN AVE	0	8/13/2021	1 - CLEAR
7TH STREET	HILTON AVE	0	6/14/2021	1 - CLEAR
7TH STREET	HILTON AVE	0	3/8/2021	1 - CLEAR
7TH STREET	HILTON AVE	0	6/19/2021	1 - CLEAR
7TH STREET	HILTON AVE	1	8/18/2021	2 - CLOUDY
7TH STREET	HILTON AVE	0	9/3/2021	1 - CLEAR
7TH STREET	HILTON AVE	0	9/8/2021	2 - CLOUDY
7TH STREET	HUBBELL PLAZA	0	7/29/2021	2 - CLOUDY
9TH STREET	FRANKLIN AVE	0	4/1/2021	1 - CLEAR

9TH STREET	FRANKLIN AVE	0	6/23/2021	1 - CLEAR
9TH STREET	FRANKLIN AVE	0	1/28/2021	1 - CLEAR
9TH STREET	FRANKLIN AVE	0	10/1/2021	1 - CLEAR
<b>10TH STREET</b>	FRANKLIN AVE	0	10/1/2021	1 - CLEAR
10TH STREET	FRANKLIN AVE	0	12/23/2021	2 - CLOUDY
11TH STREET	FRANKLIN AVE	0	5/8/2021	2 - CLOUDY
<b>11TH STREET</b>	HILTON AVE	0	8/30/2021	1 - CLEAR
11TH STREET	HILTON AVE	0	5/14/2021	1 - CLEAR
<b>11TH STREET</b>	CHERRY VALLEY AVE	0	7/10/2021	1 - CLEAR
11TH STREET	COUNTY SEAT DRIVE	4	11/14/2021	1 - CLEAR
<b>11TH STREET</b>	FRANKLIN AVE	0	5/10/2021	2 - CLOUDY
11TH STREET	FRANKLIN AVE	0	3/5/2021	2 - CLOUDY
11TH STREET	FRANKLIN AVE	1	7/28/2021	2 - CLOUDY
11TH STREET	FRANKLIN AVE	1	9/3/2021	1 - CLEAR
11TH STREET	FRANKLIN AVE	0	9/10/2021	1 - CLEAR
11TH STREET	FRANKLIN AVE	0	10/2/2021	1 - CLEAR
11TH STREET	FRANKLIN AVE	0	12/10/2021	2 - CLOUDY
11TH STREET	FRANKLIN AVE	0	12/22/2021	1 - CLEAR
11TH STREET	GOLF CLUB LANE	1	9/24/2021	1 - CLEAR
11TH STREET	HEATH PL	0	11/30/2021	1 - CLEAR
11TH STREET	HILTON AVE	1	3/3/2021	2 - CLOUDY
11TH STREET	KEENAN PLACE	0	4/27/2021	1 - CLEAR
11TH STREET	WASHINGTON AVE	0	8/24/2021	2 - CLOUDY
12TH STREET	FRANKLIN AVE	0	6/8/2021	1 - CLEAR
13TH STREET	FRANKLIN AVE	0	1/5/2021	1 - CLEAR
14TH STREET	FRANKLIN AVE	1	12/7/2021	2 - CLOUDY
14TH STREET	FRANKLIN AVE	0	10/5/2021	2 - CLOUDY
15TH STREET	FRANKLIN AVE	0	11/27/2021	2 - CLOUDY
700 GARDEN CITY PLAZA	RING RD S	0	11/10/2021	1 - CLEAR
1401 FRANKLIN AVE PF	FRANKLIN AVE	0	12/15/2021	2 - CLOUDY
ADAMS STREET	AMHERST AVE	0	3/6/2021	1 - CLEAR
ADELPHI UNIVERSITY PF2	SOUTH AVE	0	6/9/2021	1 - CLEAR
ADELPHI UNIVERSITY PF2	SOUTH AVE	0	9/9/2021	1 - CLEAR
ADELPHI UNIVERSITY PF2	SOUTH AVE	0	10/14/2021	1 - CLEAR
ADELPHI UNIVERSITY PF2	SOUTH AVE	0	5/12/2021	1 - CLEAR
ADELPHI UNIVERSITY PF2	SOUTH AVE	0	12/3/2021	1 - CLEAR
ADELPHI UNIVERSITY PF3	SOUTH AVE	0	9/22/2021	1 - CLEAR
ADELPHI UNIVERSITY PF 5	CAMBRIDGE AVE	1	11/9/2021	1 - CLEAR
ADELPHI UNIVERSITY PF 5	CAMBRIDGE AVE	1	12/16/2021	1 - CLEAR
ADELPHI UNIVERSITY PF 6	CAMBRIDGE AVE	0	10/12/2021	9 - UNKNOWN
ADELPHI UNIVERSITY PF 7	CAMBRIDGE AVE	0	9/7/2021	1 - CLEAR

ADELPHI UNIVERSITY PF 7	SOUTH AVE	0	5/5/2021	3 - RAIN
BARNES LANE	ATLANTIC AVE	0	9/10/2021	1 - CLEAR
BARNES LANE	HILTON AVE	0	4/22/2021	2 - CLOUDY
BAYBERRY AVE	PRESCOTT STREET	0	8/10/2021	1 - CLEAR
BRIXTON ROAD	MERILLON AVE	0	2/7/2021	1 - CLEAR
BUTLER PLACE	STEWART AVE	2	9/7/2021	1 - CLEAR
CAMBRIDGE AVE	1ST STREET	0	11/16/2021	1 - CLEAR
CAMBRIDGE AVE	CHERRY VALLEY AVE	0	8/13/2021	1 - CLEAR
CAMBRIDGE AVE	CHERRY VALLEY AVE	0	2/18/2021	4 - SNOW
CAMBRIDGE AVE	NASSAU BLVD	1	11/23/2021	1 - CLEAR
CAMBRIDGE AVE	TERRACE AVE	0	8/29/2021	1 - CLEAR
CATHEDRAL AVE	1ST STREET	3	7/17/2021	2 - CLOUDY
CATHEDRAL AVE	1ST STREET	0	12/28/2021	1 - CLEAR
CATHEDRAL AVE	1ST STREET	0	2/7/2021	4 - SNOW
CATHEDRAL AVE	1ST STREET	0	5/9/2021	1 - CLEAR
CATHEDRAL AVE	2ND STREET	0	10/1/2021	1 - CLEAR
CATHEDRAL AVE	2ND STREET	2	10/11/2021	1 - CLEAR
CATHEDRAL AVE	2ND STREET	0	1/13/2021	1 - CLEAR
CATHEDRAL AVE	3RD STREET	1	12/6/2021	2 - CLOUDY
CATHEDRAL AVE	3RD STREET	3	2/16/2021	1 - CLEAR
CATHEDRAL AVE	4TH STREET	0	2/4/2021	1 - CLEAR
CATHEDRAL AVE	4TH STREET	0	3/5/2021	1 - CLEAR
CATHEDRAL AVE	4TH STREET	2	4/9/2021	1 - CLEAR
CATHEDRAL AVE	4TH STREET	1	5/2/2021	1 - CLEAR
CATHEDRAL AVE	4TH STREET	1	7/2/2021	2 - CLOUDY
CATHEDRAL AVE	4TH STREET	0	7/24/2021	1 - CLEAR
CATHEDRAL AVE	4TH STREET	0	9/27/2021	1 - CLEAR
CATHEDRAL AVE	4TH STREET	0	7/31/2021	1 - CLEAR
CATHEDRAL AVE	4TH STREET	2	10/14/2021	1 - CLEAR
CATHEDRAL AVE	4TH STREET	0	11/15/2021	2 - CLOUDY
CATHEDRAL AVE	4TH STREET	2	11/24/2021	1 - CLEAR
CATHEDRAL AVE	4TH STREET	0	1/13/2021	1 - CLEAR
CATHEDRAL AVE	4TH STREET	0	2/7/2021	4 - SNOW
CATHEDRAL AVE	4TH STREET	1	2/27/2021	2 - CLOUDY
CATHEDRAL AVE	6TH STREET	0	7/30/2021	1 - CLEAR
CATHEDRAL AVE	6TH STREET	0	9/15/2021	1 - CLEAR
CATHEDRAL AVE	6TH STREET	0	12/2/2021	1 - CLEAR
CATHEDRAL AVE	7TH STREET	0	9/18/2021	1 - CLEAR
CATHEDRAL AVE	ATLANTIC AVE	1	11/30/2021	2 - CLOUDY
CATHEDRAL AVE	CATHEDRAL PL	0	11/27/2021	2 - CLOUDY
CATHEDRAL AVE	CHERRY VALLEY AVE	0	1/15/2021	2 - CLOUDY

CATHEDRAL AVE	CHERRY VALLEY AVE	0	6/8/2021	1 - CLEAR
CATHEDRAL AVE	CHERRY VALLEY AVE	0	10/8/2021	1 - CLEAR
CATHEDRAL AVE	CHERRY VALLEY AVE	1	3/2/2021	1 - CLEAR
CHERRY VALLEY AVE	6TH STREET	0	6/24/2021	1 - CLEAR
CHERRY VALLEY AVE	6TH STREET	0	1/31/2021	4 - SNOW
CHERRY VALLEY AVE	6TH STREET	1	10/18/2021	1 - CLEAR
CHERRY VALLEY AVE	6TH STREET	0	10/13/2021	2 - CLOUDY
CHERRY VALLEY AVE	6TH STREET	0	12/10/2021	2 - CLOUDY
CHERRY VALLEY AVE	6TH STREET	0	12/10/2021	1 - CLEAR
CHERRY VALLEY AVE	6TH STREET	0	12/16/2021	2 - CLOUDY
CHERRY VALLEY AVE	6TH STREET	0	12/24/2021	1 - CLEAR
CHERRY VALLEY AVE	6TH STREET	0	4/10/2021	1 - CLEAR
CHERRY VALLEY AVE	6TH STREET	0	9/28/2021	2 - CLOUDY
CHERRY VALLEY AVE	6TH STREET	0	5/24/2021	1 - CLEAR
CHERRY VALLEY AVE	6TH STREET	0	6/15/2021	1 - CLEAR
CHERRY VALLEY AVE	6TH STREET	0	7/9/2021	1 - CLEAR
CHERRY VALLEY AVE	6TH STREET	1	1/22/2021	1 - CLEAR
CHERRY VALLEY AVE	6TH STREET	0	2/10/2021	2 - CLOUDY
CHERRY VALLEY AVE	6TH STREET	0	4/1/2021	2 - CLOUDY
CHERRY VALLEY AVE	9TH STREET	0	4/2/2021	1 - CLEAR
CHERRY VALLEY AVE	9TH STREET	0	9/8/2021	1 - CLEAR
CHERRY VALLEY AVE	10TH STREET	1	11/12/2021	1 - CLEAR
CHERRY VALLEY AVE	10TH STREET	0	4/8/2021	1 - CLEAR
CHERRY VALLEY AVE	CATHEDRAL AVE	0	9/8/2021	1 - CLEAR
CHERRY VALLEY AVE	CATHEDRAL AVE	0	6/9/2021	2 - CLOUDY
CHERRY VALLEY AVE	OLD COUNTRY RD	1	5/14/2021	1 - CLEAR
CHERRY VALLEY AVE	SOUTH AVE	0	6/23/2021	1 - CLEAR
CHERRY VALLEY AVE	STEWART AVE	0	7/2/2021	3 - RAIN
CHERRY VALLEY AVE	STEWART AVE	0	9/11/2021	1 - CLEAR
CHERRY VALLEY AVE	STEWART AVE	0	5/27/2021	1 - CLEAR
CHERRY VALLEY AVE	STEWART AVE	0	7/6/2021	2 - CLOUDY
CHERRY VALLEY AVE	STEWART AVE	0	7/28/2021	2 - CLOUDY
CHERRY VALLEY AVE	STEWART AVE	0	10/6/2021	1 - CLEAR
CHERRY VALLEY AVE	STEWART AVE	0	10/12/2021	1 - CLEAR
CHERRY VALLEY AVE	STEWART AVE	0	11/17/2021	2 - CLOUDY
CHERRY VALLEY AVE	STEWART AVE	0	11/24/2021	1 - CLEAR
CHERRY VALLEY AVE	STEWART AVE	0	12/17/2021	1 - CLEAR
CHERRY VALLEY AVE	STEWART AVE	0	12/17/2021	1 - CLEAR
CHERRY VALLEY AVE	STEWART AVE	0	3/6/2021	1 - CLEAR
CHERRY VALLEY AVE	STEWART AVE	0	11/24/2021	1 - CLEAR
CHERRY VALLEY AVE	STEWART AVE	0	12/8/2021	2 - CLOUDY

CHERRY VALLEY AVE	STEWART AVE	0	5/5/2021	2 - CLOUDY
CHERRY VALLEY AVE	STEWART AVE	1	12/3/2021	1 - CLEAR
CHERRY VALLEY AVE	STEWART AVE	0	2/20/2021	1 - CLEAR
CHERRY VALLEY AVE	STEWART AVE	1	7/18/2021	1 - CLEAR
CHERRY VALLEY COUNTRY CLUB	ROCKAWAY AVE	0	10/15/2021	1 - CLEAR
CHESTNUT STREET	ST JAMES ST SOUTH	0	3/30/2021	1 - CLEAR
CHESTNUT STREET	ST JAMES ST SOUTH	0	9/7/2021	1 - CLEAR
CHESTNUT STREET	ST JAMES ST SOUTH	2	10/11/2021	1 - CLEAR
CHESTNUT STREET	ST JAMES ST SOUTH	0	11/10/2021	1 - CLEAR
CHESTNUT STREET	ST JAMES ST SOUTH	0	11/22/2021	2 - CLOUDY
CHESTNUT STREET	ST JAMES ST SOUTH	0	12/10/2021	2 - CLOUDY
CLINCH AVE	STRATFORD AVE	0	10/18/2021	1 - CLEAR
CLINTON RD	AVALON ROAD	0	8/6/2021	1 - CLEAR
CLINTON RD	BROOK ST	1	3/20/2021	2 - CLOUDY
CLINTON RD	BROOK ST	1	4/3/2021	1 - CLEAR
CLINTON RD	BROOK ST	0	11/5/2021	1 - CLEAR
CLINTON RD	BROOK ST	1	11/9/2021	1 - CLEAR
CLINTON RD	BROOK ST	0	12/3/2021	1 - CLEAR
CLINTON RD	CHESTNUT ST	1	4/9/2021	1 - CLEAR
CLINTON RD	CHESTNUT ST	1	5/3/2021	1 - CLEAR
CLINTON RD	CHESTNUT ST	0	9/13/2021	2 - CLOUDY
CLINTON RD	CHESTNUT ST	0	11/14/2021	1 - CLEAR
CLINTON RD	COMMERCIAL AVE	0	2/17/2021	2 - CLOUDY
CLINTON RD	COMMERCIAL AVE	0	5/27/2021	1 - CLEAR
CLINTON RD	COMMERCIAL AVE	2	7/23/2021	2 - CLOUDY
CLINTON RD	COMMERCIAL AVE	0	3/4/2021	1 - CLEAR
CLINTON RD	COMMERCIAL AVE	0	6/1/2021	2 - CLOUDY
CLINTON RD	COMMERCIAL AVE	2	11/6/2021	1 - CLEAR
CLINTON RD	COMMERCIAL AVE	2	11/11/2021	1 - CLEAR
CLINTON RD	COMMERCIAL AVE	0	12/4/2021	1 - CLEAR
CLINTON RD	COMMERCIAL AVE	0	12/22/2021	2 - CLOUDY
CLINTON RD	FLOWER RD	0	7/7/2021	2 - CLOUDY
CLINTON RD	FLOWER RD	0	11/18/2021	2 - CLOUDY
CLINTON RD	GARDEN ST	1	1/24/2021	2 - CLOUDY
CLINTON RD	GARDEN ST	3	6/24/2021	2 - CLOUDY
CLINTON RD	GARDEN STREET	0	3/15/2021	1 - CLEAR
CLINTON RD	HUNTINGTON RD	0	4/8/2021	2 - CLOUDY
CLINTON RD	HUNTINGTON RD	0	8/13/2021	2 - CLOUDY
CLINTON RD	HUNTINGTON RD	1	12/20/2021	2 - CLOUDY
CLINTON RD	HUNTINGTON RD	0	12/21/2021	2 - CLOUDY
CLINTON RD	KINGSBURY RD	0	2/9/2021	2 - CLOUDY

CLINTON RD	KINGSBURY RD	0	3/2/2021	1 - CLEAR
CLINTON RD	KINGSBURY RD	0	11/18/2021	2 - CLOUDY
CLINTON RD	KINGSBURY RD	1	12/17/2021	1 - CLEAR
CLINTON RD	KINGSBURY RD	0	12/14/2021	1 - CLEAR
CLINTON RD	LOCUST ST	1	9/2/2021	1 - CLEAR
CLINTON RD	LOCUST ST	0	10/1/2021	1 - CLEAR
CLINTON RD	MEADOW ST	1	1/17/2021	2 - CLOUDY
CLINTON RD	MEADOW ST	0	5/7/2021	2 - CLOUDY
CLINTON RD	MEADOW ST	0	11/20/2021	1 - CLEAR
CLINTON RD	MEADOW ST	0	6/14/2021	3 - RAIN
CLINTON RD	MEADOW ST	0	6/30/2021	2 - CLOUDY
CLINTON RD	MEADOW ST	0	7/4/2021	1 - CLEAR
CLINTON RD	MEADOW ST	0	8/21/2021	2 - CLOUDY
CLINTON RD	MEADOW ST	0	11/16/2021	1 - CLEAR
CLINTON RD	MEADOW ST	0	12/21/2021	1 - CLEAR
CLINTON RD	MEADOW ST	0	2/2/2021	4 - SNOW
CLINTON RD	MEADOW ST	1	7/14/2021	1 - CLEAR
CLINTON RD	MEADOW ST	0	8/6/2021	1 - CLEAR
CLINTON RD	MEADOW ST	2	8/27/2021	1 - CLEAR
CLINTON RD	MEADOW ST	0	10/1/2021	1 - CLEAR
CLINTON RD	MEADOW ST	0	10/2/2021	1 - CLEAR
CLINTON RD	MEADOW ST	0	11/29/2021	1 - CLEAR
CLINTON RD	MEADOW ST	0	12/2/2021	2 - CLOUDY
CLINTON RD	MEADOW ST	2	12/15/2021	1 - CLEAR
CLINTON RD	MEADOW STREET	0	1/30/2021	1 - CLEAR
CLINTON RD	OLD COUNTRY RD	0	5/20/2021	1 - CLEAR
CLINTON RD	OLD COUNTRY RD	0	9/18/2021	1 - CLEAR
CLINTON RD	OLD COUNTRY RD	0	7/25/2021	1 - CLEAR
CLINTON RD	OLD COUNTRY RD	3	8/25/2021	1 - CLEAR
CLINTON RD	OSBORNE RD	0	10/29/2021	2 - CLOUDY
CLINTON RD	OSBORNE RD	0	3/1/2021	2 - CLOUDY
CLINTON RD	OSBORNE RD	2	5/25/2021	1 - CLEAR
CLINTON RD	OSBORNE RD	0	5/20/2021	1 - CLEAR
CLINTON RD	OSBORNE RD	0	6/19/2021	1 - CLEAR
CLINTON RD	OSBORNE RD	0	9/20/2021	1 - CLEAR
CLINTON RD	OSBORNE RD	0	7/12/2021	1 - CLEAR
CLINTON RD	OSBORNE RD	0	9/22/2021	2 - CLOUDY
CLINTON RD	OSBORNE RD	0	12/13/2021	2 - CLOUDY
CLINTON RD	PELL TERRACE	0	5/27/2021	2 - CLOUDY
CLINTON RD	PELL TERRACE	2	2/5/2021	1 - CLEAR
CLINTON RD	PELL TERRACE	0	4/27/2021	2 - CLOUDY

CLINTON RD	PELL TERRACE	0	12/18/2021	2 - CLOUDY
CLINTON RD	ST JAMES ST N	0	1/7/2021	1 - CLEAR
CLINTON RD	ST JAMES ST N	0	3/8/2021	2 - CLOUDY
CLINTON RD	ST JAMES ST N	0	3/10/2021	1 - CLEAR
CLINTON RD	ST JAMES ST N	0	7/16/2021	2 - CLOUDY
CLINTON RD	ST JAMES ST N	0	10/22/2021	2 - CLOUDY
CLINTON RD	ST JAMES ST N	3	10/30/2021	3 - RAIN
CLINTON RD	ST JAMES ST N	0	11/21/2021	1 - CLEAR
CLINTON RD	ST JAMES ST N	0	12/17/2021	1 - CLEAR
CLINTON RD	ST JAMES ST N	0	7/23/2021	2 - CLOUDY
CLINTON RD	ST JAMES ST N	1	12/20/2021	1 - CLEAR
CLINTON RD	ST JAMES ST N	0	12/14/2021	1 - CLEAR
CLINTON RD	ST JAMES ST SO	0	6/15/2021	2 - CLOUDY
CLINTON RD	ST JAMES ST SO	0	3/25/2021	1 - CLEAR
CLINTON RD	ST JAMES ST SO	0	4/16/2021	3 - RAIN
CLINTON RD	ST JAMES ST SO	0	12/1/2021	1 - CLEAR
CLINTON RD	STEWART AVE	0	8/12/2021	1 - CLEAR
CLINTON RD	STEWART AVE	0	1/30/2021	2 - CLOUDY
CLINTON RD	STEWART AVE	0	3/29/2021	1 - CLEAR
CLINTON RD	STEWART AVE	1	5/21/2021	1 - CLEAR
CLINTON RD	STEWART AVE	1	6/19/2021	3 - RAIN
CLINTON RD	STEWART AVE	0	10/2/2021	1 - CLEAR
CLINTON RD	STEWART AVE	1	10/4/2021	1 - CLEAR
CLINTON RD	STEWART AVE	0	7/22/2021	2 - CLOUDY
CLINTON RD	STEWART AVE	2	5/16/2021	2 - CLOUDY
CLINTON RD	STEWART AVE	0	8/19/2021	1 - CLEAR
CLINTON RD	STEWART AVE	0	9/10/2021	2 - CLOUDY
CLINTON RD	STEWART AVE	0	2/8/2021	1 - CLEAR
CLINTON RD	STEWART AVE	0	12/13/2021	1 - CLEAR
CLINTON RD	STEWART AVE	0	12/13/2021	1 - CLEAR
CLINTON RD	WYATT RD	1	10/31/2021	2 - CLOUDY
CLINTON RD	WYATT RD	1	11/1/2021	1 - CLEAR
COMMERCIAL AVE	CLINTON RD	1	2/11/2021	1 - CLEAR
COMMERCIAL AVE	CLINTON RD	0	3/3/2021	2 - CLOUDY
COMMERCIAL AVE	OAK ST	0	12/28/2021	2 - CLOUDY
COMMUNITY PARK PF	CAMBRIDGE AVE	0	6/13/2021	2 - CLOUDY
COUNTY SEAT DRIVE	COURT HOUSE DR	0	10/1/2021	2 - CLOUDY
COUNTY SEAT DRIVE	COURT HOUSE DR	0	10/7/2021	2 - CLOUDY
COUNTY SEAT DRIVE	SUPREME COURT DR	0	11/29/2021	1 - CLEAR
DRIVEWAY	SOUTH AVE	0	9/13/2021	1 - CLEAR
EDGEMERE RD	CAMBRIDGE RD	1	8/31/2021	1 - CLEAR

EDGEMERE RD	CLINCH AVE	0	10/31/2021	1 - CLEAR
EDGEMERE RD	CLINCH AVE	0	6/13/2021	1 - CLEAR
EDGEMERE RD	HARVARD ST	0	2/3/2021	2 - CLOUDY
FRANKLIN AVE	2ND STREET	1	7/27/2021	1 - CLEAR
FRANKLIN AVE	2ND STREET	0	6/12/2021	1 - CLEAR
FRANKLIN AVE	2ND STREET	0	6/22/2021	3 - RAIN
FRANKLIN AVE	5TH STREET	0	6/29/2021	2 - CLOUDY
FRANKLIN AVE	5TH STREET	0	4/5/2021	1 - CLEAR
FRANKLIN AVE	6TH STREET	0	8/19/2021	1 - CLEAR
FRANKLIN AVE	6TH STREET	1	6/11/2021	1 - CLEAR
FRANKLIN AVE	6TH STREET	0	8/2/2021	1 - CLEAR
FRANKLIN AVE	6TH STREET	0	11/11/2021	1 - CLEAR
FRANKLIN AVE	6TH STREET	4	6/16/2021	1 - CLEAR
FRANKLIN AVE	6TH STREET	0	8/27/2021	1 - CLEAR
FRANKLIN AVE	6TH STREET	0	6/9/2021	1 - CLEAR
FRANKLIN AVE	6TH STREET	1	5/10/2021	2 - CLOUDY
FRANKLIN AVE	7TH STREET	0	6/25/2021	2 - CLOUDY
FRANKLIN AVE	7TH STREET	0	5/7/2021	1 - CLEAR
FRANKLIN AVE	7TH STREET	0	12/24/2021	2 - CLOUDY
FRANKLIN AVE	7TH STREET	0	9/14/2021	2 - CLOUDY
FRANKLIN AVE	7TH STREET	0	3/26/2021	2 - CLOUDY
FRANKLIN AVE	7TH STREET	0	3/2/2021	1 - CLEAR
FRANKLIN AVE	7TH STREET	2	9/4/2021	1 - CLEAR
FRANKLIN AVE	7TH STREET	0	10/30/2021	2 - CLOUDY
FRANKLIN AVE	9TH STREET	0	11/17/2021	2 - CLOUDY
FRANKLIN AVE	9TH STREET	0	1/19/2021	1 - CLEAR
FRANKLIN AVE	9TH STREET	0	9/9/2021	1 - CLEAR
FRANKLIN AVE	9TH STREET	0	2/14/2021	1 - CLEAR
FRANKLIN AVE	9TH STREET	0	4/1/2021	1 - CLEAR
FRANKLIN AVE	9TH STREET	0	12/28/2021	1 - CLEAR
FRANKLIN AVE	10TH STREET	0	7/7/2021	1 - CLEAR
FRANKLIN AVE	10TH STREET	0	5/13/2021	1 - CLEAR
FRANKLIN AVE	10TH STREET	2	7/5/2021	1 - CLEAR
FRANKLIN AVE	10TH STREET	2	7/15/2021	1 - CLEAR
FRANKLIN AVE	11TH STREET	0	10/29/2021	2 - CLOUDY
FRANKLIN AVE	11TH STREET	0	7/7/2021	1 - CLEAR
FRANKLIN AVE	11TH STREET	0	8/24/2021	1 - CLEAR
FRANKLIN AVE	11TH STREET	0	7/8/2021	2 - CLOUDY
FRANKLIN AVE	11TH STREET	0	7/21/2021	1 - CLEAR
FRANKLIN AVE	11TH STREET	1	8/28/2021	1 - CLEAR
FRANKLIN AVE	11TH STREET	0	10/12/2021	1 - CLEAR

FRANKLIN AVE	11TH STREET	0	12/9/2021	2 - CLOUDY
FRANKLIN AVE	11TH STREET	3	12/13/2021	1 - CLEAR
FRANKLIN AVE	11TH STREET	0	12/21/2021	2 - CLOUDY
FRANKLIN AVE	11TH STREET	2	6/1/2021	1 - CLEAR
FRANKLIN AVE	11TH STREET	0	7/2/2021	1 - CLEAR
FRANKLIN AVE	11TH STREET	0	12/22/2021	2 - CLOUDY
FRANKLIN AVE	12TH STREET	0	9/10/2021	1 - CLEAR
FRANKLIN AVE	12TH STREET	1	10/15/2021	1 - CLEAR
FRANKLIN AVE	12TH STREET	1	8/9/2021	2 - CLOUDY
FRANKLIN AVE	13TH STREET	1	9/13/2021	1 - CLEAR
FRANKLIN AVE	14TH STREET	0	3/24/2021	1 - CLEAR
FRANKLIN AVE	14TH STREET	0	11/18/2021	1 - CLEAR
FRANKLIN AVE	14TH STREET	0	7/23/2021	2 - CLOUDY
FRANKLIN AVE	14TH STREET	2	10/14/2021	1 - CLEAR
FRANKLIN AVE	14TH STREET	0	4/6/2021	1 - CLEAR
FRANKLIN AVE	15TH STREET	2	12/15/2021	2 - CLOUDY
FRANKLIN AVE	15TH STREET	1	6/17/2021	1 - CLEAR
FRANKLIN AVE	15TH STREET	0	9/15/2021	1 - CLEAR
FRANKLIN AVE	15TH STREET	0	7/7/2021	1 - CLEAR
FRANKLIN AVE	CHESTNUT ST	1	5/21/2021	1 - CLEAR
FRANKLIN AVE	CHESTNUT ST	1	1/14/2021	2 - CLOUDY
FRANKLIN AVE	CHESTNUT ST	0	6/22/2021	2 - CLOUDY
FRANKLIN AVE	CHESTNUT ST	1	5/7/2021	2 - CLOUDY
FRANKLIN AVE	CHESTNUT ST	0	9/15/2021	1 - CLEAR
FRANKLIN AVE	CHESTNUT ST	0	10/12/2021	1 - CLEAR
FRANKLIN AVE	GCPF-7S	0	7/7/2021	1 - CLEAR
FRANKLIN AVE	MAIN STREET	1	3/2/2021	1 - CLEAR
FRANKLIN AVE	MEADOW ROAD	0	9/4/2021	4 - SNOW
FRANKLIN AVE	OLD COUNTRY RD	1	12/2/2021	2 - CLOUDY
FRANKLIN AVE	OLD COUNTRY RD	1	1/20/2021	4 - SNOW
FRANKLIN AVE	OLD COUNTRY RD	0	9/19/2021	2 - CLOUDY
FRANKLIN AVE	OLD COUNTRY RD	0	10/23/2021	2 - CLOUDY
FRANKLIN AVE	OLD COUNTRY RD	0	6/17/2021	1 - CLEAR
FRANKLIN AVE	OLD COUNTRY RD.	1	1/23/2021	2 - CLOUDY
FRANKLIN AVE	STEWART AVE	0	3/30/2021	1 - CLEAR
FRANKLIN AVE	STEWART AVE	0	6/7/2021	3 - RAIN
FRANKLIN AVE	STEWART AVE	0	5/16/2021	1 - CLEAR
FRANKLIN AVE	STEWART AVE	0	10/3/2021	2 - CLOUDY
FRANKLIN AVE	STEWART AVE	0	12/29/2021	2 - CLOUDY
FRANKLIN AVE	STEWART AVE	0	12/30/2021	2 - CLOUDY
FRANKLIN AVE	STEWART AVE	2	5/3/2021	2 - CLOUDY

FRANKLIN AVE	STEWART AVE	1	6/15/2021	1 - CLEAR
FRANKLIN AVE	STEWART AVE	0	10/6/2021	2 - CLOUDY
FRANKLIN AVE	STEWART AVE	0	11/1/2021	2 - CLOUDY
FRANKLIN AVE	STEWART AVE	0	11/27/2021	1 - CLEAR
FRANKLIN AVE	STEWART AVE	0	4/2/2021	1 - CLEAR
FRANKLIN AVE	STEWART AVE	0	7/26/2021	2 - CLOUDY
FRANKLIN AVE	STEWART AVE	2	12/9/2021	1 - CLEAR
FRANKLIN AVE	STEWART AVE	0	2/19/2021	1 - CLEAR
STRATFORD AVE	KILBURN ROAD	0	5/24/2021	1 - CLEAR
GARDEN CITY HOTEL PARKING LOT	7TH STREET	0	9/26/2021	1 - CLEAR
GARDEN CITY PF 2S	HILTON AVE	0	9/18/2021	1 - CLEAR
GARDEN CITY PF 5	5TH STREET	0	6/3/2021	3 - RAIN
GARDEN CITY PF 5	5TH STREET	0	10/28/2021	2 - CLOUDY
GARDEN CITY PF 5	6TH STREET	0	4/24/2021	1 - CLEAR
GARDEN CITY PF 6	6TH STREET	0	12/13/2021	1 - CLEAR
GARDEN CITY PF 6E	FRANKLIN AVE	0	6/2/2021	1 - CLEAR
GARDEN CITY PF 6E	FRANKLIN AVE	0	10/22/2021	2 - CLOUDY
GARDEN CITY PF 6E	7TH STREET	0	2/3/2021	2 - CLOUDY
GARDEN CITY PF 6E	7TH STREET	1	11/8/2021	1 - CLEAR
GARDEN CITY PF 6S	7TH STREET	0	12/21/2021	2 - CLOUDY
GARDEN CITY PF 7E	STEWART AVE	0	5/21/2021	1 - CLEAR
GARDEN CITY PF 7N	FRANKLIN AVE	0	1/7/2021	1 - CLEAR
GARDEN CITY PF 7N	7TH STREET	0	7/27/2021	1 - CLEAR
GARDEN CITY PF 7N	STEWART AVE	0	3/20/2021	2 - CLOUDY
GARDEN CITY PF 7N	STEWART AVE	0	5/22/2021	1 - CLEAR
GARDEN CITY PF 7N	STEWART AVE	0	9/25/2021	1 - CLEAR
GARDEN CITY PF 7N	STEWART AVE	0	7/8/2021	1 - CLEAR
GARDEN CITY PF 7N	STEWART AVE	0	7/30/2021	1 - CLEAR
GARDEN CITY PF 7N	STEWART AVE	0	9/30/2021	1 - CLEAR
GARDEN CITY PF 7N	STEWART AVE	0	12/30/2021	1 - CLEAR
GARDEN CITY PF 7N	STEWART AVE	0	12/17/2021	2 - CLOUDY
GARDEN CITY PF 7S	7TH STREET	0	3/8/2021	1 - CLEAR
GARDEN CITY PF 7S	7TH STREET	0	8/5/2021	1 - CLEAR
GARDEN CITY PF 7S	7TH STREET	0	11/3/2021	2 - CLOUDY
GARDEN CITY PF 7S	7TH STREET	0	11/19/2021	1 - CLEAR
GARDEN CITY PF 7S	7TH STREET	0	12/10/2021	2 - CLOUDY
GARDEN CITY PF 7S	7TH STREET	0	12/27/2021	2 - CLOUDY
GARDEN CITY PF 7S	7TH STREET	0	10/16/2021	3 - RAIN
GARDEN CITY PF 7S	7TH STREET	0	10/18/2021	1 - CLEAR
GARDEN CITY PF 7S	FRANKLIN AVE	0	1/15/2021	1 - CLEAR
GARDEN CITY PF 7S	FRANKLIN AVE	0	10/14/2021	1 - CLEAR

GARDEN CITY PF 7S	FRANKLIN AVE	0	10/16/2021	2 - CLOUDY
GARDEN CITY PF 7S	FRANKLIN AVE	0	4/12/2021	2 - CLOUDY
GARDEN CITY PF 7S	FRANKLIN AVE	0	6/7/2021	1 - CLEAR
GARDEN CITY PF 7S	FRANKLIN AVE	0	6/4/2021	1 - CLEAR
GARDEN CITY PF 7S	FRANKLIN AVE	0	10/9/2021	1 - CLEAR
GARDEN CITY PF 7S	FRANKLIN AVE	0	9/25/2021	1 - CLEAR
GARDEN CITY PF 7S	FRANKLIN AVE	0	9/3/2021	2 - CLOUDY
GARDEN CITY PF 7S	FRANKLIN AVE	0	9/29/2021	1 - CLEAR
GARDEN CITY PF 7S	HILTON AVE	0	7/17/2021	1 - CLEAR
GARDEN CITY PF 8	9TH STREET	0	1/4/2021	1 - CLEAR
GARDEN CITY PF 8	9TH STREET	0	6/7/2021	1 - CLEAR
GARDEN CITY PF 8	STEWART AVE	0	3/15/2021	1 - CLEAR
GARDEN CITY PF 8	STEWART AVE	0	5/24/2021	1 - CLEAR
GARDEN CITY PF 8	STEWART AVE	0	8/29/2021	2 - CLOUDY
GARDEN CITY PF 8	STEWART AVE	0	1/22/2021	2 - CLOUDY
GARDEN CITY PF 8	10TH STREET	0	7/25/2021	2 - CLOUDY
GARDEN CITY PF 9E	11TH STREET	0	5/23/2021	1 - CLEAR
GARDEN CITY PF 9E	11TH STREET	0	12/17/2021	1 - CLEAR
GARDEN CITY PF 9E	FRANKLIN AVE	0	5/19/2021	1 - CLEAR
GARDEN CITY PF 9E	FRANKLIN AVE	0	11/23/2021	1 - CLEAR
GARDEN CITY PF 9E	FRANKLIN AVE	0	11/26/2021	2 - CLOUDY
GARDEN CITY PF 9W	FRANKLIN AVE	0	10/22/2021	1 - CLEAR
GARDEN CITY PF 9W	FRANKLIN AVE	0	2/5/2021	2 - CLOUDY
GARDEN CITY PF 10	12TH STREET	0	6/9/2021	1 - CLEAR
GARDEN CITY PF 11	12TH STREET	0	1/13/2021	2 - CLOUDY
GARDEN CITY PF 11	12TH STREET	0	6/4/2021	2 - CLOUDY
GARDEN CITY PF 11	12TH STREET	0	7/2/2021	3 - RAIN
GARDEN CITY PF 11	14TH STREET	2	9/13/2021	1 - CLEAR
GARDEN CITY PF 11	14TH STREET	0	3/31/2021	1 - CLEAR
GARDEN CITY PF 11	14TH STREET	0	9/24/2021	1 - CLEAR
GARDEN CITY PF 11	GOLF CLUB LANE	0	1/4/2021	1 - CLEAR
GARDEN CITY PF 11	GOLF CLUB LANE	0	1/13/2021	2 - CLOUDY
GARDEN ICTY PF 12	FRANKLIN AVE	1	6/13/2021	2 - CLOUDY
GARDEN CITY PLAZA	RING RD W	0	2/10/2021	1 - CLEAR
GARDEN STREET	MAGNOLIA AVE	0	5/20/2021	1 - CLEAR
GARFIELD STREET	STEWART AVE	0	7/24/2021	1 - CLEAR
GC COMMUNITY PARK PF	CAMBRIDGE AVE	0	8/31/2021	2 - CLOUDY
GREENRIDGE AVE	HATHAWAY DR	0	4/23/2021	1 - CLEAR
HAMILTON PL	FRANKLIN AVE	0	6/20/2021	1 - CLEAR
HAMILTON PL	HILTON AVE	0	12/12/2021	1 - CLEAR
HAMPTON RD	MERILLON AVE	0	5/27/2021	1 - CLEAR

MAXWELL RD	MULBERRY AVE	0	10/6/2021	2 - CLOUDY
MARINE CORPS BASE PARKING LOT	STEWART AVE	0	10/17/2021	1 - CLEAR
MARINE CORPS BASE PARKING LOT	STEWART AVE	0	9/1/2021	2 - CLOUDY
MAIN ST	MEADOW ST	0	7/8/2021	3 - RAIN
MAIN ST	FRANKLIN AVE	1	1/17/2021	2 - CLOUDY
MAIN AVE	TANNERS POND ROAD	0	7/25/2021	1 - CLEAR
MAIN AVE	SACKVILLE RD	1	4/1/2021	1 - CLEAR
MAIN AVE	NASSAU BLVD	0	10/1/2021	1 - CLEAR
MAGNOLIA AVE	GARDEN ST	0	7/20/2021	1 - CLEAR
MAGNOLIA AVE	GARDEN ST	0	4/28/2021	1 - CLEAR
LINCOLN ST	STRATFORD AVE	1	5/19/2021	1 - CLEAR
LEFFERTS RD	BAYBERRY AVE	0	11/23/2021	1 - CLEAR
KINGSBURY RD	WETHERILL RD	0	11/23/2021	1 - CLEAR
KILBURN RD	SOUTH AVE	0	3/3/2021	1 - CLEAR
KENSINGTON RD	STRATFORD AVE	0	11/21/2021	1 - CLEAR
KENSINGTON RD	STEWART AVE	0	6/22/2021	3 - RAIN
HUNTINGTON RD	WESTBURY RD	0	9/23/2021	1 - CLEAR
HUNTINGTON RD	CLINTON RD	0	12/10/2021	2 - CLOUDY
HILTON AVE	STEWART AVE	0	12/7/2021	1 - CLEAR
HILTON AVE	STEWART AVE	1	7/15/2021	1 - CLEAR
HILTON AVE	STEWART AVE	0	5/17/2021	2 - CLOUDY
HILTON AVE	11TH STREET	1	10/11/2021	1 - CLEAR
HILTON AVE	9TH STREET	0	7/3/2021	1 - CLEAR
HILTON AVE	9TH STREET	1	9/9/2021	2 - CLOUDY
HILTON AVE	7TH STREET	0	6/3/2021	1 - CLEAR
HILTON AVE	7TH STREET	0	7/28/2021	1 - CLEAR
HILTON AVE	6TH STREET	0	5/21/2021	1 - CLEAR
HILTON AVE	5TH STREET	1	10/25/2021	2 - CLOUDY
HILTON AVE	5TH STREET	2	8/28/2021	1 - CLEAR
HILTON AVE	4TH STREET	0	1/20/2021	1 - CLEAR
HILTON AVE	4TH STREET	1	1/20/2021	4 - SNOW
HILTON AVE	4TH STREET	0	2/7/2021	4 - SNOW
HILTON AVE	3RD STREET	1	8/2/2021 10/4/2021	1 - CLEAR 2 - CLOUDY
HILTON AVE	3RD STREET	0	11/3/2021	1 - CLEAR
HERRICKS RD HERRICKS RD	ROCKAWAY AVE ROCKAWAY AVE	2	8/25/2021	1 - CLEAR
	ROCKAWAY AVE	1	12/23/2021	1 - CLEAR
HERRICKS RD	OLD COUNTRY ROD	0	11/8/2021	1 - CLEAR
HARVARD ST HERRICKS RD	NEW HYDE PARK RD	0	7/31/2021	1 - CLEAR
HAMPTON RD	STEWART AVE	1	3/3/2021	1 - CLEAR
	CTEVALADT AVE	4	2/2/2024	4 01540

MEADBROOK RD	MAIN AVE	0	5/13/2021	2 - CLOUDY
MEADOW ST	BOYLSTON ST	1	1/15/2021	2 - CLOUDY
MEADOW ST	FRANKLIN CT EAST	1	6/17/2021	1 - CLEAR
MEADOW ST	FRANKLIN CT WEST	0	12/27/2021	1 - CLEAR
MEADOW ST	MAIN ST	0	1/2/2021	1 - CLEAR
MEADOW ST	WASHINGTON AVE	0	7/27/2021	2 - CLOUDY
MERILLON AVE	BRIXTON RD	0	5/16/2021	1 - CLEAR
MERILLON AVE	KILBURN RD	0	1/21/2021	1 - CLEAR
MERILLON AVE	NASSAU BLVD	0	1/23/2021	1 - CLEAR
MERILLON AVE	NASSAU BLVD	0	3/30/2021	1 - CLEAR
MERILLON AVE	ROCKAWAY AVE	0	4/8/2021	1 - CLEAR
MERILLON AVE	NASSAU BLVD	0	6/18/2021	1 - CLEAR
MERILLON AVE	OXFORD BLVD	0	5/12/2021	1 - CLEAR
MERILLON AVE	EUSTON RD	1	12/20/2021	1 - CLEAR
MERRILON AVE	HAMPTON RD	0	8/30/2021	1 - CLEAR
MERRILON AVE	ROCKAWAY AVE	0	10/19/2021	1 - CLEAR
MERRILON AVE	MERILLON AVE	1	12/15/2021	3 - RAIN
MONROE ST	STEWART AVE	0	6/17/2021	1 - CLEAR
NASSAU BLVD	CAMBRIDGE AVE	0	3/17/2021	2 - CLOUDY
NASSAU BLVD	CAMBRIDGE AVE	1	9/2/2021	1 - CLEAR
NASSAU BLVD	MERILLION AVE	0	1/27/2021	1 - CLEAR
NASSAU BLVD	MERILLION AVE	0	10/23/2021	1 - CLEAR
NASSAU BLVD	MERILLON AVE	0	4/29/2021	1 - CLEAR
NASSAU BLVD	MERILLON AVE	0	6/9/2021	1 - CLEAR
NASSAU BLVD	MERILLON AVE	1	12/18/2021	3 - RAIN
NASSAU BLVD	MERILLON AVE	0	6/7/2021	1 - CLEAR
NASSAU BLVD	MERILLON RD	0	10/29/2021	1 - CLEAR
NASSAU BLVD	NASSAU BLVD	0	1/26/2021	3 - RAIN
NASSAU BLVD	NEWMARKET RD	1	9/20/2021	1 - CLEAR
NASSAU BLVD	SALISBURY AVE	2	2/3/2021	2 - CLOUDY
NASSAU BLVD	SALISBURY AVE	0	10/4/2021	2 - CLOUDY
NASSAU BLVD	SOMERSET AVE.	0	6/23/2021	1 - CLEAR
NASSAU BLVD	SOUTH AVE	0	5/26/2021	2 - CLOUDY
NASSAU BLVD	SOUTH AVE	0	6/20/2021	2 - CLOUDY
NASSAU BLVD	SOUTH AVE	0	12/17/2021	1 - CLEAR
NASSAU BLVD	STEWART AVE	0	12/17/2021	1 - CLEAR
NASSAU BLVD	STEWART AVE	0	3/11/2021	1 - CLEAR
NASSAU BLVD	STEWART AVE	0	8/3/2021	2 - CLOUDY
NASSAU BLVD	STEWART AVE	0	8/31/2021	2 - CLOUDY
NASSAU BLVD	STEWART AVE	0	7/24/2021	1 - CLEAR
NASSAU BLVD	STEWART AVE	1	2/18/2021	4 - SNOW

NASSAU BLVD	STEWART AVE	0	11/15/2021	1 - CLEAR
NASSAU BLVD	STEWART AVE	0	11/16/2021	1 - CLEAR
NASSAU BLVD	STEWART AVE	0	1/4/2021	1 - CLEAR
NASSAU BLVD	STEWART AVE	1	1/9/2021	1 - CLEAR
NASSAU BLVD	STEWART AVE	0	1/10/2021	1 - CLEAR
NASSAU BLVD	STEWART AVE	1	6/17/2021	1 - CLEAR
NASSAU BLVD	STEWART AVE.	2	7/27/2021	1 - CLEAR
NASSAU BLVD	STRATFORD AVE	0	6/18/2021	1 - CLEAR
NASSAU BLVD	STRATFORD AVE	1	7/4/2021	2 - CLOUDY
NASSAU BLVD	STRATFORD AVE	0	10/28/2021	1 - CLEAR
NASSAU BLVD	STRATFORD AVE	0	7/31/2021	1 - CLEAR
NASSAU COUNTY PARKING FIELD 1	OLD COUNTRY ROAD	0	11/22/2021	2 - CLOUDY
NASSAU COUNTY PARKING FIELD 3	COUNTY SEAT DR	0	1/8/2021	2 - CLOUDY
NASSAU COUNTY PARKING FIELD 6	COUNTY SEAT DR	0	6/21/2021	1 - CLEAR
NC PF 2	R/O 1490 FRANKLIN AVE	0	2/1/2021	4 - SNOW
NCPF8	COUNTY SEAT DR	0	10/25/2021	2 - CLOUDY
NEW HYDE PARK RD	5TH AVE	1	4/5/2021	1 - CLEAR
NEW HYDE PARK RD	5TH AVE	0	3/28/2021	2 - CLOUDY
NEW HYDE PARK RD	CHESTER AVE	1	11/9/2021	1 - CLEAR
NEW HYDE PARK RD	CLINCH AVE	0	4/27/2021	1 - CLEAR
NEW HYDE PARK RD	CLINCH AVE	4	7/15/2021	2 - CLOUDY
NEW HYDE PARK RD	DARTMOUTH ST.	0	5/25/2021	1 - CLEAR
NEW HYDE PARK RD	DARTMOUTH ST.	0	8/18/2021	2 - CLOUDY
NEW HYDE PARK RD	FAIRMOUNT BLVD	0	10/21/2021	1 - CLEAR
NEW HYDE PARK RD	MANOR RD	3	10/19/2021	1 - CLEAR
NEW HYDE PARK RD	NEW HYDE PARK RD	1	10/21/2021	1 - CLEAR
NEW HYDE PARK RD	PLATTSDALE RD	1	9/17/2021	2 - CLOUDY
NEW HYDE PARK RD	PLATTSDALE RD	1	8/31/2021	1 - CLEAR
NEW HYDE PARK RD	PLAZA RD	0	1/4/2021	1 - CLEAR
NEW HYDE PARK RD	PLAZA RD	0	3/30/2021	1 - CLEAR
NEW HYDE PARK RD	PRINCETON ST	0	9/24/2021	2 - CLOUDY
NEW HYDE PARK RD	SALIBURY AVE	1	4/1/2021	2 - CLOUDY
NEW HYDE PARK RD	SALISBURY AVE	0	2/5/2021	1 - CLEAR
NEW HYDE PARK RD	STEWART AVE	0	7/26/2021	1 - CLEAR
NEW HYDE PARK RD	STEWART AVE	0	8/14/2021	1 - CLEAR
NEW HYDE PARK RD	STEWART AVE	0	12/19/2021	1 - CLEAR
NEW HYDE PARK RD	STEWART AVE	2	1/14/2021	1 - CLEAR
NEW HYDE PARK RD	STEWART AVE	0	10/27/2021	2 - CLOUDY
NEW HYDE PARK RD	STRATFORD AVE	0	9/27/2021	1 - CLEAR
NEW HYDE PARK RD	STRATFORD AVE	0	10/16/2021	1 - CLEAR

NEW HYDE PARK RD	STRATFORD AVE	0	5/10/2021	2 - CLOUDY
NEW HYDE PARK RD	STRATFORD AVE	0	5/23/2021	1 - CLEAR
NEW HYDE PARK RD	STRATFORD AVE	0	2/18/2021	4 - SNOW
NEW HYDE PARK RD	STRATFORD AVE	0	4/13/2021	1 - CLEAR
NEW HYDE PARK RD	STRATFORD AVE	0	1/29/2021	1 - CLEAR
NEW HYDE PARK RD	VASSAR ST	1	8/4/2021	1 - CLEAR
NEW HYDE PARK RD	YALE ROAD	1	12/9/2021	1 - CLEAR
OLD COUNTRY RD	3RD AVE	0	9/10/2021	1 - CLEAR
OLD COUNTRY RD	3RD AVE	2	7/16/2021	2 - CLOUDY
OLD COUNTRY RD	3RD AVE	0	8/19/2021	2 - CLOUDY
OLD COUNTRY RD	4TH AVE	0	3/4/2021	1 - CLEAR
OLD COUNTRY RD	4TH AVE	0	8/9/2021	1 - CLEAR
OLD COUNTRY RD	5TH AVE	0	11/5/2021	1 - CLEAR
OLD COUNTRY RD	10TH AVE	0	3/5/2021	1 - CLEAR
OLD COUNTRY RD	10TH AVE	0	5/23/2021	1 - CLEAR
OLD COUNTRY RD	11TH AVE	1	5/14/2021	1 - CLEAR
OLD COUNTRY RD	CHERRY VALLEY AVE	0	8/5/2021	1 - CLEAR
OLD COUNTRY RD	CLINTON RD	0	12/21/2021	1 - CLEAR
OLD COUNTRY RD	CLINTON RD	0	2/7/2021	4 - SNOW
OLD COUNTRY RD	CLINTON RD	0	7/6/2021	1 - CLEAR
OLD COUNTRY RD	CLINTON RD	0	6/9/2021	1 - CLEAR
OLD COUNTRY RD	CLINTON RD	0	10/15/2021	1 - CLEAR
OLD COUNTRY RD	CLINTON RD	0	11/12/2021	2 - CLOUDY
OLD COUNTRY RD	CLINTON RD	0	10/9/2021	2 - CLOUDY
OLD COUNTRY RD	COUNTY SEAT DR	0	1/5/2021	2 - CLOUDY
OLD COUNTRY RD	COUNTY SEAT DR	0	10/19/2021	1 - CLEAR
OLD COUNTRY RD	COUNTY SEAT DRIVE	0	12/10/2021	1 - CLEAR
OLD COUNTRY RD	COUNTY SEAT DRIVE	1	9/3/2021	1 - CLEAR
OLD COUNTRY RD	FRANKLIN AVE	0	3/22/2021	9 - UNKNOWN
OLD COUNTRY RD	FRANKLIN AVE	0	6/3/2021	2 - CLOUDY
OLD COUNTRY RD	FRANKLIN AVE	0	7/23/2021	1 - CLEAR
OLD COUNTRY RD	FRANKLIN AVE	0	12/23/2021	2 - CLOUDY
OLD COUNTRY RD	FRANKLIN AVE	0	1/11/2021	1 - CLEAR
OLD COUNTRY RD	KELLUM PL	0	6/9/2021	1 - CLEAR
OLD COUNTRY RD	KELLUM PL	2	9/17/2021	2 - CLOUDY
OLD COUNTRY RD	LINDEN ST	0	9/13/2021	1 - CLEAR
OLD COUNTRY RD	MAPLE ST	1	5/1/2021	1 - CLEAR
OLD COUNTRY RD	MAXWELL RD	1	5/5/2021	3 - RAIN
OLD COUNTRY RD	MAXWELL RD	0	11/4/2021	2 - CLOUDY
OLD COUNTRY RD	ROCKAWAY AVE	0	7/24/2021	2 - CLOUDY
OLD COUNTRY RD	ROCKAWAY AVE	1	3/5/2021	1 - CLEAR

OLD COUNTRY RD	ROCKAWAY AVE	0	11/16/2021	1 - CLEAR
OLD COUNTRY RD	<b>ROCKAWAY AVE</b>	0	10/17/2021	1 - CLEAR
OLD COUNTRY RD	RUSSELL RD	2	3/19/2021	1 - CLEAR
OLD COUNTRY RD	RUSSELL RD	0	3/26/2021	1 - CLEAR
OLD COUNTRY RD	RUSSELL RD	1	10/4/2021	2 - CLOUDY
OLD COUNTRY RD	RUSSELL RD	1	7/2/2021	1 - CLEAR
OLD COUNTRY RD	RUSSELL RD	0	11/4/2021	1 - CLEAR
OLD COUNTRY RD	RUSSELL RD	0	11/10/2021	1 - CLEAR
OLD COUNTRY RD	RUSSELL ROAD	1	11/13/2021	3 - RAIN
OLD COUNTRY RD	RUSSELL ROAD	0	11/22/2021	1 - CLEAR
OLD COUNTRY RD	VIOLET AVE	0	7/6/2021	2 - CLOUDY
OLD COUNTRY RD	WASHINGTON AVE	1	6/23/2021	1 - CLEAR
OLD COUNTRY RD	WASHINGTON AVE	1	5/6/2021	1 - CLEAR
OLD COUNTRY RD	WASHINGTON AVE	5	5/22/2021	1 - CLEAR
OLD COUNTRY RD	WASHINGTON AVE	5	5/22/2021	1 - CLEAR
OLD COUNTRY RD	WASHINGTON AVE	2	6/20/2021	2 - CLOUDY
OLD COUNTRY RD	WASHINGTON AVE	0	9/1/2021	3 - RAIN
OLD COUNTRY RD	WASHINGTON AVE	0	2/20/2021	1 - CLEAR
OLD COUNTRY RD	WASHINGTON AVE	1	6/7/2021	2 - CLOUDY
OLD COUNTRY RD	WASHINGTON AVE	2	9/21/2021	1 - CLEAR
OLD COUNTRY RD	WASHINGTON AVE	0	11/26/2021	1 - CLEAR
OLD COUNTRY RD	WEST ST	0	9/28/2021	1 - CLEAR
OLD COUNTRY RD	WEST ST	0	5/11/2021	2 - CLOUDY
OLD COUNTRY RD	WEST ST	0	8/20/2021	2 - CLOUDY
OLD COUNTRY RD	WEST ST	0	12/14/2021	1 - CLEAR
OLD COUNTRY RD	WEST ST	0	9/30/2021	1 - CLEAR
OLD COUNTRY RD	WETHERILL RD	1	5/16/2021	2 - CLOUDY
OLD COUNTRY RD	WEYBRIDGE ROAD	0	6/3/2021	1 - CLEAR
OSBORNE RD	CLINTON RD	0	4/3/2021	1 - CLEAR
OXFORD BOULEVARD	MERILLON AVE	1	10/21/2021	1 - CLEAR
OXFORD BOULEVARD	NEWMARKET ROAD	0	8/15/2021	2 - CLOUDY
P/L OF 111 CHERRY VALLEY AVE	CHERRY VALLEY AVE	0	1/6/2021	1 - CLEAR
PARKING GARAGE ADELPHI UNIVERS	SOUTH AVE	0	9/13/2021	1 - CLEAR
PARKING LOT	RING ROAD WEST	2	7/9/2021	2 - CLOUDY
ARKING LOT E/S 300 GARDEN CIT	RING RD	0	2/4/2021	1 - CLEAR
PARKING LOT OF 300 GC PLAZA	RING RD	0	8/14/2021	2 - CLOUDY
PARKING LOT OF 501 STEWART AVE	CLINTON RD	0	2/4/2021	1 - CLEAR
PARKING LOT OF 605 STEWART AVE	STEWART AVE	0	12/16/2021	2 - CLOUDY
PARKING LOT OF 605 STEWART AVE	STEWART AVE	0	4/10/2021	1 - CLEAR

PELL TERRACE	IRIS LANE	0	2/2/2021	4 - SNOW
PELL TERRACE	CLINTON RD	0	5/12/2021	1 - CLEAR
PF FOR 1300 FRANKLIN AVE	14TH STREET	0	11/23/2021	1 - CLEAR
PRINCETON ST	MIDDLETON RD	0	8/20/2021	1 - CLEAR
PROSPECT AVE	BROOK ST	1	5/16/2021	2 - CLOUDY
PROSPECT AVE	POPLAR STREET	4	2/18/2021	5 - SLEET/HAIL/FRI RAIN
PROSPECT AVE	ST JAMES ST SO	0	11/16/2021	1 - CLEAR
R/O 1300 FRANKLIN AVE	FRANKLIN AVE	0	10/6/2021	2 - CLOUDY
R/O 980 FRANKLIN AVE	<b>10TH STREET</b>	0	5/6/2021	2 - CLOUDY
R/O 988 FRANKLIN AVE	10TH STREET	0	6/6/2021	1 - CLEAR
RAILROAD AVE	3RD AVE	0	4/19/2021	1 - CLEAR
RING ROAD	OLD COUNTRY RD	0	3/3/2021	1 - CLEAR
RING ROAD	RING RD WEST	0	5/6/2021	2 - CLOUDY
RING ROAD	STEWART AVE	0	10/21/2021	1 - CLEAR
RING ROAD WEST	OLD COUNTRY RD	0	4/14/2021	1 - CLEAR
RING ROAD WEST	OLD COUNTRY RD	0	7/9/2021	1 - CLEAR
RING ROAD WEST	OLD COUNTRY RD	0	11/13/2021	1 - CLEAR
RING ROAD WEST	RING RD	0	9/11/2021	1 - CLEAR
RING ROAD WEST	RING RD N	0	8/16/2021	2 - CLOUDY
RING ROAD WEST	RING RD N	0	11/27/2021	2 - CLOUDY
RING ROAD WEST	RING RD S	0	3/6/2021	2 - CLOUDY
RING ROAD WEST	RING ROAD	0	2/10/2021	1 - CLEAR
RING ROAD WEST	STEWART AVE	0	10/19/2021	2 - CLOUDY
ROCKAWAY AVE	1ST STREET	0	11/16/2021	1 - CLEAR
ROCKAWAY AVE	1ST STREET	0	2/8/2021	1 - CLEAR
ROCKAWAY AVE	1ST STREET	0	5/1/2021	1 - CLEAR
ROCKAWAY AVE	1ST STREET	1	8/6/2021	1 - CLEAR
ROCKAWAY AVE	1ST STREET	2	1/15/2021	2 - CLOUDY
ROCKAWAY AVE	1ST STREET	0	6/29/2021	1 - CLEAR
ROCKAWAY AVE	1ST STREET	0	8/31/2021	1 - CLEAR
ROCKAWAY AVE	1ST STREET	0	9/28/2021	2 - CLOUDY
ROCKAWAY AVE	1ST STREET	0	12/17/2021	1 - CLEAR
ROCKAWAY AVE	1ST STREET	3	9/18/2021	1 - CLEAR
ROCKAWAY AVE	4TH STREET	1	4/21/2021	3 - RAIN
ROCKAWAY AVE	4TH STREET	0	10/24/2021	1 - CLEAR
ROCKAWAY AVE	4TH STREET	0	6/14/2021	1 - CLEAR
ROCKAWAY AVE	4TH STREET	0	8/3/2021	1 - CLEAR
ROCKAWAY AVE	MERILLON AVE	0	3/10/2021	1 - CLEAR
ROCKAWAY AVE	MERILLON AVE	0	7/24/2021	2 - CLOUDY
ROCKAWAY AVE	MERILLON AVE	1	8/11/2021	1 - CLEAR

PELL TERRACE	IRIS LANE	0	2/2/2021	4 - SNOW
PELL TERRACE	CLINTON RD	0	5/12/2021	1 - CLEAR
PF FOR 1300 FRANKLIN AVE	14TH STREET	0	11/23/2021	1 - CLEAR
PRINCETON ST	MIDDLETON RD	0	8/20/2021	1 - CLEAR
PROSPECT AVE	BROOK ST	1	5/16/2021	2 - CLOUDY
PROSPECT AVE	POPLAR STREET	4	2/18/2021	5 - SLEET/HAIL/FRE RAIN
PROSPECT AVE	ST JAMES ST SO	0	11/16/2021	1 - CLEAR
R/O 1300 FRANKLIN AVE	FRANKLIN AVE	0	10/6/2021	2 - CLOUDY
R/O 980 FRANKLIN AVE	10TH STREET	0	5/6/2021	2 - CLOUDY
R/O 988 FRANKLIN AVE	10TH STREET	0	6/6/2021	1 - CLEAR
RAILROAD AVE	3RD AVE	0	4/19/2021	1 - CLEAR
RING ROAD	OLD COUNTRY RD	0	3/3/2021	1 - CLEAR
RING ROAD	RING RD WEST	0	5/6/2021	2 - CLOUDY
RING ROAD	STEWART AVE	0	10/21/2021	1 - CLEAR
RING ROAD WEST	OLD COUNTRY RD	0	4/14/2021	1 - CLEAR
RING ROAD WEST	OLD COUNTRY RD	0	7/9/2021	1 - CLEAR
RING ROAD WEST	OLD COUNTRY RD	0	11/13/2021	1 - CLEAR
RING ROAD WEST	RING RD	0	9/11/2021	1 - CLEAR
RING ROAD WEST	RING RD N	0	8/16/2021	2 - CLOUDY
RING ROAD WEST	RING RD N	0	11/27/2021	2 - CLOUDY
RING ROAD WEST	RING RD S	0	3/6/2021	2 - CLOUDY
RING ROAD WEST	RING ROAD	0	2/10/2021	1 - CLEAR
RING ROAD WEST	STEWART AVE	0	10/19/2021	2 - CLOUDY
ROCKAWAY AVE	1ST STREET	0	11/16/2021	1 - CLEAR
ROCKAWAY AVE	1ST STREET	0	2/8/2021	1 - CLEAR
ROCKAWAY AVE	1ST STREET	0	5/1/2021	1 - CLEAR
ROCKAWAY AVE	1ST STREET	1	8/6/2021	1 - CLEAR
ROCKAWAY AVE	1ST STREET	2	1/15/2021	2 - CLOUDY
ROCKAWAY AVE	1ST STREET	0	6/29/2021	1 - CLEAR
ROCKAWAY AVE	1ST STREET	0	8/31/2021	1 - CLEAR
ROCKAWAY AVE	1ST STREET	0	9/28/2021	2 - CLOUDY
ROCKAWAY AVE	1ST STREET	0	12/17/2021	1 - CLEAR
ROCKAWAY AVE	1ST STREET	3	9/18/2021	1 - CLEAR
ROCKAWAY AVE	4TH STREET	1	4/21/2021	3 - RAIN
ROCKAWAY AVE	4TH STREET	0	10/24/2021	1 - CLEAR
ROCKAWAY AVE	4TH STREET	0	6/14/2021	1 - CLEAR
ROCKAWAY AVE	4TH STREET	0	8/3/2021	1 - CLEAR
ROCKAWAY AVE	MERILLON AVE	0	3/10/2021	1 - CLEAR
ROCKAWAY AVE	MERILLON AVE	0	7/24/2021	2 - CLOUDY
ROCKAWAY AVE	MERILLON AVE	1	8/11/2021	1 - CLEAR

ROCKAWAY AVE	MERILLON AVE	0	11/18/2021	1 - CLEAR
ROCKAWAY AVE	MERRILLON AVE	0	10/19/2021	1 - CLEAR
ROCKAWAY AVE	MERRILON AVE	1	5/19/2021	1 - CLEAR
ROCKAWAY AVE	OLD COUNTRY RD	0	5/1/2021	1 - CLEAR
ROCKAWAY AVE	OLD COUNTRY RD	0	2/8/2021	1 - CLEAR
ROCKAWAY AVE	OLD COUNTRY RD	0	6/15/2021	1 - CLEAR
ROCKAWAY AVE	OLD COUNTRY RD	0	9/2/2021	1 - CLEAR
ROCKAWAY AVE	OLD COUNTRY RD	0	11/24/2021	1 - CLEAR
ROCKAWAY AVE	OLD COUNTRY RD	0	11/1/2021	2 - CLOUDY
ROCKAWAY AVE	OLD COUNTRY RD	3	11/5/2021	1 - CLEAR
ROCKAWAY AVE	OLD COUNTRY RD	1	11/4/2021	2 - CLOUDY
ROCKAWAY AVE	2ND STREET	0	9/21/2021	2 - CLOUDY
ROCKAWAY AVE	2ND STREET	1	8/13/2021	1 - CLEAR
ROCKAWAY AVE	6TH STREET	0	4/26/2021	1 - CLEAR
ROCKAWAY AVE	6TH STREET	0	6/3/2021	3 - RAIN
ROCKAWAY AVE	SOUTH GATE	0	5/18/2021	1 - CLEAR
ROCKAWAY AVE	STEWART AVE	0	12/3/2021	1 - CLEAR
ROCKAWAY AVE	STEWART AVE	1	7/29/2021	1 - CLEAR
ROCKAWAY AVE	STEWART AVE	0	11/17/2021	2 - CLOUDY
ROXBURY RD	NEWMARKET RD	0	12/15/2021	2 - CLOUDY
SACKVILLE RD	MAIN AVE	1	5/17/2021	1 - CLEAR
SAINT JAMES STREET SOUTH	WASHINGTON AVE	0	4/13/2021	2 - CLOUDY
SAINT JAMES STREET SOUTH	WASHINGTON AVE	0	12/16/2021	1 - CLEAR
SEVENTH ST	FRANKLIN AVE	2	10/20/2021	1 - CLEAR
SEVENTH ST	FRANKLIN AVE	0	4/4/2021	2 - CLOUDY
SOUTH AVE	BROMPTON RD	0	2/3/2021	2 - CLOUDY
SOUTH AVE	CHERRY VALLEY AVE	0	10/13/2021	1 - CLEAR
SOUTH AVE	NASSAU BLVD	1	9/3/2021	1 - CLEAR
SOUTH AVE	ROCKAWAY AVE	2	12/11/2021	2 - CLOUDY
SOUTH AVE	ROCKAWAY AVE	0	2/3/2021	2 - CLOUDY
STEWART AVE	ARTHUR STREET	0	6/14/2021	2 - CLOUDY
STEWART AVE	BROMPTON RD	0	9/14/2021	1 - CLEAR
STEWART AVE	BUTLER PLACE	0	6/1/2021	2 - CLOUDY
STEWART AVE	BUTLER PLACE	0	8/12/2021	2 - CLOUDY
STEWART AVE	CHELSEA RD	0	1/6/2021	1 - CLEAR
STEWART AVE	CHELSEA RD	0	7/30/2021	1 - CLEAR
STEWART AVE	CHERRY VALLEY AVE	0	1/7/2021	1 - CLEAR
STEWART AVE	CHERRY VALLEY AVE	0	1/7/2021	4 - SNOW
STEWART AVE	CHERRY VALLEY AVE	0	4/20/2021	1 - CLEAR
STEWART AVE	CHERRY VALLEY AVE	0	4/23/2021	1 - CLEAR
STEWART AVE	CHERRY VALLEY AVE	1	3/15/2021	1 - CLEAR

STEWART AVE	CHERRY VALLEY AVE	0	5/24/2021	1 - CLEAR
STEWART AVE	CHERRY VALLEY AVE	0	6/30/2021	1 - CLEAR
STEWART AVE	CHERRY VALLEY AVE	0	7/28/2021	1 - CLEAR
STEWART AVE	CHERRY VALLEY AVE	0	9/1/2021	3 - RAIN
STEWART AVE	CHERRY VALLEY AVE	0	10/4/2021	2 - CLOUDY
STEWART AVE	CHERRY VALLEY AVE	0	7/28/2021	2 - CLOUDY
STEWART AVE	CHERRY VALLEY AVE	0	12/13/2021	1 - CLEAR
STEWART AVE	CHERRY VALLEY AVE	0	7/28/2021	1 - CLEAR
STEWART AVE	CLINTON RD	0	1/6/2021	2 - CLOUDY
STEWART AVE	CLINTON RD	0	3/29/2021	1 - CLEAR
STEWART AVE	CLINTON RD	0	5/3/2021	2 - CLOUDY
STEWART AVE	CLINTON RD	0	10/12/2021	2 - CLOUDY
STEWART AVE	CLINTON RD	4	6/10/2021	1 - CLEAR
STEWART AVE	CLINTON RD	0	11/24/2021	2 - CLOUDY
STEWART AVE	CLINTON RD	1	1/13/2021	2 - CLOUDY
STEWART AVE	CLINTON RD	0	1/27/2021	1 - CLEAR
STEWART AVE	CLINTON RD	0	3/19/2021	1 - CLEAR
STEWART AVE	CLINTON RD	1	7/19/2021	2 - CLOUDY
STEWART AVE	CLINTON RD	0	8/5/2021	1 - CLEAR
STEWART AVE	CLINTON RD	0	8/25/2021	1 - CLEAR
STEWART AVE	CLINTON RD	0	12/17/2021	2 - CLOUDY
STEWART AVE	CLINTON RD	0	10/4/2021	2 - CLOUDY
STEWART AVE	CLINTON RD	0	11/6/2021	1 - CLEAR
STEWART AVE	CLINTON RD	1	11/13/2021	3 - RAIN
STEWART AVE	CLINTON RD	0	12/3/2021	1 - CLEAR
STEWART AVE	CLINTON RD	0	2/3/2021	4 - SNOW
STEWART AVE	CLINTON RD	0	3/20/2021	1 - CLEAR
STEWART AVE	CLINTON RD	0	8/22/2021	3 - RAIN
STEWART AVE	CLINTON RD	0	9/15/2021	1 - CLEAR
STEWART AVE	CLINTON RD	0	12/17/2021	1 - CLEAR
STEWART AVE	CLINTON RD	0	7/21/2021	2 - CLOUDY
STEWART AVE	CLINTON RD	1	8/24/2021	2 - CLOUDY
STEWART AVE	COVENTRY PL	0	2/17/2021	2 - CLOUDY
STEWART AVE	COVENTRY PL	1	12/16/2021	1 - CLEAR
STEWART AVE	DEVEREAUX PL	0	5/21/2021	1 - CLEAR
STEWART AVE	DEVEREAUX PL	0	9/29/2021	1 - CLEAR
STEWART AVE	EDGEMERE RD	1	3/26/2021	1 - CLEAR
STEWART AVE	EDGEMERE RD	1	1/18/2021	1 - CLEAR
STEWART AVE	EDGEMERE RD	0	4/19/2021	1 - CLEAR
STEWART AVE	EDGEMERE RD	0	1/13/2021	1 - CLEAR

STEWART AVE	EDGEMERE RD	0	10/14/2021	1 - CLEAR
STEWART AVE	EMMET PL	0	6/18/2021	1 - CLEAR
STEWART AVE	EMMET PL	0	11/6/2021	1 - CLEAR
STEWART AVE	EMMET PL	0	12/9/2021	1 - CLEAR
STEWART AVE	EMMET PL	0	11/12/2021	3 - RAIN
STEWART AVE	EMMET PLACE	0	9/7/2021	1 - CLEAR
STEWART AVE	FRANKLIN AVE	0	1/7/2021	2 - CLOUDY
STEWART AVE	FRANKLIN AVE	0	4/24/2021	2 - CLOUDY
STEWART AVE	FRANKLIN AVE	0	5/8/2021	2 - CLOUDY
STEWART AVE	FRANKLIN AVE	0	5/4/2021	2 - CLOUDY
STEWART AVE	FRANKLIN AVE	0	7/18/2021	1 - CLEAR
STEWART AVE	FRANKLIN AVE	0	10/9/2021	2 - CLOUDY
STEWART AVE	FRANKLIN AVE	0	3/26/2021	1 - CLEAR
STEWART AVE	FRANKLIN AVE	0	5/10/2021	1 - CLEAR
STEWART AVE	FRANKLIN AVE	0	6/29/2021	1 - CLEAR
STEWART AVE	FRANKLIN AVE	0	7/19/2021	1 - CLEAR
STEWART AVE	FRANKLIN AVE	0	9/1/2021	2 - CLOUDY
STEWART AVE	FRANKLIN AVE	0	9/11/2021	1 - CLEAR
STEWART AVE	FRANKLIN AVE	0	9/13/2021	1 - CLEAR
STEWART AVE	FRANKLIN AVE	0	9/22/2021	1 - CLEAR
STEWART AVE	FRANKLIN AVE	0	10/11/2021	1 - CLEAR
STEWART AVE	FRANKLIN AVE	0	10/21/2021	1 - CLEAR
STEWART AVE	FRANKLIN AVE	0	10/25/2021	1 - CLEAR
STEWART AVE	FRANKLIN AVE	1	11/12/2021	3 - RAIN
STEWART AVE	FRANKLIN AVE	0	12/13/2021	1 - CLEAR
STEWART AVE	FRANKLIN AVE	0	5/1/2021	1 - CLEAR
STEWART AVE	FRANKLIN AVE	0	9/23/2021	1 - CLEAR
STEWART AVE	FRANKLIN AVE	0	10/9/2021	2 - CLOUDY
STEWART AVE	FRANKLIN AVE	0	12/20/2021	1 - CLEAR
STEWART AVE	FRANKLIN AVE	0	10/5/2021	2 - CLOUDY
STEWART AVE	HAMPTON RD	0	5/22/2021	1 - CLEAR
STEWART AVE	HAMPTON RD	0	4/29/2021	2 - CLOUDY
STEWART AVE	HAMPTON RD	2	11/24/2021	1 - CLEAR
STEWART AVE	HILTON AVE	3	4/9/2021	2 - CLOUDY
STEWART AVE	HILTON AVE	0	10/9/2021	1 - CLEAR
STEWART AVE	HILTON AVE	0	12/10/2021	1 - CLEAR
STEWART AVE	JOHN ST	0	11/10/2021	1 - CLEAR
STEWART AVE	JOHN ST	0	12/24/2021	2 - CLOUDY
STEWART AVE	JOHN ST	0	5/4/2021	1 - CLEAR
STEWART AVE	KILBURN RD	0	1/7/2021	1 - CLEAR
STEWART AVE	KILBURN RD	3	10/29/2021	3 - RAIN

STEWART AVE	JOHN ST	0	11/10/2021	1 - CLEAR
STEWART AVE	JOHN ST	0	12/24/2021	2 - CLOUDY
STEWART AVE	JOHN ST	0	5/4/2021	1 - CLEAR
STEWART AVE	KILBURN RD	0	1/7/2021	1 - CLEAR
STEWART AVE	KILBURN RD	3	10/29/2021	3 - RAIN
STEWART AVE	LEFFERTS RD	0	9/15/2021	1 - CLEAR
STEWART AVE	LINCOLN ST	0	6/27/2021	1 - CLEAR
STEWART AVE	LINCOLN ST	0	10/14/2021	1 - CLEAR
STEWART AVE	MEADBROOK RD	1	6/23/2021	1 - CLEAR
STEWART AVE	NASSAU BLVD	0	1/27/2021	2 - CLOUDY
STEWART AVE	NASSAU BLVD	0	3/5/2021	1 - CLEAR
STEWART AVE	NASSAU BLVD	0	2/22/2021	5 - SLEET/HAIL/FRE RAIN
STEWART AVE	NASSAU BLVD	1	6/24/2021	1 - CLEAR
STEWART AVE	NASSAU BLVD	1	11/20/2021	1 - CLEAR
STEWART AVE	NASSAU BLVD	0	1/10/2021	1 - CLEAR
STEWART AVE	NASSAU BLVD	0	2/24/2021	1 - CLEAR
STEWART AVE	NASSAU BLVD	0	4/30/2021	3 - RAIN
STEWART AVE	NASSAU BLVD	0	9/29/2021	1 - CLEAR
STEWART AVE	NEW HYDE PARD RD	0	12/2/2021	2 - CLOUDY
STEWART AVE	NEW HYDE PARD RD	5	1/16/2021	1 - CLEAR
STEWART AVE	NEW HYDE PARK RD	0	1/19/2021	1 - CLEAR
STEWART AVE	NEW HYDE PARK RD	0	8/23/2021	3 - RAIN
STEWART AVE	NEW HYDE PARK RD	3	7/19/2021	1 - CLEAR
STEWART AVE	NEW HYDE PARK RD	1	8/16/2021	1 - CLEAR
STEWART AVE	NEW HYDE PARK RD	0	11/10/2021	2 - CLOUDY
STEWART AVE	OXFORD BLVD	0	11/17/2021	1 - CLEAR
STEWART AVE	RAYMOND COURT	2	8/19/2021	2 - CLOUDY
STEWART AVE	RAYMOND CT	0	11/13/2021	1 - CLEAR
STEWART AVE	RAYMOND CT	0	8/14/2021	2 - CLOUDY
STEWART AVE	RAYMOND CT	0	7/14/2021	2 - CLOUDY
STEWART AVE	RING RD	0	5/17/2021	1 - CLEAR
STEWART AVE	RING RD	1	8/19/2021	1 - CLEAR
STEWART AVE	RING RD	0	4/18/2021	1 - CLEAR
STEWART AVE	ROCKAWAY AVE	0	3/13/2021	2 - CLOUDY
STEWART AVE	ROCKAWAY AVE	1	3/18/2021	2 - CLOUDY
STEWART AVE	ROCKAWAY AVE	0	4/26/2021	1 - CLEAR
STEWART AVE	ROCKAWAY AVE	0	10/21/2021	1 - CLEAR
STEWART AVE	ROCKAWAY AVE	0	12/20/2021	1 - CLEAR
STEWART AVE	ROCKAWAY AVE	0	8/26/2021	1 - CLEAR
STEWART AVE	ROCKAWAY AVE	0	7/29/2021	1 - CLEAR

STEWART AVE	ROCKAWAY AVE	2	8/12/2021	1 - CLEAR
STEWART AVE	ROCKAWAY AVE	0	9/27/2021	1 - CLEAR
STEWART AVE	ROCKAWAY AVE	0	10/7/2021	1 - CLEAR
STEWART AVE	ROXBURY RD	0	1/22/2021	1 - CLEAR
STEWART AVE	ROXBURY RD	0	12/1/2021	1 - CLEAR
STEWART AVE	TANNERS POND RD	0	2/7/2021	4 - SNOW
STEWART AVE	TANNERS POND RD	1	3/26/2021	1 - CLEAR
STEWART AVE	WASHINGTON AVE	0	6/5/2021	1 - CLEAR
STEWART AVE	WASHINGTON AVE	0	7/15/2021	1 - CLEAR
STEWART AVE	WASHINGTON AVE	1	7/16/2021	1 - CLEAR
STEWART AVE	WASHINGTON AVE	2	11/25/2021	2 - CLOUDY
STEWART AVE	WASHINGTON AVE	0	2/20/2021	4 - SNOW
STEWART AVE	WASHINGTON AVE	1	4/16/2021	3 - RAIN
STEWART AVE	WASHINGTON AVE	0	4/28/2021	1 - CLEAR
STEWART AVE	WASHINGTON AVE	1	8/3/2021	1 - CLEAR
STEWART AVE	WASHINGTON AVE	1	10/15/2021	1 - CLEAR
STEWART AVE	WASHINGTON AVE	2	11/8/2021	1 - CLEAR
STEWART AVE	WASHINGTON AVE	2	11/14/2021	2 - CLOUDY
STEWART AVE	WASHINGTON AVE	2	11/25/2021	1 - CLEAR
STEWART AVE	WASHINTON AVE	0	1/9/2021	2 - CLOUDY
STEWART AVE	WELLINGTON RD	0	7/6/2021	2 - CLOUDY
STEWART AVE	WELLINGTON RD	0	12/29/2021	2 - CLOUDY
STEWART AVE	WELLINGTON RD	2	1/10/2021	1 - CLEAR
STEWART AVE	WELLINGTON RD	0	8/23/2021	2 - CLOUDY
STEWART AVE	WELLINGTON RD	0	11/1/2021	1 - CLEAR
STEWART AVE	WELLINGTON RD	0	11/24/2021	1 - CLEAR
STEWART AVE	WESTMINSTER RD	1	3/29/2021	1 - CLEAR
STEWART AVE	WETHERILL RD	0	9/22/2021	1 - CLEAR
STEWART AVE	WHITEHALL BOULEVARD	1	5/7/2021	1 - CLEAR
STEWART AVE	WHITEHALL BOULEVARD	1	11/10/2021	2 - CLOUDY
STEWART AVE	WILSON ST	0	5/10/2021	2 - CLOUDY
STRATFORD AVE	HARRISON ST	0	12/16/2021	1 - CLEAR
STRATFORD AVE	KILDARE ROAD	0	10/27/2021	1 - CLEAR
STRATFORD AVE	MEADBROOK ROAD	0	2/26/2021	1 - CLEAR
STRATFORD AVE	OXFORD BLVD	0	9/26/2021	1 - CLEAR
STRATFORD AVE	TANNERS POND RD	1	5/19/2021	1 - CLEAR
SUPREME CT DRIVE	WASHINTON AVE	0	4/26/2021	1 - CLEAR
TANNERS POND RD	MAIN AVE	0	4/28/2021	1 - CLEAR
TANNERS POND RD	SOMERSET AVE	0	6/10/2021	1 - CLEAR
TANNERS POND RD	STEWART AVE	1	7/17/2021	1 - CLEAR
TANNERS POND RD	STEWART AVE	1	1/10/2021	1 - CLEAR

TANNERS POND RD	TERRACE PK	0	4/7/2021	1 - CLEAR
TENTH ST	FRANKLIN AVE	0	8/102021	1 - CLEAR
TRANSVERSE RD	MAXWELL RD	0	6/10/2021	1 - CLEAR
TRANSVERSE RD	NEWMARKET RD	0	9/22/2021	2 - CLOUDY
TRANSVERSE RD	WETHERILL RD	0	2/20/2021	2 - CLOUDY
TRANSVERSE RD	WETHERILL RD	0	12/31/2021	2 - CLOUDY
TULLAMORE RD	STEWART AVE	0	6/25/2021	1 - CLEAR
WALGREEN PF	14TH STREET	0	9/2/2021	1 - CLEAR
WASHINGTON AVE	BAYBERRY AVE	0	9/9/2021	3 - RAIN
WASHINGTON AVE	BAYBERRY AVE	0	9/14/2021	1 - CLEAR
WASHINGTON AVE	BAYBERRY AVE	0	10/12/2021	2 - CLOUDY
WASHINGTON AVE	CHESTNUT ST	3	3/12/2021	2 - CLOUDY
WASHINGTON AVE	CHESTNUT ST	0	5/27/2021	1 - CLEAR
WASHINGTON AVE	CHESTNUT ST	0	11/9/2021	2 - CLOUDY
WASHINGTON AVE	11TH STREET	0	12/30/2021	2 - CLOUDY
WASHINGTON AVE	11TH STREET	0	7/2/2021	3 - RAIN
WASHINGTON AVE	FAIR CT	0	1/19/2021	2 - CLOUDY
WASHINGTON AVE	KENWOOD RD	0	10/27/2021	2 - CLOUDY
WASHINGTON AVE	KINGSBURY RD	0	10/4/2021	2 - CLOUDY
WASHINGTON AVE	LOCUST ST	0	10/20/2021	2 - CLOUDY
WASHINGTON AVE	MEADOW ST	2	9/15/2021	1 - CLEAR
WASHINGTON AVE	MULBERRY AVE	0	6/23/2021	1 - CLEAR
WASHINGTON AVE	OLD COUNTRY RD	0	12/7/2021	1 - CLEAR
WASHINGTON AVE	SOUTH DRIVE	1	4/21/2021	2 - CLOUDY
WASHINGTON AVE	ST JAMES ST NO	0	2/7/2021	4 - SNOW
WASHINGTON AVE	ST JAMES ST SO	2	9/13/2021	2 - CLOUDY
WASHINGTON AVE	STEWART AVE	0	2/6/2021	1 - CLEAR
WASHINGTON AVE	STEWART AVE	0	11/5/2021	2 - CLOUDY
WASHINGTON AVE	STEWART AVE	0	4/17/2021	2 - CLOUDY
WASHINGTON AVE	STEWART AVE	1	4/21/2021	2 - CLOUDY
WASHINGTON AVE	STEWART AVE	0	6/23/2021	2 - CLOUDY
WASHINGTON AVE	STEWART AVE	2	8/18/2021	2 - CLOUDY
WASHINGTON AVE	STEWART AVE	0	9/26/2021	1 - CLEAR
WASHINGTON AVE	STEWART AVE	1	11/16/2021	2 - CLOUDY
WASHINGTON AVE	STEWART AVE	2	11/1/2021	1 - CLEAR
WASHINGTON AVE	STEWART AVE	0	7/9/2021	3 - RAIN
WASHINGTON AVE	STEWART AVE	0	7/21/2021	2 - CLOUDY
WASHINGTON AVE	STEWART AVE	1	3/23/2021	1 - CLEAR
WASHINGTON AVE	STEWART AVE	1	7/15/2021	1 - CLEAR
WASHINGTON AVE	TRANSVERSE RD	0	9/29/2021	2 - CLOUDY
WASHINGTON AVE	TRANSVERSE RD	1	7/4/2021	2 - CLOUDY

TRANSVERSE RD	1	5/20/2021	2 - CLOUDY
TRANSVERSE RD	1	6/18/2021	2 - CLOUDY
TRANSVERSE RD	3	10/21/2021	1 - CLEAR
WARTON PL	1	3/28/2021	2 - CLOUDY
WARTON PLACE	0	7/2/2021	2 - CLOUDY
WILLOW ST	1	4/12/2021	2 - CLOUDY
WILLOW STREET	1	12/29/2021	2 - CLOUDY
WELLINGTON RD	0	12/20/2021	2 - CLOUDY
WYATT RD	0	8/27/2021	1 - CLEAR
STEWART AVE	0	2/1/2021	4 - SNOW
KINGSBURY RD	0	4/9/2021	2 - CLOUDY
MULBERRY AVE	0	2/9/2021	2 - CLOUDY
STEWART AVE	0	6/21/2021	1 - CLEAR
STEWART AVE	0	9/21/2021	1 - CLEAR
NEWMARKET RD	0	11/26/2021	1 - CLEAR
CLINTON RD	0	6/19/2021	1 - CLEAR
WASHINGTON AVE	0	9/14/2021	1 - CLEAR
	TRANSVERSE RD TRANSVERSE RD WARTON PL WARTON PLACE WILLOW ST WILLOW STREET WELLINGTON RD WYATT RD STEWART AVE KINGSBURY RD MULBERRY AVE STEWART AVE STEWART AVE NEWMARKET RD CLINTON RD	TRANSVERSE RD1TRANSVERSE RD3WARTON PL1WARTON PLACE0WILLOW ST1WILLOW STREET1WELLINGTON RD0WYATT RD0STEWART AVE0KINGSBURY RD0MULBERRY AVE0STEWART AVE0STEWART AVE0STEWART AVE0STEWART AVE0OKINGSBURY RD0OKINGSBURY RD0	TRANSVERSE RD      1      6/18/2021        TRANSVERSE RD      3      10/21/2021        WARTON PL      1      3/28/2021        WARTON PLACE      0      7/2/2021        WILLOW ST      1      4/12/2021        WILLOW ST      1      12/29/2021        WILLOW STREET      1      12/20/2021        WELLINGTON RD      0      8/27/2021        WYATT RD      0      8/27/2021        KINGSBURY RD      0      4/9/2021        MULBERRY AVE      0      2/9/2021        STEWART AVE      0      6/21/2021        NEWMARKET RD      0      11/26/2021        NEWMARKET RD      0      6/19/2021