### 2019-2020 OUTDOOR PLAN

**BOY SCOUTS TROOP 278** 

### 2019-2020 Troop Outdoor Activity Survey Results

#### Results:

- Total surveys looked at = 15
- Strong preference toward a mix of old and new experiences
- Strong preference toward mix of fun experiences with opportunity to work on rank advancement
- Strong preference toward one outing per month
- Moderate preference toward backpacking once every 3 months, with second most common answer being "no interest in backpacking"

#### **2019-2020 OUTDOOR PLANNING IDEAS**

Goal: Maximum participation with opportunities to learn while having fun

The following are ideas for consideration.

- Many may involve lots of planning for permits, travel, etc.
- Some may involve added responsibility and fund-raising, please consider these aspects when determining your level of interest
- At this time, no dates are set, however, general time frames have been considered. Further emphasis will be placed on this in the near future



Type: Overnight Camp Location: East of Payson

Elevation: 5640 feet

Activities: Fishing, Hiking, Crawfishing,

Tonto Fish Hatchery Tour

https://www.recreation.gov/camping/campgrounds/231896

## Christopher Creek/Tonto Creek



Type: Day Hike or Overnight Car Camp Location: 14 miles north of Flagstaff

Length: 1 mile out and back

Difficulty: Mild because of altitude and terrain

Campsite: TBD

https://www.fs.usda.gov/recarea/coconino/recarea/?recid=55122&actid=102

#### **Lava Tubes**





Type: Car Camp, River trip, possible day trip

Location: Verde River

Length: half day/full day options

Difficulty: Easy

https://sedonaadventuretours.com/river-trips/verde-river-inflatable-kayak-adventure-shuttle/

## Verde River Inflatable Kayak

**Trip** 



Type: Backpack

Location: Mogollon Rim Length: 7 miles round-trip

Difficulty: Moderate/Easy

Elevation: 5,450 to 6,650 feet

#### **Horton Creek/Springs**



Type: Backpack (?)/Day Hike Location: South of Strawberry

Length: 9 miles Difficulty: Moderate

Elevation: 5,700 to 4,200 feet

Campground: TBD

#### **Fossil Springs**





Type: Car Camp/Day Hike

Location: Sedona

Length: Varied 3-14 miles

Difficulty: Varied Easy to Moderate to

Strenuous

Elevation: 4,300 to 5,300 feet

Campground: TBD

#### West Fork/Vultee Arch

https://www.fs.usda.gov/recarea/coconino/recarea/?recid=55432, https://www.fs.usda.gov/recarea/coconino/recarea/?recid=55420





Type: Car Camp Location: Greer

Activities: Fishing, Hiking, Wildlife Viewing,

Mountain Biking

Elevation: 8,000 feet

Campground: Rainbow or Apache

https://www.fs.usda.gov/recarea/asnf/recarea/?recid=45137

### Big Lake Thompson Trail





Type: Car Camp or


Backpack trip (Sonoita Preserve)

Location: South of Tucson

Activities: fishing, hiking, birding

https://azstateparks.com/patagonia-lake https://azstateparks.com/sonoita-creek

### Patagonia Lake State Park/ Sonoita Creek



Type: Car Camp/Day Hike Location: Southeast Arizona

Length: Various: 3 miles to 10 miles

Difficulty: Moderate to Strenuous

Elevation: 2,852 to 6,582 feet

#### Chiricahua National Monument





Type: Backpack

(Hermit Creek Campground)

Location: South Rim Grand Canyon


for other skill levels


Difficulty: Intermediate to Strenuous

Elevation: 6660 to 2320 feet

https://www.americansouthwest.net/arizona/grand canyon/hermit-trail.html

Location: South Rim Grand Canyon
Length: 9 miles to Colorado River, but can be shortene Grand Canyon **Hermit Trail** 





Type: Backpack

(Horseshoe Mesa Campground)

Location: South Rim Grand Canyon

Length: 12 mile loop, but can be shortened

for other skill levels Difficulty: Strenuous

Elevation: 7400 to 3600 feet

https://www.alltrails.com/trail/us/arizona/grandview-trail

### Grand Canyon Grandview Trail




Type: Backpack (?)/Day Hike Location: West of Sedona

Length: 7 miles

Difficulty: Moderate

Elevation: 3,850 to 4,200 feet May be limited for camping

#### **Wet Beaver Creek**





Type: Car Camp

Location: Santa Catalina Mountains

Activities: Hiking, Spelunking, Observatory, Mountain Biking

Campground: TBD

https://www.fs.usda.gov/main/coronado/home

Mount Lemmon/ Peppersauce

Cave


# HIGHER LEVEL PLANNING AND RESPONSIBILITY DESTINATIONS

Possible need for outside fundraising, etc.
June Norcross Webster Scout Reservation
<a href="https://www.gotowebster.org/">https://www.gotowebster.org/</a>

Camp Melita Islar









Reservation

Description: Innovation and excitement; you can't

describe the June Norcross Webster Webster Scout

Reservation without them. Scouts are changing and June Norcross JNW is evolving with them. In the morning, one Scout can get his "inner nerd" satisfied at Robotics Webster Scout and Chess Merit Badge then get his thrills during the afternoon ATV session. Another Scout can do Welding, Swimming and Small Boat Sailing. A third Scout may want to attend any of the 8 themed "specialty" camps





Website: montanabsa.org

Location: Montana

Description: Melita Island is a 64-acre island with tow and a half miles of shoreline on Flathead Lake. Camp Melita Island is 80 feet above water level at its highest point. Our scout camp makes use of powerboats, sailboats, rowboats, canoes, surf boards and stand-up paddleboards for waterfront programs and activities

### Camp Melita Island

### 2019-2020 THE END

**BOY SCOUTS TROOP 278** 

Lets go have FUN!