






395 Express Lanes Project Update

Forest Hills Townhomes | August 13, 2018



Project Overview

- Project involves:
 - Expansion and conversion of two High
 Occupancy Vehicle (HOV) lanes to three Express
 Lanes
 - Addition of a fourth regular Southbound lane on
 395 between Duke Street and Edsall Road
 - Improvements in traffic flow at the Eads Street
 Interchange and carpool access at the Pentagon
 - Installation and modification of sound walls
 - Rehabilitation of bridges over 395
- Extends 8 miles between Edsall Road and the 14th Street Bridge
- Portions of project in Arlington County, City of Alexandria, and Fairfax County
- Some project elements will be located on the Pentagon Reservation
- Project will generate revenue for transit projects such as improved bus services





Key Dates

| Milestone | Date |
|---|-------------|
| Full Notice to Proceed | July 2017 |
| Draft Noise Abatement Decision Report (NADR) Submitted for VDOT review | Summer 2017 |
| Community Voting on Sound Wall Installation | Fall 2017 |
| Eastern HOV Shoulder | Late 2017 |
| Western HOV Shoulder | Fall 2018 |
| Pentagon Parking Improvements Completion | Spring 2019 |
| Service Commencement | Fall 2019 |
| Final Completion | Summer 2020 |



Sound Wall Voting Process

- Voting began in fall 2017 after VDOT review of Final NADR
- Residents by Barrier BDE (1) and BDE (2) voted 69% in favor of the wall





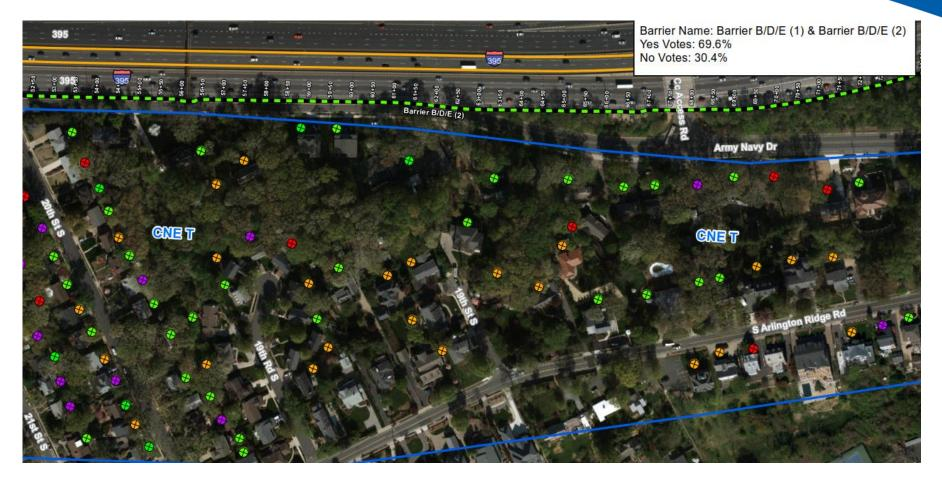
Green/Black Dotted Line: Proposed Wall Location. Red/Black Dotted Line: Wall Not Recommended For Construction. Red Dots: Voted No. Green Dots: Voted Yes. Orange Dots: Ballot Unclaimed/Unknown/Returned. Purple Dots: Received, Survey Not Returned.





Green/Black Dotted Line: Proposed Wall Location. Red Dots: Voted No. Green Dots: Voted Yes. Orange Dots: Ballot Unclaimed/Unknown/Returned. Purple Dots: Received, Survey Not Returned.





Green/Black Dotted Line: Proposed Wall Location. Red Dots: Voted No. Green Dots: Voted Yes. Orange Dots: Ballot Unclaimed/Unknown/Returned. Purple Dots: Received, Survey Not Returned.





Green/Black Dotted Line: Proposed Wall Location. Red/Black Dotted Line: Wall Not Recommended For Construction. Red Dots: Voted No. Green Dots: Voted Yes. Orange Dots: Ballot Unclaimed/Unknown/Returned. Purple Dots: Received, Survey Not Returned.




Sound Wall Designs – BDE(2) Community Facing Side






Sound Wall Designs – BDE (2) Highway Facing Side





Sound Wall Designs – BDE (2) Highway Facing Side





Sound Wall BDE(2) Anticipated Schedule

Winter 2018- 2019

- Earthwork and grading begin
- Drill the foundation
- Set wall posts
- Pour concrete to set the foundation
- Set up drainage structures
- Install sound wall panels
- Close up the walls
- Earthwork

Summer 2019

- Construction is completed





Anticipated Construction Impacts

Noise

 The project team follows the Virginia Department of Transportation's policies to reduce the impact of construction noise on the surrounding community.

Vegetation Loss

 Vegetation is removed as required to build the wall. This is limited as much as possible.

Traffic Impacts

 Temporary lane, ramp and road closures may be needed to access certain sound wall sections. During any necessary full ramp/road closures a detour will be provided.



Thank you

For more information and to sign up for updates, please visit **www.395expresslanes.com** or find us on Facebook at **www.facebook.com/395expresslanes**

Questions or concerns should be directed to:

Michelle Holland, VDOT, michelle.holland@vdot.virginia.gov, 703-586-0487

Brent McKenzie, 95 Express Lanes, BMcKenzie@transurban.com, 571-326-5609

Kaela Grealish, Lane/AECOM Design-Build Team, Kaela.Grealish@aecom.com, 857-350-0502

Please contact us if you would like additional information or would like to be invited to briefings we host in your community.

