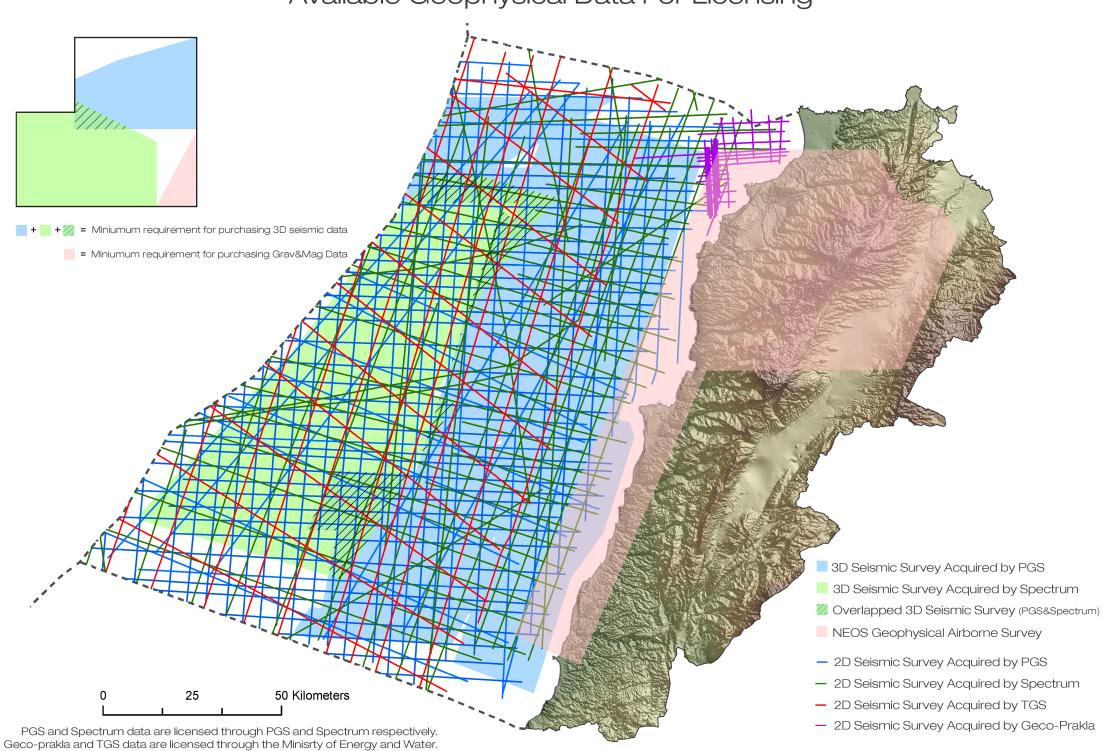
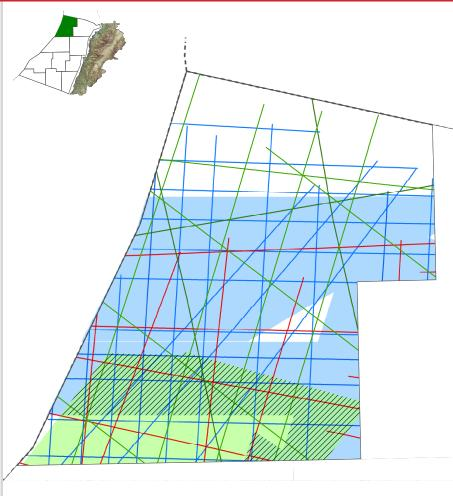
Available Geophysical Data For Licensing



BLOCK **1** 1,928 km²

	Data Type	
	2D (km)	3D (km²)
PGS	843	1,193
Spectrum	386	500
TGS	359	
Min. Requirement	N/A	1,396

- 3D Seismic Survey Acquired by PGS
- 3D Seismic Survey Acquired by Spectrum
- Overlapped 3D Seismic Survey (PGS&Spectrum)
- 2D Seismic Survey Acquired by PGS
- 2D Seismic Survey Acquired by Spectrum
- 2D Seismic Survey Acquired by TGS

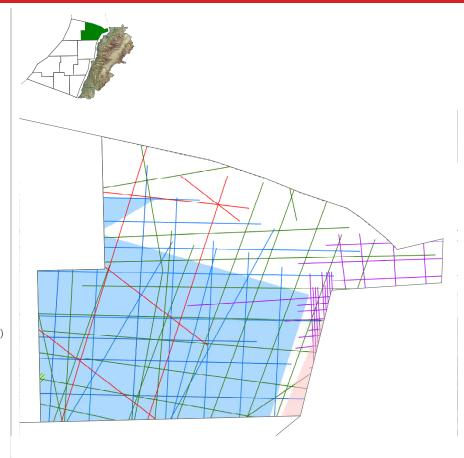


BLOCK **2** 1,798 km²

Data ⁻	Гуре
-------------------	------

	2D (km)	3D (km²)	Grav&Mag (km²)
PGS	470	1,000	
Spectrum	710	1	
Geco-Prakla	508		
TGS	165		
NEOS			26
Min. Requirement	N/A	1,000	26

- 3D Seismic Survey Acquired by PGS
- Overlapped 3D Seismic Survey (PGS&Spectrum)
- NEOS Geophysical Airborne Survey
- 2D Seismic Survey Acquired by PGS
- 2D Seismic Survey Acquired by Spectrum
- 2D Seismic Survey Acquired by TGS
- 2D Seismic Survey Acquired by Geco-Prakla



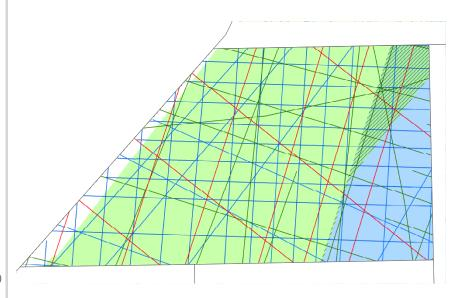
BLOCK **3** 2,048 km²

Data Type

	2D (km)	3D (km²)
PGS	1,172	492
Spectrum	513	1,577
TGS	332	
Min. Requirement	N/A	1,945

- 3D Seismic Survey Acquired by PGS
- 3D Seismic Survey Acquired by Spectrum
- Overlapped 3D Seismic Survey (PGS&Spectrum)
- 2D Seismic Survey Acquired by PGS
- 2D Seismic Survey Acquired by Spectrum
- 2D Seismic Survey Acquired by TGS



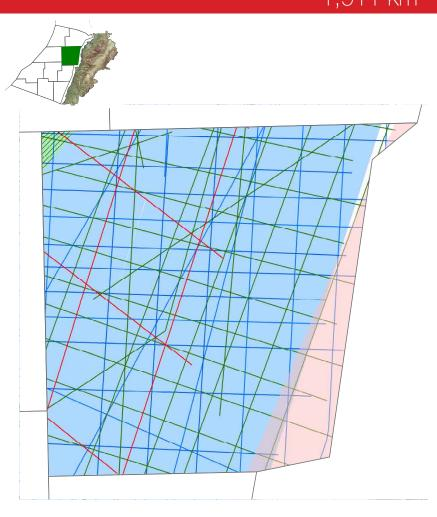


BLOCK **4** 1,911 km²

Data Type

	2D (km)	3D (km²)	Grav&Mag (km²)
PGS	904	1,736	
Spectrum	873	12	
TGS	153		
NEOS			203
Min. Requirement	N/A	1,736	203

- 3D Seismic Survey Acquired by PGS
- Overlapped 3D Seismic Survey (PGS&Spectrum)
- NEOS Geophysical Airborne Survey
- 2D Seismic Survey Acquired by PGS
- 2D Seismic Survey Acquired by Spectrum
- 2D Seismic Survey Acquired by TGS

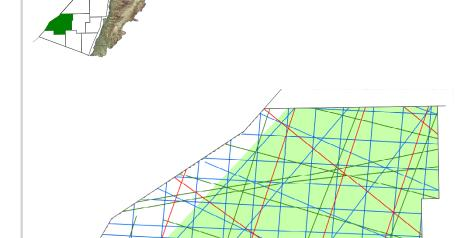


BLOCK **5** 2,374 km²

Data Type

	2D (km)	3D (km²)
PGS	1,335	96
Spectrum	521	2,037
TGS	321	
Min. Requirement	N/A	2,037

- 3D Seismic Survey Acquired by Spectrum
- Overlapped 3D Seismic Survey (PGS&Spectrum)
- 2D Seismic Survey Acquired by PGS
- 2D Seismic Survey Acquired by Spectrum
- 2D Seismic Survey Acquired by TGS

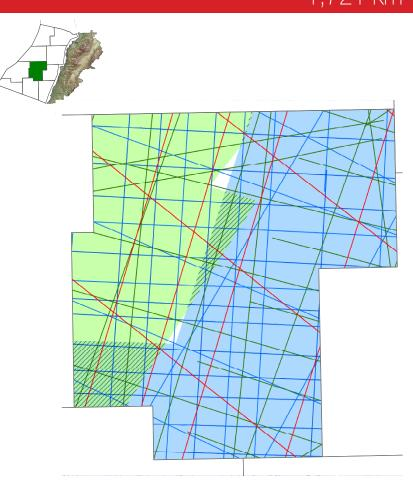


BLOCK **6** 1,721 km²

Data Type

	2D (km)	3D (km²)
PGS	960	1,156
Spectrum	571	684
TGS	286	
Min. Requirement	N/A	1,711

- 3D Seismic Survey Acquired by PGS
- 3D Seismic Survey Acquired by Spectrum
- Overlapped 3D Seismic Survey (PGS&Spectrum)
- 2D Seismic Survey Acquired by PGS
- 2D Seismic Survey Acquired by Spectrum
- 2D Seismic Survey Acquired by TGS

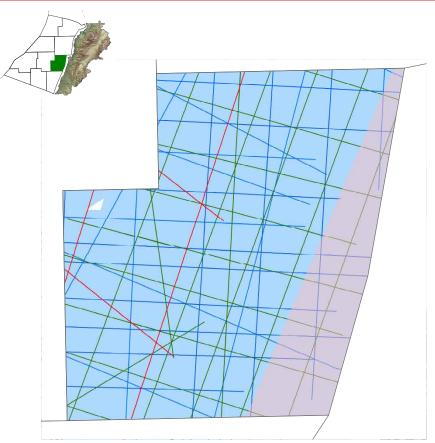


BLOCK **7** 1,201 km²

Data Type

	2D (km)	3D (km²)	Grav&Mag (km²)
PGS	570	1,200	
Spectrum	516		
TGS	77		
NEOS			283
Min. Requirement	N/A	1,200	283

- 3D Seismic Survey Acquired by PGS
- Overlapped Geophysical Survey (PGS & NEOS)
- 2D Seismic Survey Acquired by PGS
- 2D Seismic Survey Acquired by Spectrum
- 2D Seismic Survey Acquired by TGS



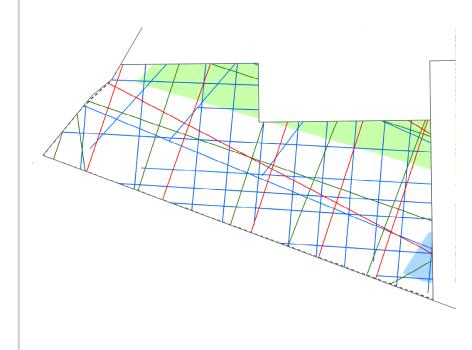
BLOCK **8** 1,400 km²

Data Type

	2D (km)	3D (km²)
PGS	625	25
Spectrum	190	232
TGS	180	
Min. Requirement	N/A	257

- 3D Seismic Survey Acquired by PGS
- 3D Seismic Survey Acquired by Spectrum
- 2D Seismic Survey Acquired by PGS
- 2D Seismic Survey Acquired by Spectrum
- 2D Seismic Survey Acquired by TGS



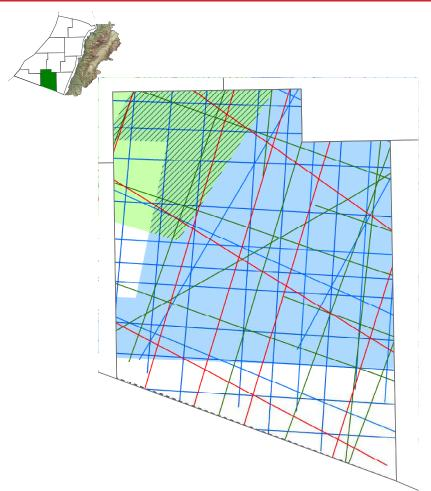


BLOCK **9** 1,742 km²

Data Type

	2D (km)	3D (km²)
PGS	882	1,263
Spectrum	399	315
TGS	290	
Min. Requirement	N/A	1,343

- 3D Seismic Survey Acquired by PGS
- 3D Seismic Survey Acquired by Spectrum
- Overlapped 3D Seismic Survey (PGS&Spectrum)
- 2D Seismic Survey Acquired by PGS
- 2D Seismic Survey Acquired by Spectrum
- 2D Seismic Survey Acquired by TGS



BLOCK **10** 1,383 km²

Data Type 2D (km) 3D (km²) Grav&Mag (km²) PGS 496 1,179 Spectrum 401 **TGS** 73 **NEOS** 230 N/A Min. Requirement 1,179 230

- 3D Seismic Survey Acquired by PGS
- Overlapped Geophysical Survey (PGS & NEOS)
- 2D Seismic Survey Acquired by PGS
- 2D Seismic Survey Acquired by Spectrum
- 2D Seismic Survey Acquired by TGS

