
Energy Storage Solutions, LLC **BoBo Energy Center:** An Estimated 1.56 Billion Battery Energy Storage (BESS) Project



PROJECT BoBo Energy Center

A PROPOSAL BY ENERGY STORAGE SOLUTIONS, LLC DANIEL SHAFFER President Energy Storage Solutions, LLC 423-341-7873 Dan@EnergyStorageSolutionsLLC.com www.EnergyStorageSolutionsLLC.com



ESS Introduction

ENERGY STORAGE SOLUTIONS, LLC

Energy Storage Solutions, LLC (ESS) a battery energy storage company (BESS) was founded by the original owners and key staff of North Carolina Renewable Energy, LLC (NCRE) an experienced and successful solar development company of solar projects in North Carolina, South Carolina, and Virginia.

With NCRE under our control for 10 years, the solar pipeline grew to over 3.5 Gigawatts AC, from Greenfields to NTP to COD, becoming one of the largest Solar Developers east of the Mississippi River.

BoBo Energy Center

Project Outline



Energy Storage Solutions, LLC (ESS) proposes to build a 520MW ac/2080MWh Energy Center to be located 1600 feet from the Robinson Nuclear Power Plant outside of Hartsville SC, off the BoBo Newsom Highway. There are five separate Transmission Lines either crossing the site or adjoining this site. The nuclear Power Plant is owned and operated by Duke Energy Progress, it is a Combustion Turbine Plant-759MW reactor facility.

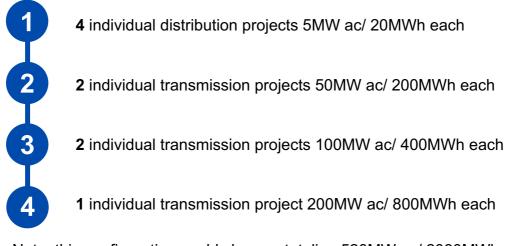
The property is 30 acres in size (owned by an affiliate Goforth Solar, LLC of ESS), less the transmission right-a-ways leaving approximately 26 buildable acres, it is lightly forested and overall flat. The main access road BoBo Newsom Highway is a paved four lane road. There are no wetland or flood areas on the property.

O19-00-03-030, North Hartsville, SC2 Picerid Dtps://app.regrid.com/us/sc/darlington/north-hartsville/S128 Picerial Diagram Diagram

In: 29550, Census Tract 102, North Hartsville, Darlington County, South Carolina

Less than a mile down the Highway is a Duke Energy Progress Sub-Station suitable for 4 small 5MW ac/20MWh distribution Energy Storage Projects that ESS plans to build, three phase electric power lines also service this site.

BoBo Energy Storage Projects:





Note: this configuration could change; totaling 520MW ac/ 2080MWh.

Possible accelerated Queue Position:

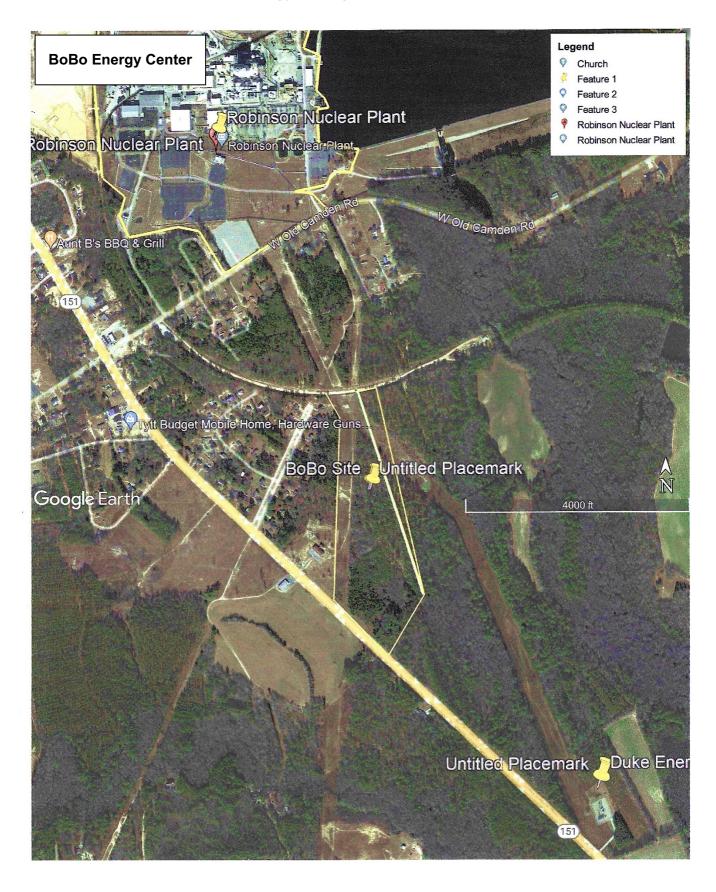
This nuclear Power Plant sits at the end of a number of "constrained" transmission lines, they run from South Carolina northward along Interstate 1-95 into North Carolina, the upgrade cost to Duke Energy progress has been estimated to exceed \$238,000,000. ESS currently owns numerous sites along these constrained transmission lines. If ESS were to build a number of large Energy Centers along these constrained transmission lines, it would allow the Utility to manage their energy systems and alleviate the need for this expensive transmission upgrade.

Under the circumstances, ESS could propose building such Energy Centers (3 or 4 of them) at ESS's expense and receive a positive response from Duke Energy Progress, saving Duke the expense of the transmission upgrade, allowing them to simply manage their energy more efficiently.

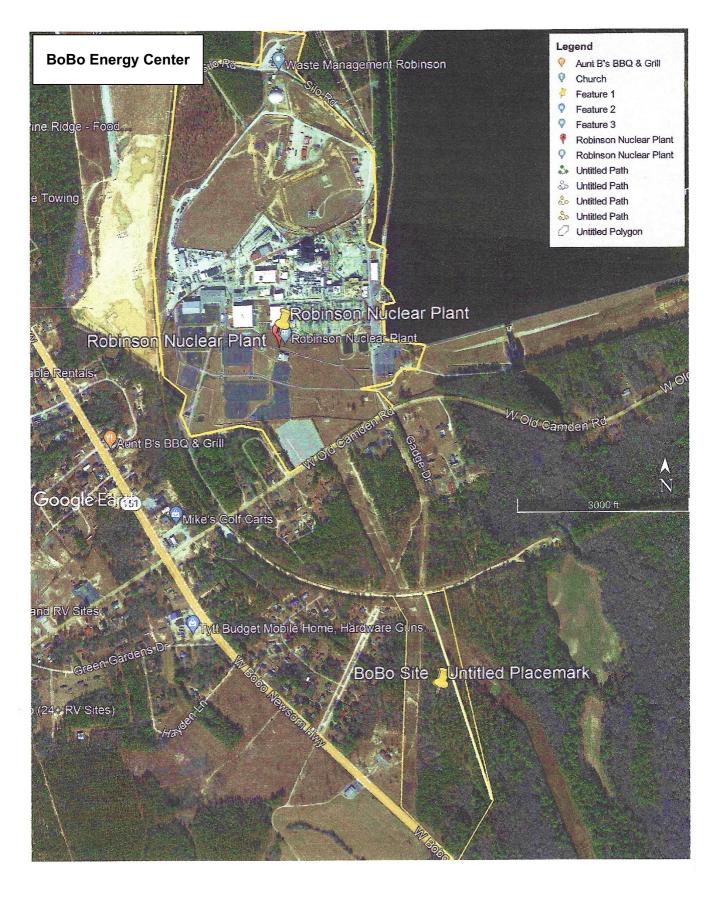




Energy Storage Solutions, LLC



Energy Storage Solutions, LLC



Parcel Data Fields:

Parcel ID: Owner Name: Parcel Address Zip Code: Parcel Use	019-00-03-030 DAUGHTRIDGE JR CB 29550 COMMERCIAL AG	Mailing Address City: Mailing Address State: Primary Address Source: Legal Description:	ROCKY MOUNT NC county TRACT 17.98 AC TRACT 21.38 AC
Description:	COMMERCIAE AG	Legal Description	TRACT 313.32 AC
Regrid Calculated	0	Latitude:	34.390166
Total Address		Longitude:	-80.154158
Count:		Census 2020 Tract:	45031010200
Regrid Calculated	424	Census 2020 Block:	450310102001033
Building Footprint Square Feet:		Census 2020	450310102001
Regrid Calculated	1	Blockgroup:	20.0254103220
Building Count:	-	County-Provided Acres:	29.8254193229
Cropland Data	[[142, 38.8], [190, 15.7], [152, 14.2], [37,	District:	9-F
Layer Raw Values:	14.2], [176, 6.7], [61, 4.5], [141, 1.5], [5,	C1:	AG
	1.5], [2, 1.5], [1, 1.5]]	C2:	MV
Cropland Data	Evergreen Forest	Command:	DARLINGTON COUNTY
Layer Majority Category:		Deed Book:	1085
Cropland Data	38.8	Deed Page:	4260
Layer Majority	30.0	Deed Acres:	30.15
Percent:		Bed:	0.0
Cropland Data	2020	Bath:	0.0
Layer Date:		Pool:	0.0
Land Use Code:	8100.0	Calculated Acres:	29.81296
Activity:	man and the second s	Calculated Parcel Sq Ft:	1298680
Land Use Code Description:	Farming, tilling, plowing, harvesting, or related	Federal Oualified	Νο
Activity:	related	Opportunity Zone:	110
Land Use Code: Function:	9100.0	LL_UUID:	10913cb7-59e4-45c9-9668- d9737d2ca7bd
Land Use Code Description: Function:	Crop production		
Land Use Code:	3000.0		



DANIEL SHAFFER President

Energy Storage Solutions, LLC 423-341-7873 Dan@EnergyStorageSolutionsLLC.com www.EnergyStorageSolutionsLLC.com 4462 Meadowbrook Rd Rocky Mount NC 27801