Appendix B-11: Revised North Broadway Stage 2 Concept Design Package

NORTH BROADWAY. YONKERS, NY

PHASE 2 - CONCEPT DESIGN PACKAGE

07.20.2022

S9ARCHITECTURE



NORTH BROADWAY, YONKERS

S9ARCHITECTURE

SITE AERIAL 07.20.2022 | P. 2

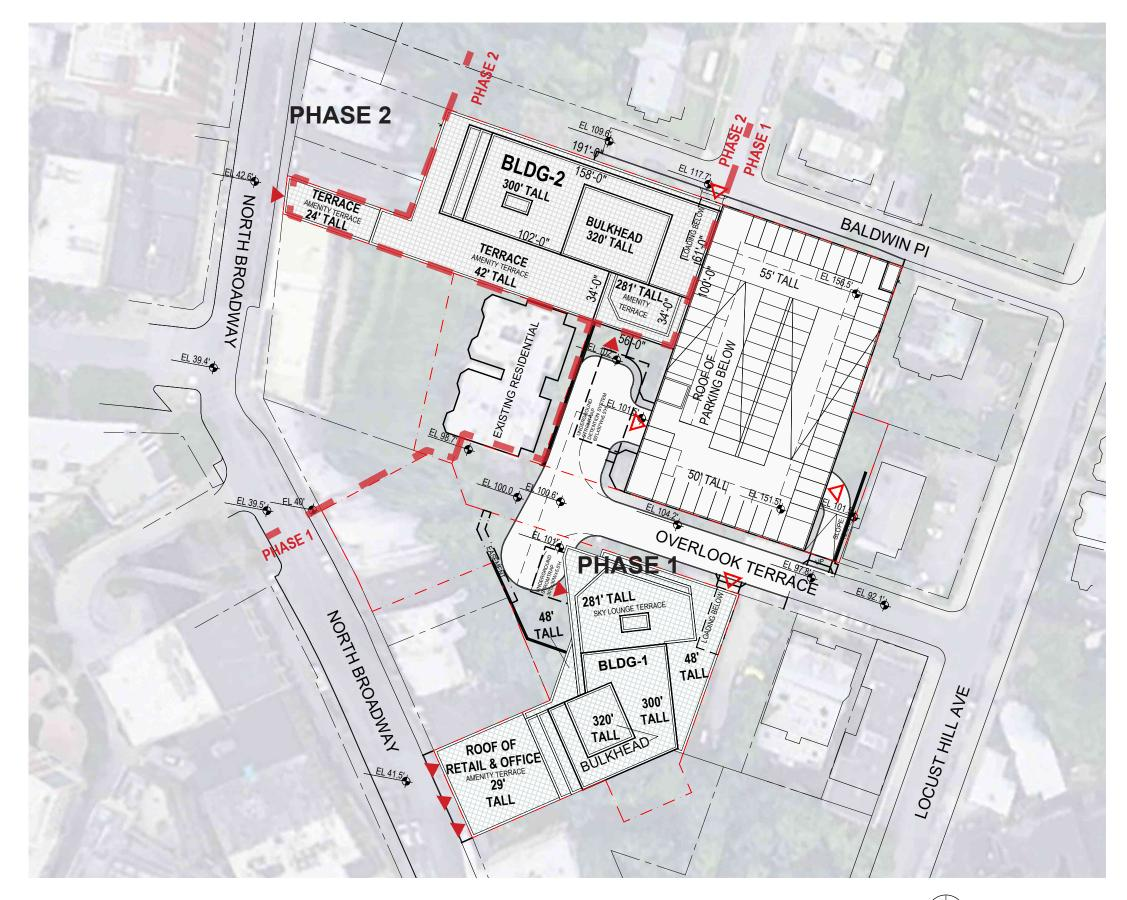


NORTH BROADWAY, YONKERS

S9ARCHITECTURE

SITE AERIAL PHASE 2 07.20.2022 | P. 3

NORTH BROADWAY

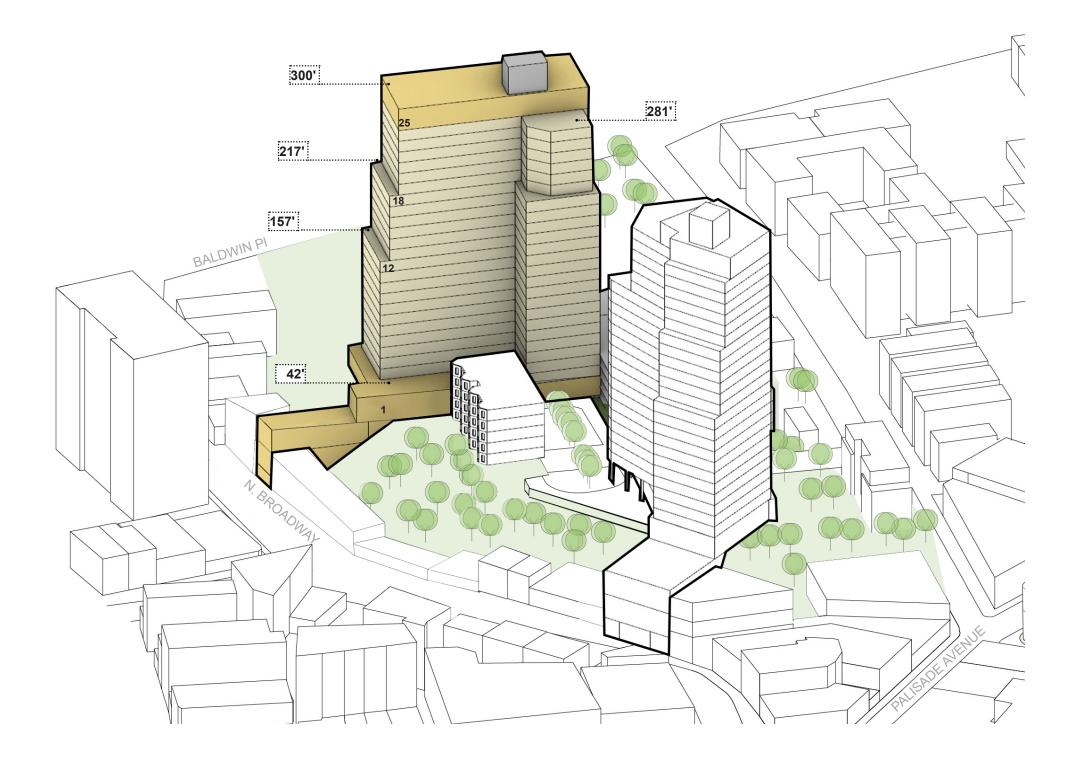


NOTE: THE FOLLOWING CONCEPTUAL DRAWINGS ARE FOR PLANNING PURPOSES ONLY. THE CONCEPTUAL BUILDING DESIGN COMPLIES WITH THE PROPOSED ZONING PETITION AND MUST BE REVERIFIED ONCE A FORMAL REZONING IS ADOPTED. STRUCTURE, MEP AND LANDSCAPE SHOWN FOR CONCEPT AND MUST BE VERIFIED AND COORDINATED WITH THE BUILDING CODE DURING THE SITE PLAN APPROVAL PROCESS. LOCATIONS OF MECHANICAL SHAFTS ARE TO BE DETERMINED. STAIRS ARE FOR ILLUSTRATIVE PURPOSES ONLY AND TO BE REVISED TO MEET EGRESS REQUIREMENTS.

NORTH BROADWAY, YONKERS

S9ARCHITECTURE





NORTH BROADWAY, YONKERS

S9ARCHITECTURE



RESI AMENITY/ LOBBY




PHASE 2 - PROGRAMMATIC MASSING DIAGRAM



NORTH BROADWAY, YONKERS **S9**ARCHITECTURE

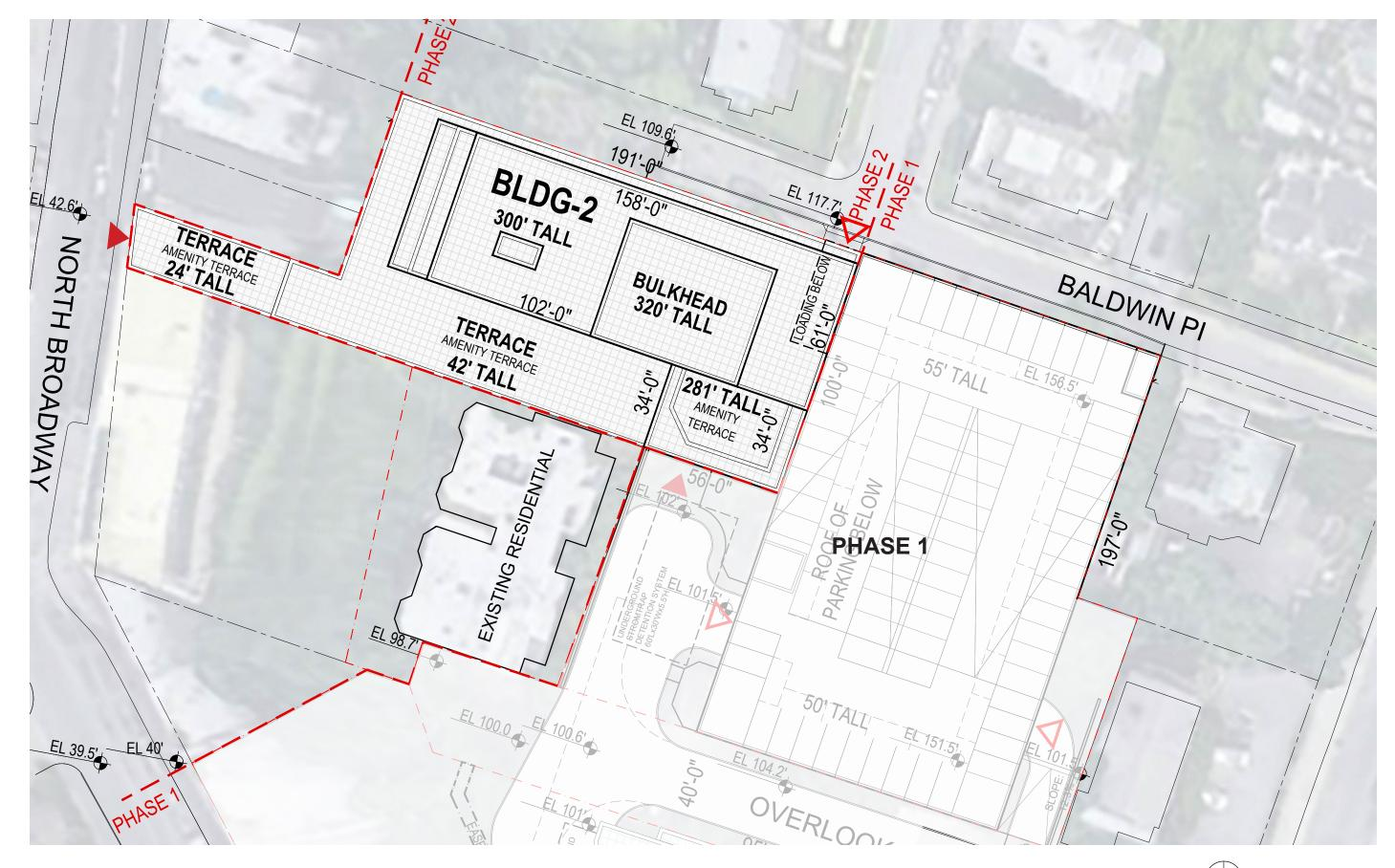
PHASE 2 - STREET VIEW LOOKING EAST FROM MANOR HOUSE SQUARE 07.20.2022 | P. 6



NORTH BROADWAY, YONKERS

S9ARCHITECTURE

PHASE 2 - AREAL VIEW LOOKING EAST 07.20.2022 | P. 7

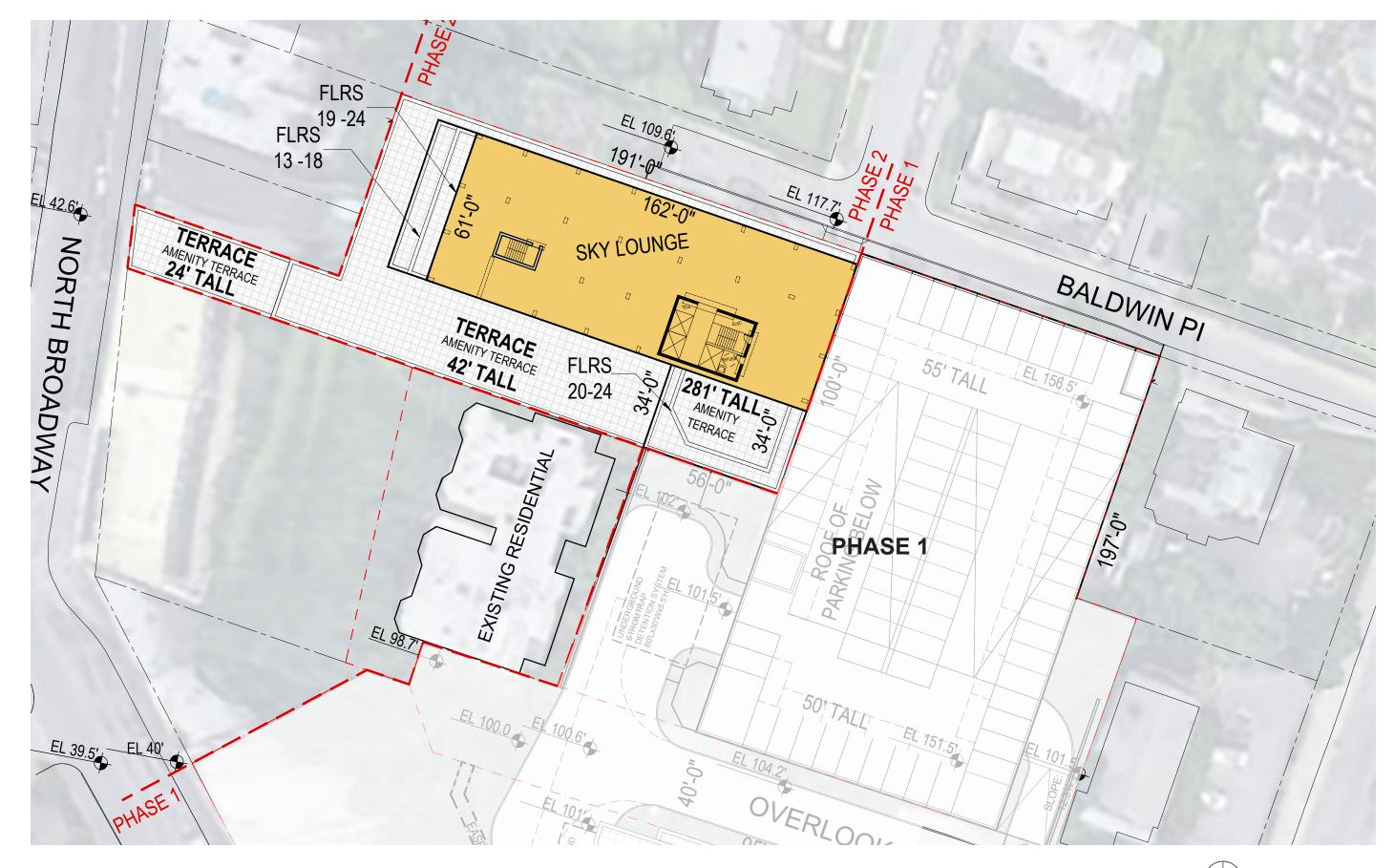


NORTH BROADWAY, YONKERS

S9ARCHITECTURE

) SCALE : 1/32" = 1-0"

PHASE 2 - ROOF PLAN 07.20.2022 | P. 8

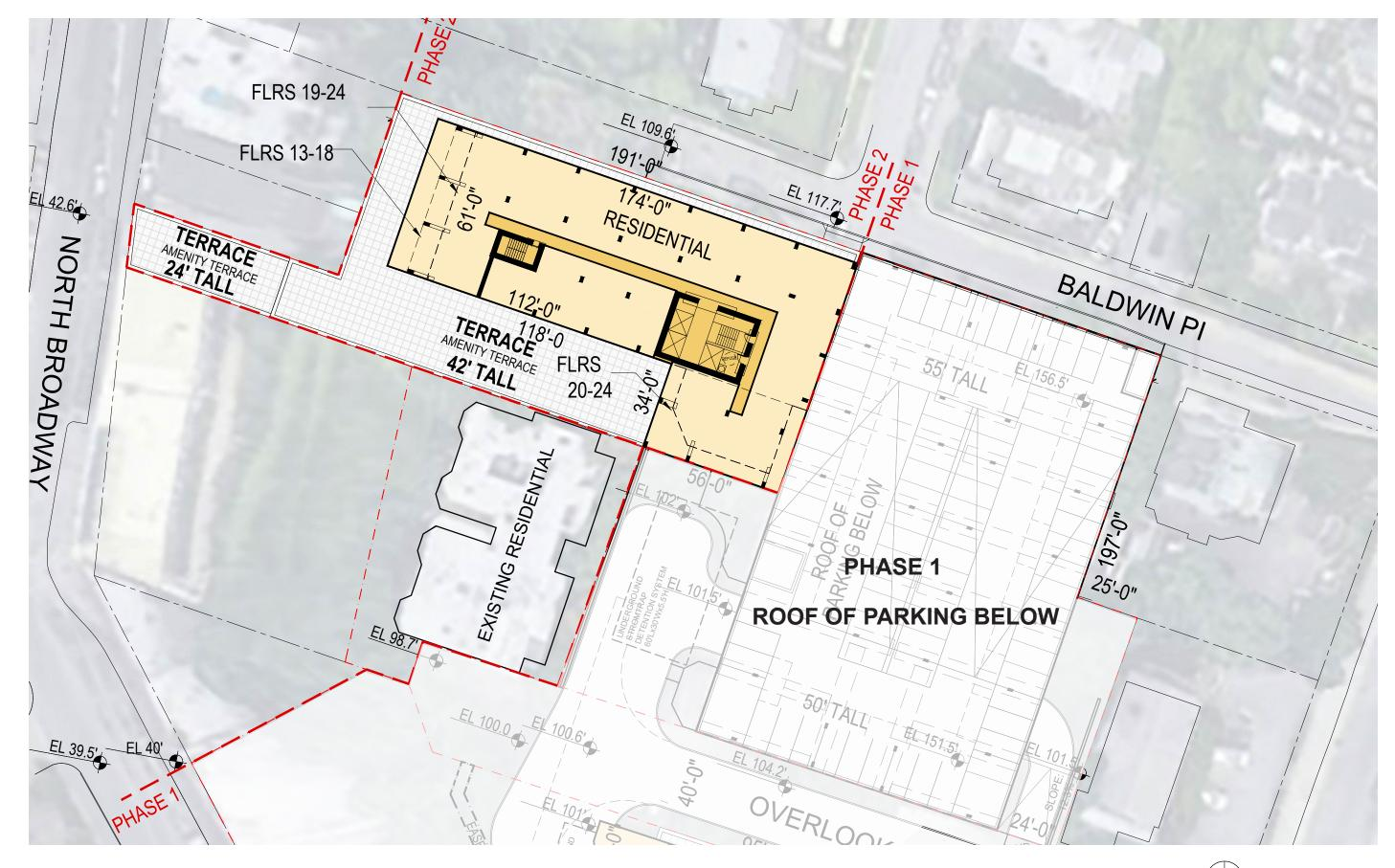


NORTH BROADWAY, YONKERS

S9ARCHITECTURE

) SCALE : 1/32" = 1-0"

PHASE 2 - SKY LOUNGE 07.20.2022 | P. 9

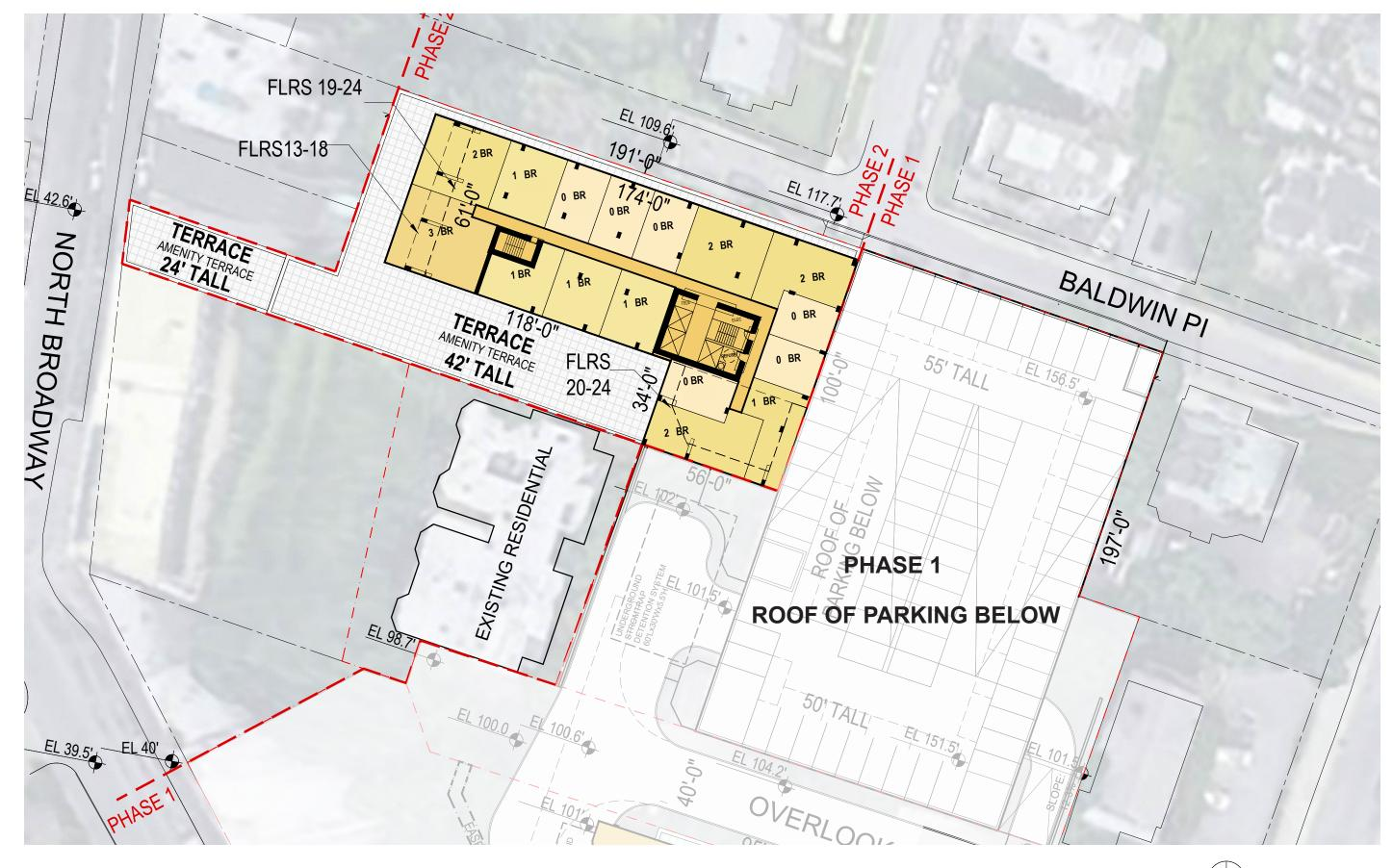


NORTH BROADWAY, YONKERS

S9ARCHITECTURE

PHASE 2 - TOWER PLAN

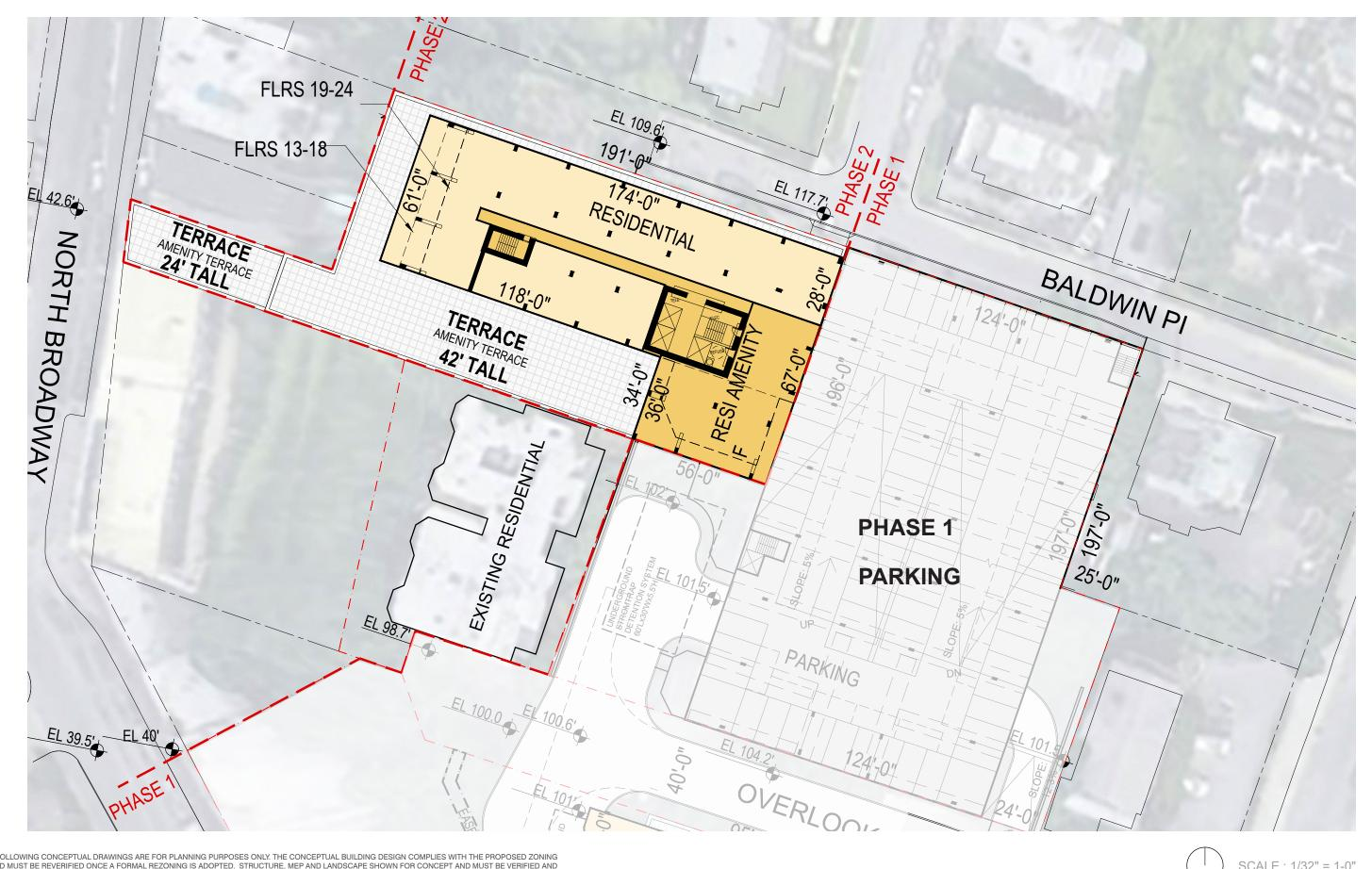
SCALE : 1/32" = 1-0"



NORTH BROADWAY, YONKERS

S9ARCHITECTURE

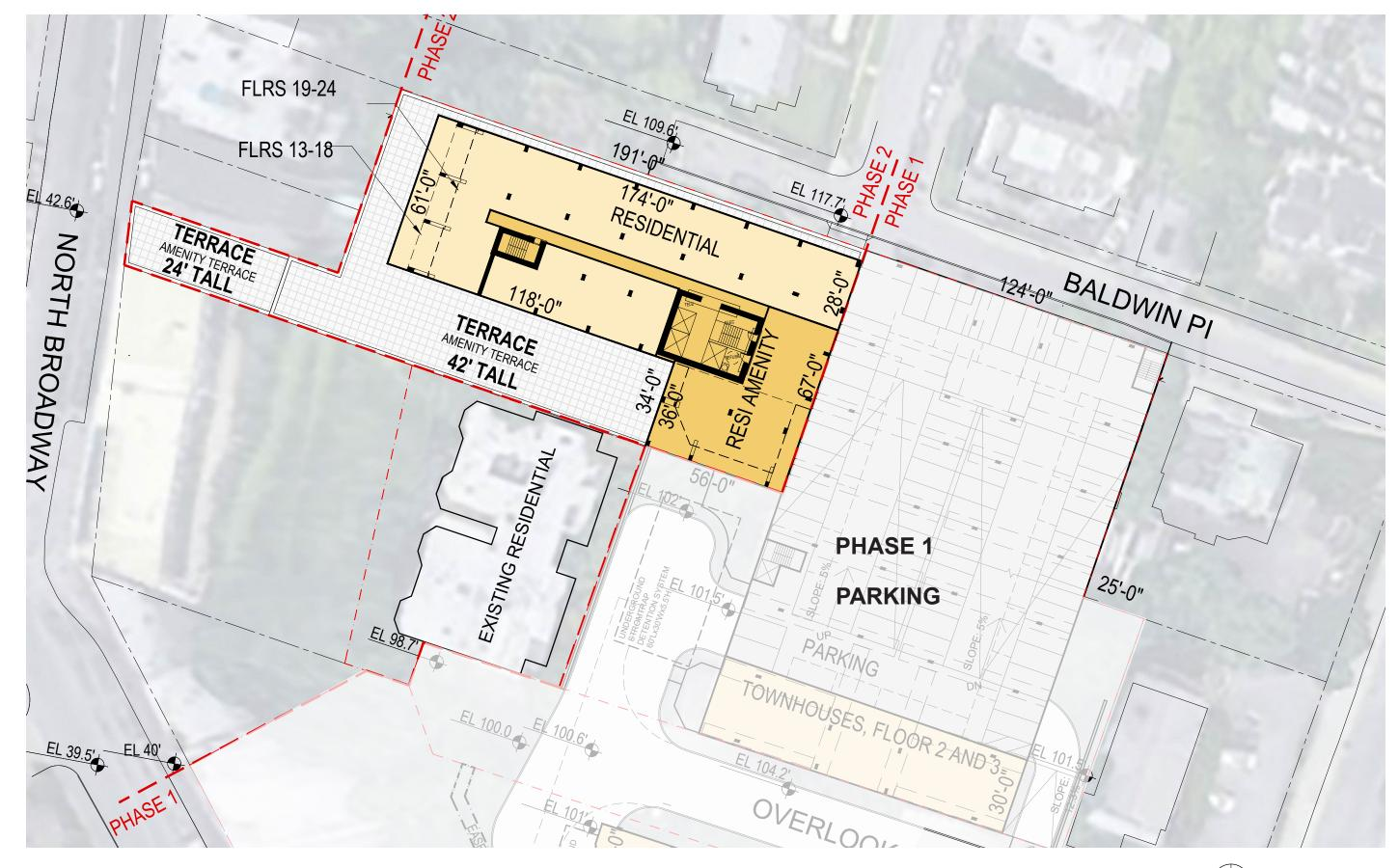
SCALE : 1/32" = 1-0" PHASE 2 - BLOCKING PLAN 07.20.2022 | P. 11



NORTH BROADWAY, YONKERS

S9ARCHITECTURE

SCALE : 1/32" = 1-0" PHASE 2 - MID-RISE PLAN

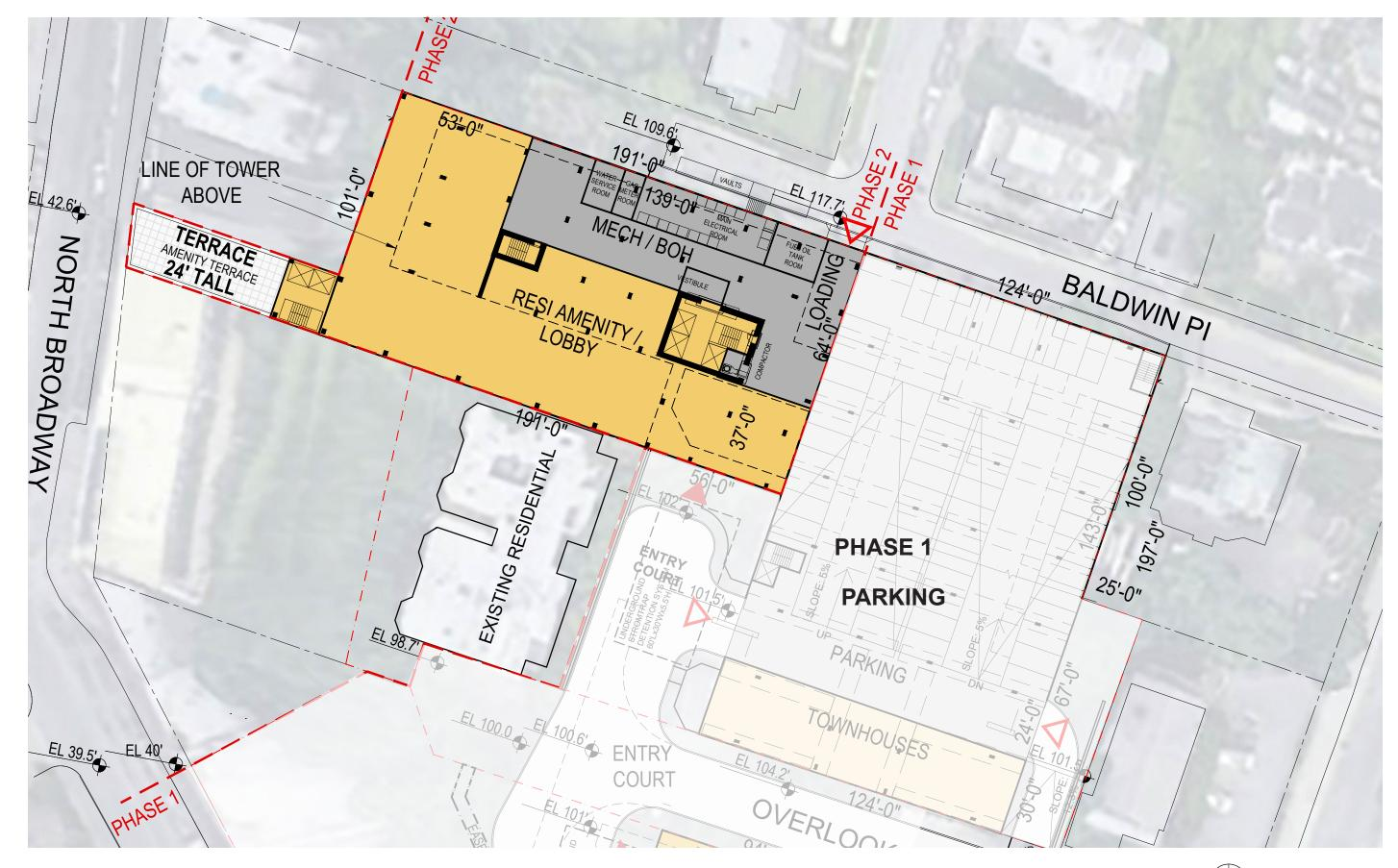


NORTH BROADWAY, YONKERS

S9ARCHITECTURE

SCALE : 1/32" = 1-0"

PHASE 2 - MID-RISE PLAN FLOOR 2 AND 3

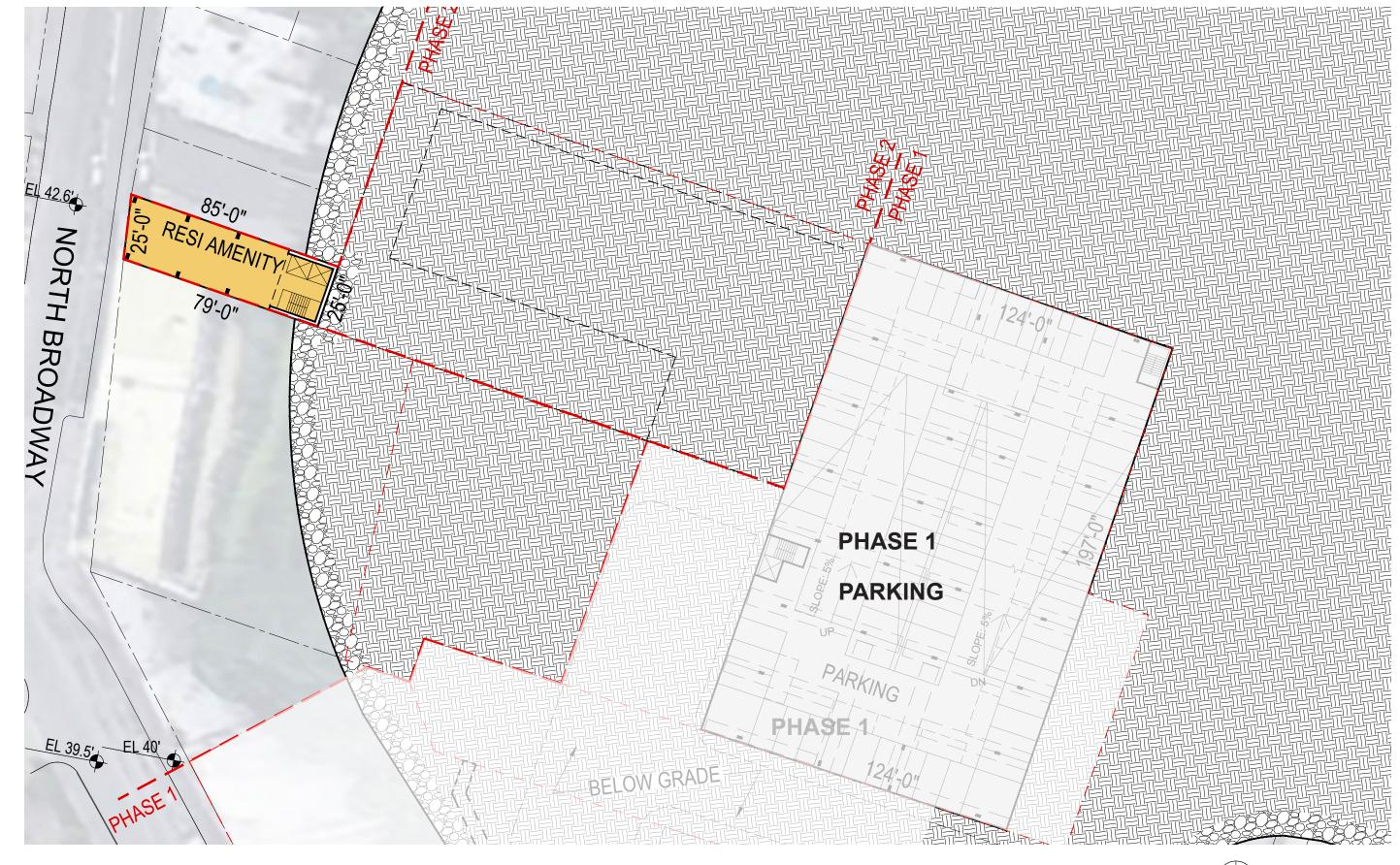


NORTH BROADWAY, YONKERS

S9ARCHITECTURE

SCALE : 1/32" = 1-0"

PHASE 2 - GROUND FLOOR PLAN

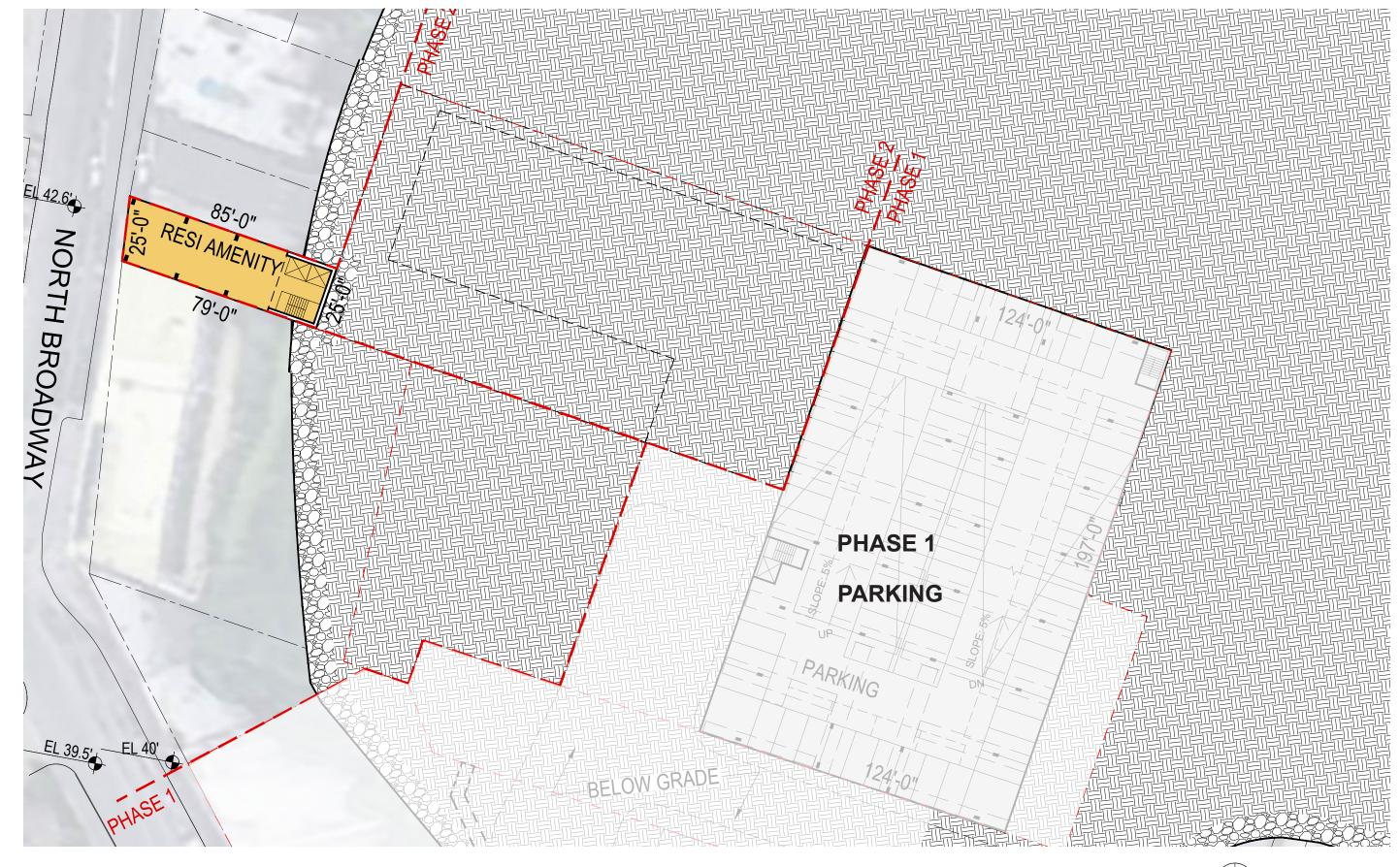


NORTH BROADWAY, YONKERS

S9ARCHITECTURE

SCALE : 1/32" = 1-0"

PHASE 2 - LEVEL -1 07.20.2022 | P. 15

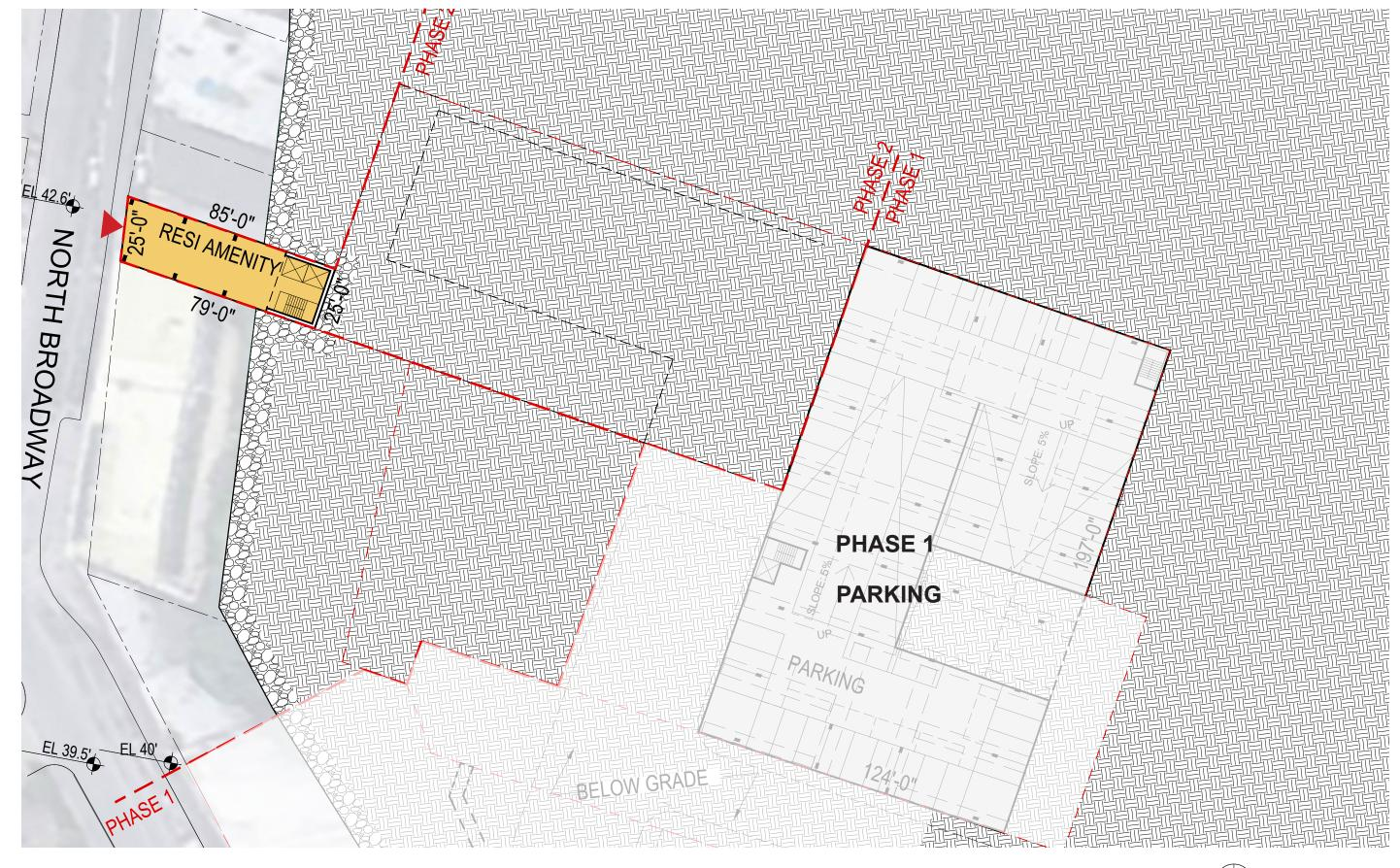


NORTH BROADWAY, YONKERS

S9ARCHITECTURE

SCALE : 1/32" = 1-0"

PHASE 2 - LEVEL -2 07.20.2022 | P. 16

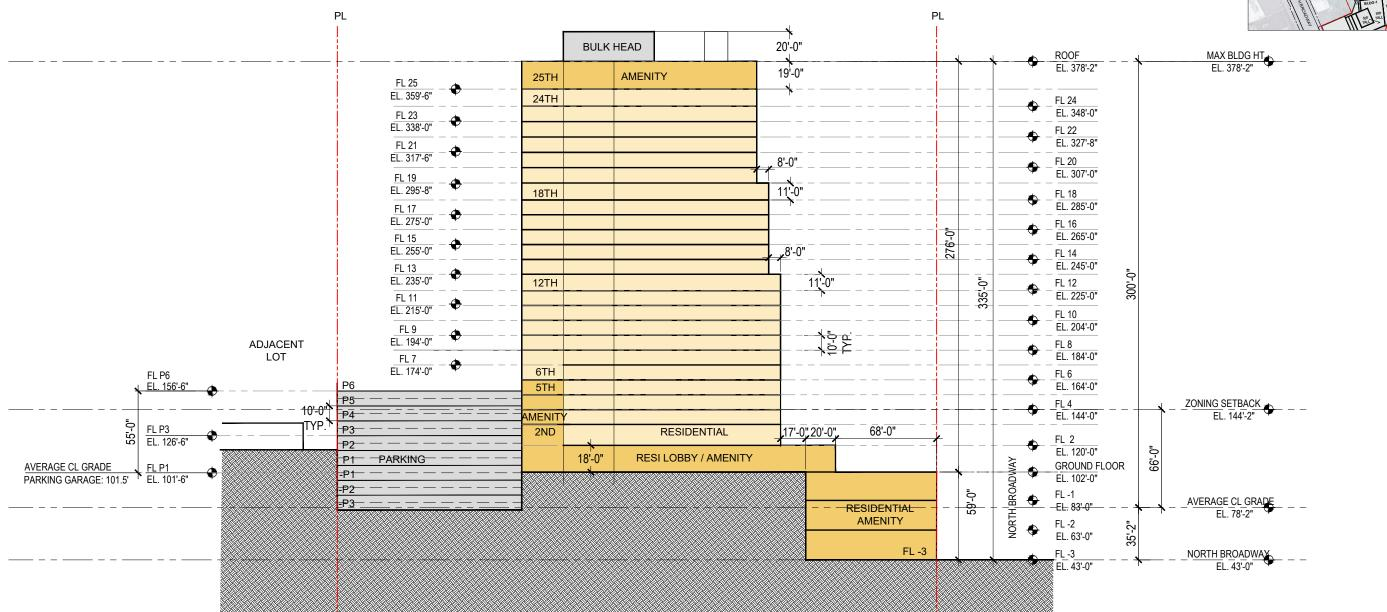


NORTH BROADWAY, YONKERS

S9ARCHITECTURE

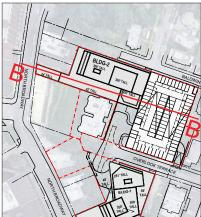
SCALE : 1/32" = 1-0"

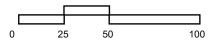
PHASE 2 - LEVEL -3



NORTH BROADWAY, YONKERS

S9ARCHITECTURE





SCALE: 1/48"=1' PHASE 2 - SECTION B-B 07.20.2022 | P. 18

© 2022 All Rights Reserved. S9 Architecture and Engineering, PC. This document and the ideas incorporated herein, as an instrument of professional service, is the property of S9 and is not be used, reproduced or transmitted, in whole or in part, in any form or by any means without the prior written authorization of S9.

