CHICKEN ISLAND. YONKERS, NY

PHASE 2 - CONCEPT DESIGN PACKAGE

05.11.2021

S9ARCHITECTURE



YONKERS | CHICKEN ISLAND **S9**ARCHITECTURE

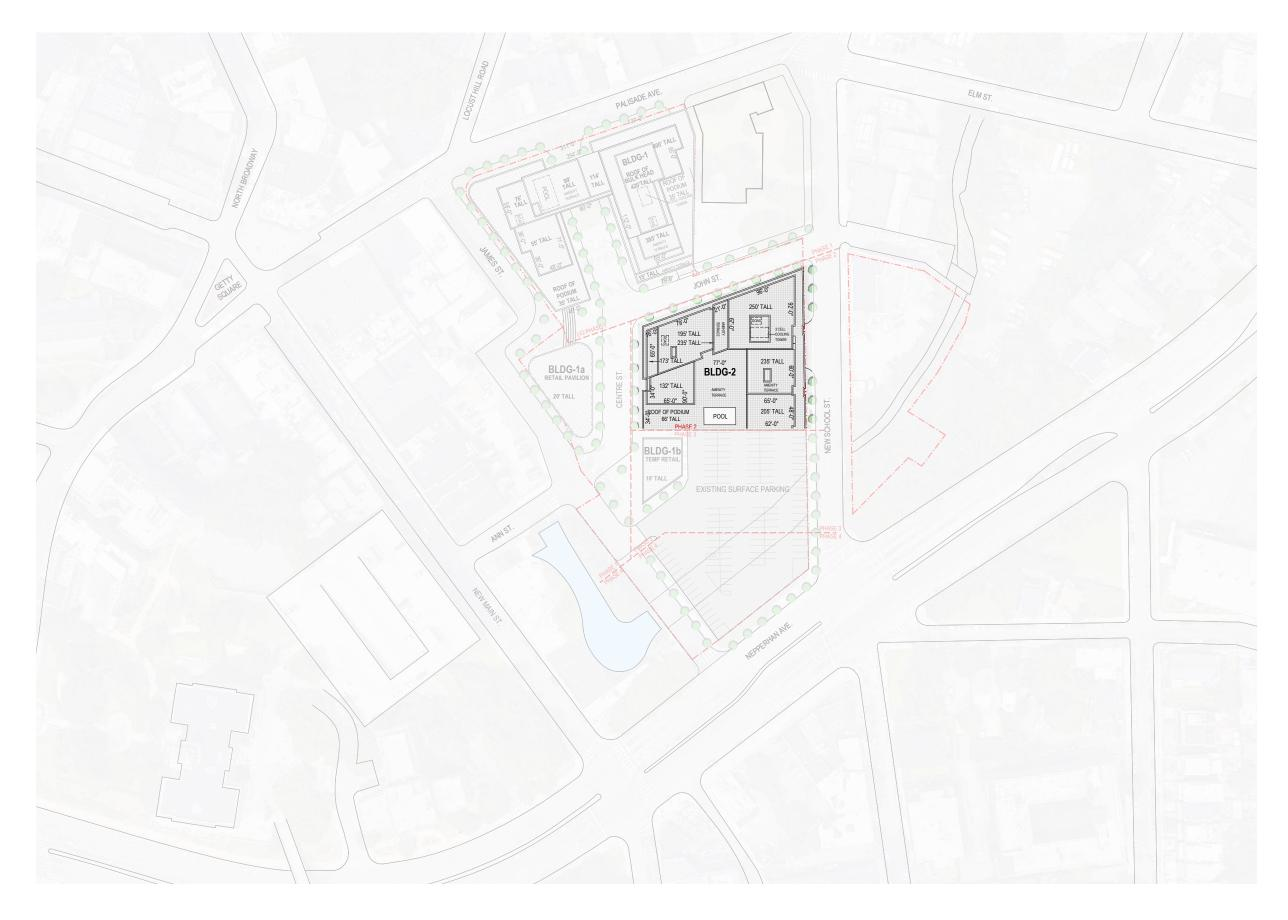
SITE AERIAL 05.11.2021 | P. 2



YONKERS | CHICKEN ISLAND

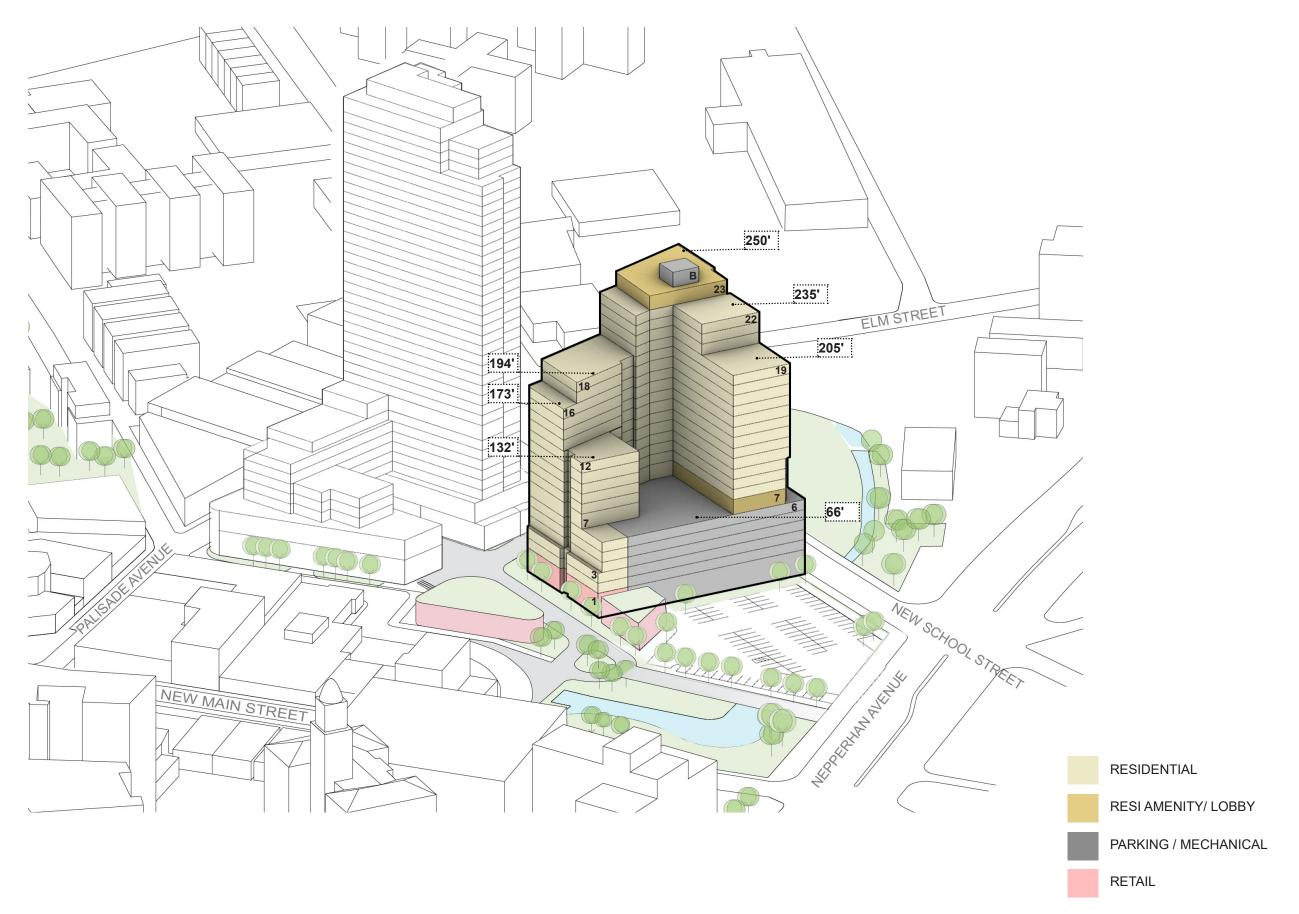
S9ARCHITECTURE

SITE AERIAL PHASE 2 05.11.2021 | P. 3



YONKERS | CHICKEN ISLAND S9ARCHITECTURE

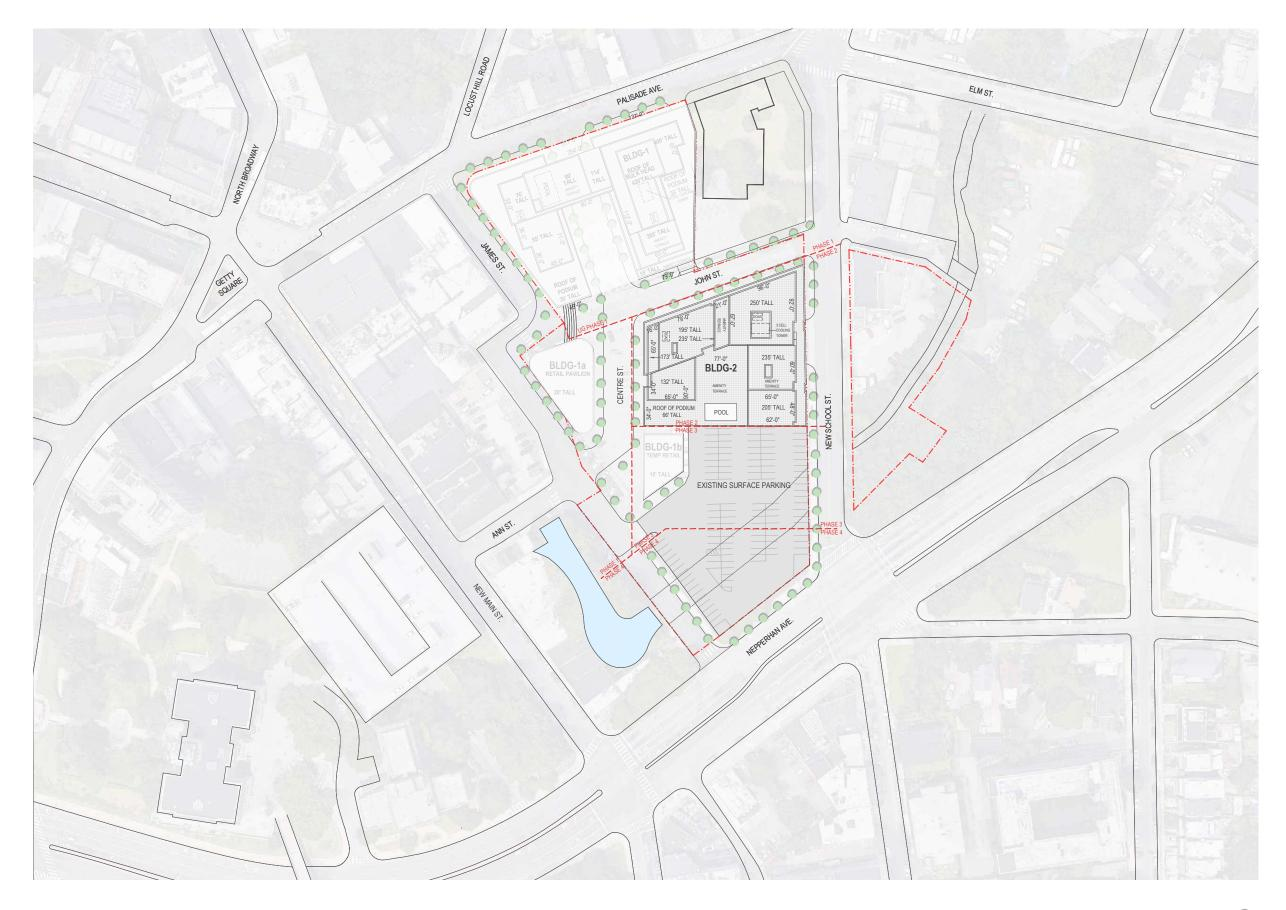
SITE PLAN PHASE 2 05.11.2021 | P. 4



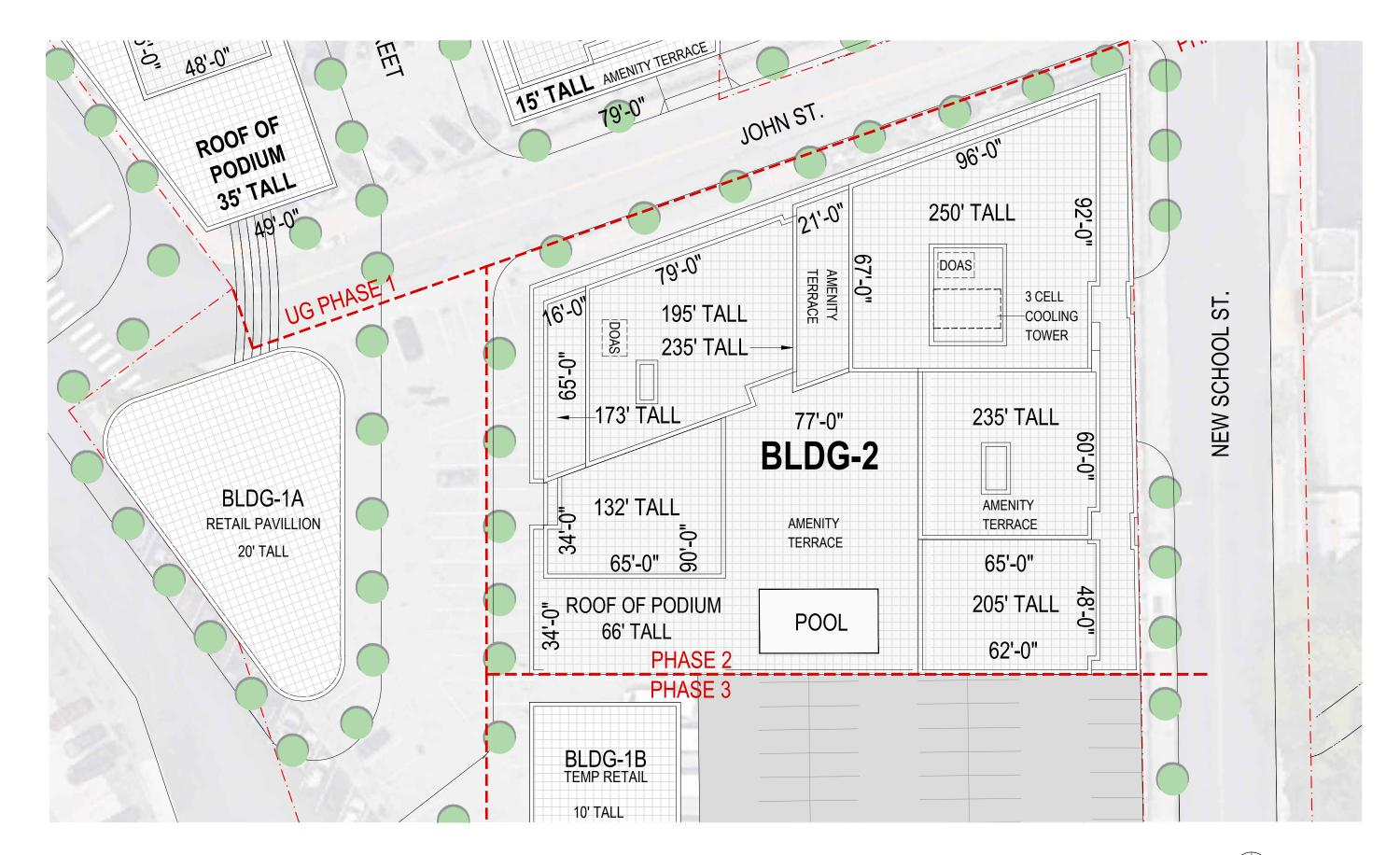
YONKERS | CHICKEN ISLAND S9ARCHITECTURE PHASE 2 - PROGRAMATIC MASSING DIAGRAM 05.11.2021 | P. 5



YONKERS | CHICKEN ISLAND S9ARCHITECTURE PHASE 2 - RENDERING VIEW LOOKING NORTH-EAST 05.11.2021 | P. 6

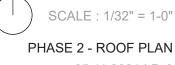


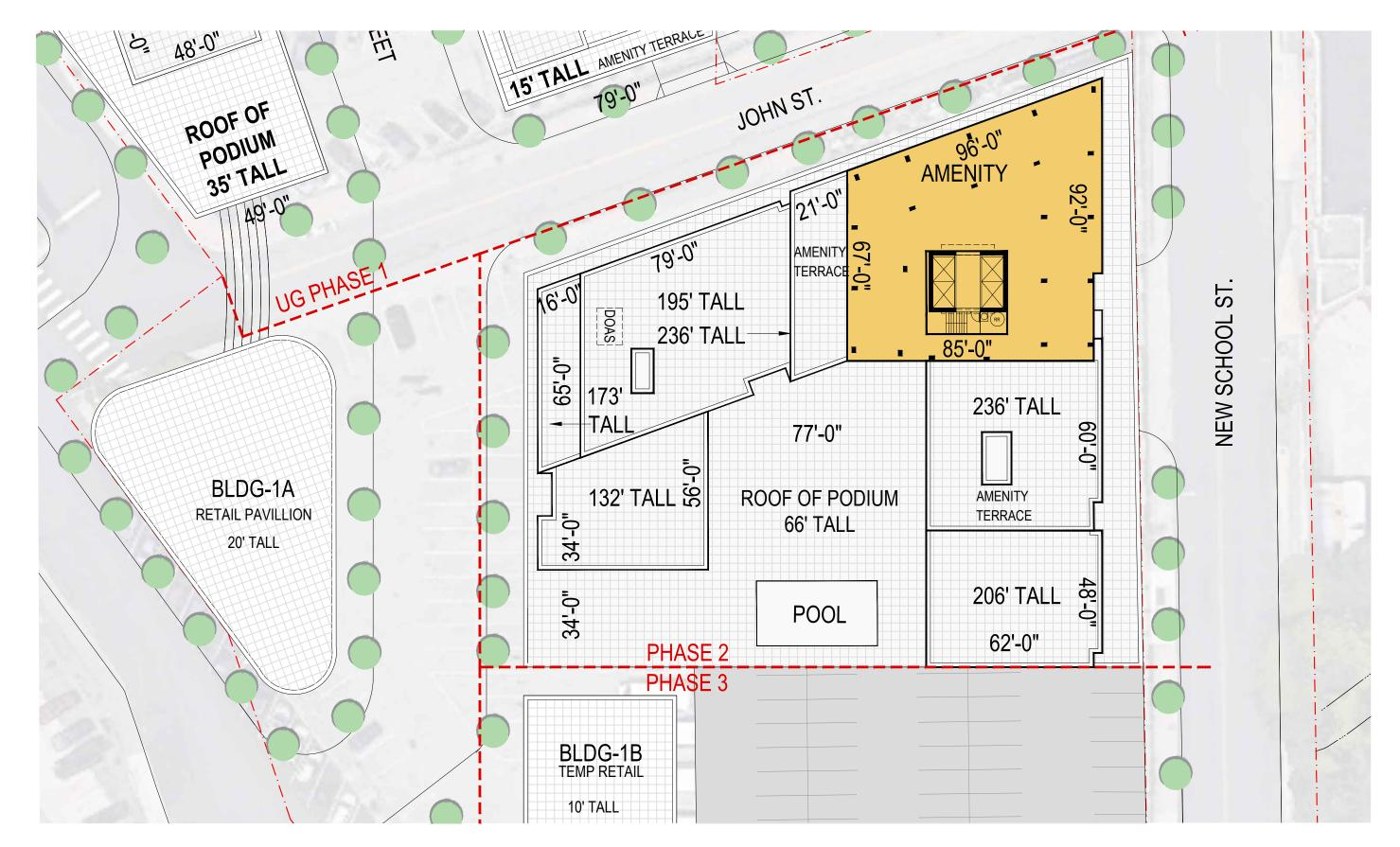
YONKERS | CHICKEN ISLAND S9ARCHITECTURE PHASE 2 KEY PLAN 05.11.2021 | P. 7



YONKERS | CHICKEN ISLAND

S9ARCHITECTURE

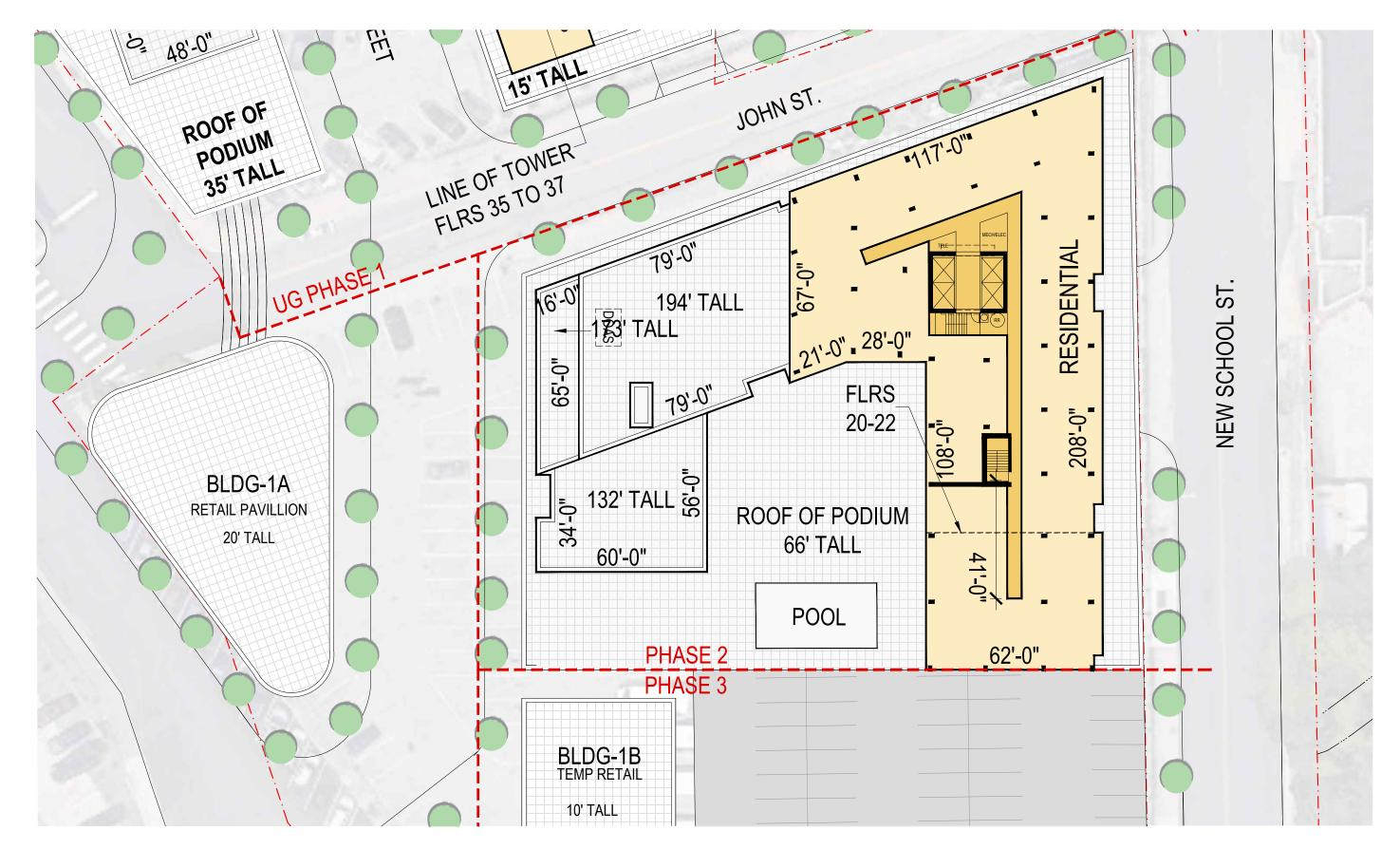




YONKERS | CHICKEN ISLAND

S9ARCHITECTURE

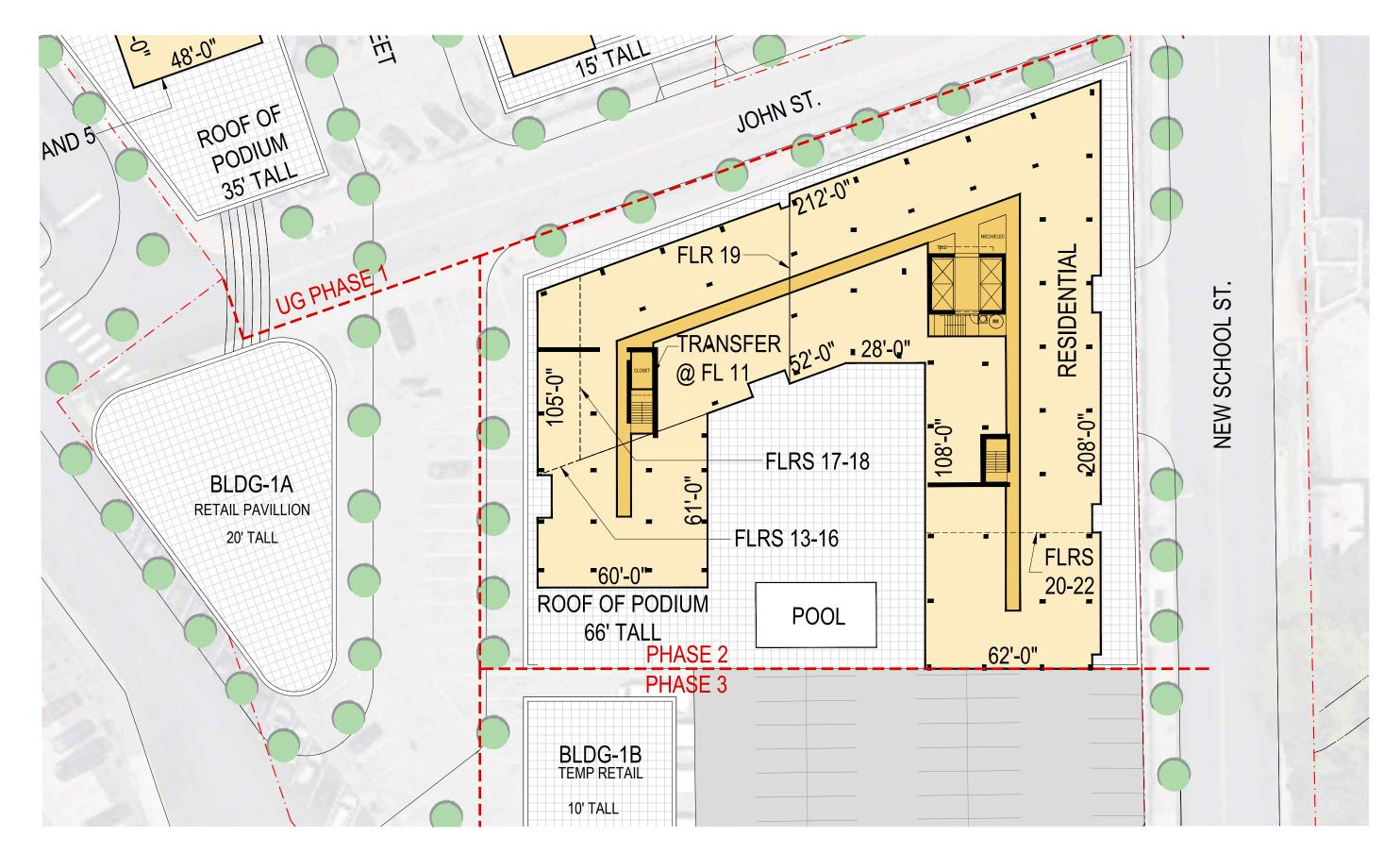




YONKERS | CHICKEN ISLAND

S9ARCHITECTURE





YONKERS | CHICKEN ISLAND

S9ARCHITECTURE

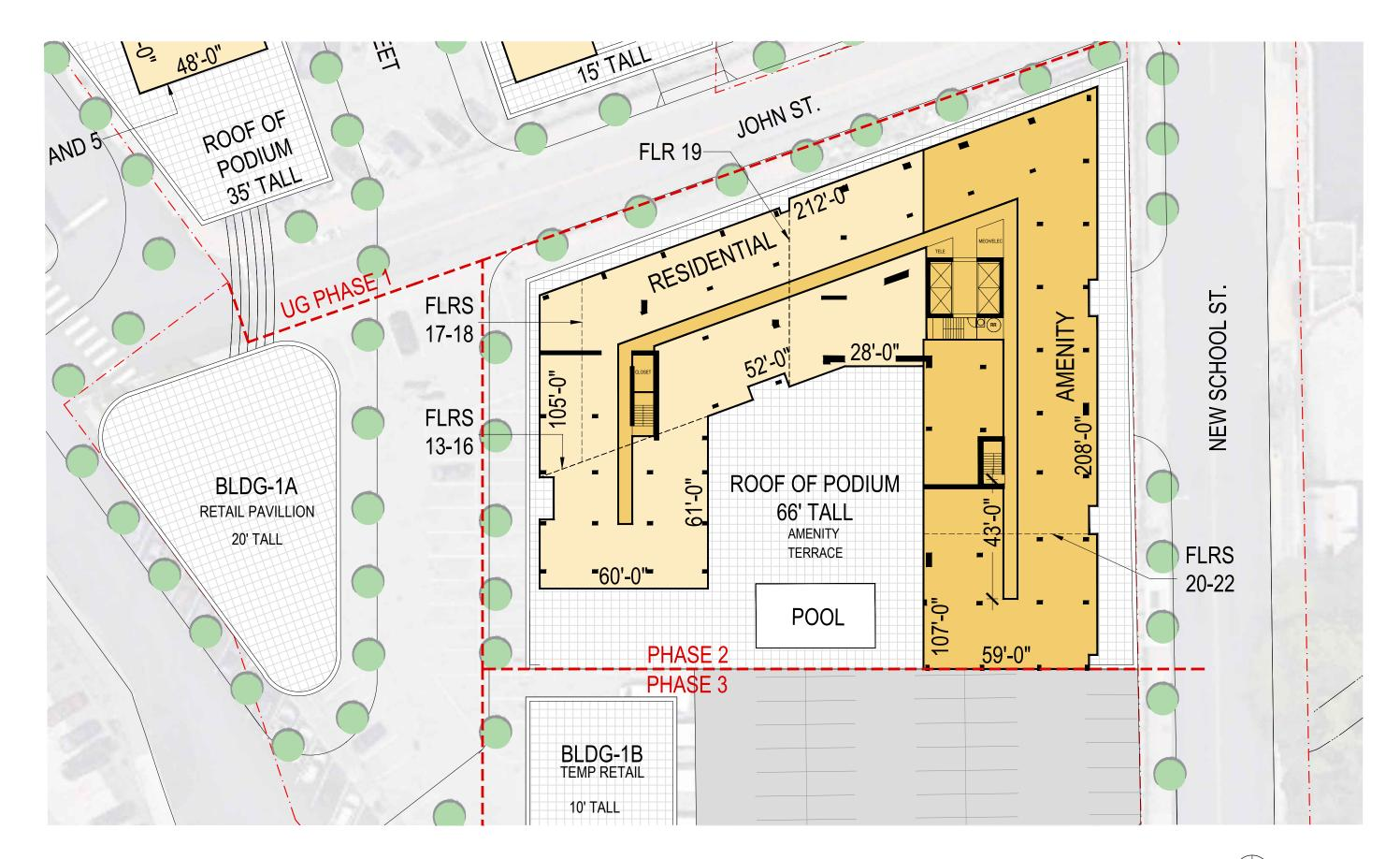
SCALE : 1/32" = 1-0" PHASE 2 - MID RISE PLAN 05.11.2021 | P. 11



YONKERS | CHICKEN ISLAND

S9ARCHITECTURE

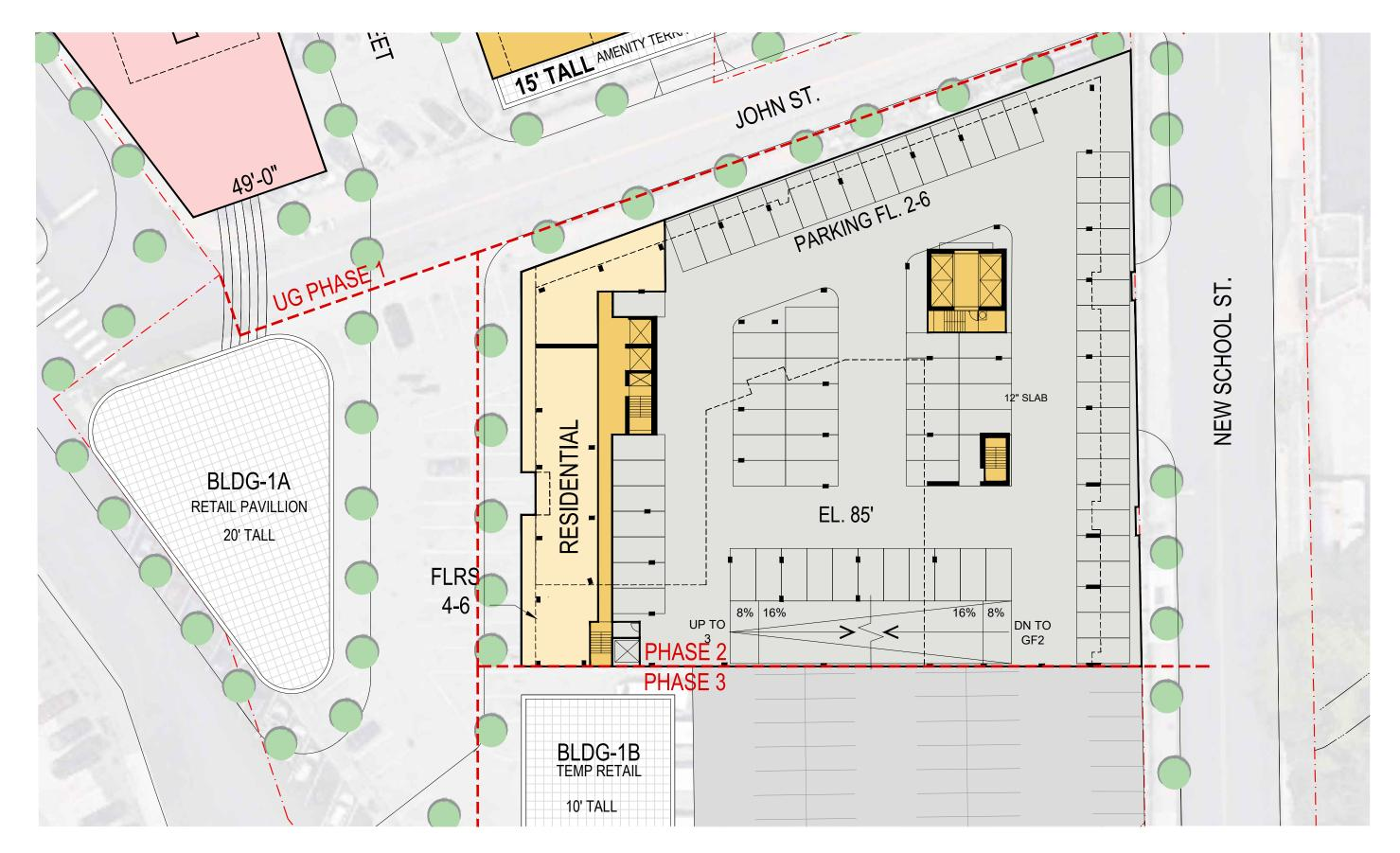
SCALE : 1/32" = 1-0" PHASE 2 - BLOCKING PLAN 05.11.2021 | P. 12



YONKERS | CHICKEN ISLAND

S9ARCHITECTURE

PHASE 2 - 7TH FLOOR AMENITY PLAN



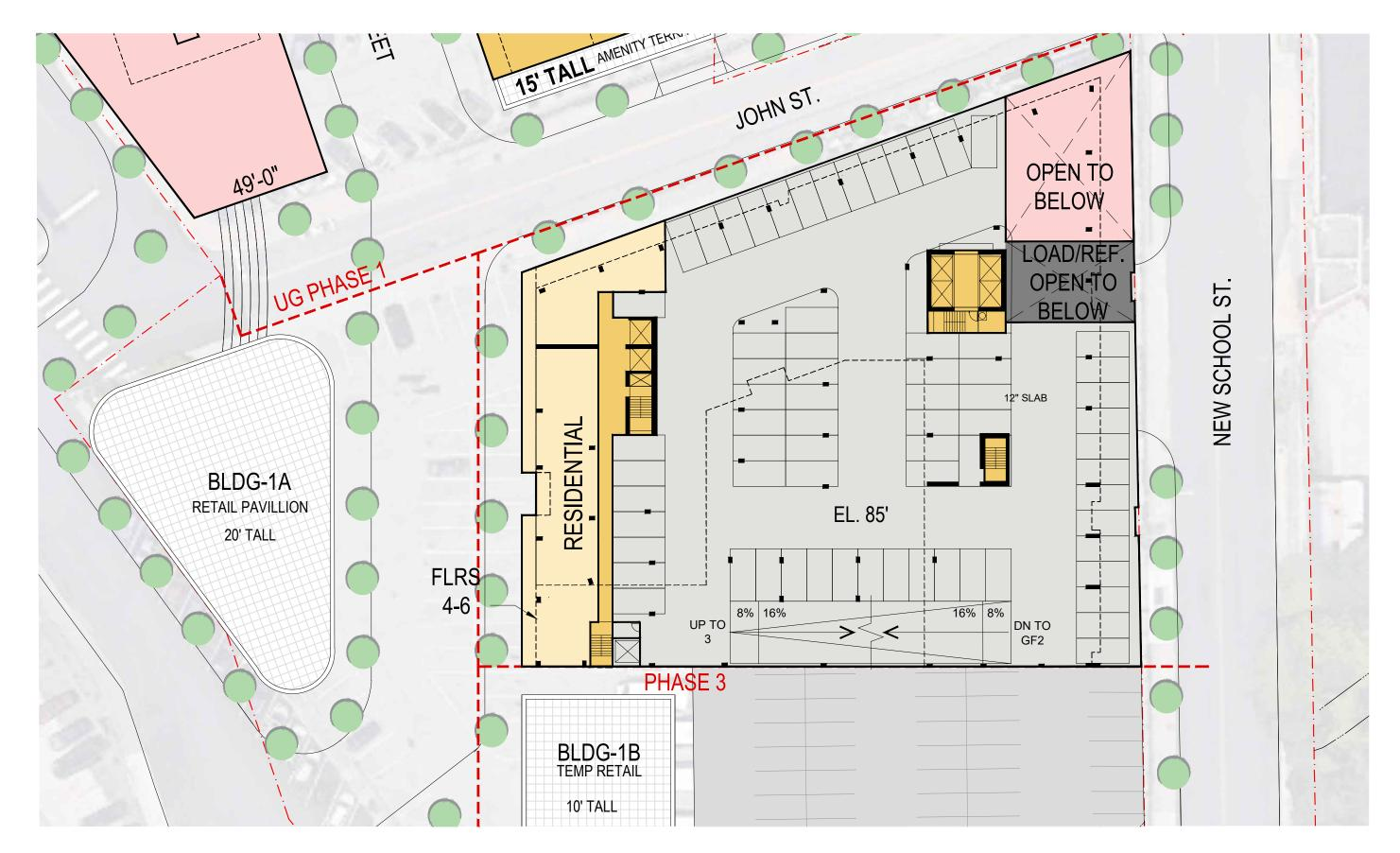
YONKERS | CHICKEN ISLAND

S9ARCHITECTURE



SCALE : 1/32" = 1-0"

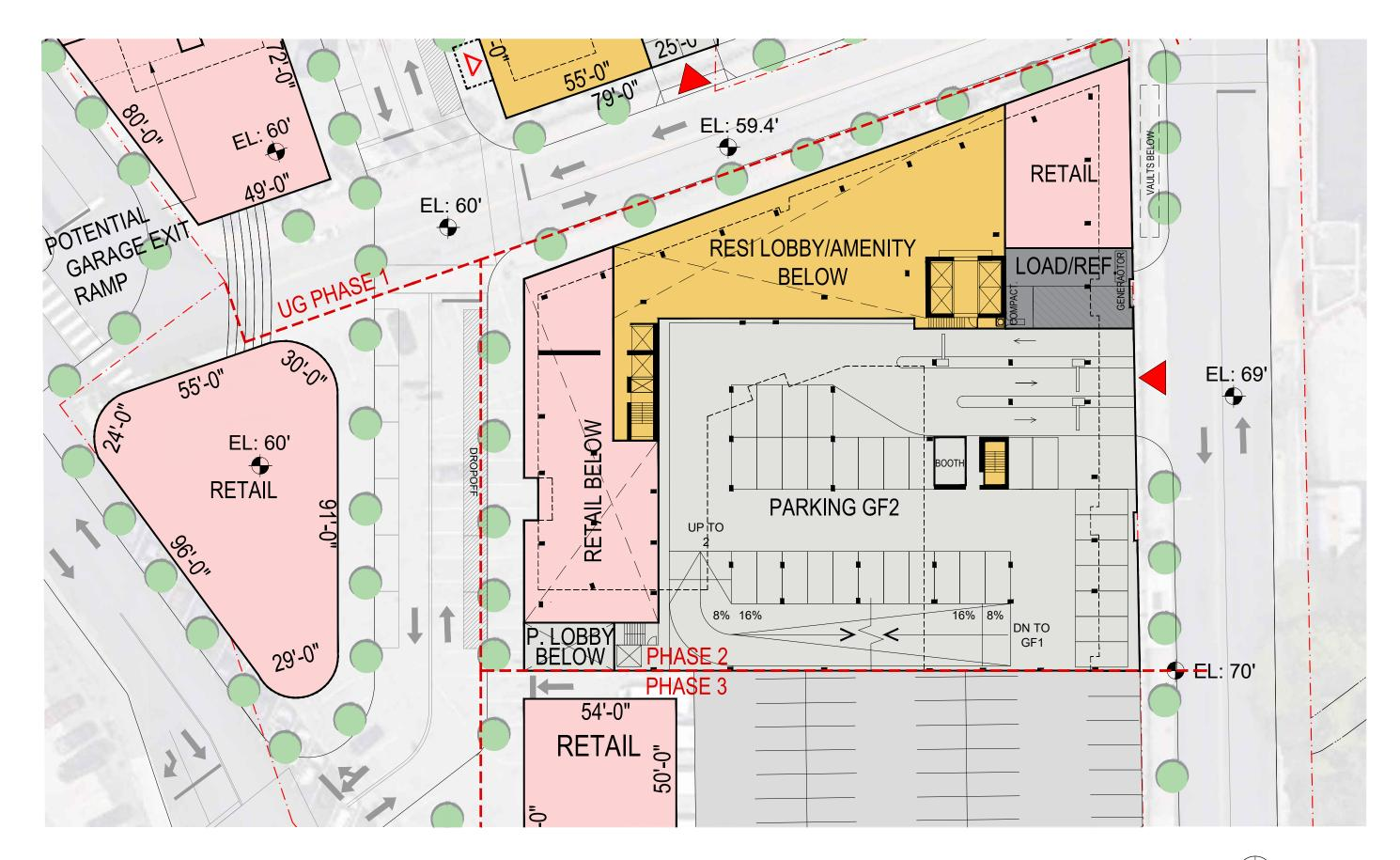
PHASE 2 - PODIUM 05.11.2021 | P. 14



YONKERS | CHICKEN ISLAND

S9ARCHITECTURE

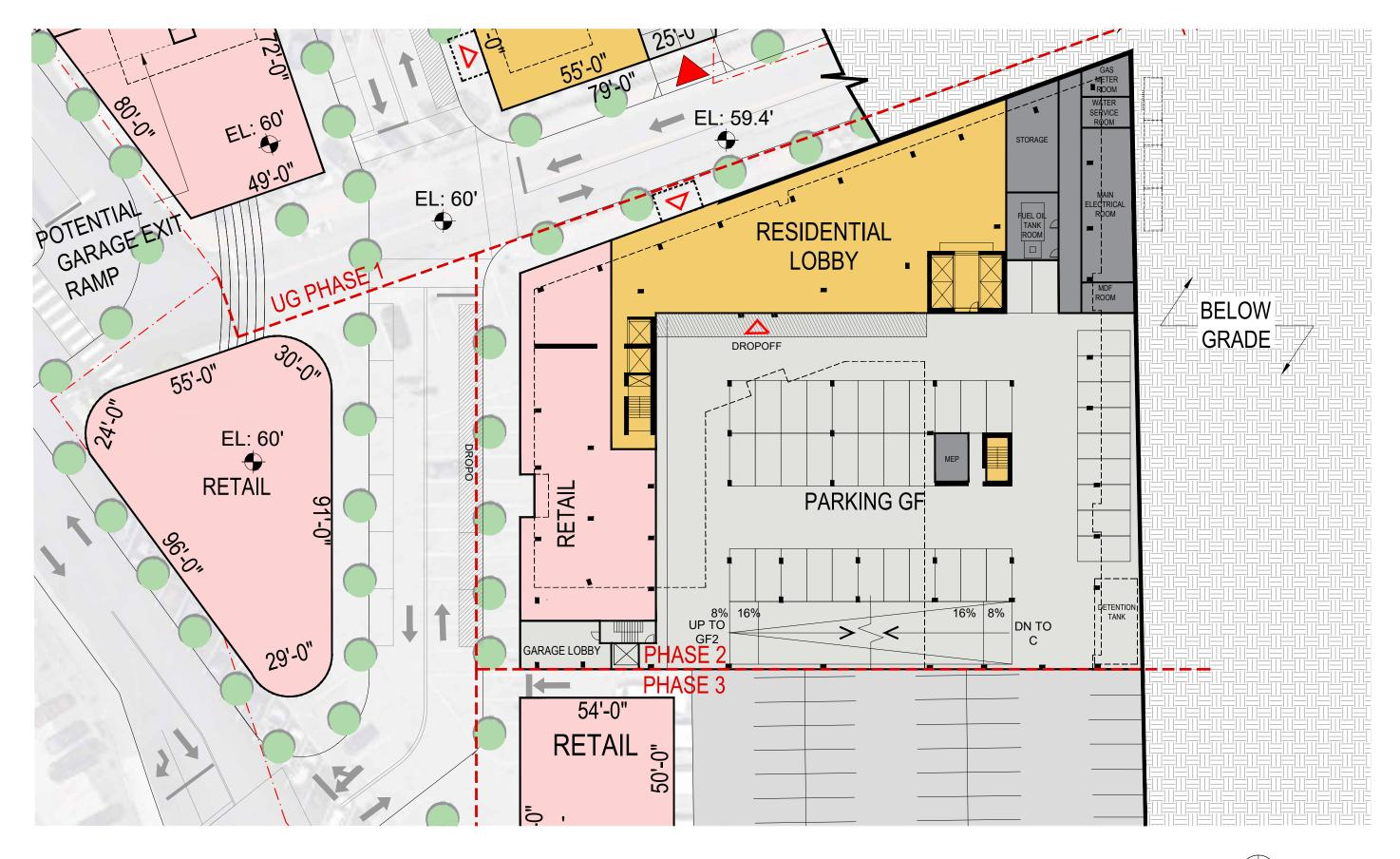




YONKERS | CHICKEN ISLAND

S9ARCHITECTURE

PHASE 2 - GROUND NEW SCHOOL FLOOR PLAN

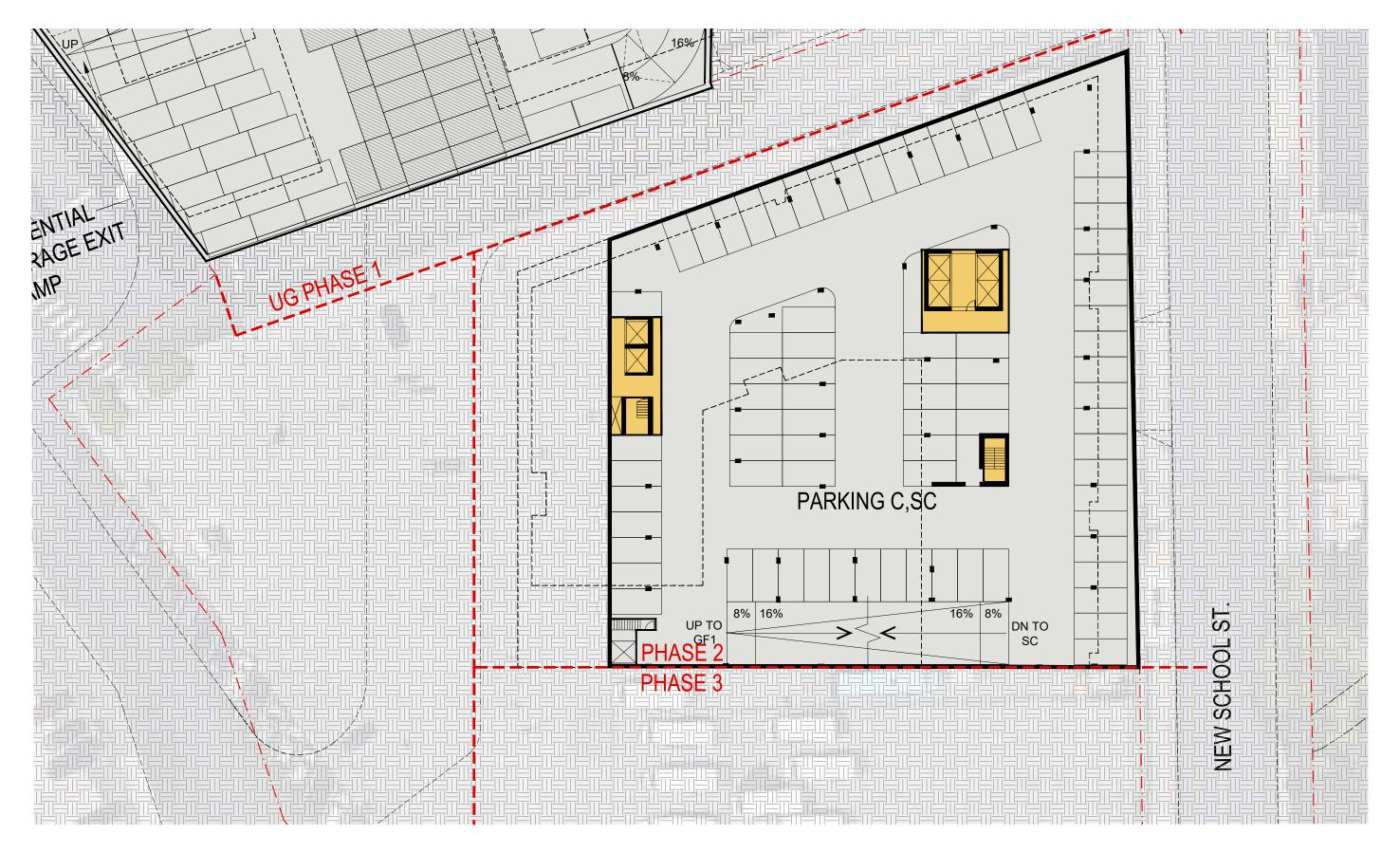


YONKERS | CHICKEN ISLAND

S9ARCHITECTURE

SCALE : 1/32" = 1-0"

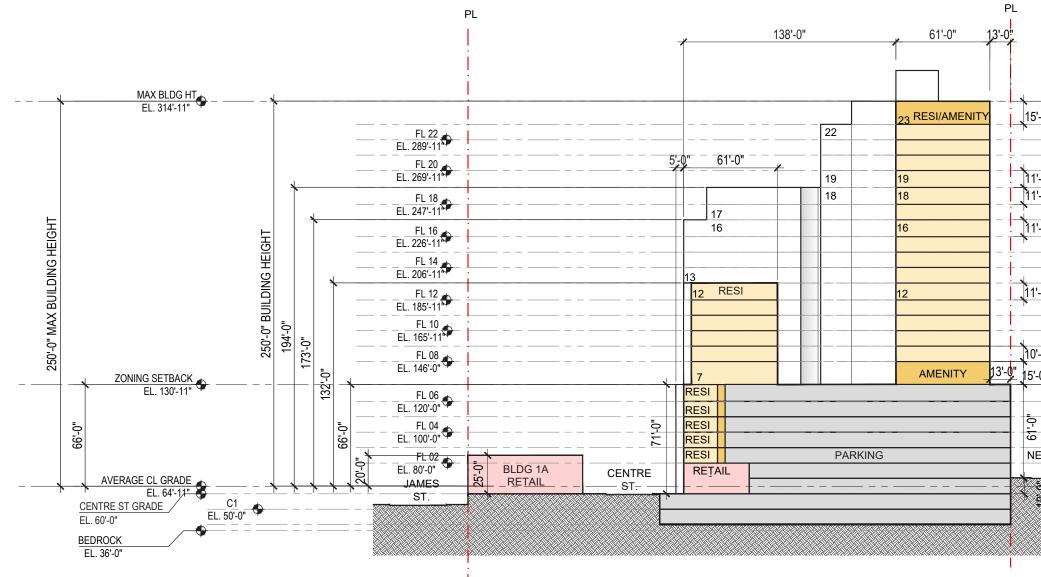
PHASE 2 - GROUND FLOOR CENTRE STREET PLAN



YONKERS | CHICKEN ISLAND **S9**ARCHITECTURE

SCALE : 1/32" = 1-0"

PHASE 2 - CELLAR, SC1, SC 2 PLAN



YONKERS | CHICKEN ISLAND

S9ARCHITECTURE

15 TALL MENTYTER 250' TALL DOAS 195' TALL _____235' TALL-0046 235' TALL 77'-0" BLDG-2 AMENITY 410 DU 132' TALL AMENITY TERRACE 34 65'-0" 8 65'-0" C ROOF OF PODIUM 205' TALL POOL 62'-0" C 0

5'-0"	ROOF EL.314'-11"
	FL 21 EL. 279'-11"
'-0"	FL 19 EL. 258'-11"
-0"	FL 17 EL. 237'-11"
	FL 15 EL. 216'-11"
'-0" — — — — — — •	FL 13 EL. 196'-11"
	FL 11 EL. 175'-11"
)'-0" TYP	FL 09 EL. 155'-11"
-0"	_FL 07 _EL. 131'-0"
	FL 05 EL. 110'-0"
	FL 03 EL. 90'-0"
	1 AVG. GRADE CL. STREET EW-SCHOOL ST. EL70'-0''
\$	C2 EL. 40'-0"

PHASE 2 - SECTION 05.11.2021 | P. 19

SCALE : 1/32" = 1-0"

© 2020 All Rights Reserved. S9 Architecture and Engineering, PC. This document and the ideas incorporated herein, as an instrument of professional service, is the property of S9 and is not be used, reproduced or transmitted, in whole or in part, in any form or by any means without the prior written authorization of S9.

