



Chicken Island

North Broadway

Teutonia

General Boundary of Downtown Yonkers (Source: Downtown Rezoning Master Plan (2010))

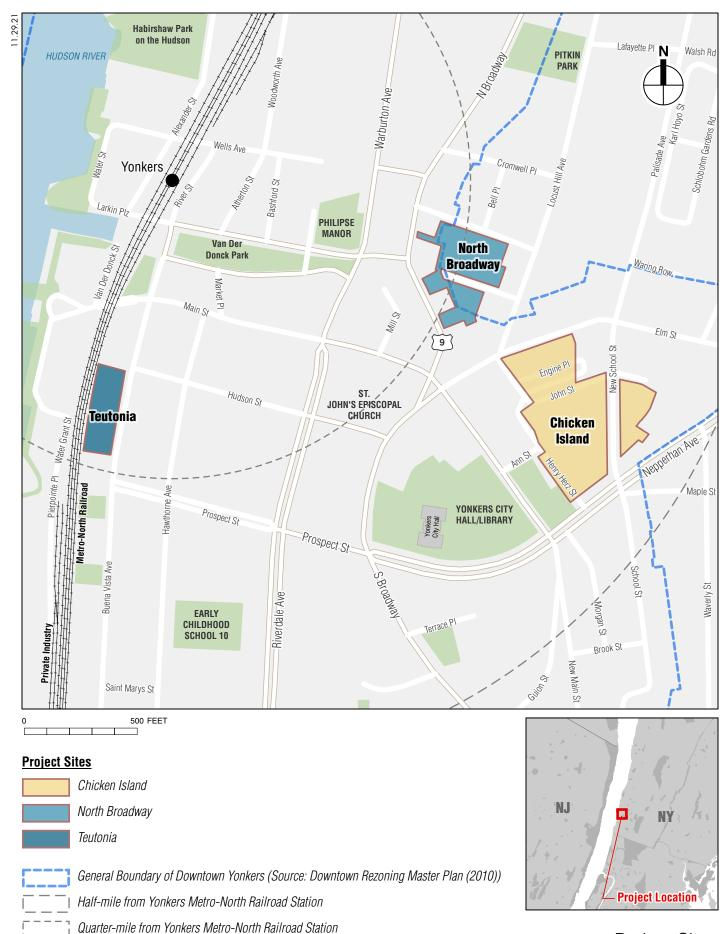
Half-mile from Yonkers Metro-North Railroad Station

Quarter-mile from Yonkers Metro-North Railroad Station

Project Sites Location

NJ

**Project Location** 





## **Project Sites**

Chicken Island

North Broadway

Teutonia

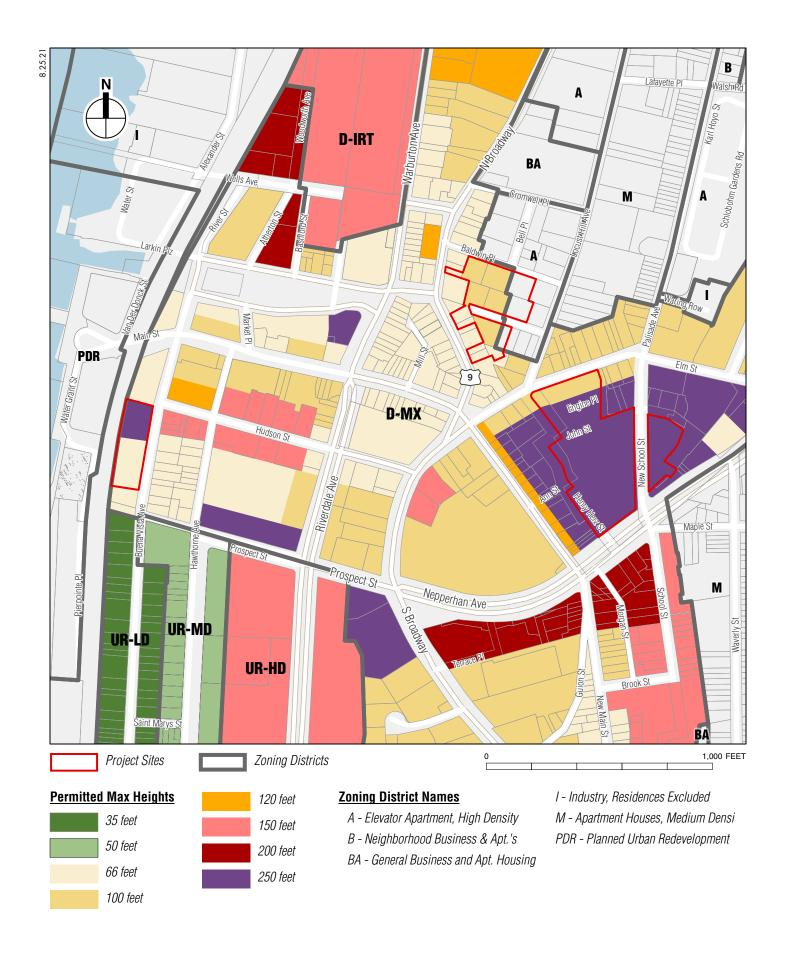


Project Sites Tax Lots

Chicken Island

North Broadway

Teutonia



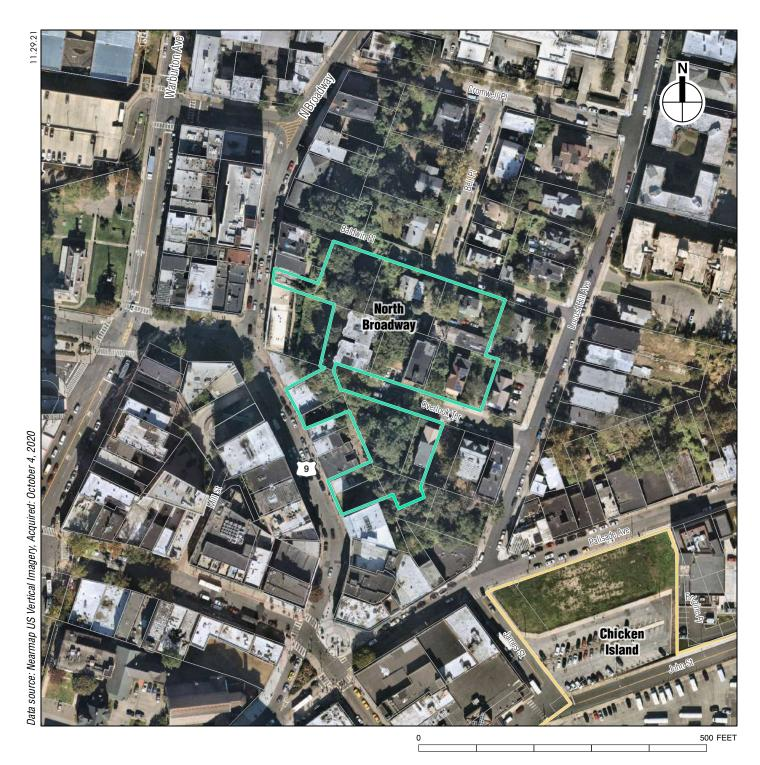


Project Sites Tax Lots

Chicken Island

North Broadway

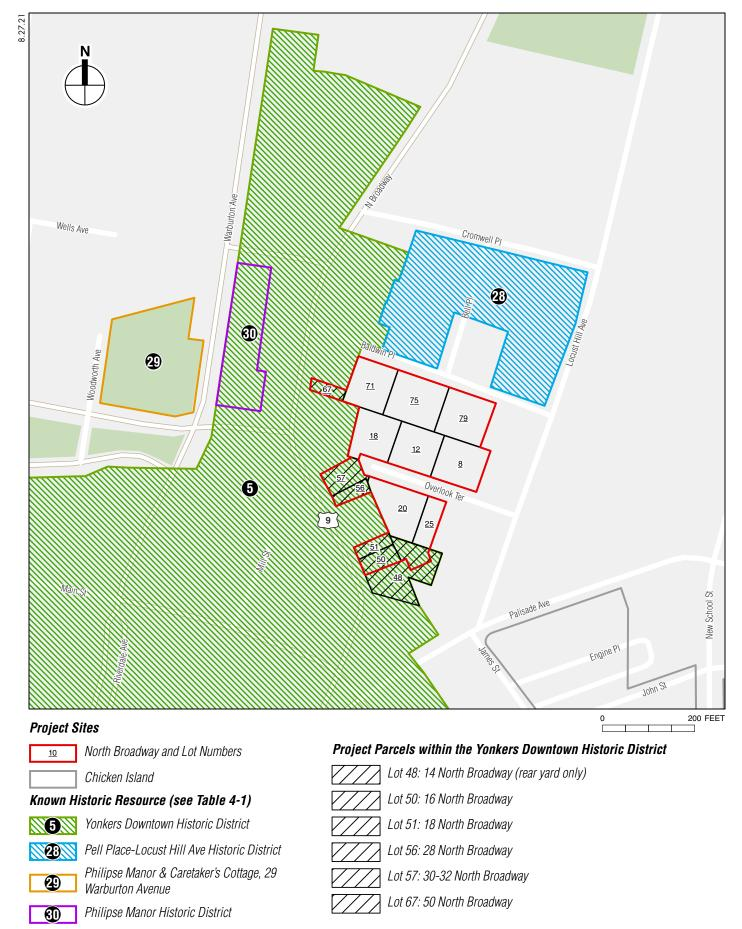
Teutonia



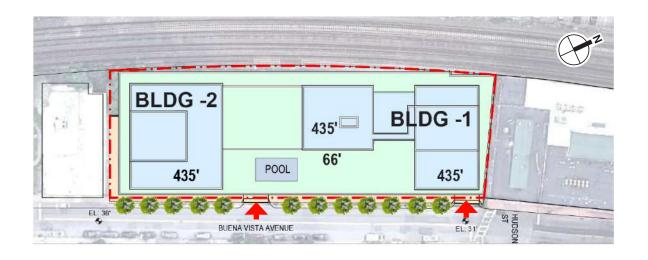
Project Sites

Chicken Island

North Broadway



North Broadway Project Site and Known Historic Resources

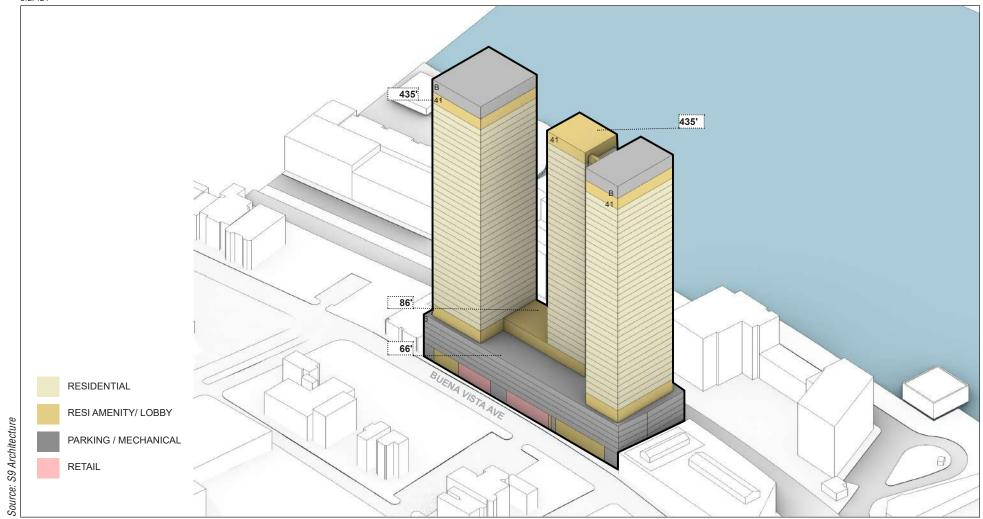




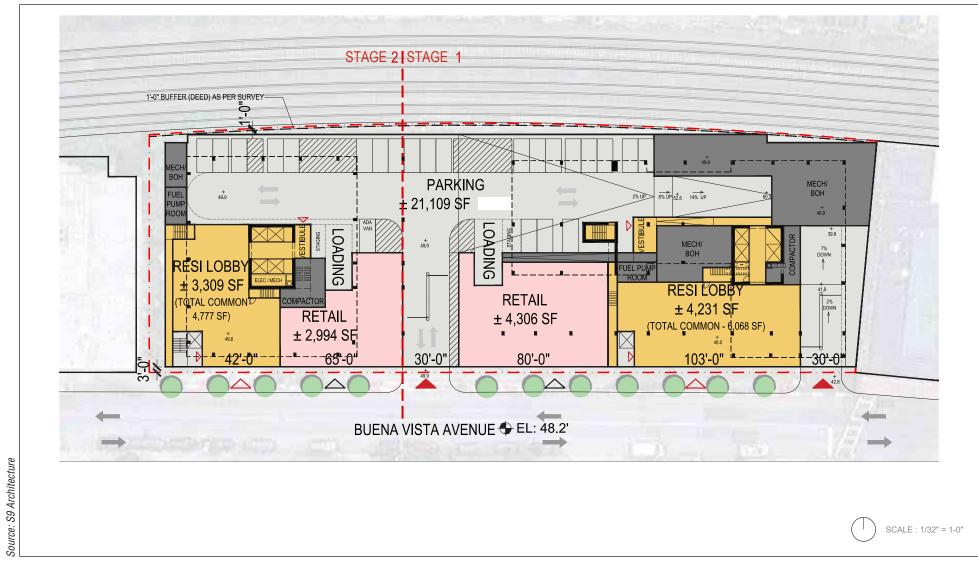
Source: S9 Architecture

 $<sup>{}^{\</sup>star}\text{Numbers}$  indicate the building height


<sup>\*</sup>The following concept drawings are for planning purposes only







Teutonia Project Ground Floor Plan
Figure 1-12





Teutonia Project Rendering

AMS YONKERS DOWNTOWN DEVELOPMENT

Figure 1-14



Project Site Sidewalk Parking Structure Residential Tower Podium

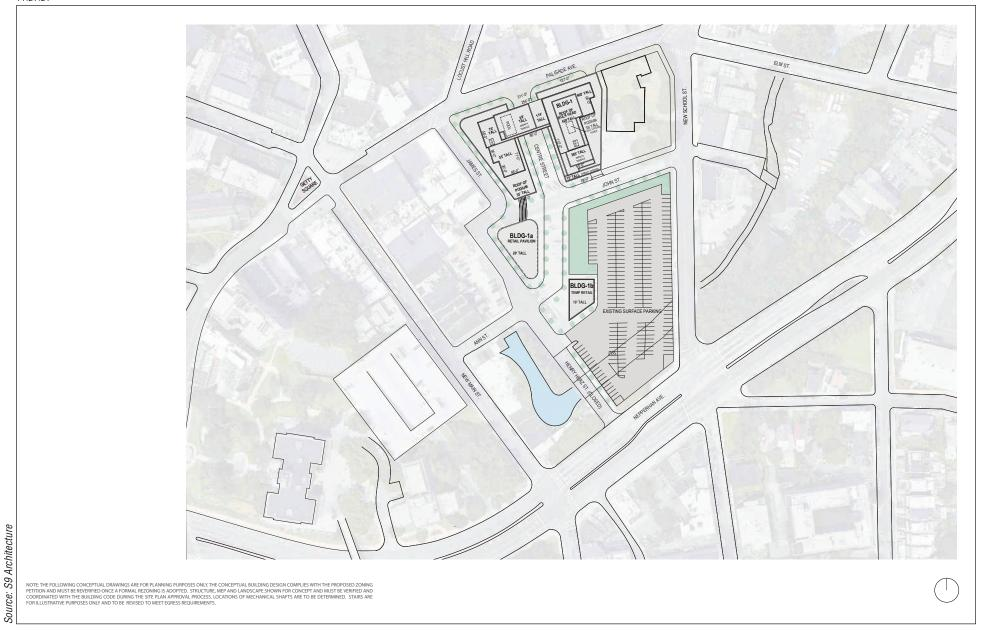
Chicken Island Site Plan

AMS YONKERS DOWNTOWN DEVELOPMENT

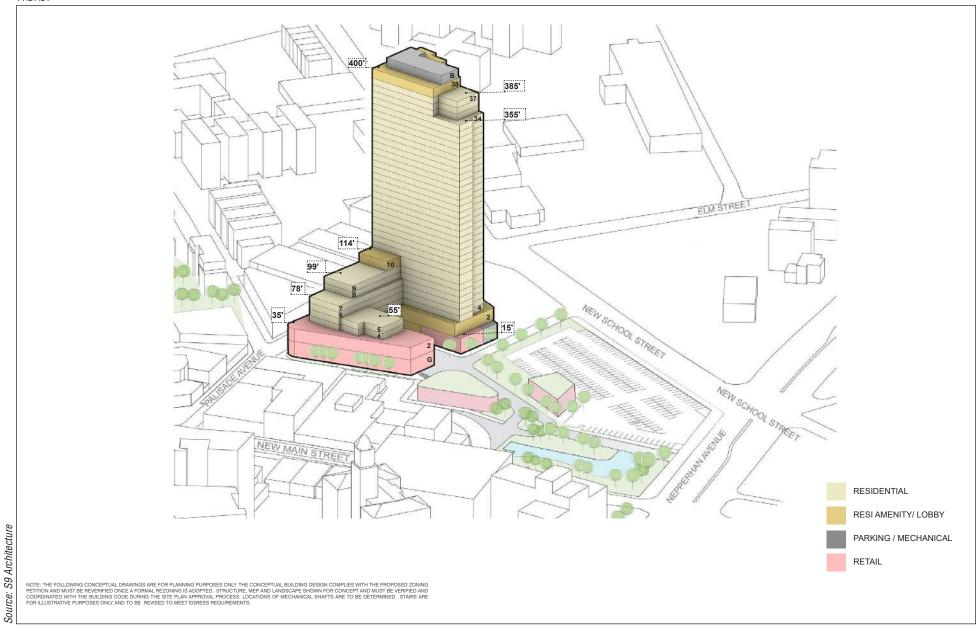
<sup>\*</sup>The following concept drawings are for planning purposes only



Source: S9 Architecture



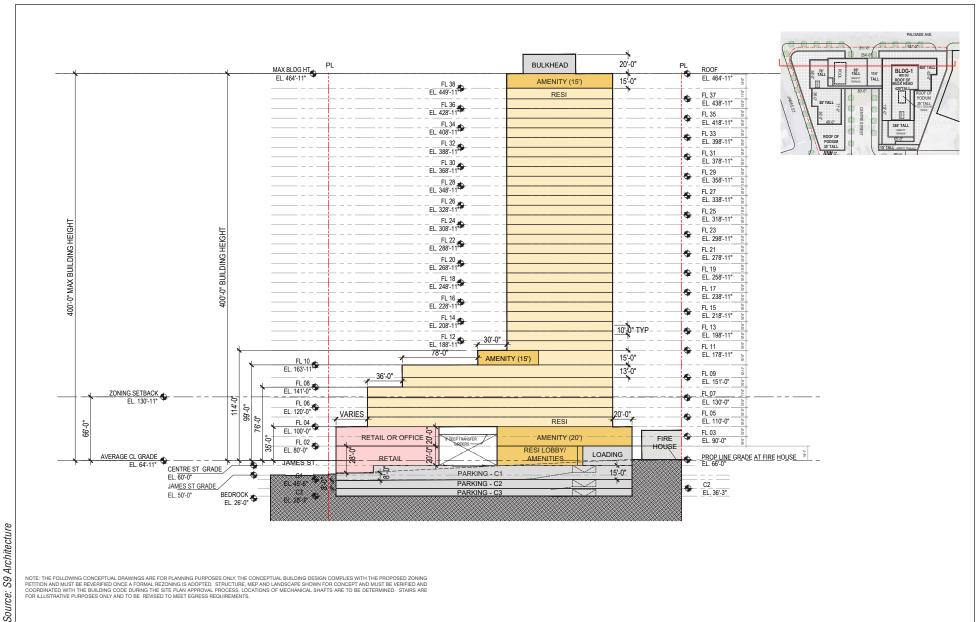
Chicken Island Stage 1 Site Plan Figure 1-17



Chicken Island Stage 1 Massing
Figure 1-18



NOTE: THE FOLLOWING CONCEPTUAL DRAWINGS ARE FOR PLANNING PURPOSES ONLY. THE CONCEPTUAL BUILDING DESIGN COMPLIES WITH THE PROPOSED ZONING PETITION AND MUST BE REVERIFIED ONCE A FORMAL REZONING IS ADOPTED. STRUCTURE, MEP AND LANDSCAPE SHOWN FOR CONCEPT AND MUST BE VERIFIED AND CORDINATED WITH THE BUILDING COPE DURING THE STRUCTURE. WAS PROVALE PROCESS. LOCATIONS OF MECHANICAL SHAFTS ARE TO BE DETERMINED. STAIRS ARE FOR ILLUSTRATIVE PURPOSES ONLY AND TO BE REVISED TO MEET EGRESS REQUIREMENTS.




Chicken Island Building 1 Section Plan Figure 1-20



Chicken Island Stage 1 Rendering

AMS YONKERS DOWNTOWN DEVELOPMENT

Figure 1-21



Chicken Island Stage 1 Palisade Avenue Rendering (Looking East)

AMS YONKERS DOWNTOWN DEVELOPMENT Figure 1-22



NOTE: THE FOLLOWING CONCEPTUAL DRAWINGS ARE FOR PLANNING PURPOSES ONLY. THE CONCEPTUAL BUILDING DESIGN COMPLIES WITH THE PROPOSED ZONING PETITION AND MUST BE REVERIRIED ANDE A FORMAL REZONING IS ADDPTED. STRUCTURE, MEP AND LANDSCAPE SHOWN FOR CONCEPT AND MUST BE VERIFIED AND CORDINATED WITH THE BUILDING CODE DURING THE STRUCTURE. WAS PROVALE PROCESS. LOCATIONS OF MECHANICAL SHAFTS ARE TO BE DETERMINED. STAIRS ARE FOR ILLUSTRATIVE PURPOSES ONLY AND TO BE REVISED TO MEET EGRESS REQUIREMENTS.

Chicken Island Stage 1 Palisade Avenue Rendering (Looking West)



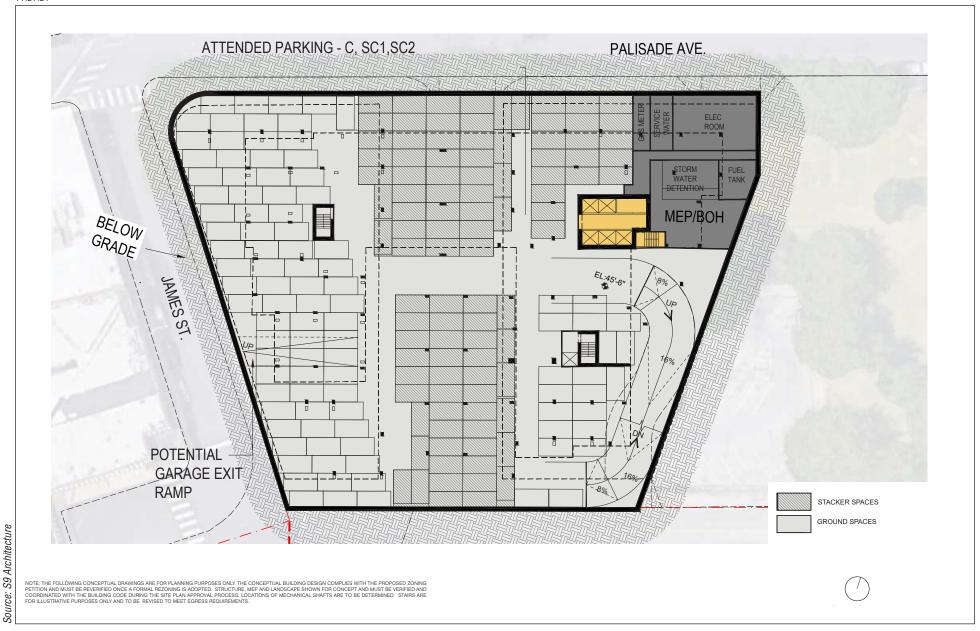
Chicken Island Project Rendering Looking South on Centre Street from Palisade Avenue



NOTE: Chicken Island Stage 2 and Stage 3 are also visible in this rendering

Chicken Island Project Rendering Looking South on Centre Street toward John Street

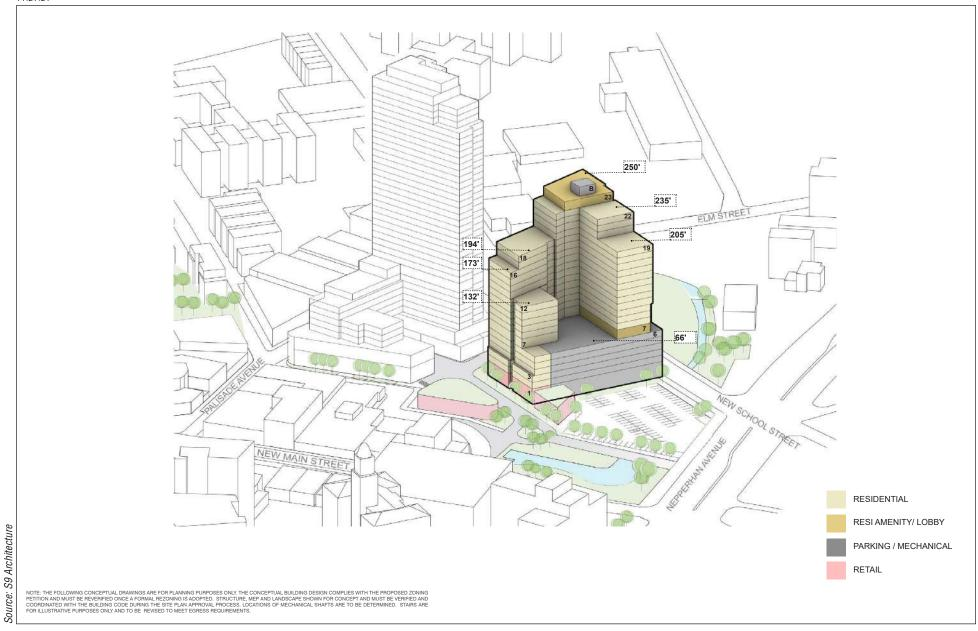


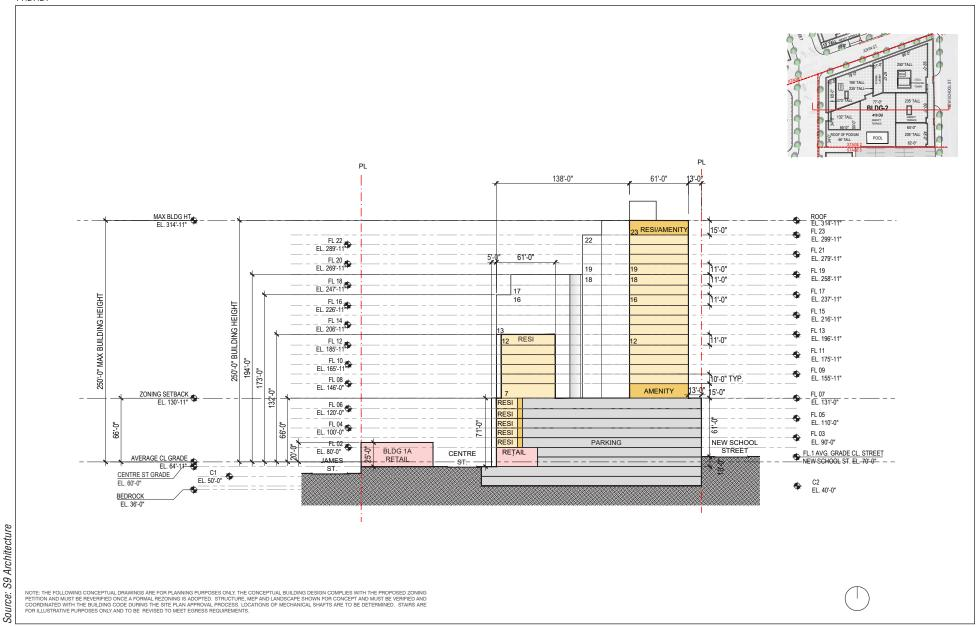


Chicken Island Building 1 Parking Plan Figure 1-30



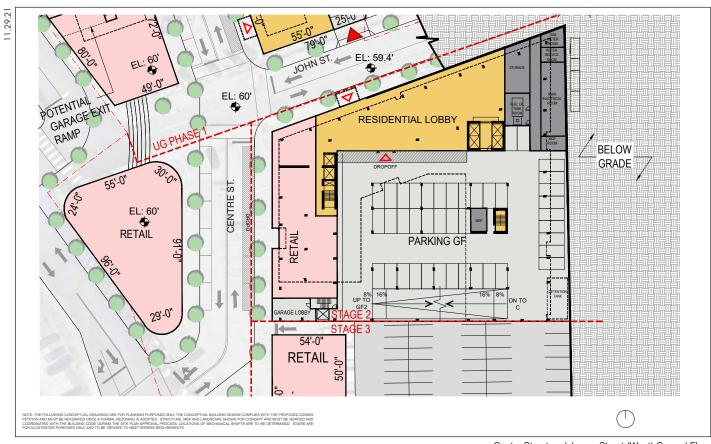
Chicken Island Stage 2 Site Plan Figure 1-31



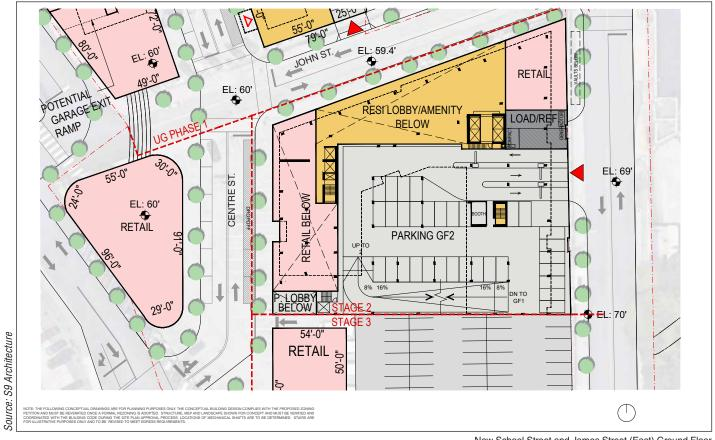


Source: S9 Architecture

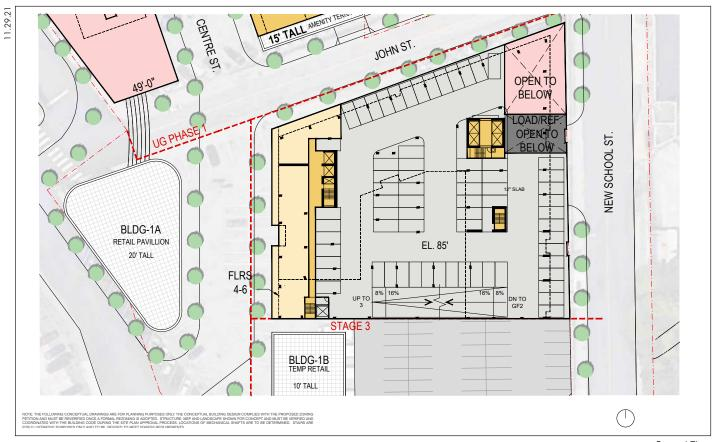
NOTE: THE FOLLOWING CONCEPTUAL DRAWINGS ARE FOR PLANNING PURPOSES ONLY. THE CONCEPTUAL BUILDING DESIGN COMPLES WITH THE PROPOSED ZONING PETITION AND MUST BE REVERIFIED ONCE A FORMAL REZONING IS ADOPTED. STRUCTURE, MEP AND LANDSCAPE SHOWN FOR CONCEPT AND MUST BE VERIFIED AND COORDINATED WITH THE BUILDING CODE DURING THE SITE LINEAR APPROVAL PROCESS, LOCATIONS OF MECHANICAL SHAFTS ARE TO BE DETERMINED. STAIRS ARE FOR ILLUSTRATIVE PURPOSES ONLY AND TO BE REVISED TO MEET EGRESS REQUIREMENTS.



Centre Street and James Street (West) Ground Floor



New School Street and James Street (East) Ground Floor




Second Floor

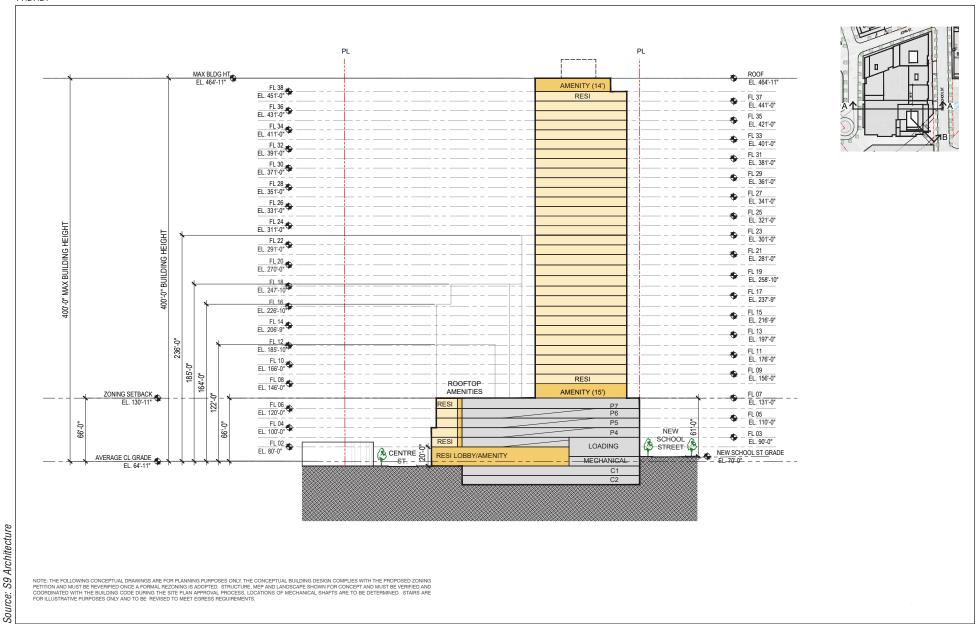


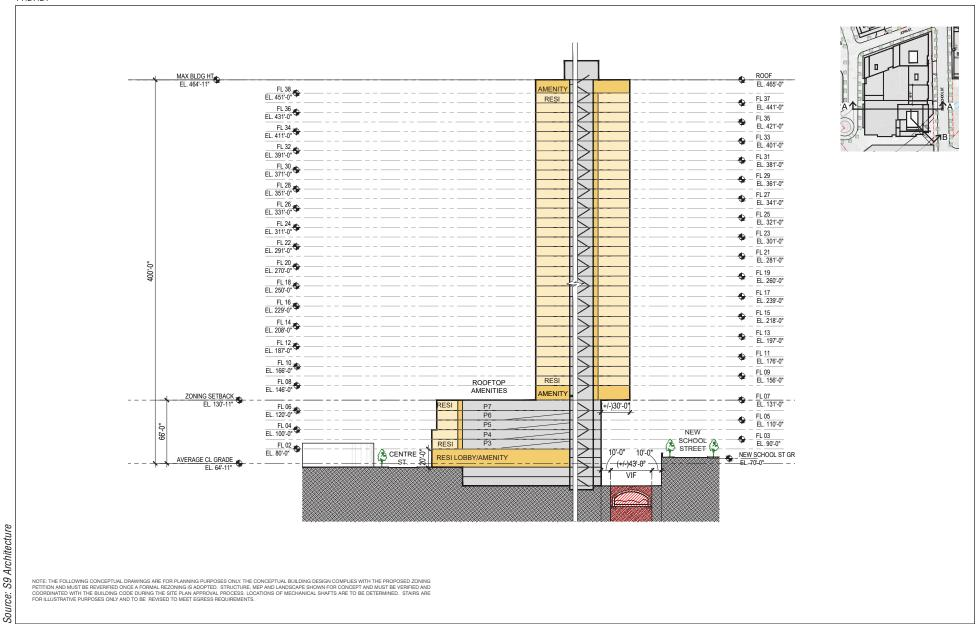
Podium



Chicken Island Stage 3 Site Plan Figure 1-37





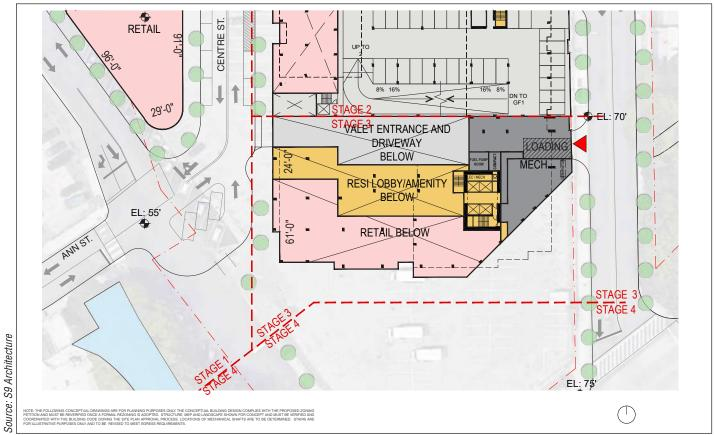


Chicken Island Building 3 Section Plan Figure 1-40





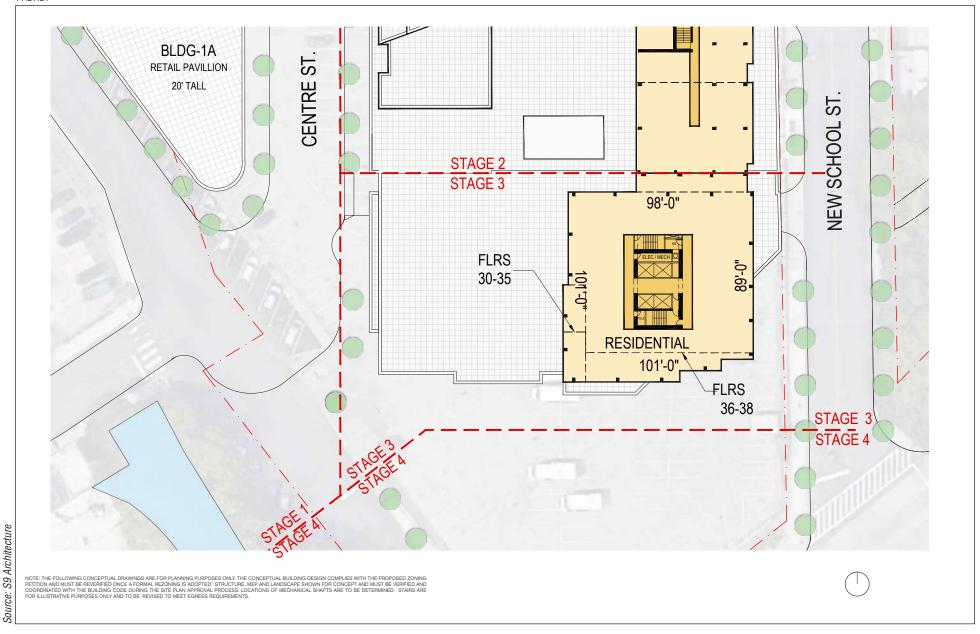
Centre Street Ground Floor



New School Street Ground Floor



NOTE: Building 3 is on the right in the foreground, Building 1A is in the foreground on the left, and Centre Street is running between the two.



Chicken Island Building 3 Tower Plan

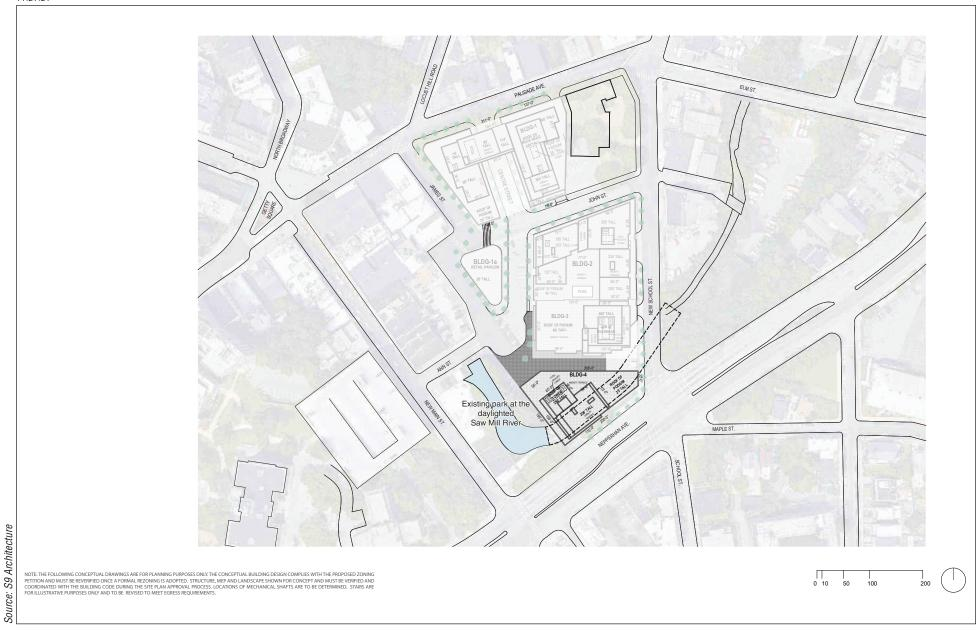
AMS YONKERS DOWNTOWN DEVELOPMENT

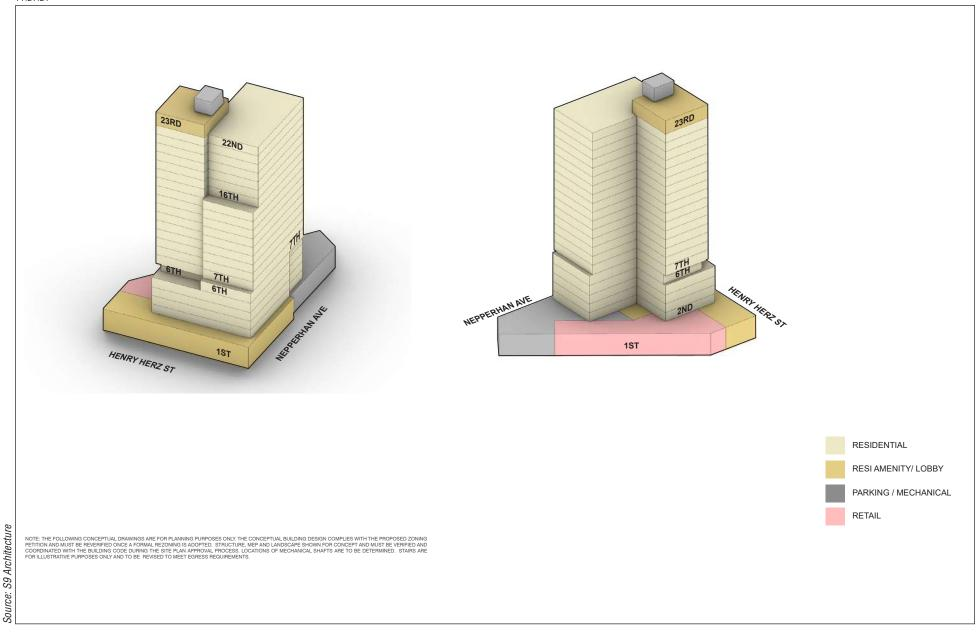


Second Floor

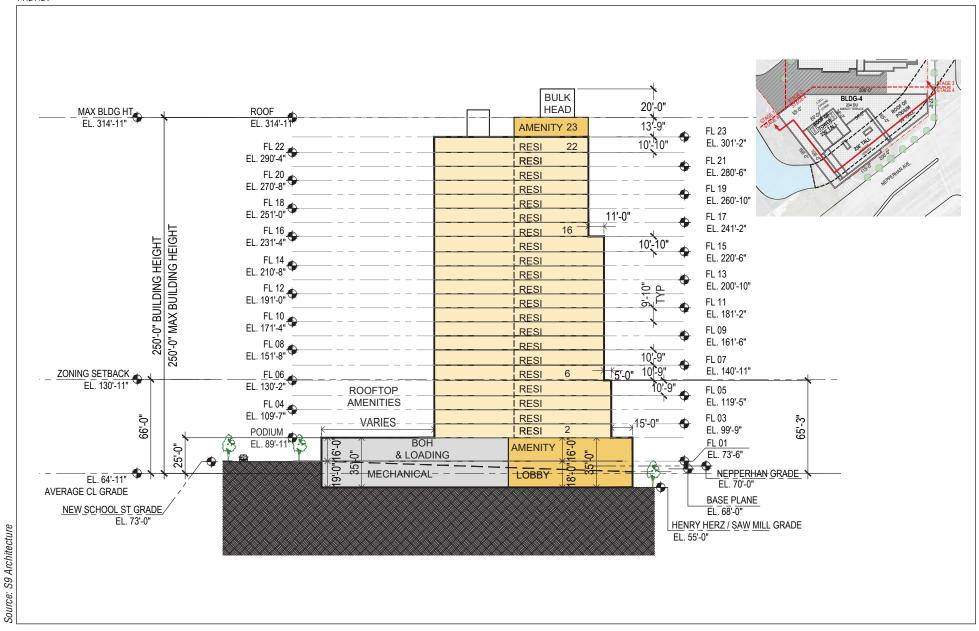


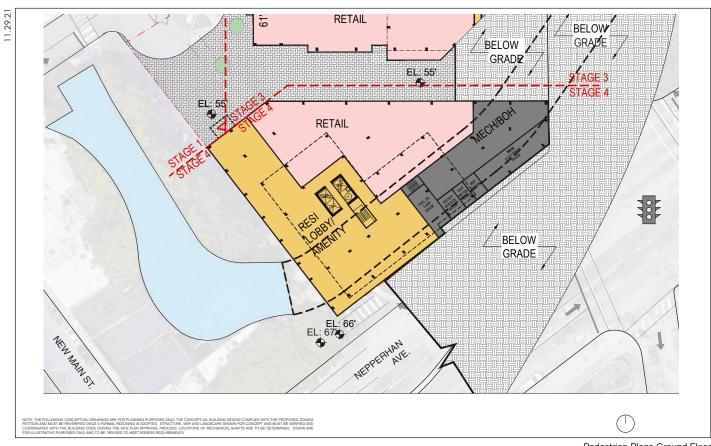
Podium



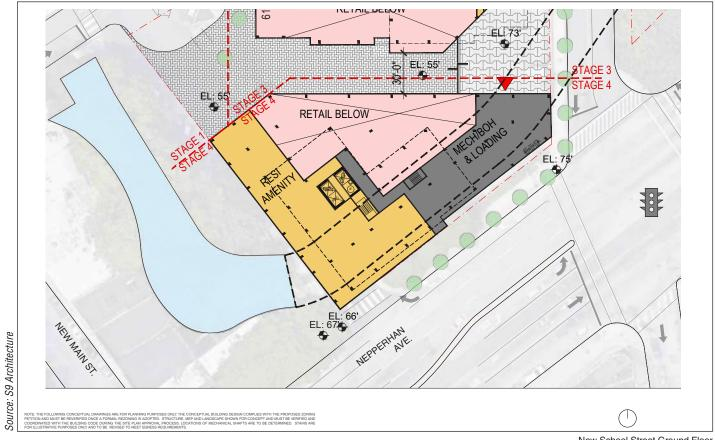


Chicken Island Stage 4 Massing Figure 1-47





Pedestrian Plaza Ground Floor



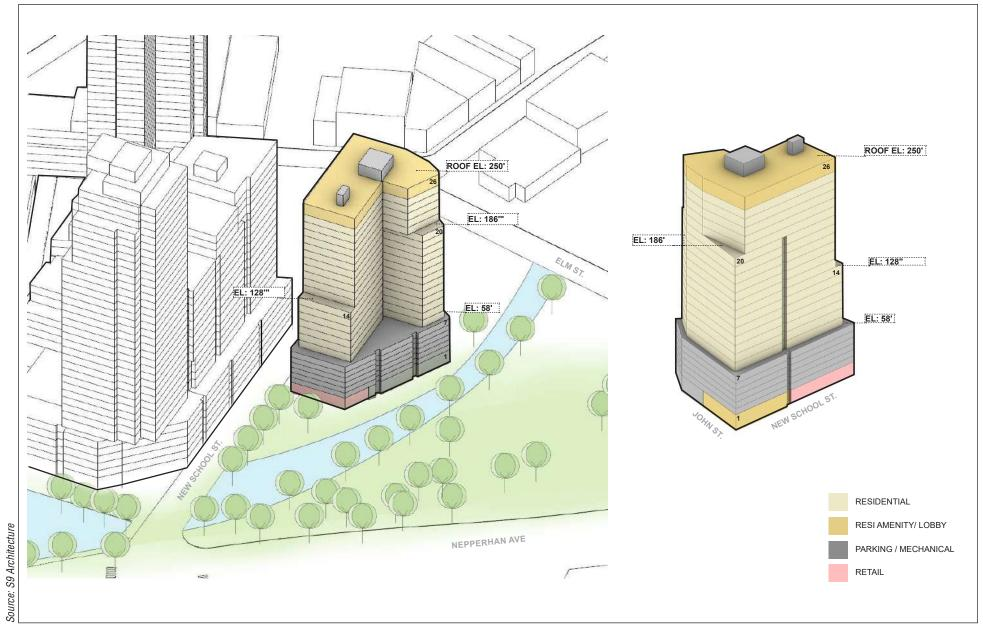
New School Street Ground Floor

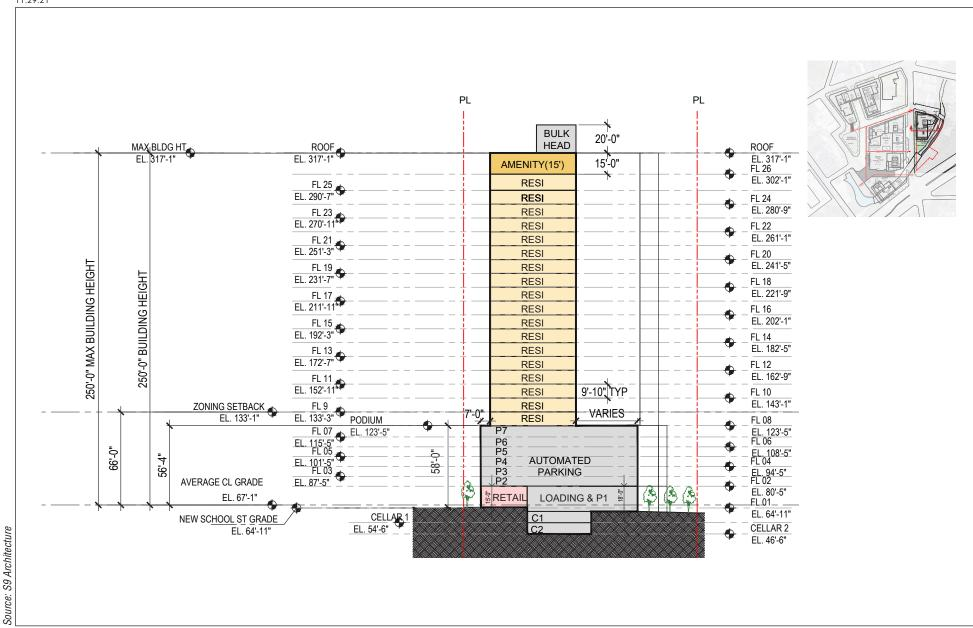
Chicken Island Building 4 Tower Plan Figure 1-50

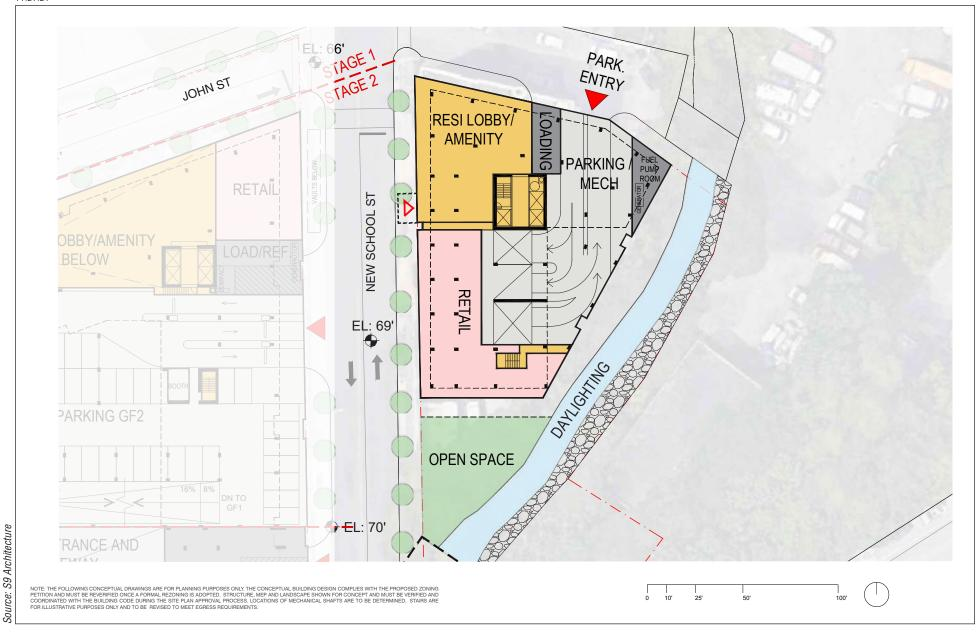


Chicken Island Stage 4 Rendering Figure 1-51

Chicken Island Stage 5 Site Plan Figure 1-52







Chicken Island Building 5 Ground Floor Plan Figure 1-55

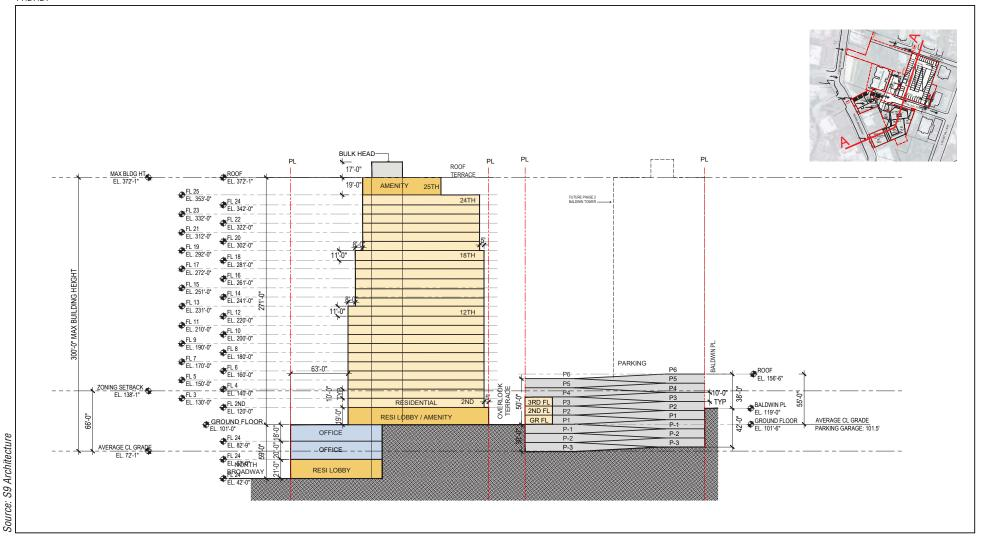


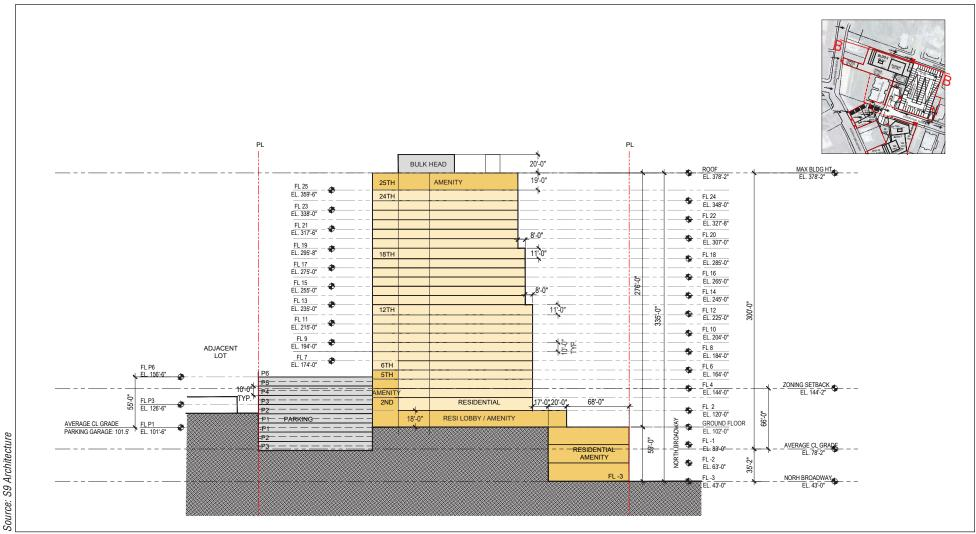
Chicken Island Stage 5 Rendering Figure 1-56



North Broadway Site Plan Figure 1-58









FOR ILLUSTRATIVE PURPOSES ONLY

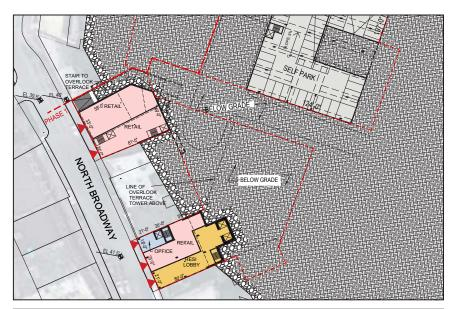
AMS YONKERS DOWNTOWN DEVELOPMENT

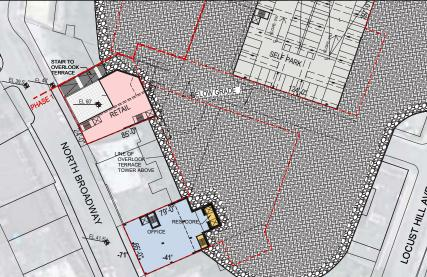


North Broadway Project Bird's Eye Rendering Looking East



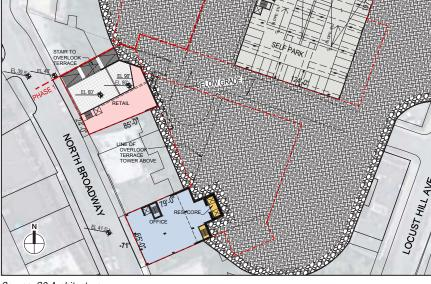
## NORTH BROADWAY GROUND FLOOR PLAN





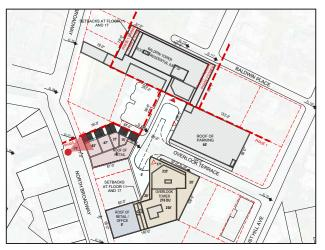
LEVEL 3

LEVEL 2

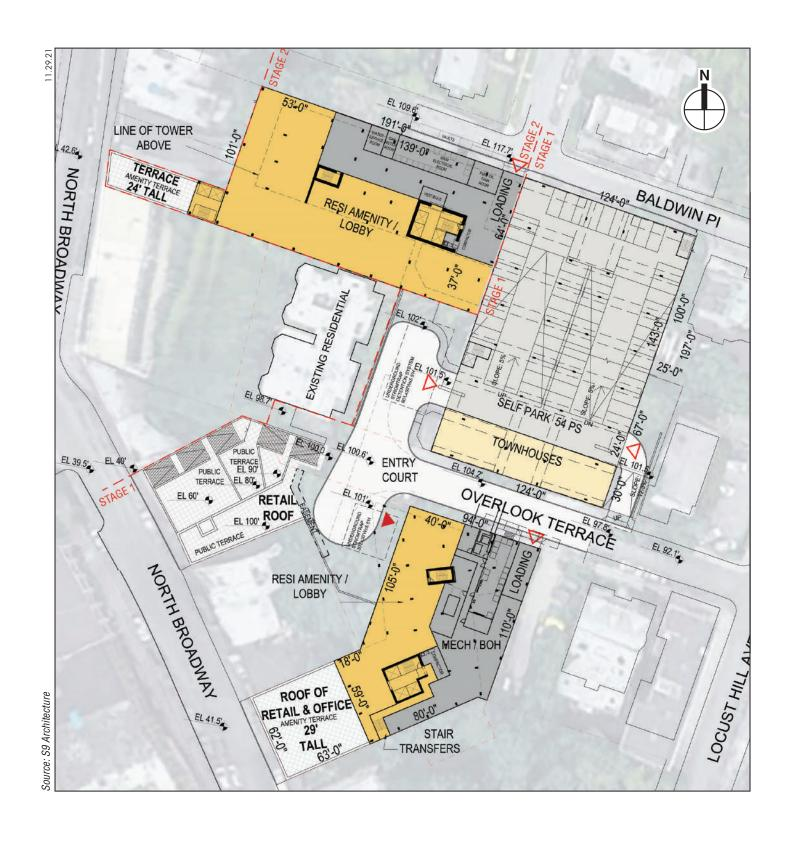


Source: S9 Architecture





North Broadway Street-Level Rendering







EXISTING PROPOSED





Source: S9 Architecture



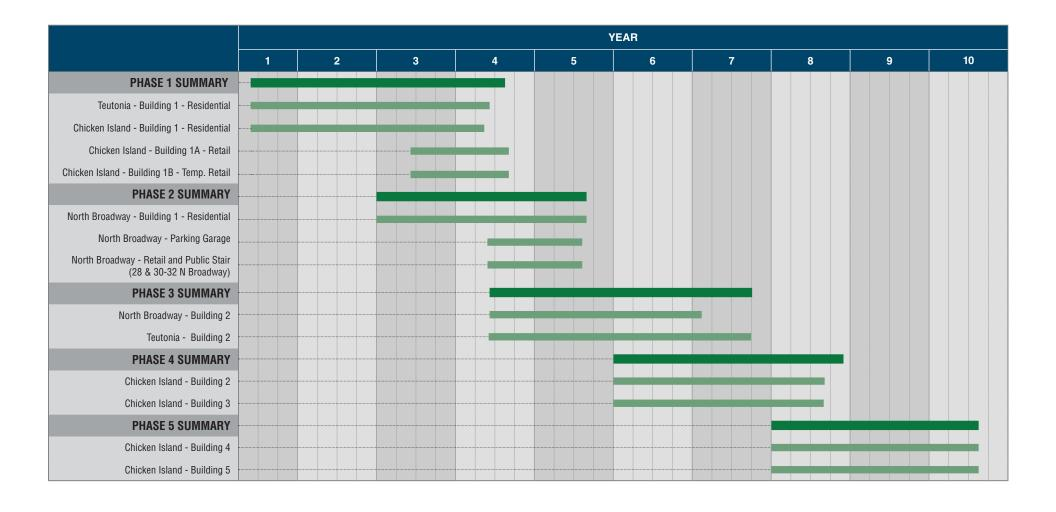


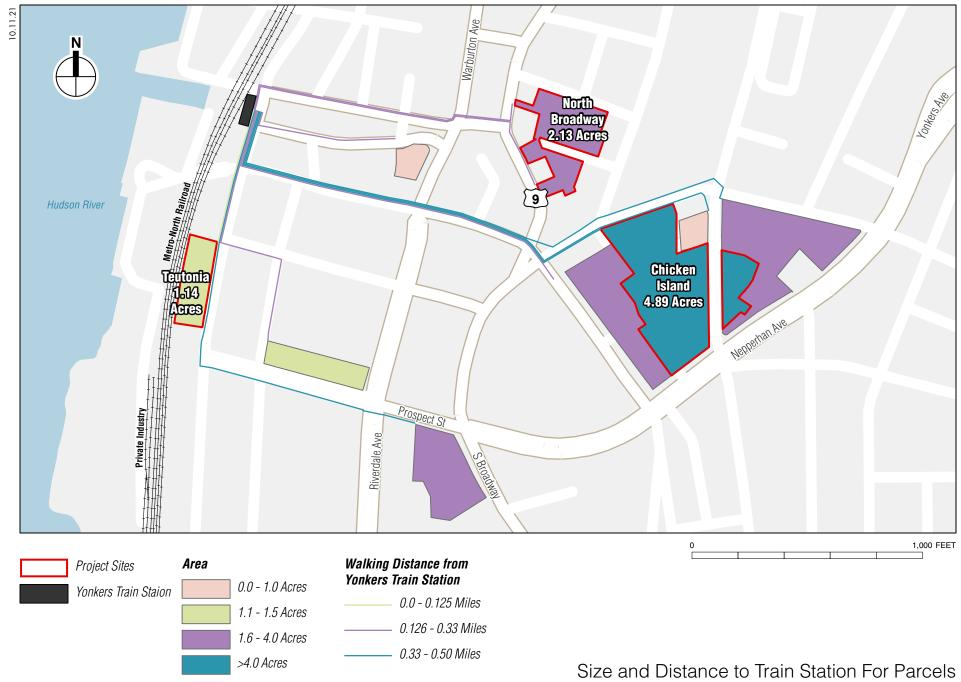
Source: S9 Architecture





North Broadway Project Rendering from Overlook Terrace and Locust Hill Avenue





Zoned in the Maximum Height "Purple" District