MISSOURI CITY Comprehensive Plan Update Report

Preliminary Joint Workshop June 25, 2024

Summary of the Mentimeter polling exercise results





Prioritization of Concerns

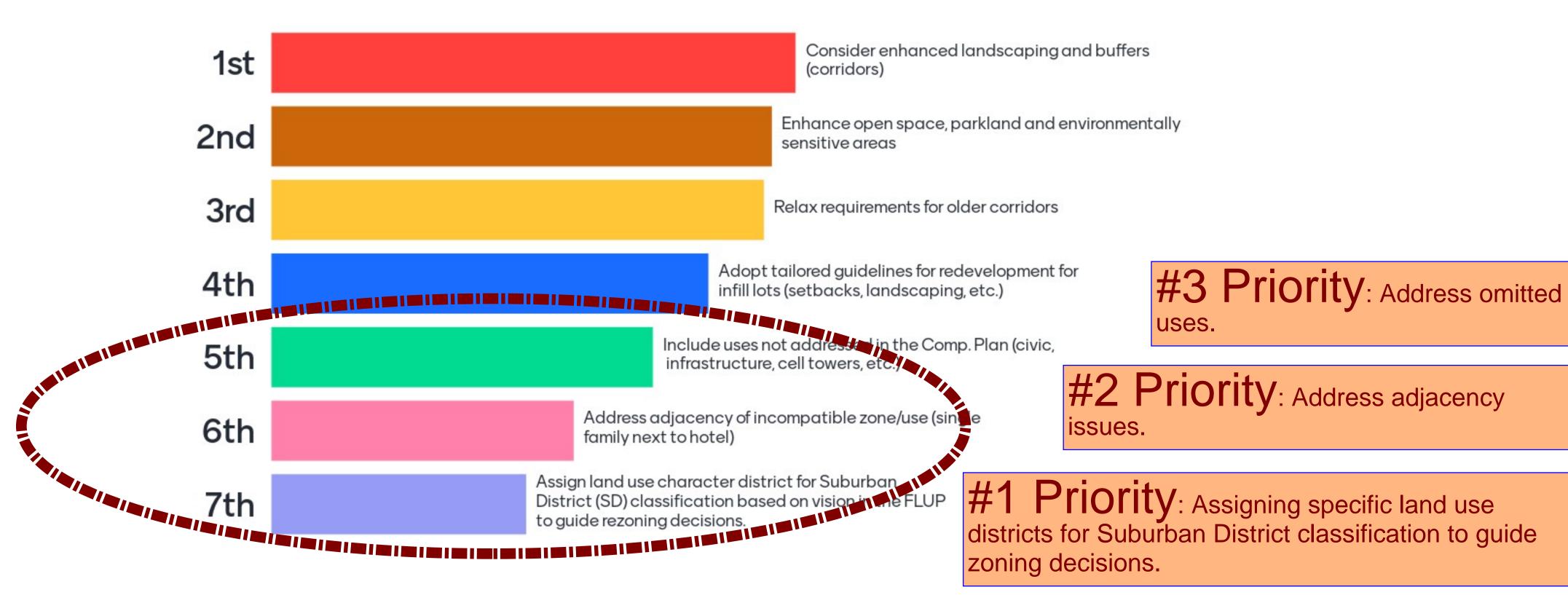
The concerns that were previously identified and discussed by the City Council, Planning and Zoning Commission, and staff were consolidated into the following areas. The purpose of this exercise was to get feedback from the City Council and Planning and Zoning Commission on the importance of these areas of concern.







Assign a value based on the importance to address (1) being lowest, 7 being highest)







Please indicate any other concerns not listed on the previous slide?

Inappropriate zoning close to residential areas

None.

Roadways considerations Capacity Environmental impact to adjacent property

Other concerns listed by the City Cour the meeting (Page 1 of 3)




Infrastructure CapacityNeed for more Public Facilities Traffic and Drainage Considerations

21st century infrastructure that includes public use facilities

Preservation of wild life

City land banking opportunities

Other concerns listed by the City Council and Planning & Zoning Commission at



Please indicate any other concerns not listed on the previous slide?

None

Consider community input

Density off liquor stores, vape shops & fueling stations

Land banking

Other concerns listed by the City Council the meeting (Page 2 of 3)

Roadway issuesImpact of ETJ on future use

Economic Development Needs

Workforce Housing

How to use SD when it was a catch all caregory

Other concerns listed by the City Council and Planning & Zoning Commission at



Please indicate any other concerns not listed on the previous slide?


Higher end establishments-locations for them

the meeting (Page 3 of 3)



Other concerns listed by the City Council and Planning & Zoning Commission at





Prioritization of Corridors

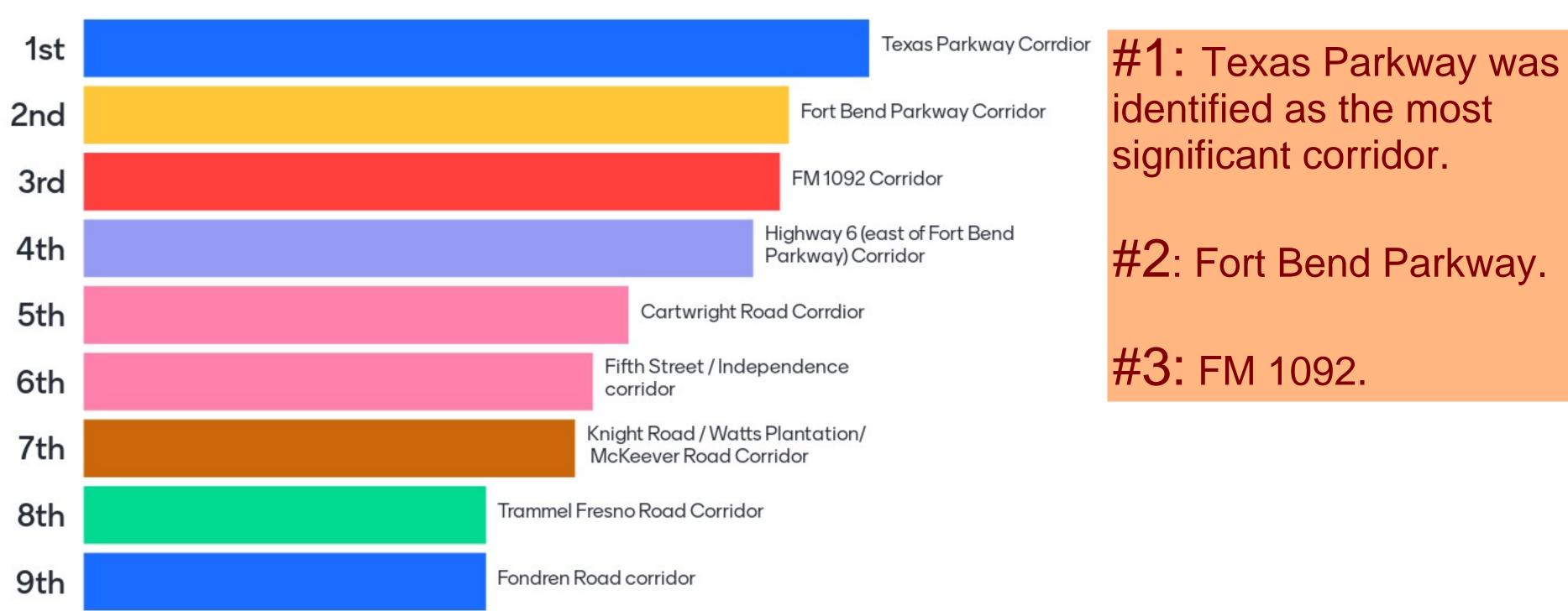
Nine corridors were previously identified by the City Council, Planning & Zoning Commission, and staff. The following slide shows how these corridors were prioritized at the meeting.







Rank your preferences on a scale of 1-9 (1 being the highest)









List any other corridors not listed on the previous slide?

HWY 6 at DullesThe gateway to MCTX from SL Have S Gessner is an extension of Texas Parkway

1. Sienna parkway/waters lake2 hiway 6 from dulles to sienna. Gessner from 90 to the Beltway

Additional corridors listed by the City C at the meeting (Page 1 of 2)

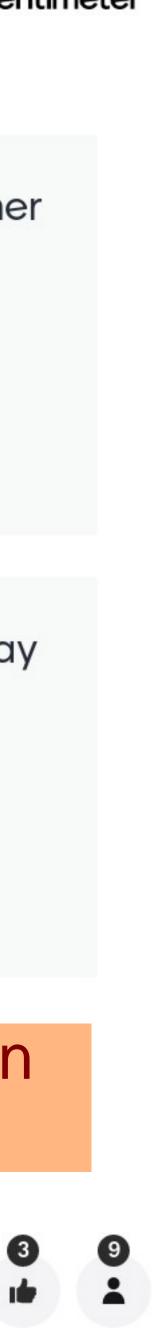


District C Entry point at Hwy 6 Hwy 6 @ DullesS. Gessner @ BW 8

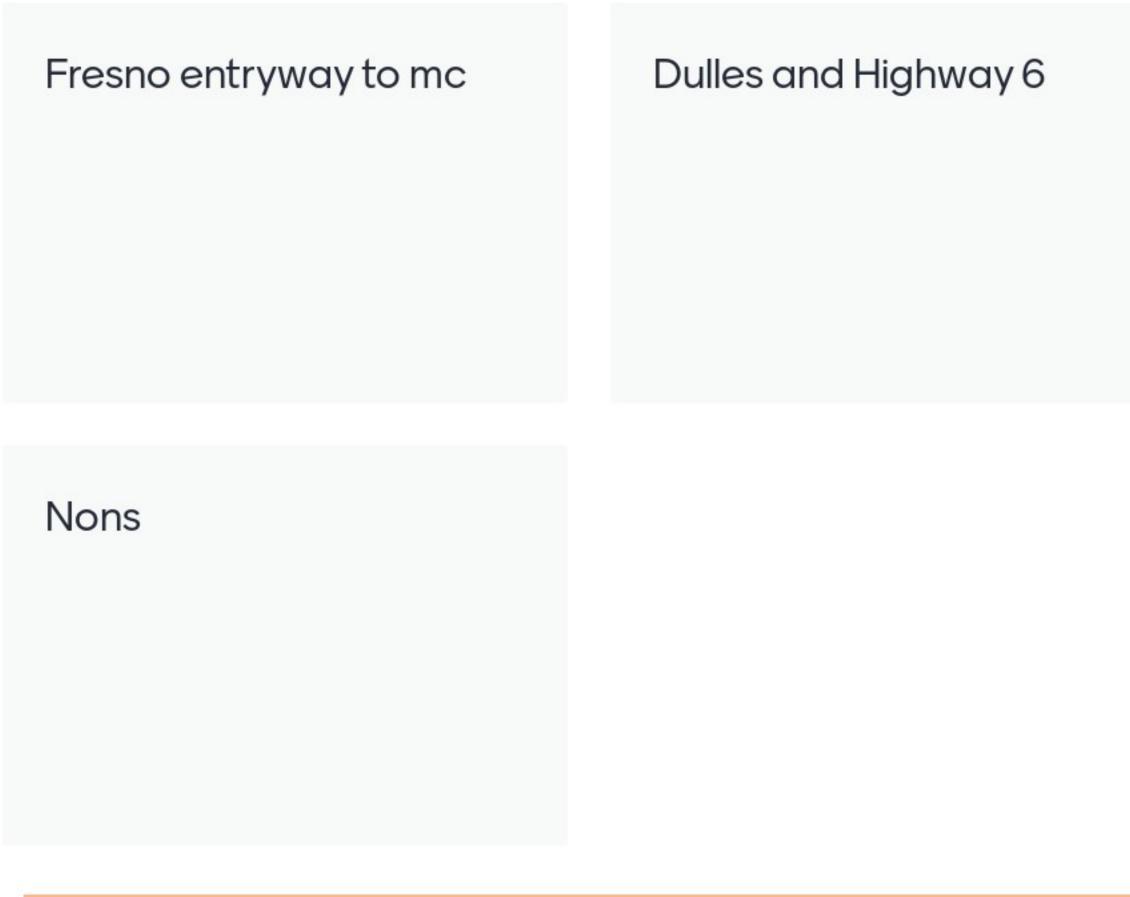
Lake Olympia Coorridor

"Dulles corridor" highway 6

Additional corridors listed by the City Council and Planning & Zoning Commission



List any other corridors not listed on the previous slide?



Additional corridors listed by the City Council and Planning & Zoning Commission at the meeting (Page 1 of 2)



All mention on this slide

Lexington entry way from Houston





