CURIVS

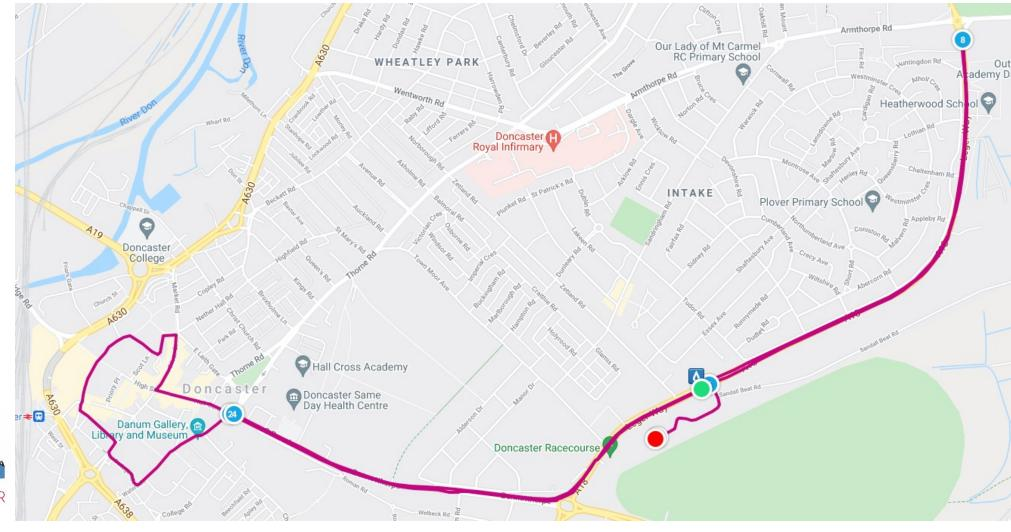
GET DONCASTER MOVING







THE DONCASTER 10k Nov 28th 2021 — Local information





















THE DONCASTER 10k Nov 28th 2021 — Local information

We're very excited to be back for year 5 with the national award winning Doncaster 10k!

2019 saw 3000 runners hitting the streets and in 2020, 1000 runners took on the challenge virtually!

For 2021 we're delighted to be back with runners in Doncaster, supporting our charities and our goal of increasing physical activity in the area ©

Event information

Start/Finish times: 10:00 start / Last runner across the line 11:45 (est)

Start/Finish location: Doncaster Race Course

- 0-2k Starting at the rear of the racecourse race course at Sandall Beat Road. heading towards the racecourse roundabout. Turning right up to Bennetthorpe heading into the town centre
- 2-4k All taking place around the town centre, past the council offices and then a clockwise loop in front of the Frenchgate centre and down to the market place.
- 4-6k Heading back out of town up Hallgate and back down Bennetthorpe, turning left at the roundabout and then past the racecourse around the 6k mark. This is an amazing opportunity for spectators to cheer the runners on!
- 6-8k Runners head up the A18 to the Armthorpe Water tower, this is the only real climb in the course with a very short 4% gradient. A 180 turn and then heading into the final 2k.
- 8-10k The final 2k leading runners straight back to the racecourse. Turning left into the race course and then it's an all out final 400m as they head past the grandstands spurred on by spectators

Disruption due to road closures from 07:00 until 13:00 on the day

- The following roads will be closed A18 from Armthorpe roundabout to Racecourse roundabout / Bennetthorpe & South Parade outbound / Waterdale / College rd / Cleveland st / Duke st/ W Laith gate / st Sepulchre gate / Baxtergate / Marketplace / Silver st / Scott Lane / Priory place / Printing Office st / Cleveland st / Hall Gate / High st.
- Bennetthorpe inbound will have a shorter closure in place from Danum road up to Waterdale from 09:30-10:30
- With the exception of Leger Way we will begin clearing the rest of the route from 11:00 to keep disruption to a minimum

How will this impact me?

Access to the town centre will be limited from Bennethorpe direction, if you're heading into town we recommend you avoid driving "across" the town centre and park on one of the outlying car park locations to the North, West or East of the town centre.

Resident in the area? Very few properties are "landlocked" by the event. If you are one, we will attempt to contact you directly, but please get in touch. These are Residents on Regent Square and residents on the outbound side of Bennetthorpe along with a small number of properties on Leger way next to the bus station.

Business, club or group based within the closure zone? We will be attempting to contact you directly, however feel free to get in touch. This will help us understand exactly what access/exit you require and how best we can facilitate that.

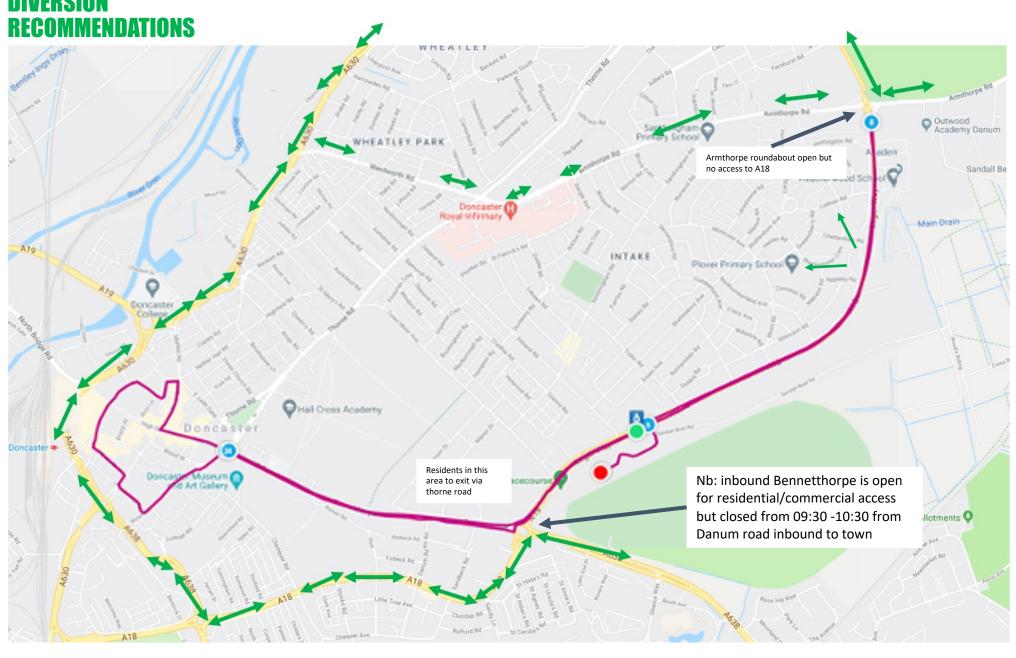
We would love your support out on the course so please come out and cheer the runners on!

Find out more on the Doncaster 10k website: https://doncaster10k.co.uk/road-closures

Or if you cant find an answer to your question on the website please get in touch: contact@curlysathletes.co.uk

DIVERSION RECOMMENDATION

Disruption due to road closures from 07:00 until 13:00 on the day



The run route is highlight in purple, road closures are in place for the entire route.

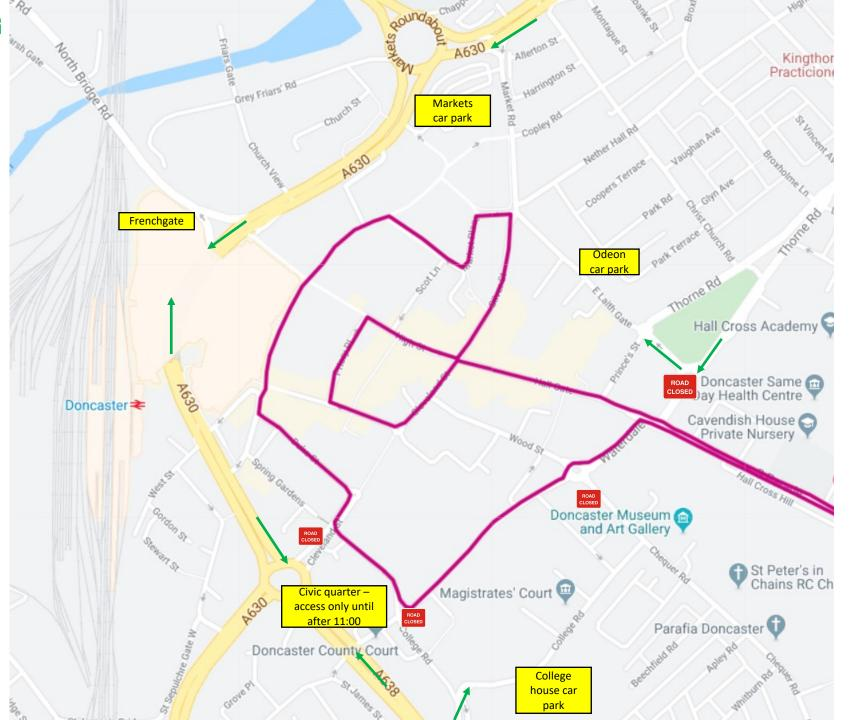
Please avoid the area if possible, plan extra journey time and plan your journey ahead of the day.

If you can then come cheer the runners on, we have 3000 runners taking part who would appreciate your support!

PARKING FOR TOWN RECOMMENDATIONS

Disruption due to road closures from 07:00 until 13:00 on the day

TOWN CENTRE PARKING RECOMMENDATIONS



TOWN CENTRE PARKING RECOMMENDATIONS

