# 2025 Pleasant Avenue Reconstruction

Laura Krause



Laura.krause@stpaul.gov

STPAUL.GOV



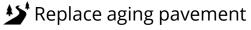


#### **Project Website:**

stpaul.gov/PleasantAvenue

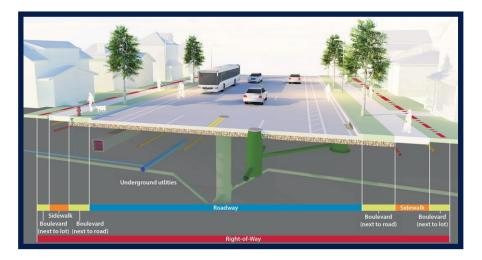
### **Project Goals:**

- ★ Connect bicycle and pedestrian network
- Improve drainage to keep water and ice from pooling on the road
- Add streetlights and design for safer speeds





Replacement of everything within the right of way (shown by the red lines) including underground



Existing conditions on the south side of pleasant Avenue looking east during an event at Pleasant Ice Arena



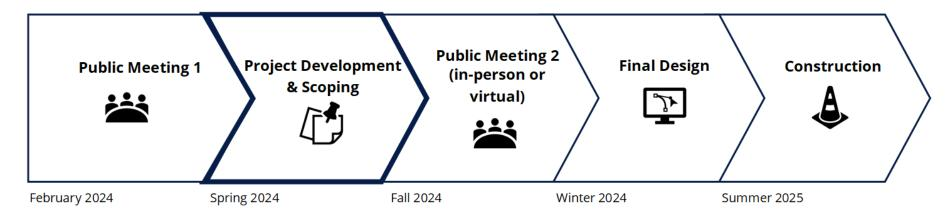




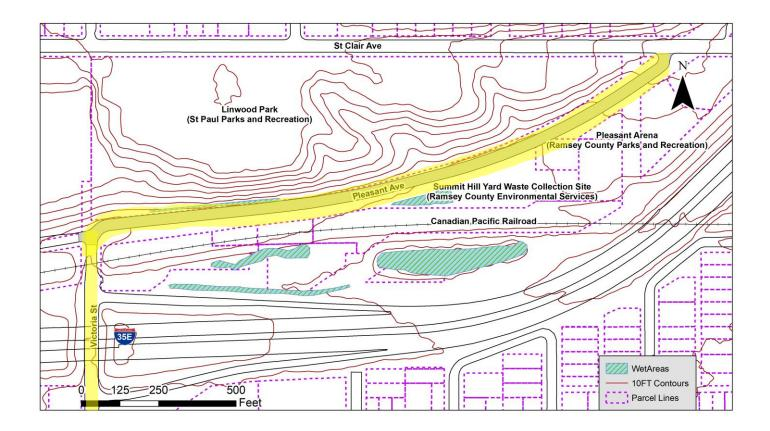
Narrow part of Roadway with guardrail



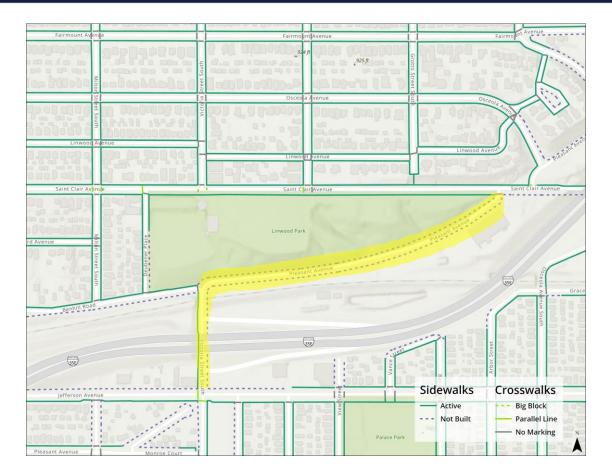
Springs/seeps along Linwood Park requires frequent maintenance in winter with ice build up



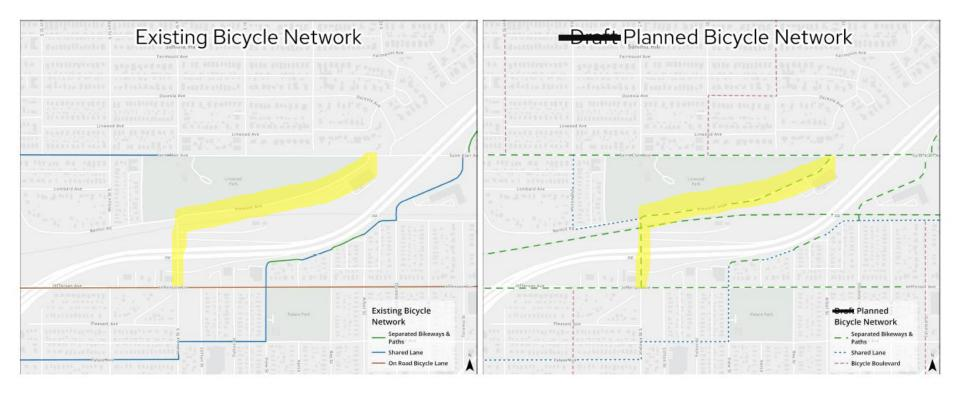
### Existing Conditions, Wet areas



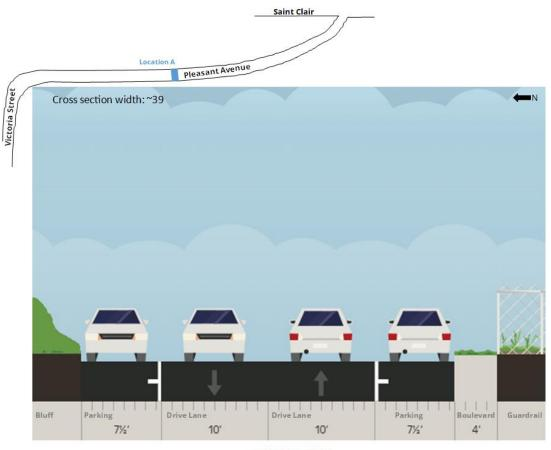
## Existing Conditions, Sidewalk



### Existing Conditions, Bike facilities



# **Existing Cross Section**



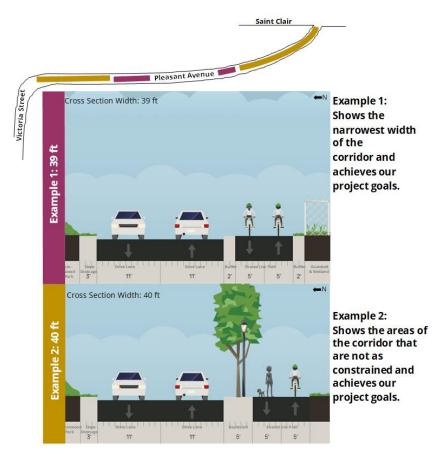
Location A: Looking East

## What have we heard?

42 comments in total collected from...

Summit Hill Association Meeting, January 11th Open House, February 5<sup>th</sup> Online feedback form & Email (*still open!*) Stakeholder conversations: Parks, Ramsey County, Railroad

- 1. Support for a shared use path
- 2. Narrower/safe speeds on Pleasant Avenue
- 3. Improvements outside of project area (Linwood Park, Saint Clair, and Victoria Street)



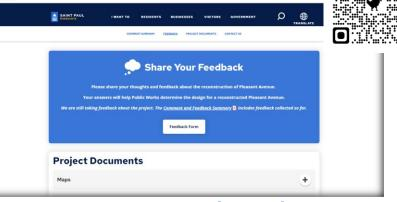


### Where are we now?

- Expanded the project down Victoria Street to Jefferson Avenue
- Looking into drainage mitigation
- Observing parking usage during events
- Looking to have a more formulated design for Fall Open House

#### We are still collecting feedback!





#### stpaul.gov/PleasantAve

**Questions? Comments?** 

Thank you!



STPAUL.GOV