## Country Pond Watershed Planning Update June 1, 2019



**Country Pond** 

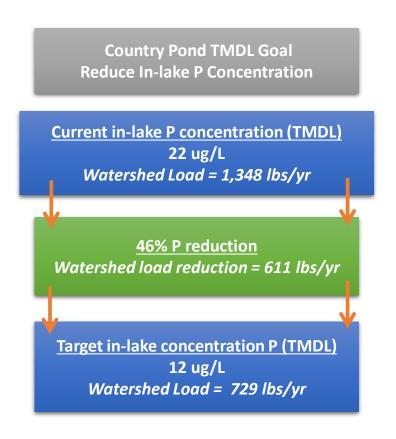
Photo: AECOM/ENSR







## How much P do we need to reduce to have fewer cyanobacteria blooms?



# Nine Element Plans

## Plus, crosswalk with stormwater permit requirements





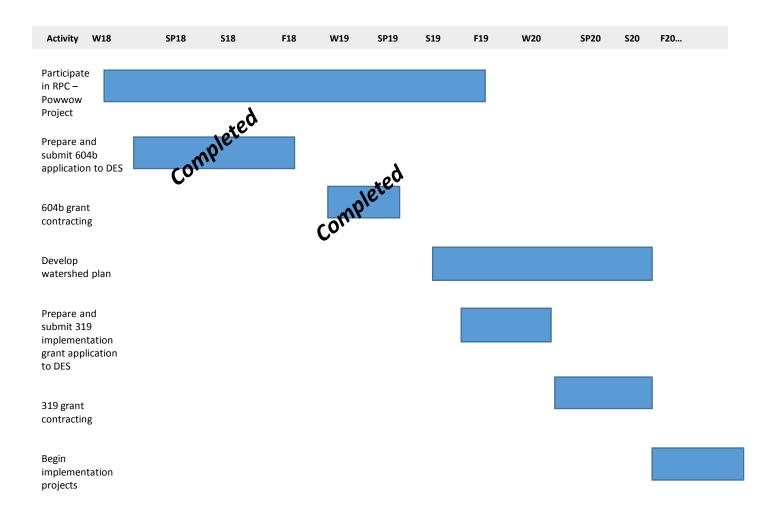
#### Attachment A: EPA Watershed Plan Elements "a" through "i"

- a) Identify pollution causes and sources: An identification of the causes and sources or groups of similar sources that will need to be controlled to achieve the load reductions estimated in this watershed-based plan (and to achieve any other watershed goals identified in the watershed-based plan), as discussed in item (b) immediately below. Sources that need to be controlled should be identified at the significant subcategory level with estimates of the extent to which they are present in the watershed (e.g., X number of storm drains that need retrofits; Y miles of gravel roads that need drainage BMPs; or Z linear miles of eroded streambank needing remediation).
- b) <u>Estimate pollution reductions needed</u>: An estimate of the load reductions expected for the management measures described under (c). Estimates should be provided at the same level as in item (a) above (e.g., the total load reduction expected for storm drain retrofits, gravel road BMPs or eroded streambanks). First quantify the pollutant loads for the watershed. Based on these pollutant loads, determine the reductions needed to meet water audity standards (or other goals).
- c) <u>Actions needed to reduce pollution</u>: A description of the NPS management measures that will need to be implemented to achieve the load reduction or habitat restoration scope estimated under paragraph (b) above (as well as to achieve other watershed goals identified in this watershedbased plan), and an identification (using a map or a description) of the critical areas in which those measures will be needed to implement this plan.
- d) <u>Costs and authority</u>: An estimate of the amounts of technical and financial assistance needed, associated costs, and/or the sources and authorities that will be relied upon, to implement this plan. Describe the types and sources of match that will be used to implement the project, keeping in mind that at least 40% of the project cost must be provided in non-federal match.
- Quireach and education: An information/education component that will be used to enhance
  public understanding of the project and encourage their early and continued participation in
  selecting, designing, and implementing NPS management measures.
- f) <u>Schedule</u>: A schedule for implementing the NPS management measures identified in this plan that is reasonably expeditious.
- g) <u>Milestones</u>: A description of interim, measurable milestones for determining whether NPS management measures or other control actions are being implemented.
- h) <u>Success indicators and evaluation</u>: A set of criteria that can be used to determine whether loading reductions or habitat restoration is being achieved over time and substantial progress is being made towards attaining water quality standards and, if not, the criteria for determining whether this watershed-based plan needs to be revised.
- Monitoring plan: A monitoring component to evaluate the effectiveness of the implementation efforts over time, measured against the criteria established under item (h) immediately above.

## Core watershed planning tasks

Task #	Task	Description
1.0	Information review	TMDL, VLAP data, trophic reports, etc.
2.0 Develop watershed plan elements		
2.1	Identify actions to reduce pollution	Watershed surveys
2.2	Estimate pollutant load reductions	BMP performance curve models
2.3	Prioritize actions	Cost, load reduction, level of difficulty
2.4	Develop success indicators	Environmental and social
2.5	Develop water quality monitoring plan	To measure success toward meeting water quality goal
3.0	MS4 stormwater permit crosswalk	Review permit, meet with towns
4.0	Assemble final plan	Publish plan, conduct outreach

### Country Pond Watershed Plan: DRAFT Timeline



### Watershed Planning

It's a journey!

### **QUESTIONS?**


















Sally Soule, Coastal Watershed Supervisor NHDES Watershed Assistance Section