Duration : 8 Night 9 Days

Who Can Join : Open For Solo Travellers, Couples,

**Group Of Friends & Family** 

Start Point : Chandigarh / Ahmedabad

End Point : Chandigarh / Ahmedabad

## **SUMMER ROUTE (March to October)**

Hometown - Chandigarh - Narkanda- Chitkul - Sangla - Kalpa - Tabo - Kaza - Chandra Taal - Manali - Chandigarh - Hometown

# WINTER ROUTE (November to February)

Hometown - Chandigarh - Narkanda - Chitkul - Sangla - Tabo - Kaza - Kalpa - Shimla - Chandigarh - Hometown



### DESCRIPTION


The name "Spiti" means "The Middle Land", i.e. the landbetween Tibet and India. Spiti Valley, with an averageheight of 12,500 feet above sea level, is a desert mountain which lies nestled between India and Tibet. With clear blue skies, snow-capped mountains piercing up and turquoise green streams as your companions. Spiti is an adventurelover's paradise, with the famed Spiti trek attracting thousands of adventure enthusiasts every year. Spiti River from Dhankar Monastery to Dhankar Lake promises gorgeous views of the villages below, and the Dhankar Lake itself is a place where you can sit back and relax amidst the cool mountain air.

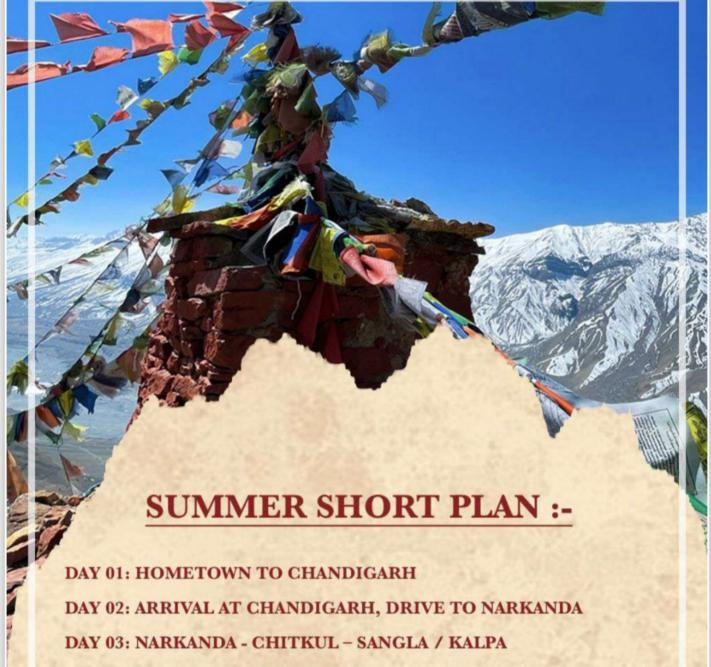
### **THRILLERS**

- World's Highest Post Office
- · Suicide Point
- Chandra Taal Lake (only in summer)
- · Kinnaur Kailash view
- Langza Village
- Hikkim Village

· Chitkul \*- Last village of Indo-Tibet Border (Only in Summer

- · Gue Monastery
- Kunzum Pass (14,931 feet)
- · Golden Buddha
- Komic Village
- Camping in Spiti \* (Only in Summer)
- · 150+Km off-roading
- · Pin parvati valley view
- Campfire
- Kaza Market
- Dhankhar Monastery
- · Shimla sightseeing
- Narkanda Sightseeing
- Kibber village
- Chicham Bridge





| | 160KM - 6HR TO 7HR | |

DAY 04: SANGLA - KAZA VIA KALPA | | 220KM - 6HR TO 7HR | |

DAY 05: SIGHSEEING DAY AT KAZA

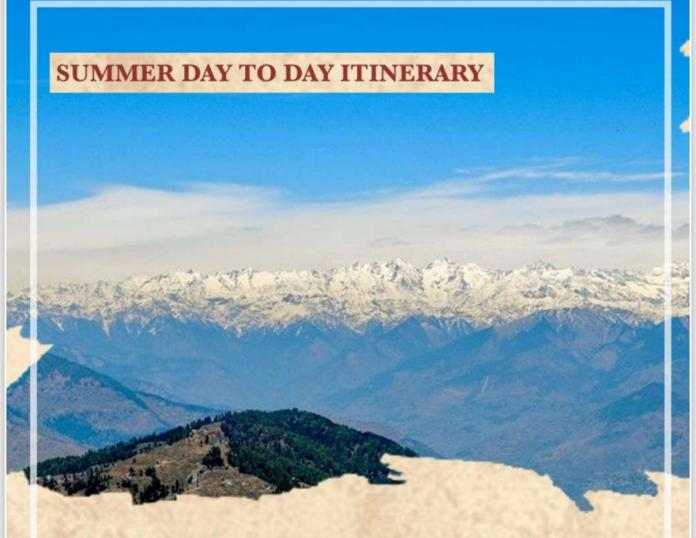
DAY 06: KAZA - CHANDRA TAAL | | 120KM - 4HR TO 5HR | |

DAY 07: CHANDRA TAAL - MANALI VIA KUNZUM PASS (14900 FT.)

| | 120KM - 4HR TO 5HR | |

DAY 08: MANALI - CHANDIGARH | | 320KM - 7HR TO 8HR | |

DAY 09: REACH HOMETOWN



DAY 01: HOMETOWN/AHMEDABAD TO CHANDIGARH

As per your train/flight schedule depart for chandigarh

DAY 02: MORNING ARRIVAL AT CHANDIGARH,
DRIVE TO NARKANDA | | 180KM - 6HR TO 7HR | |

Pickup from Chandigarh at 10:00 am nd get the Get the Delicious lunch in Haveli Restaurant.

Drive into Himalayan countryside via Solan, Shimla and Theog. We drive through apple orchards and villages along the way.

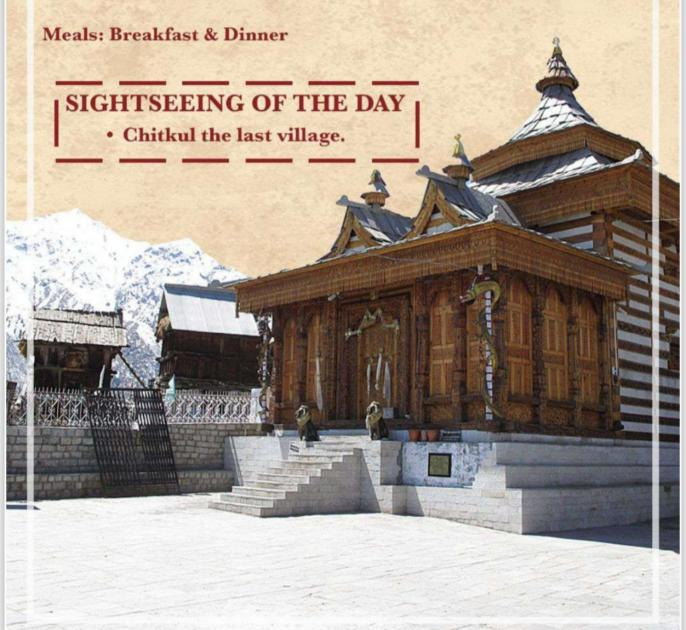
**Meals: Dinner** 

SIGHTSEEING OF THE DAY

• Narkanda on rought sightseeing

## 

Early morning breakfast, then we will start this adventurous tour by heading to Sarhan. Start from Narkanda in order to reach Sangla by afternoon. En route visit Chitkul - the last village on the Indo-Tibet border. relish Dhauladhar and Kinnaur-Garhwal mountain ranges from there.





DAY 04: SANGLA - KAZA VIA KALPA | | 220KM - 6HR TO 7HR | |

Post breakfast drive to kaza via Kalpa with Rupani river.
Then explore Kalpa and and visit Gue Mummy
Tabo monastery Dhankar monastery Kinnaur Kailash view
(If atmosphere is perfact).

Meals: Breakfast & Dinner

### SIGHTSEEING OF THE DAY

- Kinnaur Kailash view
- · Dhankar monastery
- Gue monastery
- 600 years old gue mummy

### DAY 05: SIGHSEEING DAY AT KAZA

Today morning after breakfast proceed for Kaza Sightseeing Hikkim, Komic and Langza. visit World highest postoffice which is last postoffice of india

Meals: Breakfast & Dinner

#### SIGHTSEEING OF THE DAY

- · Hikkim Village · Last post office
- Komic Village Golden Budhha
- Langza Village

#### HIKKIM VILLAGE

Hikkim village is situated at a very high elevation (4400m) in the Himalayas. The village and the region it self remain cut-off from other parts of the Himachal Pradesh state for half the year due to heavy snow fall over the mountain Passes.

Hikkim village has a post office situated at an elevation of 4400m and this post office is the one of the Highest Post Office in the World. Travellers make it this far to Hikkim village to take pride in mailing their

#### KOMIC VILLAGE

Visit Lundup Tsemo Gonpa Buddhisht Monastery.

The Monastery houses the Maitreya Buddha
(Future Buddha).People believe that the Maitreya
Buddha looks after the well beingof the villagers.

The 14th century Monastery has a fortified castle
made of slanted mud walls, taking you back through
the beautiful murals, scriptures, picture and arts.

### LANGZA VILLAGE

Located at an altitude of 14500 ft is one of the remotest villages of Himachal Pradesh. Green fields besotted on brown hills and distinctive houses constructed in Tibetan style architecture sums up the pictorial representation of Langza.



## DAY 06: KAZA - CHANDRA TAAL | | 120KM - 4HR TO 5HR | |

After breakfast we are depart for a Chandratal lake via Kee Gompa, Kibber Village and Chicham Bridge.

Chandra Taal Lake: Chandra Taal is a tourist destination for trekkers and campers. The lake is accessible by road from Batal and by road as well as on foot from Kunzum Pass from late May to early October. The road to Chandrataal branches off from NH-505 about 2.9 kilometres (1.8 mi) from Batal and 8 km from Kunzum Pass. This 12 km motor road runs as far as a parking lot 1 kilometre from the lake. One hasto travel on foot for the final 1 kilometre. It takes approximately two hours from Kunzum Pass to Chandra Taal.

Meals: Breakfast & Dinner

SIGHTSEEING OF THE DAY

• kunzum Pass • Key monastery

• Chandratal lake • Kibber village

· Chicham Bridge





DAY 07 : CHANDRA TAAL - MANALI | | 120KM - 4HR TO 5HR | |

After that proceed to Sissu.

Sissu is a small town in the Lahaul valley of Himachal Pradesh in India. It is around 40 km from Manali and located on the right bank of Chandra River, after that we will go through Atal tunnel.

Atal Tunnel (also known as Rohtang Tunnel), named after former Prime Minister of India, Atal Bihari Vajpayee is a highway tunnel built under the Rohtang Pass in the eastern Pir Panjal range of the Himalayas on the Leh-Manali Highway in Himachal Pradesh. At a length of 9.02 km, it is the longest highway single-tube tunnel above 10,000 feet (3,048 m) in the world.

Meals: Breakfast & Dinner

## SIGHTSEEING OF THE DAY

- Atul Tunnel
- · Solang valley

# DAY 08: MANALI - CHANDIGARH | 320KM - 7HR TO 8HR | |

After breakfast return journey from Manali to Chandigarh.

Meals: Breakfast



**DAY 09: REACH HOMETOWN** 

Reach your hometown with bunch of memories

## **INCLUSIONS**

- · Meals As per detail itinerary
- · Accommodation as per detail itinerary
- · Sightseeing as per detail itinerary
- · World's Highest Post Office
- · Key monastery
- Pin parvati valley view
- Campfire
- Kaza Market
- Kuzum pass (14900 ft.)
- Dhankhar Monastery
- Shimla sightseeing
- Narkanda Sightseeing
- Kibber village
- · Chicham Bridge
  - Chandratal Lake (Summer)
- Chitkul Last village on the Indo-Tibet Border
- Kinnaur Kailash view
- Langza Village | Hikkim Village | Komic Village
- Gue Monastery
- Bhimakali Temple (Winter)
- Forest entry frees
- All permits and Permissions
- Instructor, Tour leader and Support staff
- First Aid Kit | Oxygen Cylinder

## **EXCLUSIONS**

- · GST @ 5.0%
- 4x4 vehical
- Anything not mentioned under the head inclusions.
- Cost incidental to any change in the itinerary/ stay on account of flight cancellation due to bad weather, ill health, and road blocks and/ or any factors beyond control.