

TOUCHSTONE ARCHAEOLOGY LTD

Archaeological Evaluation

85-87 Spital Road, Maldon, Essex CM9 6EA

June 2017

© Touchstone Archaeology 2018 all rights reserved

Contents

List of Figures2
List of Plates2
1. Summary3
2. Introduction3
3. Site Description and Topography4
4. Planning Background4
5. Archaeological and Historical Background4
6. Aims and Objectives5
7. Methodology6
8. Monitoring7
9. Results7
10. Discussion
11. Finds
12. Conclusion
13. Acknowledgements8
14. References & Bibliography9
15. ECC Summary Form10

List of Figures:

- Figure 1 Location of Site 1:10,000
- Figure 2 Map overlay
- Figure 3 Plan of development
- Figure 4 Plan of piled foundations and trenches
- Figure 5 Site Matrix of Trenches
- Figure 6 EHER Summary Sheet 1
- Figure 7 EHER Summary Sheet 2

List of Plates:

- Plate 1 View of garage trench facing southeast
- Plate 2 View of garden planters facing east
- Plate 3 House trench 3 as an example of stratigraphy

Archaeological Monitoring and recording to Land at 85-87 Spital Road, Maldon, Essex CM9 6EA

NGR: TL 843120453

Site Code: SR14

1. Summary

Touchstone Archaeology carried out an archaeological watching brief on the site of 85-87 Spital Road, Maldon, Essex between October 2016 and April 2017. A Planning Application (MAL/14/00410) to construct a new house and garage was submitted to Maldon District Council, whereby the local authority requested that an Archaeological Watching brief be undertaken in order to determine the possible impact of the development on any archaeological remains. The work was carried out in accordance with Brief prepared by Historic Environment Advisor Maria Medlycott (MAL_00410_14_SpitalRoad_Maldon_brief dated 19th September 2014). The result of the watching brief was negative of archaeological features or deposits. The natural geology of London Clay and river terraces were reached at an average depth of between 0.1m and 0.8m below the modern ground surface. The Archaeological Watching brief has therefore been successful in fulfilling the primary aims and objectives of the Specification.

2. Introduction

Touchstone Archaeology was commissioned by Hunnaball Design and Technical Services on behalf of their client to carry out an archaeological watching brief at the above site. The watching brief was carried out from the October 2016 to April 2017 in accordance with the requirements set out within an Archaeological Brief *(MAL_00410_14_SpitalRoad_Maldon_brief dated 19th September 2014).*

3. Site Description and Topography

The proposed development site is situated on the south side of Spital Road (TL 843120453), to the west of the town of Maldon and within grounds that previously formed part of the C12th St Giles Leper Hospital (7713/7714-SAM) and the C17th Spital Farm. It lies on London Clay, river gravel terraces and local deposits of till at a height of 12m AOD (Fig.6).

4. Planning Background

The Maldon District Council granted planning permission (MAL/14/00410) for the construction of a new dwelling and garage at 85-87 Spital Road, Maldon, Essex CM9 6EA.

On the advice of the Historic Environment Adviser, a programme of archaeological works in the form of a watching brief was attached to the consent.

The results from the watching brief will be used to inform Maldon District Council of any further archaeological mitigation measures that may be necessary in connection with the development proposals.

5. Archaeological and Historical Background

The exact date of the foundation of the hospital is unknown, however, King Henry II's first grant was in the spring of 1164. The conveying of the grant has suggested that Henry II was the nominal founder, but the advowson belonged to the Mantell, Lord of the Manor, who had probably granted the site as a dependence of the Augustinian Bicknacre Priory. The Inquisition of 1402 stated that the Hospital of St Giles was founded by one of the Kings of England for the maintenance of a chaplain to celebrate divine service daily, and the relief of the leprous burgesses of the town, then a common disease throughout Europe, and that the master should have in aid of the maintenance of the lepres all forfeitures of unsound bread, ale, flesh and fish in the town. The Crown

took a keen interest in the hospital throughout its life and was involved in several disputes associated with it. In 1481 Edward IV granted the hospital and its lands to the Abbey and Convent of Beeleigh. At the time of the dissolution the hospital was closed and the lands rented to William Stokes. By 1768 the site had become Spital Farm and the hospital converted into a barn. The barn, having become ruinous was removed revealing the remains of the hospital. The Maldon Corporation restored the ruins in 1927.

6. Aims and Objectives

The aims and objectives of the watching brief were to ascertain whether or not archaeological remains and deposits were present, particularly in connection with the C12th Leper Hospital and the subsequent C17th Spital Farm.

The National Planning Policy Framework (NPPF) and Heritage Assets clarify a developer's responsibility in paragraphs 128 and 141.

Paragraph 128 states:

In determining applications, local planning authorities should require an applicant to describe the significance of any heritage assets affected, including any contribution made by their setting. The level of detail should be proportionate to the assets' importance and no more than is sufficient to understand the potential impact of the proposal on their significance. As a minimum the relevant historic environment record should have been consulted and the heritage assets assessed using appropriate expertise where necessary. Where a site on which development is proposed includes or has the potential to include heritage assets with archaeological interest, local planning authorities should require developers to submit an appropriate desk-based assessment and, where necessary, a field evaluation.

Paragraph 141 states:

Local planning authorities should make information about the significance of the historic environment gathered as part of plan-making or development management publicly accessible. They should also require developers to record and advance understanding of the significance of any heritage assets to be lost (wholly or in part) in a manner proportionate to their importance and the impact, and to make this evidence (and any archive generated) publicly accessible. However, the ability to record evidence of our past should not be a factor in deciding whether such loss should be permitted.

The aims set out in the Brief (September 2014) required a phased approach to the mitigation of the development site commencing with a WSI followed by a watching brief to all groundworks associated with the construction of the house and garage, with the results influencing the possibility of further work on the site such as further mitigation or excavation depending upon the amount and significance of any possible archaeological remains.

7. Methodology

The Brief called for a watching brief comprising of all groundworks associated with the construction of the house and garage. This comprised of several field visits between October 2016 and April 2017. The first visit was to monitor the excavation of the garage foundation trenches, the second visit the garden planters, the third visit the piled foundations to the house, the fifth visit the connecting groundbeam trenches between the piled foundations and the sixth visit the service trenches.

A 360° tracked mechanical excavator with a flat-bladed ditching bucket was used to remove the topsoil and subsoil to the depth required. The trenches to the garage, the planters and the service trenches were to a depth of 0.4m and did not reach natural geology (the strip foundations to the garage were stopped and changed for a piled foundation). The twenty-nine trenches (some 45cm and some 60cm in width) connecting the piled foundation were excavated to a depth of between 1.0m and 1.5m, exposing the natural geology of clay, sand and gravel at between 0.2m and 1.0m. All archaeological work was carried out in accordance with the specification. A single context recording system was used to record the deposits, and context recording numbers were assigned to all deposits for recording purposes. These are used in the report and shown in **bold**. All archaeological work was carried out in accordance with IFA standards and guidance.

8. Monitoring

Curatorial monitoring was available during the course of the watching brief.

9. Results

The watching brief provided a negative result for any archaeological features or deposits.

9.1 **The garage**

The garage trench, located at the NW entrance of the site reached a depth of 0.4m at which time excavation was stopped in favour of piled foundation. The brief excavation revealed made up ground over a modern gravel surface that was probably the original driveway of the existing house built between 1954 and 1979 (OS 1954, OS 1979).

9.2 **The planters and service trench**

The garden planter foundations and service trench, located at the SE end of the garden reached a depth of 0.4m and revealed made up ground.

9.3 **The house**

The house trenches, located towards the centre of the site reached a depth of between 1,0m and 1.5m. A common stratigraphic sequence was recognised across the site and comprised of levelling layers of red CBM and demolition (101) and silt, clay and CBM (102) overlaying a dark brown/black garden topsoil (103) and a dark brown stony soil (104). The natural geology of a grey silty clay (106) and an orange/brown sandy clay (107) sealing pockets of light grey medium stoned gravel (108), orange/brown sandy gravel (109). In trench 21 there was a small deposit of oyster shells (105) and in trenches 14 and 25 there was a blue/green clay with gravel inclusions at the base (110). Modern drains were uncovered in trenches 5 and 6 at 0.7m depth. Trench 18 contained four courses of C20th red brick construction with glazed brown clay pipe and

a concrete slab foundation of 0.5m and in trench 19 there was a concrete slab of 0.2m interpreted as an outbuilding, drainage pipe and garden path.

10. Discussion

The site formed part of the C12th Leper Hospital and the C17th Spital farm before a house was constructed between 1954 and 1979. The levelling layers were probably associated with the modern construction and the topsoil and garden layers are consistent with gardens and cultivation shown from the 1874 OS map. It is probable that the area was historically subject to agriculture, cultivation or gardens. The natural geology was encountered at between 0.2m on the southwest side of the site and 1.0m on the northeast side (Fig. 8-16).

11. Finds

There were no finds present.

12. Conclusion

The archaeological watching brief has been successful in fulfilling the primary aims and objectives set out in the planning condition and the archaeological specification and the result is a negative result for archaeological features and deposits

13. Acknowledgements

Touchstone Archaeology would like to thank the client, Laurance Hunnaball of Hunnaball Design and Technical Services for commissioning the project and for the cooperation and assistance of Fourways Trading and Dixon Piling. Thanks are also extended to Maria Medlycott, Historic Environment Advisor, Place Services, for her help and advice and to Bartek Cichy for the Map overlays. The fieldwork was supervised, the project managed and the report written by Zoe Schofield of Touchstone Archaeology, assisted by fellow archaeologist Peter Cichy.

Zoe Schofield

Touchstone Archaeology

15th June 2017

14. References

Institute for Field Archaeologists (IfA), Rev (2008). *Standard and Guidance for archaeological field evaluation*

ECC HER data 2016

OS Mapping 1874-2014

WSI SR14



Heritage Category:					
		Scheduling			
List En	try No :	1020915			
County:	Essex				
District:	Maldon				
Parish:	Maldon				

Each official record of a scheduled monument contains a map. New entries on the schedule from 1988 onwards include a digitally created map which forms part of the official record. For entries created in the years up to and including 1987 a hand-drawn map forms part of the official record. The map here has been translated from the official map and that process may have introduced inaccuracies. Copies of maps that form part of the official record can be obtained from English Heritage.

This map was delivered electronically and when printed may not be to scale and may be subject to distortions. All maps and grid references are for identification purposes only and must be read in conjunction with other information in the record.

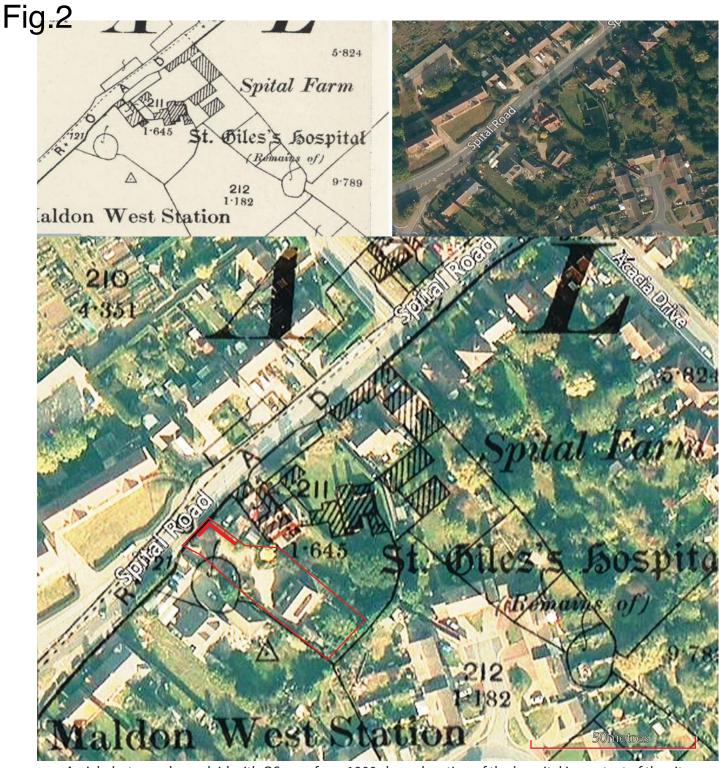
List Entry NGR:	TL 84328 06484
Map Scale:	1:10000
Print Date:	28 November 2014

Name: The medieval leper hospital of St Giles

1 Waterhouse Square, 138 -142 Holborn, EC1N 2ST Tel: 020 7973 3000 www.english-heritage.co.uk

ENGLISH HERITAGE

Fig.1

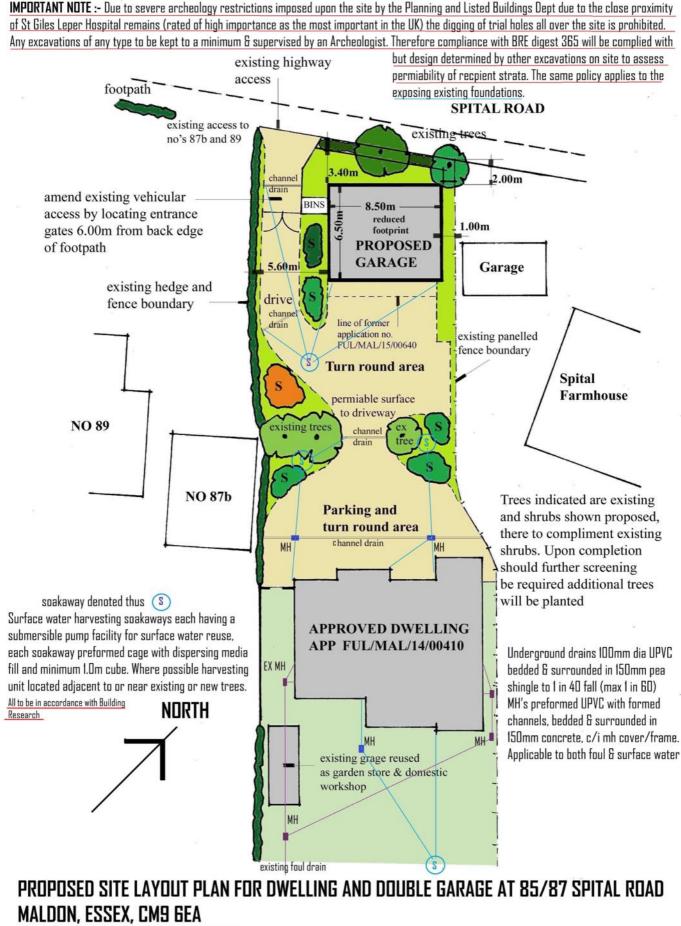


Aerial photograph overlaid with OS map from 1900 shows location of the hospital in context of the site

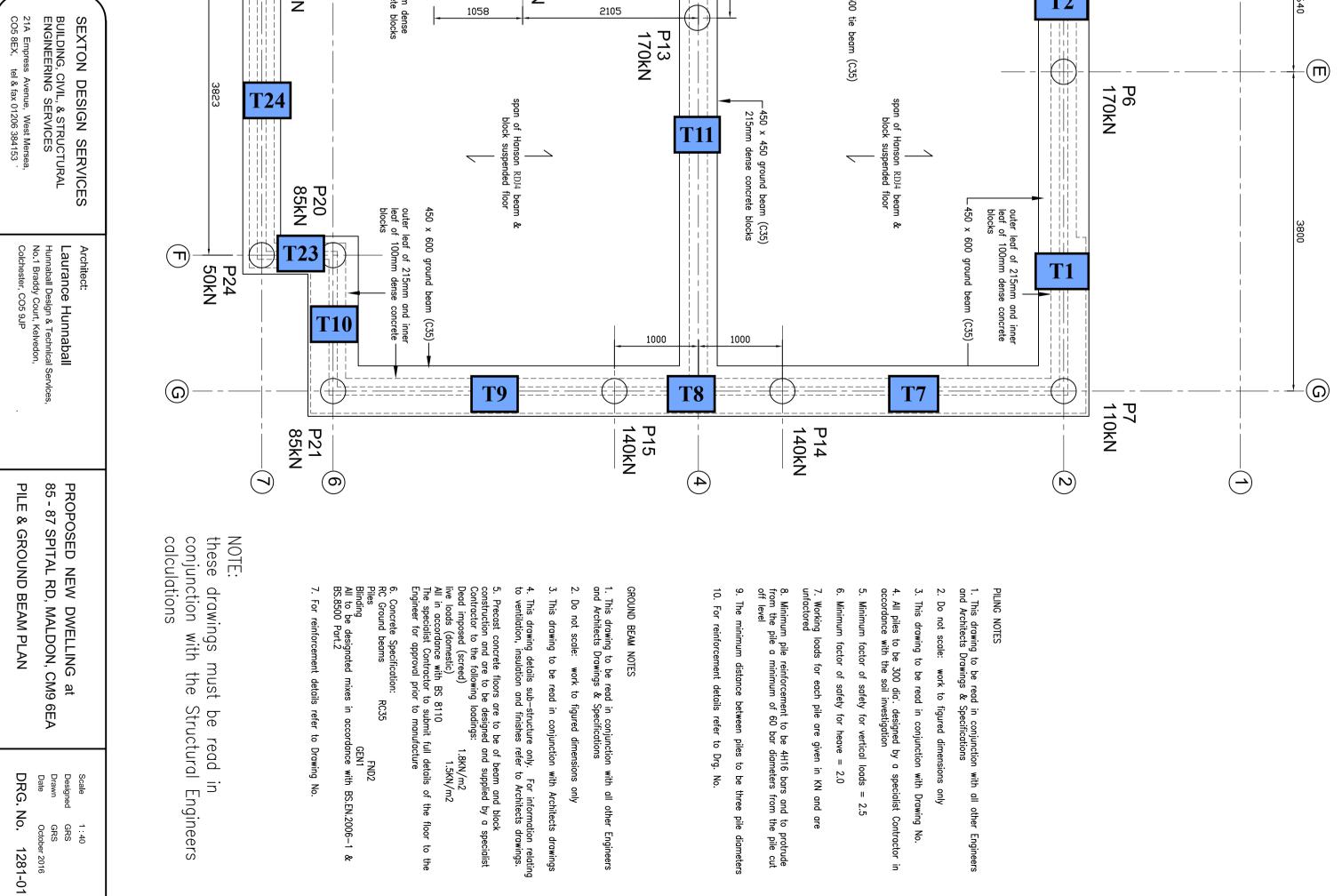
23.3 B.M.123.6 tal Sur. 117.5

Essex LIV, Ordnance Survey Six-inch England and Wales, 1874 shows gardens within site boundary

Fig.3



DRAWING NUMBER :- LP/AG/03/2016/b SCALE :- 1:250 DATE :- APRIL 2016



scale 1 ; 40

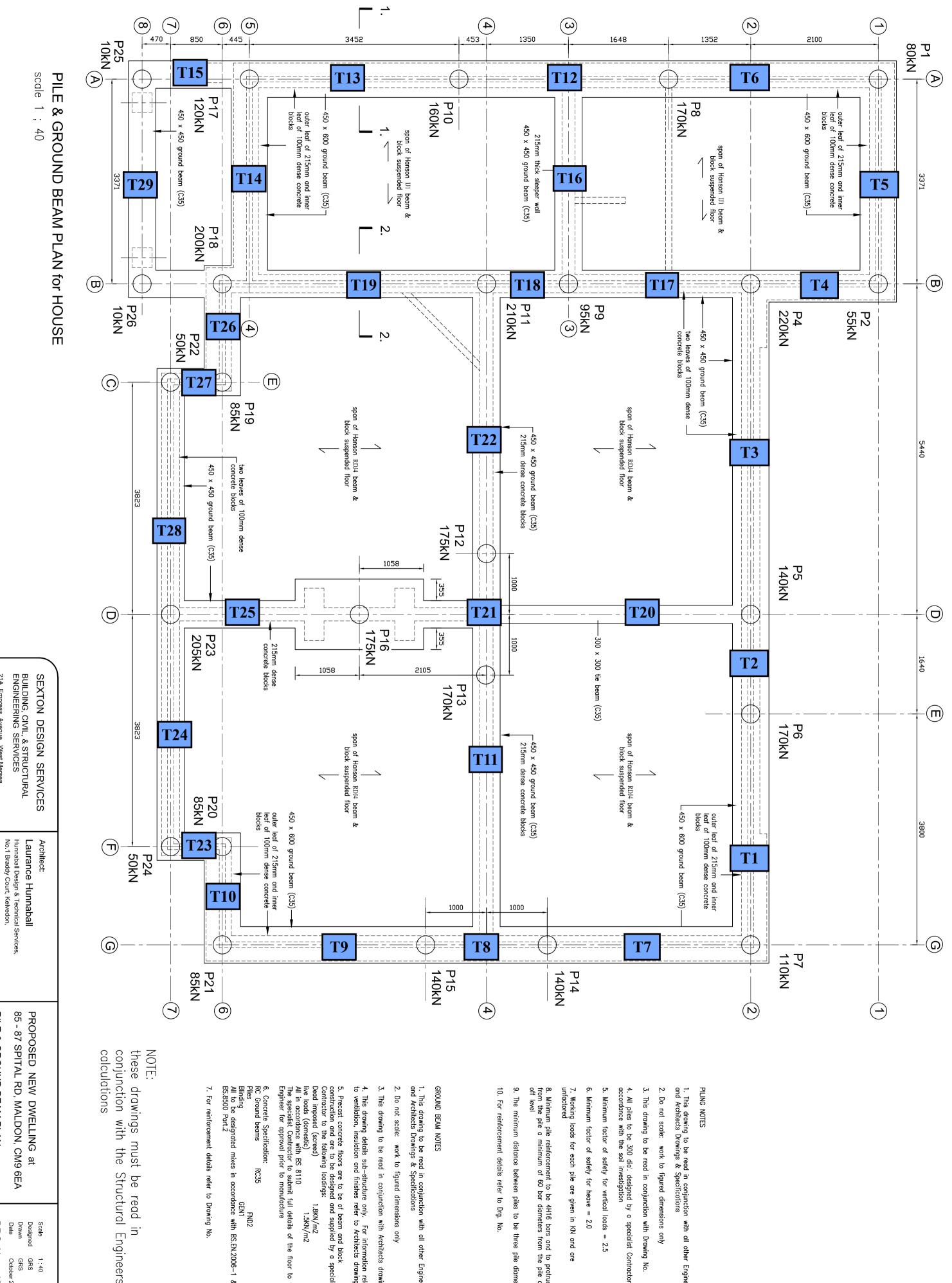


Fig.4

Site Matrix

Trench	Direction	Width	Length	Depth	101	102	103	104	105	106
					Levelling Layer	Levelling Layer	Garden	Garden	Organic	Clay
							Dark Brown/			
					Red CBM &		Black Topsoil	Dark Brown		Grey Silty Clay/
					Demolition	Silt/Clay/CBM	No Inclusions	Stony Soil	Oyster Shells	No Inclusions
1	EW	0.60	3.8m	1.0m	Ν	0.2m	N	N	N	0.6m
2	EW	0.45	1.64m	1.1m	Ν	0.5m	Ν	N	N	0.4m
3	EW	0.45	5.44m	1.3m	Ν	0.6m (W) 0.7m (E)	N	N	N	0.2m
4	NS	0.45	2.1m	1.0m	0.2m	0.5m	N	N	N	0.3m (mixed)
5	EW	0.60	3.37m	1.2m	0.2m	Ν	0.2m	0.6m	N	Ν
6	NS	0.60	3.45m	1.1m	0.2m	Ν	0.2m	0.3m	N	0.1m
7	NS	0.60	3.35m	1.1m	Ν	0.4m	N	0.4m	N	0.1m
8	NS	0.60	2.00m	1.1m	Ν	0.6m	N	N	N	0.2m
9	NS	0.60	2.45m	1.1m	Ν	0.8m	N	N	N	Ν
10	EW	0.60	1.62m	1.1m	Ν	0.3m	N	N	N	Ν
11	EW	0.45	4.44m	1.1m	Ν	0.1m	N	0.4m	N	0.2m
12	NS	0.60	3.45m	1.4m	0.2m	Ν	0.1m	0.4m	N	Ν
13	NS	0.60	3.45m	1.5m	0.2m	Ν	0.2m	0.6m	N	N
14	EW	0.60	3.37m	1.3m	0.2m	Ν	0.2m	0.4m	N	Ν
15	NS	0.45	1.76m	1.5m	0.2m	Ν	0.3m	0.5m	N	N
16	NS	0.45	3.37m	1.05m	Ν	0.2m	N	N	N	0.65m
17	EW	0.45	3.0m	1.2m	0.2m	Ν	0.2m	0.2m	N	N

18	NS	0.45	1.35m	1.2m	0.2m	0.3m (N) 0.8m (S)	N	N	N	N
19	NS	0.45	3.45m	1.2m	0.2m	0.4m (S) 0.6m (N)	Ν	Ν	Ν	N
20	EW	0.30	4.35m	1.3m	Ν	0.3m	N	0.5m	N	N
21	EW	0.30	2.00m	1.2m	N	0.25m	N	0.4m	0.05m	N
22	NS	0.45	4.44m	1.2m	N	0.2m	N	0.7m	N	N
23	NS	0.45	0.85m	1.2m	N	0.1m	N	0.6m	N	N
24	NS	0.45	3.81m	1.2m	N	0.3m	N	N	N	N
25	NS	0.30	3.02m	1.2m	N	0.4m	N	N	N	N
26	EW	0.45	1.61m	1.2m	0.3m	N	N	0.4m	N	N
27	NS	0.45	0.85m	1.2m	0.3m	N	N	0.4m	N	N
28	EW	0.45	3.82m	1.3m	0.3m	N	N	0.4m	N	N
29	EW	0.45	3.37m	1.4m	0.1m	N	0.2m	0.3m	N	N

107	108	109	110	Notes
Clay	Gravel	Gravel	Gravel	
Orange/ Brown		Orange/Brown Sand	Blue/Green Clay	
Sandy Clay	Light Grey Gravel	Gravel Inclusions	Gravel Inclusions	
No Inclusions	Medium Stones	Medium Stones	Medium Stones	
0.2m	Ν	Ν	N	Ν
0.2m	N	Ν	Ν	Ν
0.3m (W)	0.2m (W) 0.4m (E)	Ν	N	Ν
N	0.3m (mixed)	Ν	N	Ν
0.2m	N	Ν	Ν	Drain 0.7m
0.3m	N	Ν	N	Drain 0.7m
0.2m	N	Ν	N	Ν
0.3m	N	Ν	N	Ν
0.3m	N	Ν	N	Ν
Ν	0.8m (mixed)	0.8m (mixed)	N	Ν
0.4m (W)	0.1m (E)	0.3m (E)	Ν	Ν
0.3m	0.2m	0.2m	N	Ν
0.5m	N	Ν	N	Ν
0.3m (W) 0.5m (E)	N	Ν	0.2 (W)	Ν
0.5m (S)	0.5m (N)	Ν	N	Ν
0.2m	N	Ν	N	Ν
N	Ν	0.6m	N	Ν

				(N) C20th 4 Courses Red Brick/
				Glazed Brown Clay Pipe/
Ν	Ν	0.2m	N	Concrete Slab Foundation 0.5m
0.4m (S)	0.1m	0.1m	N	(N) Concrete Slab 0.2m
0.5m	Ν	0.3m (Centre)	N	
0.5m	N	N	N	
Ν	0.3m (mixed)	0.3m (mixed)	N	
Ν	0.5m (mixed)	0.5m (mixed)	N	
Ν	0.8m (mixed)	0.8m (mixed)	N	
2.0 (W) 0.8m (E)	N	0.4m (W)	0.2m (W)	
Ν	0.5m (mixed)	0.5m (mixed)	N	
Ν	0.5m (mixed)	0.5m (mixed)	N	
Ν	0.5m (mixed)	0.5m (mixed)	N	
0.3m	0.1m	0.4m	N	

Site Name/Address: 85/87 Spital Roa	d, Maldon, Essex CO5
Parish: Maldon	District: Maldon
NGR: TL 843120453	Site Code: SR14
Type of Work: Watching Brief	Site Director/Group: Zoe Schofield Touchstone Archaeology
Date of Work: 29 th September 2016	Size of Area Investigated:
Location of Finds/Curating Museum: Colchester Museum	Funding source: Landowner
Further Seasons Anticipated? Yes	Related EHCR No's: 7713/7714/7719
Final Report: TBA	OASIS number:
Periods Represented:	

SUMMARY OF FIELDWORK RESULTS:

A watching brief was carried out at 85/87 Spital Road, Maldon on 29th September 2016 to the foundation trenches of the proposed garage. A 20th century gravel driveway was uncovered to the full extent of the foundation at a depth of c.40cm. Building control visited the site and requested that the excavations stop and the type of foundation be reconsidered because of the close proximity to the trees. The excavation was bought to a halt and the driveway layer left in situ. Fragments of 20th century clay drainage pipe and modern building rubble were in the subsoil. There were no archaeological remains or deposits.

Previous Summaries/Reports:					
FW Notification Form 10^{th} October 20	16				
Author of Summary: ZOE SCHOFIELD	Date of Summary:	10 th October 2016			

Site Name/Address: 85/87 Spital Ro	ad, Maldon, Essex	
Parish: Maldon	District: Maldon	
NGR: TL 843120453	Site Code: SR14	
Type of Work: Watching Brief	Site Director/Group: Touchstone Archaeology, Zoe Schofield	
Date of Work: 22 nd -24 th November	Size of Area Investigated: 29 trenches within the footprint of 12.120m x 14.251 (172sqm)	
Location of Finds/Curating Museum: Colchester Museum - No finds	Funding source: Landowner	
Further Seasons Anticipated? Yes	Related EHCR No's: 7713/7714/7719	
Final Report: TBA	OASIS number:	
Periods Represented: Modern		

SUMMARY OF FIELDWORK RESULTS:

On 12th October Touchstone Archaeology attended the site to monitor groundworks of trenches to create flower-beds. The beds required a shallow foundation of 0.4m and revealed only made up ground.

On 14th November Touchstone Archaeology attended site to monitor the installation of Piles. This produced no finds.

Between 22nd November and 24th November Touchstone Archaeology attended site to monitor the excavation of foundation trenches between the piles. There were 29 trenches at a depth of between 1.0-1.5m in depth that revealed a common sequence of stratigraphy of levelling layers for the construction of the house immediately overlaying natural clay and pockets of gravel. A (102) A levelling layer of brown silty clay with modern CBM of 0.1 - 0.8m used as a levelling layer for the construction of the house between 1954 and 1979 (OS Map) overlaying (103) A dark brown/black organic topsoil of 0.1-0.3m to the NE of the site and (104) A dark brown silty clay soil with small stone inclusions of 0.2-0.7m to the whole of the site. Immediately beneath this at a depth of 0.5-0.9 mwas (106) a grey silty clay with no inclusions of 0.1-0.65 m, (107) an orange/brown clay with no inclusions of 0.2-0.8m, a mix of (108) a light grey gravel with small to medium stones 0.1-0.8m and (109) an orange/brown sandy gravel with small to medium stone inclusions 0.2-0.8m. To the NW of the site there was a blue/green clay of 0.2m with small stone inclusions at the base of the trench. In Trench 21 there was a small deposit of oyster shells at 0.5m with one piece of burnt flint and one piece of burnt modern roof tile. Modern drainage was also encountered.

There were no archaeological finds or deposits.

Previous Summaries/Reports:

FW Notification form 10th October 2016 Fieldwork Summary 10th October 2016

Author of Summary:	Date of Summary: 28 th November 2016
	28 NOVERIDEL 2010

Plate 1



Plate 2



Plate 3



OASIS DATA COLLECTION FORM: England

List of Projects | Manage Projects | Search Projects | New project | Change your details | HER coverage | Change country | Log out

Printable version

OASIS ID: zoeschof1-226346

Project details

Project name	85/87 Spital Road, Maldon CM9 6EA
Short description of the project	Archaeological monitoring of groundworks for proposed dwelling and garage.
Project dates	Start: 01-10-2016 End: 01-04-2017
Previous/future work	No / No
Any associated project reference codes	SR15 - Sitecode
Any associated project reference codes	FUL/MAL/14/00410 - Planning Application No.
Any associated project reference codes	7713 - Related HER No.
Any associated project reference codes	1620557 - NMR No.
Type of project	Recording project
Site status	Local Authority Designated Archaeological Area
Current Land use	Residential 1 - General Residential
Monument type	NONE None
Significant Finds	NONE None
Investigation type	"Watching Brief"
Prompt	Planning condition

Project location

Country	England
Site location	ESSEX MALDON MALDON 85/87 Spital Road
Postcode	CM9 6EA
Study area	190 Square metres
Site coordinates	TL 84312 06453 51.725936589911 0.669005913865 51 43 33 N 000 40 08 E Point
Lat/Long Datum	Unknown
Height OD / Depth	Min: 33.5m Max: 33.8m

Project creators

Name of Organisation	Zoe Schofield
Project brief originator	Local Authority Archaeologist and/or Planning Authority/advisory body
Project design originator	Zoe Schofield
Project director/manager	Zoe Schofield
Project supervisor	Zoe Schofield
Type of sponsor/funding body	Landowner

Project archives

Physical Archive Exists?	No
Digital Archive recipient	Zoe Schofield
Digital Archive ID	SR14
Digital Contents	"other"
Digital Media available	"Images raster / digital photography","Text"
Paper Archive recipient	Essex HER
Paper Archive ID	SR14
Paper Contents	"other"
Paper Media available	"Aerial Photograph","Context sheet","Drawing","Map","Matrices","Photograph","Plan","Report"

Project bibliography 1

	Grey literature (unpublished document/manuscript)
Publication type	
Title	Archaeological monitoring at 85/87 Spital Road, Maldon, Essex CM9 6EA
Author(s)/Editor(s)	Schofield Z
Other bibliographic details	SR14
Date	2015
Issuer or publisher	Schofield Z
Place of issue or publication	website: www.touchstonearchaeology.com
Description	PDF Report comprising of descriptive text, photographs, maps, drawings.
URL	www.touchstonearchaeology.com
Entered by	Mark Barratt (oasis@historicengland.org.uk)
Entered on	7 September 2018

OASIS:

Please e-mail Historic England for OASIS help and advice © ADS 1996-2012 Created by Jo Gilham and Jen Mitcham, email Last modified Wednesday 9 May 2012 Cite only: http://www.oasis.ac.uk/form/print.cfm for this page

Cookies Privacy Policy