Gogebic County Road Commission 2021 Transportation Asset Management Plan



A plan describing the Gogebic County Road Commission's transportation assets and conditions

Prepared by: Philip Strong, P.E. Highway Engineer 200 N Moore Street Courthouse Annex Bessemer, MI 49911

CONTENTS

Tab	le of Figures	ii
Tab	le of Tables	iii
Exe	cutive Summary	iv
Intro	oduction	5
1.	Pavement Assets	6
	Inventory of Assets Condition, Goals, and Trend Modelled Trends, Gap Analysis, and Planned Projects	
2. B	Bridge Assets	14
	Inventory of Assets Condition, Goals, and Trend Programmed/Funded Projects, Gap Analysis, and Planned Projects	
3. C	Culvert Assets	20
	Inventory of Assets Goals Planned Projects	
4. Si	ignal Assets	22
	In the second seco	
	Inventory of Assets Goals	ark not defined.
5. Fi	Goals Error! Bookm	ark not defined. ark not defined.
5. Fi	Goals	ark not defined. ark not defined. 24
	Goals	ark not defined. ark not defined. 24 24
6. R	GoalsError! Bookm Planned ProjectsError! Bookm Tinancial Resources Anticipated Revenues & Expenses	ark not defined. ark not defined. 24 24 28
6. R 7. C	Goals	ark not defined.
6. R 7. C 8. Pi	Goals Error! Bookm Planned Projects Error! Bookm Tinancial Resources Anticipated Revenues & Expenses Risk of Failure Analysis Coordination with Other Entities	ark not defined.
6. R 7. C 8. P A. P	Goals Error! Bookm Planned Projects Error! Bookm Tinancial Resources Anticipated Revenues & Expenses Risk of Failure Analysis Coordination with Other Entities Proof of Acceptance Proof of Acceptance	ark not defined. ark not defined. 24 24 28 30 31 33
6. R 7. C 8. Pi A. P B. B	Goals Error! Bookm Planned Projects Error! Bookm Sinancial Resources Anticipated Revenues & Expenses Risk of Failure Analysis Soordination with Other Entities Coordination with Other Entities Proof of Acceptance Pavement Asset Management Plan Plan	<i>bark not defined.</i> <i>24</i> <i>24</i> <i>24</i> <i>24</i> <i>24</i> <i>28</i> <i>30</i> <i>31</i> <i>33</i> <i>31</i> <i>33</i> <i>31</i> <i>33</i> <i>33</i>
6. R 7. C 8. P A. P B. B C. C	Goals Error! Bookm Planned Projects Error! Bookm Sinancial Resources Anticipated Revenues & Expenses Risk of Failure Analysis Scoordination with Other Entities Coordination with Other Entities Proof of Acceptance Pavement Asset Management Plan Pridge Asset Management Plan Culvert Asset Management Plan Supplement Culvert Asset Management Plan Supplement	ark not defined.
6. R 7. C 8. P A. P B. B C. C	Goals Error! Bookm Planned Projects Error! Bookm Tinancial Resources Anticipated Revenues & Expenses Risk of Failure Analysis Coordination with Other Entities Coordination with Other Entities Proof of Acceptance Pavement Asset Management Plan Plan Bridge Asset Management Plan Culvert Asset Management Plan Culvert Primer Culvert Primer	ark not defined.
6. R 7. C 8. Pi A. P B. B C. C D. 1	Goals	ark not defined.

TABLE OF FIGURES

Figure 1: Map showing location or roads managed by GCRC and the current condition for paved roads in green for good (PASER 10, 9, 8), yellow for fair (PASER 7, 6, 5), and red for poor (PASER 4, 3, 2, 1) and for unpaved roads in blue	7
Figure 2: Pavement type by percentage maintained by GCRC. Undefined pavements have not been inventoried in GCRC's asset management system to date, but will be included as data becomes available	8
Figure 3: county primary network condition, goals, and trend	9
Figure 4: county local network condition, goals, and trend	10
Figure 5: Distribution of IBR numbers for current condition (solid) and for goals (dotted)	11
Figure 6 : Map illustrating planned projects for pavement assets	13
Figure 7: Map illustrating locations of GCRC's bridge assets	15
Figure 8: Condition, projected trend, and goal for GCRC's good/fair and structurally deficient bridges	
Figure 9: Key transportation links in GCRC's road and bridge network	29

TABLE OF TABLES

Table 1: Roadsoft Modelled Trends, Planned Projects, and Gap Analysis for 's Road Assets	12
Table 2: Type, Size, and Condition of GCRC's Bridge Assets	16
Table 3: Planned Projects and Gap Analysis	19
Table 4: Annual Fiscal-Year Revenues & Expenditures per Fiscal Year	27

EXECUTIVE SUMMARY

As conduits for commerce and connections to vital services, roads and bridges are some of the most important assets in any community, and other assets like culverts, traffic signs, traffic signals, and utilities support and affect roads and bridges. The Gogebic County Road Commission's (GCRC) roads, bridges, and support systems are also some of the most valuable and extensive public assets, all of which are paid for with taxes collected from ordinary citizens and businesses. The cost of building and maintaining these assets, their importance to society, and the investment made by taxpayers all place a high level of responsibility on local agencies to plan, build, and maintain roads, bridges, and support assets in an efficient and effective manner. This asset management plan is intended to report on how GCRC is meeting its obligations to maintain the public assets for which it is responsible.

This plan identifies GCRC's assets and condition and how GCRC maintains and plans to improve the overall condition of those assets. An asset management plan is required by Michigan Public Act 325 of 2018, and this document represents fulfillment of some of GCRC's obligations towards meeting these requirements. However, this plan and its supporting documents are intended to be much more than a fulfillment of required reporting. This asset management plan helps to demonstrate GCRC's responsible use of public funds by providing elected and appointed officials as well as the general public with the inventory and condition information of GCRC's assets, and it gives taxpayers the information they need to make informed decisions about investing in GCRC's essential transportation infrastructure.

INTRODUCTION

Asset management is defined by Public Act 325 of 2018 as "an ongoing process of maintaining, preserving, upgrading, and operating physical assets cost effectively, based on a continuous physical inventory and condition assessment and investment to achieve established performance goals". In other words, asset management is a process that uses data to manage and track assets, like roads and bridges, in a cost-effective manner using a combination of engineering and business principles. This process is endorsed by leaders in municipal planning and transportation infrastructure, including the Michigan Municipal League, County Road Association of Michigan, the Michigan Department of Transportation (MDOT), and the Federal Highway Administration (FHWA). The Gogebic County Road Commission is supported in its use of asset management principles and processes by the Michigan Transportation Asset Management Council (TAMC), formed by the State of Michigan.

Asset management, in the context of this plan, ensures that public funds are spent as effectively as possible to maximize the condition of the road and bridge network. Asset management also provides a transparent decision-making process that allows the public to understand the technical and financial challenges of managing transportation infrastructure with a limited budget.

The Gogebic County Road Commission (GCRC) has adopted an "asset management" business process to overcome the challenges presented by having limited financial, staffing, and other resources while needing to meet road users' expectations. GCRC is responsible for maintaining and operating over 592.844 lane miles of roads and 61 bridge structures. It is also responsible for 2,500 culverts and 0 signals.

This 2021 plan identifies GCRC's transportation assets and their condition as well as the strategy that GCRC uses to maintain and upgrade particular assets given GCRC's condition goals, priorities of network's road users, and resources. An updated plan is to be released approximately every three years both to comply with Public Act 325 and to reflect changes in road conditions, finances, and priorities.

Questions regarding the use or content of this plan should be directed to Philip Strong at 200 N Moore Street, Courthouse Annex, Bessemer, MI 49911 or at (906) 667-0233.

1. PAVEMENT ASSETS



GCRC is responsible for 592.844 lane miles of public roads. An inventory of these miles divides them into different network classes based on road purpose/use and funding priorities as identified at the state level: county primary road network, which is prioritized for state-level funding, and county local road network.

reversion of the second of the

Inventory of Assets

Figure 1: Map showing location or roads managed by GCRC and the current condition for paved roads in green for good (PASER 10, 9, 8), yellow for fair (PASER 7, 6, 5), and red for poor (PASER 4, 3, 2, 1) and for unpaved roads in blue

Of GCRC's 592.844 miles of road, 243.7 miles are classified as county primary and 349.144 miles are classified as county local (Figure 1 identifies these paved roads in green, yellow, and red with the colors being determined based on the road segment's condition). GCRC also manages 0 miles that are classified as part of the National Highway System (NHS); the NHS is subject to special rules and regulations and has its own performance metrics dictated by the FHWA. In addition, GCRC has 276.831 miles of unpaved roads (Figure 1 identifies these unpaved roads in blue).

More detail about these road assets can be found in GCRC's Roadsoft database or by contacting GCRC.

Types

GCRC has multiple types of pavements in its jurisdiction, including asphalt, sealcoat, and undefined; it also has unpaved roads (i.e., gravel and/or earth). Figure 2 shows a breakdown of these pavement types for all of GCRC's road assets.

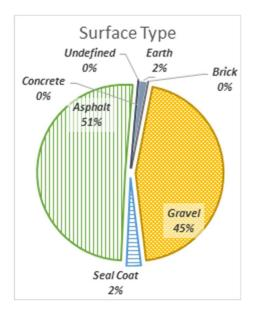


Figure 2: Pavement type by percentage maintained by GCRC. Undefined pavements have not been inventoried in GCRC's asset management system to date, but will be included as data becomes available.

Condition, Goals, and Trend

Paved Roads

Paved roads in Michigan are rated using the Pavement Surface Evaluation and Rating (PASER) system, which is a 1 to 10 scale with 10 being a newly constructed surface and 1 being a completely failed surface. PASER scores are grouped into TAMC definition categories of good (8-10), fair (5-7), and poor (1-4) categories. GCRC collects PASER data every two years on 100 percent of those portions of its county primary and county local networks that are eligible for federal funding. In addition, GCRC uses its own staff and resources to collect PASER data on 100 percent of its county primary and county local networks that are not eligible for federal funding every two years.

Currently, the county primary network has 24% of its roads in good condition, 41% in fair condition, and 35% in poor condition, and the county local network has 9% of its roads in good condition, 27% in fair condition, and 65% in poor condition (Figure 3 and Figure 4). GCRC's long-range goal for the county primary network is to have 40% of roads in good condition, 40% in fair condition, and 20% in poor condition, and for the county local network is to have 20% of roads in good condition, 15% in fair

condition, and 65% in poor condition (Figure 3 and Figure 4). Figure 3 and Figure 4 illustrate the historical and current condition (solid bars) of GCRC's county primary and county local networks, respectively; they also illustrate the projected trend (shaded bars), the overall trend in condition (trendlines), and GCRC's goal (final solid bar).

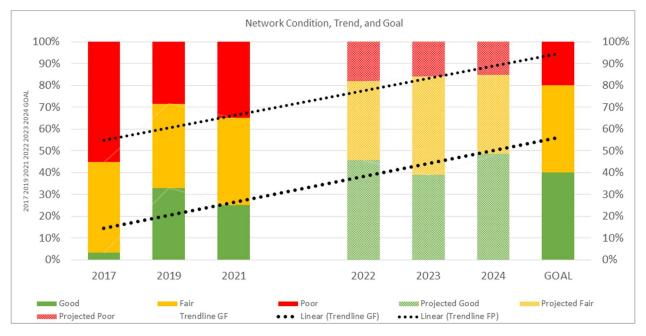


Figure 3: county primary network condition, goals, and trend

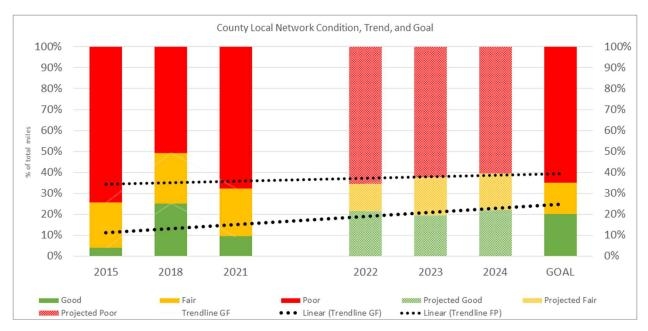


Figure 4: county local network condition, goals, and trend

Unpaved Roads

Unpaved roads rated with the Inventory-based Rating System[™] receive an IBR number ranging from 1 to 10, with a 9 or 10 (less than one year old) having good surface width, good or fair drainage, and good structural adequacy and a 1 having poor surface width, poor drainage, and poor structural adequacy. IBR numbers can be grouped in a similar fashion as the TAMC definitions into good (8-10), fair (5-7), and poor (1-4) categories. Figure 5 illustrates the historical and/or current condition (solid bar[s]), the projected trend (shaded bars), and GCRC's goal (final solid bar).



Figure 5: Distribution of IBR numbers for current condition (solid) and for goals (dotted)

Modelled Trends, Gap Analysis, and Planned Projects

Network 1 (<243.7 m	iles)						
					t Condition ecast		
Treatment	Annual Miles of Treatment	Years of Life	Trigger- Reset	Annual Miles of Treatment	Trigger- Reset	Annual Miles of Treatment	Trigger- Reset
Crack Seal	20	1	7–7	20	7–7		7–7
Chip Seal	15	7	5, 6-8	15	5, 6-8		5, 6-8
HMA Overlay		9	3, 4–9		3, 4-9		3, 4-9
Pulverize & Repave		20	1, 2, 3-10		1, 2, 3-10		1, 2, 3-10
Cold in Place Recycling & 2" Overlay	2.8	25	2, 3-10	2.8	2, 3-10		1, 2, 3-10
[Treatment 6]							
[Treatment 7]							
[Treatment 8] Network 2 (349.144 r	niles)						
	niles)				t Condition	Necessary	
	niles) Annual Miles of Treatment	Years of Life	Trigger- Reset		t Condition ecast Trigger- Reset	Necessary	
Network 2 (349.144 r Treatment	Annual Miles of Treatment 20	Life 1		Fore Annual Miles of	ecast Trigger-	Necessary f De Annual Miles of	o Overcomo ficit Trigger-
Network 2 (349.144 r Treatment Crack Seal	Annual Miles of Treatment	Life	Reset 7–7 5, 6-8	Fore Annual Miles of Treatment	ecast Trigger- Reset	Necessary f De Annual Miles of	to Overcome ficit Trigger- Reset
Network 2 (349.144 r Treatment Crack Seal Chip Seal	Annual Miles of Treatment 20	Life 1	Reset	Fore Annual Miles of Treatment 20	Trigger- Reset	Necessary f De Annual Miles of	io Overcome ficit Trigger- Reset 7–7
Network 2 (349.144 r Treatment Crack Seal Chip Seal HMA Overlay Pulverize & Repave	Annual Miles of Treatment 20 3	Life 1 7	Reset 7–7 5, 6-8 3, 4-9 1, 2, 3-10	Fore Annual Miles of Treatment 20 1	Trigger- Reset 7–7 5, 6-8 3, 4-9 1, 2, 3-10	Necessary f De Annual Miles of	o Overcome ficit Trigger- Reset 7–7 5, 6-8
Network 2 (349.144 r Treatment Crack Seal Chip Seal HMA Overlay Pulverize & Repave Cold in Place Recycling & 2"	Annual Miles of Treatment 20 3 0.5	Life 1 7 9	Reset 7–7 5, 6-8 3, 4-9	Fore Annual Miles of Treatment 20 1 0.5	Trigger- Reset 7–7 5, 6-8 3, 4-9	Necessary f De Annual Miles of	o Overcome ficit Trigger- Reset 7–7 5, 6-8 3, 4-9
Network 2 (349.144 r Treatment Crack Seal Chip Seal HMA Overlay	Annual Miles of Treatment 20 3 0.5	Life 1 7 9 20	Reset 7–7 5, 6-8 3, 4-9 1, 2, 3-10	Fore Annual Miles of Treatment 20 1 0.5	Trigger- Reset 7–7 5, 6-8 3, 4-9 1, 2, 3-10	Necessary f De Annual Miles of	o Overcome ficit Trigger- Reset 7–7 5, 6-8 3, 4-9 1, 2, 3-10
Network 2 (349.144 r Treatment Crack Seal Chip Seal HMA Overlay Pulverize & Repave Cold in Place Recycling & 2" Overlay	Annual Miles of Treatment 20 3 0.5	Life 1 7 9 20	Reset 7–7 5, 6-8 3, 4-9 1, 2, 3-10	Fore Annual Miles of Treatment 20 1 0.5	Trigger- Reset 7–7 5, 6-8 3, 4-9 1, 2, 3-10	Necessary f De Annual Miles of	o Overcom ficit Trigger- Reset 7–7 5, 6-8 3, 4-9 1, 2, 3-10

Modelled Trends & Gap Analysis

The Roadsoft network analysis of GCRC's planned projects for the county primary and county local networks from GCRC's currently-available budget \$4,300,000 does allow GCRC to reach its pavement condition goals given the projects planned for the next three years. Which is essentially just maintaining the good / fair / poor overall ratings of our network. Any additional road funding will help to improve the overall rating of our network.

Unpaved Road Condition Trends

GCRC currently invests over \$300,000 annually in placing gravel maintenance layers on our unpaved Primary and Local road network. GCRC also performs brushing, ditching, roadside mowing and culvert replacement on our roads. These efforts to maintain drainage help to protect the investments into road surface treatment(s).

Planned Projects

GCRC has projects planned for the next three years. These projects are identified in Figure 6.

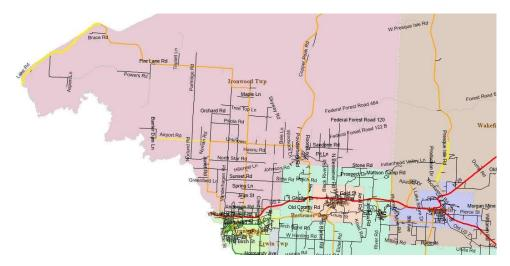


Figure 6 : Map illustrating planned projects for pavement assets, in Yellow: 2 phases of Lake Road and one phase of CR519N.

The total cost of the projects illustrated in Figure 6 is approximately \$2,500,000.

2. BRIDGE ASSETS



GCRC is responsible for 61 bridges that provide safe service to road users across the agency network. GCRC seeks to implement a cost-effective program of preventive maintenance to maximize the useful service life and safety of the local bridges under its jurisdiction.

Inventory of Assets

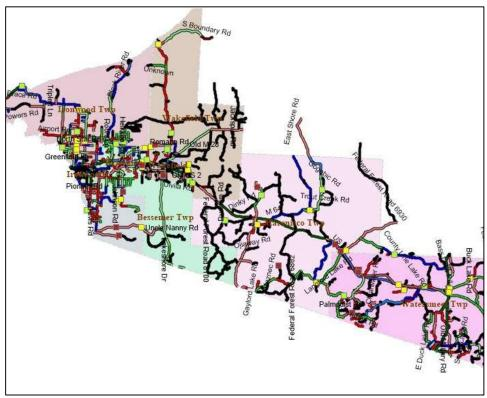


Figure 7: Map illustrating locations of GCRC's bridge assets

GCRC has 61 total bridges in its road and bridge network; these bridges connect various points of the road network, as illustrated in Figure 7. These bridge structures can be summarized by type, size, and condition, which are detailed in

Table 2. More information about each of these structures can be found in GCRC's MiBRIDGE database or by contacting GCRC.

	Total	Total	Condition: Structurally					
	Number	Deck	Deficient, Posted, or Closed			2020 Condition		
Bridge Type	of Bridges	Area (sq ft)	Struct. Deficient	Posted	Closed	Poor	Fair	Good
Concrete – Culvert	7	5410	0	0	0	0	3	4
Concrete – Girder and	2	4280	2	2	0	2	0	0
floorbeam	_			_	Ť	_	-	
Concrete – Tee beam	5	4668	2	1	0	2	3	0
Prestressed concrete –	25	55940	1	0	0	1	17	7
Box beam/girders—								
multiple								
Steel – Culvert	3	2174	2	0	0	2	1	0
Steel – Girder and	2	5926	1	1	0	1	1	0
floorbeam								
Steel – Multistringer	13	15506	7	5	0	7	6	0
Steel – Truss—thru and	2	1966	2	1	1	2	3	0
pony								
Timber – Multistringer	2	1590	1	2	0	1	1	0
	0	0	0	0	0	0	0	0
	0	0	0	0	0	0	0	0
	0	0	0	0	0	0	0	0
	0	0	0	0	0	0	0	0
	0	0	0	0	0	0	0	0
	0	0	0	0	0	0	0	0
	0	0	0	0	0	0	0	0
	0	0	0	0	0	0	0	0
	0	0	0	0	0	0	0	0
	0	0	0	0	0	0	0	0
	0	0	0	0	0	0	0	0
	0	0	0	0	0	0	0	0
	0	0	0	0	0	0	0	0
	0	0	0	0	0	0	0	0
	0	0	0	0	0	0	0	0
	0	0	0	0	0	0	0	0
	0	0	0	0	0	0	0	0
	0	0	0	0	0	0	0	0
	0	0	0	0	0	0	0	0
	0	0	0	0	0	0	0	0
	0	0	0	0	0	0	0	0
Total			10	12	1			
Total SD/Posted/Closed			18	12	1			
Total	61	97460				18	32	11
Percentage (%)	•1	27 100	30%	20%	2%	30%	52%	18%

Condition, Goals, and Trend

Bridges in Michigan are given a good, fair, or poor rating based on the National Bridge Inspection Standards (NBIS) rating scale, which was created by the Federal Highway Administration to evaluate a bridge's deficiencies and to ensure the safety of road users. The current condition of GCRC's bridge network based on the NBIS is 11 structures rated good, 32 structures rated fair, and 18 structures rated poor (Table 2).

Bridges are designed to carry legal loads in terms of vehicles and traffic. Due to a decline in condition, a bridge may be "posted" with a restriction for what would be considered safe loads passing over the bridge. On occasion, posting a bridge may also restrict other load-capacity-related elements like speed and number of vehicles on the bridge, but this type of posting designates the bridge differently. GCRC has 12 structures that are posted for load restriction (Table 2). Designating a bridge as "posted" has no influence on its condition rating. A "closed" bridge is one that is closed to all traffic. Closing a bridge is contingent upon its ability to carry a set minimum live load. GCRC has 1 structure that is closed (Table 2).

The goal of the program is the preservation and safety of GCRC's bridge network.

Figure 8 illustrates the baseline condition, projected trend, and goal that GCRC has for its good/fair and its structurally deficient bridges.

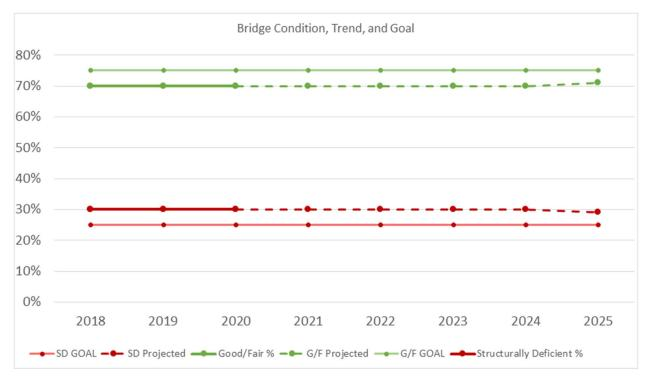


Figure 8: Condition, projected trend, and goal for GCRC's good/fair and structurally deficient bridges

Programmed/Funded Projects, Gap Analysis, and Planned Projects

GCRC plans to allocate \$50,000 - 150,000 in total funding for the years 2021-2024 for bridge work. Preventive maintenance is a more effective use of these funds than the costly alternative of major rehabilitation or replacement. Since GCRC recognizes that limited funds are available for improving the bridge network, it seeks to identify those bridges that will benefit from a planned maintenance program, and it plans to spend \$50,000 - 150,000 over the next three years on preventive maintenance of bridges. GCRC does not currently have plans or available funding to replace any bridges within the next three years. By performing the aforementioned preventive maintenance and replacement of bridge structures, GCRC will not achieve its goal of keeping its overall bridge network at the same condition within 3 years. If funding allows for a bridge replacement within 5 years, GCRC will be able to achieve its goal.

Table 3 illustrates the programmed/funded projects that will be undertaken in order to achieve GCRC's goal. These programmed/funded projects are juxtaposed with priority projects that remain unfunded.

Strategy	2021	2022	2023	2024	2025	GAP
New						
Subtotal	\$0	\$0	\$0	\$0	\$0	\$0
Replacem	nent					
3018	\$50,000					
2991					\$708,000	
Subtotal	\$50,000	\$0	\$0	\$0	\$708,000	\$0
Rehabilit	ation					
Subtotal	\$0	\$0	\$0	\$0	\$0	\$0
Schedule	d Mainten	ance				
Subtotal	\$0	\$0	\$0	\$0	\$0	\$0
Preventiv	e Mainten	ance				
Subtotal	\$0	\$0	\$0	\$0	\$0	\$0
Other						
Subtotal	\$0	\$0	\$0	\$0	\$0	\$0

Table 3: Planned Projects and Gap Analysis

3. CULVERT ASSETS



Inventory of Assets

At present, GCRC tracks inventory and condition data of its culvert assets. GCRC has inventoried 2220 culverts, which is 89 percent of the estimated 2500 culverts that GCRC owns. Of GCRC's 1626 tracked and rated culverts, GCRC has 868 culverts considered good, 725 culverts considered fair, 33 culverts considered poor, and 0 culverts considered failed based on the culvert rating system that GCRC uses (see Appendix C *Culvert Asset Management Plan Supplement*).

More detail about these culvert assets can be found in GCRC's Roadsoft database or by contacting GCRC.


Goals

The goal of GCRC's asset management program is the preservation of its culvert network. GCRC is responsible for preserving 2220 inventoried culverts as well as any un-inventoried culverts that underlie its entire road network. GCRC has a goal to completely inventory our assets within the next two years; depending on staffing availability.

Planned Projects

GCRC's policy is to replace or repair culvert assets concurrent with projects affecting road segments carried by the particular culverts. GCRC also includes culvert assets in scheduled maintenance projects affecting road segments carried by the particular culverts.

4. SIGNAL ASSETS



Inventory of Assets

At present, GCRC owns 0 traffic signals.

5. FINANCIAL RESOURCES

Public entities must balance the quality and extent of services they can provide with the tax resources provided by citizens and businesses, all while maximizing how efficiently funds are used. Therefore, GCRC will overview its general expenditures and financial resources currently devoted to transportation infrastructure maintenance. This financial information is not intended to be a full financial disclosure or a formal report. Full details of GCRC's financial status can be found on our website at https://gogebiccountyroadcommission.org/transparency-dashboard.

Anticipated Revenues & Expenses

GCRC receives funding from the following sources:

• State funds – GCRC's principal source of transportation funding is received from the Michigan Transportation Fund (MTF). This fund is supported by vehicle registration fees and the state's per-gallon gas tax. Allocations from the MTF are distributed to state and local governmental units based on a legislated formula, which includes factors such as population, miles of certified roads, and vehicle registration fees for vehicles registered in the agency's jurisdiction. GCRC also receives revenue from the Michigan Department of Transportation to maintain (e.g. plow, patch, mow) the state trunklines within its jurisdictional boundary. Revenue from these maintenance contracts are received on a time and materials basis as resources are expended to maintain the State's roads. While these contracts do not allow for capital gain (profit) and only bring in revenue to cover the cost of the work, they do provide a benefit to GCRC by allowing an economy of scale that enables us to provide better service at a lower cost for GCRC's roads while allowing the same for the State of Michigan. Examples of state grants also include local bridge grants, economic development funds, and metro funds.

- Federal and state grants for individual projects These are typically competitive funding applications that are targeted at a specific project type to accomplish a specific purpose. These may include safety enhancement projects, economic development projects, or other targeted funding. Examples of federal funds include Surface Transportation Program (STP) funds, C and D funds, bridge funds, MDOT payments to private contractors, and negotiated contracts.
- Local government entities or private developer contributions to construction projects for specific improvements This category includes funding received to mitigate the impact of commercial developments as a condition of construction of a specific development project, and can also include funding from a special assessment district levied by another governmental unit. Examples of contributions from local units include city, village, and township contributions to the county; special assessments; county appropriations; bond and note proceeds; contributions from counties to cities and villages; city general fund transfers; city municipal street funds; capital improvement funds; and tax millages (see below).
- Local tax millages Many local agencies in Michigan use local tax millages to supplement their road-funding budget. These taxes can provide for additional construction and maintenance for new or existing roads that are also funded using MTF or MDOT funds. Ironwood Township has a 1 mil that has been utilized for local road improvements. Watersmeet Township passed a 0.5 mil in 2021 for local road improvements. GCRC does not have a county wide millage.
- Interest Interest from invested funds.
- **Permit fees** Generally, permit fees cover the cost of a permit application review.
- **Other** Other revenues can be gained through salvage sales, property rentals, land and building sales, sundry refunds, equipment disposition or installation, private sources, and financing.
- Charges for services Funds from partner agencies who contract with GCRC to construct or maintain its roads, or roads under joint or neighboring jurisdictions, including state trunkline maintenance and non-maintenance services and preservation.

GCRC is required to report transportation fund expenditures to the State of Michigan using a prescribed format with predefined expenditure categories. The definitions of these categories according to Public Act 51 of 1951 may differ from common pavement management nomenclature and practice. For the purposes of reporting under PA 51, the expenditure categories are:

- **Construction/Capacity Improvement Funds** According to PA 51 of 1951, this financial classification of projects includes, "new construction of highways, roads, streets, or bridges, a project that increases the capacity of a highway facility to accommodate that part of traffic having neither an origin nor destination within the local area, widening of a lane width or more, or adding turn lanes of more than 1/2 mile in length."¹
- **Preservation and Structural Improvement Funds** Preservation and structural improvements are "activit[ies] undertaken to preserve the integrity of the existing roadway system."²

¹ Public Act 51 of 1951, 247.660c Definitions

² Public Act 51 of 1951, 247.660c Definitions

Preservation includes items such as a reconstruction of an existing road or bridge, or adding structure to an existing road.

- Routine and Preventive Maintenance Funds Routine maintenance activities are "actions performed on a regular or controllable basis or in response to uncontrollable events upon a highway, road, street, or bridge".³ Preventive maintenance activities are "planned strategy[ies] of cost-effective treatments to an existing roadway system and its appurtenances that preserve assets by retarding deterioration and maintaining functional condition without significantly increasing structural capacity".⁴
- Winter Maintenance Funds Expenditures for snow and ice control.
- **Trunkline Maintenance Funds** Expenditures spent under GCRC's maintenance agreement with MDOT for maintenance it performs on MDOT trunkline routes.
- Administrative Funds There are specific items that can and cannot be included in administrative expenditures as specified in PA 51 of 1951. The law also states that the amount of MTF revenues that are spent on administrative expenditures is limited to 10 percent of the annual MTF funds that are received.
- Other Funds Expenditures for equipment, capital outlay, debt principal payment, interest expense, contributions to adjacent governmental units, principal, interest and bank fees, and miscellaneous for cities and villages.

The Table (below) details the revenues and expenditures for GCRC. The data shown is from FY2020.

³ Public Act 51 of 1951, 247.660c Definitions

⁴ Public Act 51 of 1951, 247.660c Definitions

Estimated \$ \$5,825,969	Item Construction & capacity	Estimated \$	Percent of Total
\$5,825,969			
/ · · · · · · · · · · · · · · · · · · ·	improvement (CCI)		
\$2,268,203	Preservation & structural improvement (PSI)	\$4,363,844.60	40
\$385,086	Routine maintenance	\$1,333,077.66	12
\$28,404	Winter maintenance	\$1,216,900.89	11
\$1,637,989	Trunkline maintenance	\$1,607,823.84	15
	Administrative	\$419,602.08	4
	Other	\$2,044,709.69	19
DTAL \$10,145,651		\$10,985,958.76	
	\$385,086 \$28,404 \$1,637,989 \$10,145,651	\$2,268,203improvement (PSI)\$385,086Routine maintenance\$28,404Winter maintenance\$1,637,989Trunkline maintenanceAdministrativeOther\$10,145,651TOTAL	\$2,268,203 improvement (PSI) \$4,363,844.60 \$385,086 Routine maintenance \$1,333,077.66 \$28,404 Winter maintenance \$1,216,900.89 \$1,637,989 Trunkline maintenance \$1,607,823.84 Administrative \$419,602.08 Other \$2,044,709.69

Verify the information in this table. You can find your agency's information in the TAMC dashboard at https://www.mcgi.state.mi.us/mitrp/Data/PaserDashboard.aspx

6. RISK OF FAILURE ANALYSIS

Transportation infrastructure is designed to be resilient. The system of interconnecting roads and bridges maintained by GCRC provides road users with multiple alternate options in the event of an unplanned disruption of one part of the system. There are, however, key links in the transportation system that may cause significant inconvenience to users if they are unexpectedly closed to traffic. Key transportation links include:

- **Geographic divides:** Areas where a geographic feature (river, lake, hilly terrain, or limited access road) limits crossing points of the feature; bridge failures, in particular, can create loss of access to entire regions of the state
- Emergency alternate routes for high-volume roads and bridges: Roads and bridges that are routinely used as alternate routes for high-volume assets are included in an emergency response plan
- Limited access areas: Roads and bridges that serve remote or limited access areas that result in long detours if closed
- Main access to key commercial districts: Areas with a large concentration of businesses or where large-size business will be significantly impacted if a road is unavailable
- Our road and bridge network includes the following critical assets: The 4 bridges on Lake Road in Ironwood Township, the 3 bridges on CR519N in Wakefield Township, the 1 bridge on South Boundary Road in Wakefield Township, the 1 bridge on CR519S in Bessemer Township, the 2 bridges on East Share Road in Marenisco Township, the 1 bridge on Pomeroy Road in Marenisco Township, the 1 bridge on Cisco Lake



Road in Watersmeet Township. Figure 9 illustrates the key transportation links in GCRC's road and bridge network.

Figure 9: Key transportation links in GCRC's road and bridge network

7. COORDINATION WITH OTHER ENTITIES

An asset management plan provides a significant value for infrastructure owners because it serves as a platform to engage other infrastructure owners using the same shared right of way space. GCRC communicates with both public and private infrastructure owners to coordinate work in the following ways:

Ironwood, Bessemer, Marenisco and Watersmeet Townships all have local water and sewer systems. Wakefield Township has a local water system. A variety of utility companies utilize the road right-ofways, under permit.

GCRC has a maintenance agreement with the MDOT for snow plowing and routine maintenance on the MDOT roads in Gogebic County (except for some trunk lines within the City of Ironwood and City of Wakefield limits).

GCRC has acted as the Act 51 Transportation Alternative Plan grant recipient for non-motorized trial construction by the Michigan's Western Gateway Trail Authority (MWGTA). Acting as a pass-through grant recipient for the MWGTA has provided this organization (in coordination with the Gogebic County for the Michigan DNR Recreation Grant Funding opportunities) with the funding opportunities to construct non-motorized segments of the Iron Belle Trail in Gogebic County.

GCRC coordinates with utility owners throughout the year regarding planned projects. Infrastructure owners are encouraged to discuss planned projects that would disrupt transportation services or cause damage to pavements. Projects which may cause damage to pavements in good or fair condition are discussed and mitigation measures are proposed to minimize the impact to pavements.

8. PROOF OF ACCEPTANCE

PUBLIC ACT 325

CERTIFICATION OF TRANSPORTATION ASSET MANAGEMENT PLAN

Certification Year: 2021

Local Road-owning Agency Name: 60 GEBIC COUNTY ROAD COMMISSION

Beginning October 2019 and on a three-year cycle thereafter, certification must be made for compliance to Public Act 325. A local road-owning agency with 100 certified miles or more must certify that it has developed an asset management plan for the road, bridge, culvert, and traffic signal assets. Signing this form certifies that the hitherto referred agency meets with minimum requirements as outlined by Public Act 325 and agency-defined goals and objectives.

This form must be signed by the chairperson of the local road-owning agency or the county executive and chief financial officer of the local road-owning agency.

Signature	Şignature
in b. Strita	Ruthicia (. Haasthom
Printed Name	Printed Name
Par A. D'ANtenio	Matricia J. Hagstrom
Title Date	Title Date
Challperson 11-9-2021	Ottice I-diministrator 1-9-202

Due every three years based on agency submission schedule

9/202 Submittal Date:

See attached council meeting minutes and/or resolution.

At a meeting of the Board of county Road Commissioners of the County of Gogebic, Michigan, held at 200 North Moore Street, Bessemer, Michigan 49911, on the 8th day of November 2021, at which time a quorum of the board members was present, the following resolution was unanimously adopted by vote taken by years and nays and entered at large upon the record of said Board.

RESOLUTION

WHEREAS, the Gogebic County Road Commission is an Act 51 Local Agency with ownership of over 100 certified miles of roadway within the State of Michigan; and,

WHEREAS, the Legislature of the state of Michigan has passed Public Act 325 which requires all Act 51 Local Agencies, with ownership of over 100 certified miles of roadway, to adopt a three-year Asset Management Compliance Plan; and,

WHEREAS, the Gogebic County Road Commission was selected to be in the inaugural year of this three-year plan submission schedule, requiring an adopted deadline for an Asset Management Compliance to the Michigan Transportation Asset Management Council by October 1, 2021; and,

WHEREAS, the Gogebic County Road Commission has created an Asset Management Compliance Plan which satisfies the requirements of Public Act 325; and,

NOW, THEREFORE, BE IT RESOLVED, that the Board of Road Commissioners of the County of Gogebic by motion from Matonich and seconded by Skinner hereby approves the drafted Asset Management Compliance Plan, and directs both the Chairperson of the Board of County Road Commissioners, and the Office Administrator, to approve the Asset Management Compliance Plan in the Proof of Acceptance section.

I HEREBY CERTIFY that the above is a full, true and correct copy of the resolution adopted by the Board of County Road Commissioners of the County of Gogebic, Michigan. IN WITNESS WHEREOF, I have hereunto affixed by name as Secretary of the Board of County Road commissioners of the County of Gogebic, Michigan, this 8th day of November 2021.

. . V. . . .

Hagstrom

Patricia J Hagstrom, Secretary to the Board

. . i.

A. PAVEMENT ASSET MANAGEMENT PLAN

An attached pavement asset management plan follows.

Gogebic County Road Commission 2021 Pavement Asset Management Plan



A plan describing the Gogebic County Road Commission's roadway assets and conditions

Prepared by: Philip Strong, P.E. Highway Engineer 200 N Moore Street Courthouse Annex Bessemer, MI 49911

CONTENTS

Table of Figures	ii
Table of Tables	v
Executive Summary	vi
Introduction	1
Pavement Primer	2
1. Pavement Assets	
Inventory Goals Modelled Trends Planned Projects Gap Analysis	
2. Financial Resources	
County Primary Network County Local Network	
3. Risk of Failure Analysis	
4. Coordination with Other Entities	
Appendix A: <#YOUR CONTENT HERE> Paved County Primary Road Planned Projects	
Appendix B: <#YOUR CONTENT HERE> Paved County Local Road Planned Projects Bookmark not defined.	Error!
Appendix C: <#YOUR CONTENT HERE> Unpaved Road Planned Projects Error! B defined.	ookmark not
Appendix D: A Quick Check of Your Highway Network Health	
Appendix E: Roadsoft Network-level Model Inputs and Outputs Error! Bookmark	anot defined.
Appendix F: Meeting Minutes Verifying Plan Acceptance by Governing Body	

TABLE OF FIGURES

Figure 1: <i>Top image, right</i> – PASER 8 road that is considered "good" by the TAMC exhibit only minor defects. <i>Second image, right</i> – PASER 5 road that is considered "fair" by the TAMC. Exhibiting structural soundness but could benefit from CPM. <i>Third image, right</i> – PASER 6 road that is considered "fair" by the TAMC. <i>Bottom image, right</i> – PASER 2 road that is considered "poor" by the TAMC exhibiting significant structural distress	5
Figure 2: <i>Top</i> – Road with IBR number of 1 road that has poor surface width, poor drainage adequacy, and poor structural adequacy. <i>Middle</i> – Road IBR number of 7 that has fair surface width, fair drainage adequacy, and fair structural adequacy. <i>Bottom</i> – Road with IBR number of 9 road that has good surface width, good drainage adequacy, and good structural adequacy.	6
Figure 3: Examples of reconstruction treatments—(left) reconstructing a road and (right) road prepared for full-depth repair.	7
Figure 4: Examples of structural improvement treatments—(from left) HMA overlay on an unmilled pavement, milling asphalt pavement, and pulverization of a road during a crush-and-shape project	8
Figure 5: Examples of capital preventive maintenance treatments—(from left) crack seal, fog seal, chip seal, and slurry seal/microsurface	9
Figure 6: Examples of capital preventive maintenance treatments, cont'd—(from left) concrete road prepared for partial-depth repair, gravel road undergoing maintenance grading, and gravel road receiving dust control application (dust control photo courtesy of Weld County, Colorado, weldgov.com).	11
Figure 7: Map showing location of GCRC's paved roads (i.e., those managed by GCRC) and their current condition for paved roads with green for good (i.e., PASER 10, 9, 8), yellow for fair (i.e., PASER 7, 6, 5), and red for poor (i.e., PASER 4, 3, 2, 1), as well as the location of GCRC's unpaved roads in blue	14
Figure 8: Percentage of county primary and county local roads for GCRC.	15
Figure 9: county primary and county local roads by township for GCRC's jurisdiction	15
Figure 10: Miles of roads managed by GCRC that are part of the National Highway System and condition	16
Figure 11: Pavement type by percentage maintained by GCRC Undefined pavements have not been inventoried in GCRC's asset management system to date, but will be included as data becomes available	17
Figure 12: Pavement type by township within GCRC's jurisdiction. Undefined pavements have not been inventoried in GCRC's asset management system to date, but will be included as data becomes available	17
Figure 13: (A) Left: GCRC paved county primary road network conditions by percentage of good, fair, or poor, and (B) Right: paved county local road network conditions by percentage of good, fair, or poor	19
Figure 14: (A) Left: Statewide paved county primary road network conditions by percentage of good, fair, or poor, and (B) Right: paved county local road network conditions by percentage of good, fair, or poor	20
Figure 15: GCRC paved county primary road network conditions. Bar graph colors correspond to good/fair/poor TAMC designations.	21

Figure 16: GCRC paved county local network condition by PASER rating. Bar graph colors correspond to good/fair/poor TAMC designations	21
Figure 17: Number of miles of paved road in each township divided in categories of good (PASER 10, 9, 8), fair (PASER 7, 6, 5), and poor (PASER 4, 3, 2, 1).	22
Figure 18: Map of the current paved road condition in good (PASER 10, 9, 8) shown in green, fair (PASER 7, 6, 5) shown in yellow, and poor (PASER 4, 3, 2, 1) shown in red. Only Roads owned by GCRC are shown.	23
Figure 19: Historical GCRC paved county primary road network condition trend	24
Figure 20: Historical statewide county primary road network condition trend	24
Figure 21: Historical GCRC paved county local road network condition trend	25
Figure 22: Historical statewide paved county local road network condition trend	25
Figure 23: GCRC's unpaved road network condition by percentage of roads with IBR numbers of 10, 9, and 8; roads with IBR numbers of 7, 6, and 5; and IBR numbers of 4, 3, 2, and 1	26
Figure 24: Number of miles of unpaved road in each township divided in categories of roads with IBR numbers of 10, 9, and 8; IBR numbers of 7, 6, and 5; and IBR numbers of 4, 3, 2, and 1	27
Figure 25: Map of the current IBR for surface width with good (22' and greater) shown in green, fair (16' to 21') shown in orange, and poor (15' or less) shown in red. Only unpaved roads owned by GCRC are shown	28
Figure 26: Map of the current IBR for drainage adequacy with good (2' or more) shown in green, fair (0.5' to less than 2') shown in orange, and poor (less than 0.5') shown in red. Only unpaved roads owned by GCRC are shown.	29
Figure 27: Map of the current IBR structural adequacy good (greater than 7") shown in green, fair (4" to 7") shown in orange, and poor (less than 4") shown in red. Only unpaved roads owned by GCRC are shown.	30
Figure 28: GCRC's 2021 county primary road network condition by percentage of good/fair/poor	31
Figure 29: GCRC 2021 paved county local road network condition by percentage of good/fair/poor	32
Figure 30: GCRC's 2021 unpaved road network condition by percentage of good/fair/poor	33
Figure 31: Pavement condition forecast model in the software program Roadsoft	36
Figure 32: Forecast good/fair/poor changes to GCRC network condition from planned projects on the county primary road network.	37
Figure 33: Pavement condition forecast model in the software program Roadsoft	38
Figure 34: Forecast good/fair/poor changes to GCRC network condition from planned projects on the paved county local road network.	39
Figure 35: Map showing paved county primary road projects planned for 2021	40
Figure 36: Map showing paved county primary road projects planned for 2022.	41
Figure 37: Map showing paved county primary road projects planned for 2023	41
Figure 38: Map showing paved county local road projects planned for 2021 Error! Bookmark no	t defined.
Figure 39: Map showing paved county local road projects planned for 2022 Error! Bookmark no	t defined.
Figure 40: Map showing paved county local road projects planned for 2023 Error! Bookmark no	t defined.
Figure 41: Map showing unpaved road projects planned for 2021-2023 Error! Bookmark no	t defined.

Figure 42: Forecast good/fair/poor Changes to GCRC Network Condition from planned projects	
on the county local paved road network	45
Figure 43: Key transportation links in GCRC's road network	49
Figure 15. Rey dunsportation mixs in Gene 5 four network	

TABLE OF TABLES

Table 1: Service Life Extension (in Years) for Pavement Types Gained by Fix Type ¹	
Table 2: Roadsoft Modelled Trends, Planned Projects, and Gap Analysis for 's Road Assets— Modelled Trends: NCPP Quick Check Method for Paved County Primary Road Network (243.7 miles)	a not defined.
Table 3: Roadsoft Modelled Trends, Planned Projects, and Gap Analysis for 's Road Assets— Modelled Trends: NCPP Quick Check Method for Paved County Local Road Network (349.144 miles)	a not defined.
Table 4: Roadsoft Modelled Trends, Planned Projects, and Gap Analysis for 's Road Assets— Modelled Trends: Roadsoft Annual Work Program for the Paved County Primary Road Network Forecast	37
Table 5: Roadsoft Modelled Trends, Planned Projects, and Gap Analysis for 's Road Assets— Modelled Trends: Roadsoft Annual Work Program for the Paved County Local Road Network Forecast	
Table 6: Roadsoft Modelled Trends, Planned Projects, and Gap Analysis for 's Road Assets— Pavement Condition Forecast and Gap Analysis: NCPP Quick Check Method for Paved County Primary Road Network (243.7 miles)	not defined.
Table 7: Roadsoft Modelled Trends, Planned Projects, and Gap Analysis for 's Road Assets— Pavement Condition Forecast and Gap Analysis: NCPP Quick Check Method for Paved County Local Road Network (349.144 miles)	a not defined.
Table 8: Roadsoft Modelled Trends, Planned Projects, and Gap Analysis for 's Road Assets— Pavement Condition Forecast and Gap Analysis: Roadsoft Annual Work Program for Paved County Primary Road Network Forecast.	43
Table 9: Roadsoft Modelled Trends, Planned Projects, and Gap Analysis for 's Road Assets— Pavement Condition Forecast and Gap Analysis: Roadsoft Annual Work Program for Paved County Local Road Network Forecast.	44

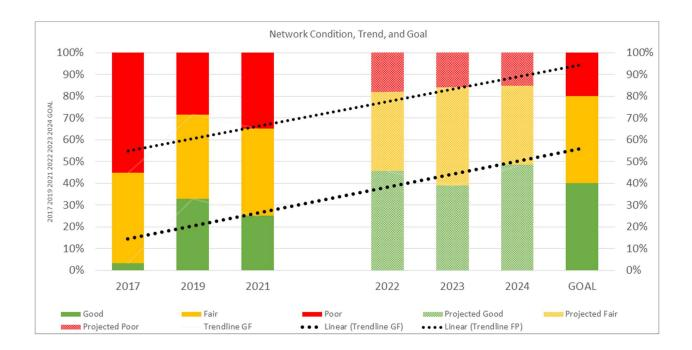
EXECUTIVE SUMMARY

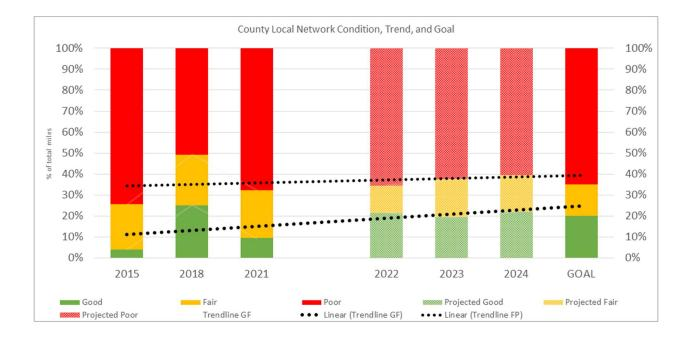
As conduits for commerce and connections to vital services, roads are among the most important assets in any community along with other assets like bridges, culverts, traffic signs, traffic signals, and utilities that support and affect roads. The Gogebic County Road Commission's (GCRC) roads, other transportation assets, and support systems are also some of the most valuable and extensive public assets, all of which are paid for with taxes collected from ordinary citizens and businesses. The cost of building and maintaining roads, their importance to society, and the investment made by taxpayers all place a high level of responsibility on local agencies to plan, build, and maintain the road network in an efficient and effective manner. This asset management plan is intended to report on how GCRC is meeting its obligations to maintain the public assets for which it is responsible.

This plan overviews GCRC's road assets and condition, and explains how GCRC works to maintain and improve the overall condition of those assets. These explanations can help answer the following questions:

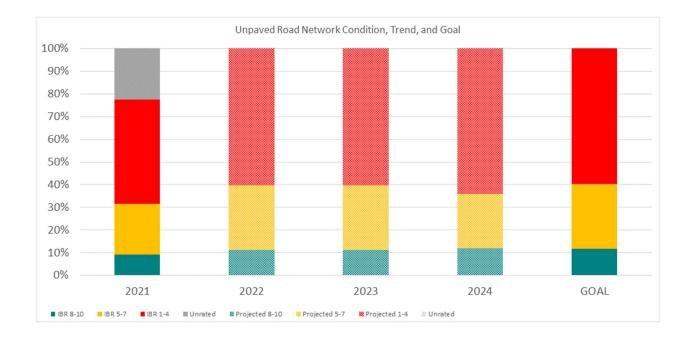
- A. What kinds of road assets GCRC has in its jurisdiction, who owns them, and the different options for maintaining these assets.
- B. What tools and processes GCRC uses to track and manage road assets and funds.
- C. What condition GCRC's road assets are in compared to statewide averages.
- D. Why some road assets are in better condition than others and the path to maintaining and improving road asset conditions through proper planning and maintenance.
- E. How agency transportation assets are funded and where those funds come from.
- F. How funds are used and the costs incurred during GCRC's road assets' normal life cycle.
- G. What condition GCRC can expect its road assets if those assets continue to be funded at the current funding levels
- H. How changes in funding levels can affect the overall condition of all of GCRC's road assets.

GCRC owns and/or manages 592.844 lane of roads. This road network can be divided into the county primary network, the county local network, the unpaved road network, and the National Highway System (NHS) network based on the different factors these roads have that influence asset management decisions. A summary of GCRC historical and current network conditions, projected trends, and goals for county primary network and county local network can be seen in the two figures, below:





A summary of GCRC historical and current network conditions, projected trend and goal for the unpaved road network can be seen in the figure, below:



An asset management plan is required by Michigan Public Act 325 of 2018, and this document represents fulfillment of some of GCRC's obligations towards meeting these requirements. This asset management plan also helps demonstrate GCRC's responsible use of public funds by providing elected and appointed officials as well as the general public with inventory and condition information of GCRC's road assets, and gives taxpayers the information they need to make informed decisions about investing in its essential transportation infrastructure.

INTRODUCTION

Asset management is defined by Public Act 325 of 2018 as "an ongoing process of maintaining, preserving, upgrading, and operating physical assets cost effectively, based on a continuous physical inventory and condition assessment and investment to achieve established performance goals". In other words, asset management is a process that uses data to manage and track assets, like roads and bridges, in a cost-effective manner using a combination of engineering and business principles. This process is endorsed by leaders in municipal planning and transportation infrastructure, including the Michigan Municipal League, County Road Association of Michigan, the Michigan Department of Transportation (MDOT), and the Federal Highway Administration (FHWA). GCRC is supported in its use of asset management principles and processes by the Michigan Transportation Asset Management Council (TAMC), formed by the State of Michigan.

Asset management, in the context of this plan, ensures that public funds are spent as effectively as possible to maximize the condition of the road network. Asset management also provides a transparent decision-making process that allows the public to understand the technical and financial challenges of managing road infrastructure with a limited budget.

The Gogebic County Road Commission (GCRC) has adopted an "asset management" business process to overcome the challenges presented by having limited financial, staffing, and other resources while needing to meet road users' expectations. GCRC is responsible for maintaining and operating over 592.844 lane of roads.

This plan outlines how GCRC determines its strategy to maintain and upgrade road asset condition given agency goals, priorities of its road users, and resources provided. An updated plan is to be released approximately every three years to reflect changes in road conditions, finances, and priorities.

Questions regarding the use or content of this plan should be directed to Philip Strong at 200 N. Moore Street, Courthouse Annex, Bessemer, MI or at (906)667-0233. Key terms used in this plan are defined in GCRC's comprehensive transportation asset management plan (also known as the "compliance plan") used for compliance with PA 325 or 2018.

Knowing the basic features of the asset classes themselves is a crucial starting point to understanding the rationale behind an asset management approach. The following primer provides an introduction to pavements.

Pavement Primer

Roads come in two basic forms—paved and unpaved. Paved roads have hard surfaces. These hard surfaces can be constructed from asphalt, concrete, composite (asphalt and concrete), sealcoat, and brick and block materials. On the other hand, unpaved roads have no hard surfaces. Examples of these surfaces are gravel and unimproved earth.

The decision to pave with a particular material as well as the decision to leave a road unpaved allows road-owning agencies to tailor a road to a particular purpose, environment, and budget. Thus, selecting a pavement type or leaving a road unpaved depends upon purpose, materials available, and budget. Each choice represents a trade-off between budget and costs for construction and maintenance.

Maintenance enables the road to fulfill its particular purpose. To achieve the maximum service for a pavement or an unpaved road, continual monitoring of a road's pavement condition is essential for choosing the right time to apply the right fix in the right place.

Here is a brief overview of the different types of pavements, how condition is assessed, and treatment options that can lengthen a road's service life.

Surfacing

Pavement type is influenced by several different factors, such as cost of construction, cost of maintenance, frequency of maintenance, and type of maintenance. These factors can have benefits affecting asset life and road user experience.

Paved Surfacing

Typical benefits and tradeoffs for hard surface types include:

- A. **Concrete pavement:** Concrete pavement, which is sometimes called a rigid pavement, is durable and lasts a long time when properly constructed and maintained. Concrete pavement can have longer service periods between maintenance activities, which can help reduce maintenance-related traffic disruptions. However, concrete pavements have a high initial cost and can be challenging to rehabilitate and maintain at the end of their service life. A typical concrete pavement design life will provide service for 30 years before major rehabilitation is necessary.
- B. Hot-mix asphalt pavement (HMA): HMA pavement, sometimes known as asphalt or flexible pavement, is currently less expensive to construct than concrete pavement (this is, in some part, due to the closer link between HMA material costs and oil prices that HMA pavements have in comparison with other pavement types). However, they require frequent maintenance activities to maximize their service life. A typical HMA pavement design life will provide service for 18 years before major rehabilitation is necessary. The vast majority of local-agency-owned pavements are HMA pavements.

- C. **Composite pavements:** Composite pavement is a combination of concrete and asphalt layers. Typically, composite pavements are old concrete pavements exhibiting ride-related issues that were overlaid by several inches of HMA in order to gain more service life from the pavement before it would need reconstruction. Converting a concrete pavement to a composite pavement is typically used as a "holding pattern" treatment to maintain the road in usable condition until reconstruction funds become available.
- D. Sealcoat pavement: Sealcoat pavement is a gravel road that have been sealed with a thin asphalt binder coating that has stone chips spread on top (not to be confused with a chip seal treatment over HMA pavement). This type of a pavement relies on the gravel layer to provide structure to support traffic, and the asphalt binder coating and stone chips shed water and eliminate the need for maintenance grading. Nonetheless, sealcoat pavement does require additional maintenance steps that asphalt and gravel do not require and does not last as long as HMA pavement, but it provides a low-cost alternative for lightly-trafficked areas and competes with asphalt for ride quality when properly constructed and maintained. Sealcoat pavement can provide service for ten or more years before the surface layer deteriorates and needs to be replaced.

Unpaved Surfacing

Typical benefits and tradeoffs for non-hard surfacing include:

E. **Gravel:** Gravel is a low-cost, easy-to-maintain road surface made from layers of soil and aggregate (gravel). However, there are several potential drawbacks such as dust, mud, and ride smoothness when maintenance is delayed or traffic volume exceeds design expectations. Gravel roads require frequent low-cost maintenance activities. Gravel can be very cost effective for lower-volume, lower-speed roads. In the right conditions, a properly constructed and maintained gravel road can provide a service life comparable to an HMA pavement and can be significantly less expensive than the other pavement types.

Pavement Condition

Besides traffic congestion, pavement condition is what road users typically notice most about the quality of the roads that they regularly use—the better the pavement condition, the more satisfied users are with the service provided by the roadwork performed by road-owning agencies. Pavement condition is also a major factor in determining the most cost-effective treatment—that is, routine maintenance, capital preventive maintenance, or structural improvement—for a given section of pavement. As pavements age, they transition between "windows" of opportunity when a specific type of treatment can be applied to gain an increase in quality and extension of service life. Routine maintenance is day-to-day, regularly-scheduled, low-cost activity applied to "good" roads to prevent water or debris intrusion. Capital preventive maintenance (CPM) is a planned set of cost-effective treatments for "fair" roads that corrects pavement defects, slows further deterioration, and maintains the functional condition without increasing structural capacity. GCRC uses pavement condition and age to anticipate when a specific section of pavement will be a potential candidate for preventive maintenance. More detail on this topic is included in the *Pavement Treatment* section of this primer.

Pavement condition data is also important because it allows road owners to evaluate the benefits of preventive maintenance projects. This data helps road owners to identify the most cost-effective use of road construction and maintenance dollars. Further, historic pavement condition data can enable road owners to predict future road conditions based on budget constraints and to determine if a road network's condition will improve, stay the same, or degrade at the current or planned investment level. This analysis can help determine how much additional funding is necessary to meet a network's condition improvement goals.

Paved Road Condition Rating System

GCRC is committed to monitoring the condition of its road network and using pavement condition data to drive cost-effective decision-making and preservation of valuable road assets. GCRC uses the Pavement Surface Evaluation and Rating (PASER) system to assess its paved roads. PASER was developed by the University of Wisconsin Transportation Information Center to provide a simple, efficient, and consistent method for evaluating road condition through visual inspection. The widely-used PASER system has specific criteria for assessing asphalt, concrete, sealcoat, and brick and block pavements. Information regarding the PASER system and PASER manuals may be found on the TAMC website at: http://www.michigan.gov/tamc/0,7308,7-356-82158_82627---,00.html.

The TAMC has adopted the PASER system for measuring statewide pavement conditions in Michigan for asphalt, concrete, composite, sealcoat, and brick-and-block paved roads. Broad use of the PASER system means that data collected at GCRC is consistent with data collected statewide. PASER data is collected using trained inspectors in a slow-moving vehicle using GPS-enabled data collection software provided to road-owning agencies at no cost to them. The method does not require extensive training or specialized equipment, and data can be collected rapidly, which minimizes the expense for collecting and maintaining this data.

The PASER system rates surface condition using a 1-10 scale where 10 is a brand new road with no defects that can be treated with routine maintenance, 5 is a road with distresses but is structurally sound that can be treated with preventive maintenance, and 1 is a road with extensive surface and structural distresses that is in need of total reconstruction.

Roads with lower PASER scores generally require costlier treatments to restore their quality than roads with higher PASER scores. The cost effectiveness of treatments generally decreases the as the PASER number decreases. In other words, as a road deteriorates, it costs more dollars per mile to fix it, and the dollars spent are less efficient in increasing the road's service life. Nationwide experience and asset management principles tell us that a road that has deteriorated to a PASER 4 or less will cost more to improve and the dollars spent are less efficient. Understanding this cost principle helps to draw meaning from the current PASER condition assessment.

The TAMC has developed statewide definitions of road condition by creating three simplified condition categories—"good", "fair", and "poor"—that represent bin ranges of PASER scores having similar contexts with regard to maintenance and/or reconstruction. The definitions of these rating conditions are:

- F. "Good" roads, according to the TAMC, have PASER scores of 8, 9, or 10. Roads in this category have very few, if any, defects and only require minimal maintenance; they may be kept in this category longer using PPM. These roads may include those that have been recently seal coated or newly constructed. Figure 1 illustrates an example of a road in this category.
- G. "Fair" roads, according to the TAMC, have PASER scores of 5, 6, or 7. Roads in this category still show good structural support, but their surface is starting to deteriorate. Figure 1 illustrates two road examples in this category. CPM can be cost effective for maintaining the road's "fair" condition or even raising it to "good" condition before the structural integrity of the pavement has been severely impacted. CPM treatments can be likened to shingles on a roof of a house: while the shingles add no structural value, they protect the house from structural damage by maintaining the protective function of a roof covering.
- H. "Poor" roads, according to the TAMC, have PASER scores of 1, 2, 3, or 4. These roads exhibit evidence that the underlying structure is failing, such as alligator cracking and rutting. These roads must be rehabilitated with treatments like a heavy overlay, crush and shape, or total reconstruction. Figure 1 illustrates a road in this category.



Figure 1: *Top image, right*– PASER 8 road that is considered "good" by the TAMC exhibit only minor defects. *Second image, right*– PASER 5 road that is considered "fair" by the TAMC. Exhibiting structural soundness but could benefit from CPM. *Third image, right*– PASER 6 road that is considered "fair" by the TAMC. *Bottom image, right*– PASER 2 road that is considered "foor" by the TAMC exhibiting significant structural distress.

The TAMC's good, fair, and poor categories are based solely on the definitions, above. Therefore, caution should be exercised when comparing other condition assessments with these categories because other

condition assessments may have "good", "fair", or "poor" designations similar to the TAMC condition categories but may not share the same definition. Often, other condition assessment systems define the "good", "fair", and "poor" categories differently, thus rendering the data of little use for cross-system comparison. The TAMC's definitions provide a statewide standard for all of Michigan's road-owning agencies to use for comparison purposes.

PASER data is collected 100 percent every two years on all federal-aid-eligible roads in Michigan. The TAMC dictates and funds the required training and the format for this collection, and it shares the data regionally and statewide. In addition, every two years, GCRC collects 100 percent of its paved non-federal-aid-eligible network using its own staff and resources.

Unpaved Road Condition Rating System (IBR SystemTM)

The condition of unpaved roads can be rapidly changing, which makes it difficult to obtain a consistent surface condition rating over the course of weeks or even days. The PASER system works well on most paved roads, which have a relatively-stable surface condition over several months, but it is difficult to adapt to unpaved roads. To address the need for a reliable condition assessment system for unpaved roads, the TAMC adopted the Inventory Based Rating (IBR) SystemTM, and GCRC also uses the IBR SystemTM for rating its unpaved roads. Information about the IBR SystemTM can be found at <u>http://ctt.mtu.edu/inventory-based-rating-system</u>.

The IBR System[™] gathers reliable condition assessment data for unpaved road by evaluating three features—surface width, drainage adequacy, and structural adequacy—in comparison to a baseline, or generally considered "good", road. These three assessments come together to generate an overall 1-10 IBR number. A high IBR number reflects a road with wide surface width, good drainage, and a well-designed and well-constructed base, whereas a low IBR number reflects a narrow road with no ditches and little gravel. A good, fair, or poor assessment of each feature is not an endorsement or indictment of a road's suitability for use but simply provides context on how these road elements compare to a baseline condition.

Figure 2 illustrates the range over which features may be assessed. The top example in Figure 2 shows an unpaved road with a narrow surface width, little or no drainage, and very little gravel thickness. Using the IBR SystemTM, these assessments would yield an IBR number of "1" for this road.



Figure 2: *Top*– Road with IBR number of 1 road that has poor surface width, poor drainage adequacy, and poor structural adequacy. *Middle*– Road IBR number of 7 that has fair surface width, fair drainage adequacy, and fair structural adequacy. *Bottom*– Road with IBR number of 9 road that has good surface width, good drainage adequacy, and good structural adequacy.

The middle example in Figure 2 shows a road with fair surface width, fair drainage adequacy, and fair

structural adequacy. These assessments would yield an IBR number of "7" for this road. The bottom example in Figure 2 shows a road with good surface width, good drainage adequacy, and good structural adequacy. These assessments would yield an IBR number of "9" for this road.

Unpaved roads are constructed and used differently throughout Michigan. A narrow, unpaved road with no ditches and very little gravel (low IBR number) may be perfectly acceptable in a short, terminal end of the road network, for example, on a road segment that ends at a lake or serves a limited number of unoccupied private properties. However, high-volume unpaved roads that serve agricultural or other industrial activities with heavy trucks and equipment will require wide surface width, good drainage, and a well-designed and well-constructed base structure (high IBR number). Where the unpaved road is and how it is used determines how the road must be constructed and maintained: just because a road has a low IBR number does not necessarily mean that it needs to be upgraded. The IBR number are not an endorsement or indictment of the road's suitability for use but rather, an indication of a road's capabilities to support different traffic volumes and types in all weather.

Pavement Treatments

Selection of repair treatments for roads aims to balance costs, benefits, and road life expectancy. All pavements are damaged by water, traffic weight, freeze/thaw cycles, and sunlight. Each of the following treatments and strategies—reconstruction, structural improvements, capital preventive maintenance, and others used by GCRC—counters at least one of these pavement-damaging forces.

Reconstruction

Pavement reconstruction treats failing or failed pavements by completely removing the old pavement and base and constructing an entirely new road (Figure 3). Every pavement has to eventually be reconstructed and it is usually done as a last resort after more cost-effective treatments are done, or if the road requires significant changes to road geometry, base, or buried utilities. Compared to the other treatments, which are all improvements of the existing road, reconstruction is the most extensive rehabilitation of the roadway and therefore, also the most expensive per mile and most disruptive to regular traffic patterns. Reconstructed pavement will subsequently require one or more of the previous maintenance treatments to maximize service life and performance. A reconstructed road lasts approximately 15 years and costs



Figure 3: Examples of reconstruction treatments—(left) reconstructing a road and (right) road prepared for full-depth repair.

\$250,000 per lane mile. The following descriptions outline the main reconstruction treatments used by GCRC.

Full-depth Concrete Repair

A full-depth concrete repair removes sections of damaged concrete pavement and replaces it with new concrete of the same dimensions (Figure 3). It is usually performed on isolated deteriorated joint locations or entire slabs that are much further deteriorated than adjacent slabs. The purpose is to restore the riding surface, delay water infiltration, restore load transfer from one slab to the next, and eliminate the need to perform costly temporary patching. This repair lasts approximately twelve years and typically costs \$200,000 per mile.

Ditching (for Unpaved Roads)

Water needs to drain away from any roadway to delay softening of the pavement structure, and proper drainage is critical for unpaved roads where there is no hard surface on top to stop water infiltration into the road surface and base. To improve drainage, new ditches are dug or old ones are cleaned out. Unpaved roads typically need to be re-ditched every 15 years at a cost of \$10,000 per mile.

Gravel Overlay (for Unpaved Roads)

Unpaved roads will exhibit gravel loss over time due to traffic, wind, and rain. Gravel on an unpaved road provides a wear surface and contributes to the structure of the entire road. Unpaved roads typically need to be overlaid with four inches of new gravel every 15 years at a cost of \$35,000 per mile.

Structural Improvement

Roads requiring structural improvements exhibit alligator cracking and rutting and rated poor in the TAMC scale. Road rutting is evidence that the underlying structure is beginning to fail and it must be either rehabilitated with a structural treatment. Examples of structural improvement treatments include HMA overlay with or without milling, and crush and shape (Figure 4). The following descriptions outline the main structural improvement treatments used by GCRC.



Figure 4: Examples of structural improvement treatments—(from left) HMA overlay on an unmilled pavement, milling asphalt pavement, and pulverization of a road during a crush-and-shape project.

Hot-mix Asphalt (HMA) Overlay with/without Milling

An HMA overlay is a layer of new asphalt (liquid asphalt and stones) placed on an existing pavement (Figure 4). Depending on the overlay thickness, this treatment can add significant structural strength. This

treatment also creates a new wearing surface for traffic and seals the pavement from water, debris, and sunlight damage. An HMA overlay lasts approximately five to ten years and costs \$50,000 to \$100,000 per lane mile. The top layer of severely damaged pavement can be removed by the milling, a technique that helps prevent structural problems from being quickly reflected up to the new surface. Milling is also done to keep roads at the same height of curb and gutter that is not being raised or reinstalled in the project. Milling adds \$10,000 per lane mile to the HMA overlay cost.

Crush and Shape

During a crush and shape treatment, the existing pavement and base are pulverized and then the road surface is reshaped to correct imperfections in the road's profile (Figure 4). An additional layer of gravel is often added along with a new wearing surface such as an HMA overlay or chip seal. Additional gravel and an HMA overlay give an increase in the pavements structural capacity. This treatment is usually done on rural roads with severe structural distress; Adding gravel and a wearing surface makes it more prohibitive for urban roads if the curb and gutter is not raised up. Crush and shape treatments last approximately 14 years and cost \$150,000 per lane mile.

Capital Preventive Maintenance

Capital preventive maintenance (CPM) addresses pavement problems of fair-rated roads before the structural integrity of the pavement has been severely impacted. CPM is a planned set of cost-effective treatments applied to an existing roadway that slows further deterioration and that maintains or improves the functional condition of the system without significantly increasing the structural capacity. Examples of such treatments include crack seal, fog seal, chip seal, slurry seal, and microsurface (Figure 5). The purpose of the following CPM treatments is to protect the pavement structure, slow the rate of deterioration, and/or correct pavement surface deficiencies. The following descriptions outline the main CPM treatments used by GCRC.



Figure 5: Examples of capital preventive maintenance treatments—(from left) crack seal, fog seal, chip seal, and slurry seal/microsurface.

Crack Seal

Water that infiltrates the pavement surface softens the pavement structure and allows traffic loads to cause more damage to the pavement than in normal dry conditions. Crack sealing helps prevent water infiltration by sealing cracks in the pavement with asphalt sealant (Figure 5). GCRC seals pavement cracks early in the life of the pavement to keep it functioning as strong as it can and for as long as it can.

Crack sealing lasts approximately two years and costs \$1,250 per lane mile. Even though it does not last very long compared to other treatments, it does not cost very much compared to other treatments. This makes it a very cost effective treatment when GCRC looks at what crack filling costs per year of the treatment's life.

Fog Seal

Fog sealing sprays a liquid asphalt coating onto the entire pavement surface to fill hairline cracks and prevent damage from sunlight (Figure 5). Fog seals are best for good to very good pavements and last approximately two years at a cost of \$2,000 per lane mile.

Chip Seal

A chip seal, also known as a sealcoat, is a two-part treatment that starts with liquid asphalt sprayed onto the old pavement surface followed by a single layer of small stone chips spread onto the wet liquid asphalt layer (Figure 5). The liquid asphalt seals the pavement from water and debris and holds the stone chips in place, providing a new wearing surface for traffic that can correct friction problems and helping to prevent further surface deterioration. Chip seals are best applied to pavements that are not exhibiting problems with strength, and their purpose is to help preserve that strength. These treatments last approximately five to seven years and cost \$12,000 per lane mile.

Slurry Seal/Microsurface

A slurry seal or microsurface's purpose is to protect existing pavement from being damaged by water and sunlight. The primary ingredients are liquid asphalt (slurry seal) or modified liquid asphalt (microsurface), small stones, water and portland cement applied in a very thin (less than a half an inch) layer (Figure 5). The main difference between a slurry seal and a microsurface is the modified liquid asphalt used in microsurfacing provides different curing and durability properties, which allows microsurfacing to be used for filling pavement ruts. Since the application is very thin, these treatments do not add any strength to the pavement and only serves to protect the pavement's existing strength by sealing the pavement from sunlight and water damage. These treatments work best when applied before cracks are too wide and too numerous. A slurry seal treatment lasts approximately four years and costs \$20,000 per lane mile, while a microsurface treatment tends to last for seven years and costs \$40,000 per lane mile.

Partial-Depth Concrete Repair

A partial-depth concrete repair involves removing spalled (i.e., fragmented) or delaminated (i.e., separated into layers) areas of concrete pavement, usually near joints and cracks and replacing with new concrete (Figure 6). This is done to provide a new wearing surface in isolated areas, to slow down water infiltration, and to help delay further freeze/thaw damage. This repair lasts approximately five years and typically costs \$20,000 per mile.

Maintenance Grading (for Unpaved Roads)

Maintenance grading involves regrading an unpaved road to remove isolated potholes, washboarding, and ruts then restoring the compacted crust layer (Figure 6). Crust on an unpaved road is a very tightly

compacted surface that sheds water with ease but takes time to be created, so destroying a crusted surface with maintenance grading requires a plan to restore the crust. Maintenance grading often needs to be performed three to five times per year and each grading costs \$300 per mile.

Dust Control (for Unpaved Roads)

Dust control typically involves spraying chloride or other chemicals on a gravel surface to reduce dust loss, aggregate loss, and maintenance (Figure 6). This is a relatively short-term fix that helps create a crusted surface. Chlorides work by attracting moisture from the air and existing gravel. This fix is not effective if the surface is too dry or heavy rain is imminent, so timing is very important. Dust control is not performed by the GCRC due to high cost, short effective duration and high amount of gravel miles countywide.



Figure 6: Examples of capital preventive maintenance treatments, cont'd—(from left) concrete road prepared for partial-depth repair, gravel road undergoing maintenance grading, and gravel road receiving dust control application (dust control photo courtesy of Weld County, Colorado, weldgov.com).

Innovative Treatments

Innovative treatments are those newer, unique, non-standard treatments that provide ways of treating pavements using established engineering principles in new and cost-effective ways. GCRC strives to be innovative with its pavement treatments by looking for ways to prevent pavement damage and save taxpayer dollars.

Cold in Place Recycling

Cold in place recycling (CIR) is a structural improvement process that grinds up the existing two to five inches of asphalt and mixing the crushed asphalt with an asphalt stabilizing material. Such as engineered emulsion or foamed asphalt. CIR has been utilized in the Midwest since the 1980's, but only recently on GCRC roads. CIR is an alternative to crush and shape, that in some situations is more cost effective... depending on the existing materials on the road grade. The 2021 CIR project cost ~\$92,000 per lane mile to recycle and HMA overlay the roadway. We hope that the CIR base will provide a resilient base that will withstand our frost heaves and require less long-term maintenance for the GCRC. Additional investigation work during the planning phase is required to determine the suitability of CIR to a particular road.

Maintenance

Maintenance is the most cost-effective strategy for managing road infrastructure and prevents good and fair roads from reaching the poor category, which require costly rehabilitation and reconstruction treatments to create a year of service life. It is most effective to spend money on routine maintenance and CPM treatments, first; then, when all maintenance project candidates are treated, reconstruction and rehabilitation can be performed as money is available. This strategy is called a "mix-of-fixes" approach to managing pavements.

GCRC maintains our road network by regrading gravel roads twice per year, roadside ditching approximately 15 miles per year, total patching ~78 miles per year, roadside mowing, culvert replacements, etc... as needed.

1. PAVEMENT ASSETS

Building a mile of new road can cost over \$1 million due to the large volume of materials and equipment that are necessary. The high cost of constructing road assets underlines the critical nature of properly managing and maintaining the investments made in this vital infrastructure. The specific needs of every mile of road within an agency's overall road network is a complex assessment, especially when considering rapidly changing conditions and the varying requisites of road users; understanding each road-mile's needs is an essential duty of the road-owning agency.

In Michigan, many different governmental units (or agencies) own and maintain roads, so it can be difficult for the public to understand who is responsible for items such as planning and funding construction projects, [patching] repairs, traffic control, safety, and winter maintenance for any given road. MDOT is responsible for state trunkline roads, which are typically named with "M", "I", or "US" designations regardless of their geographic location in Michigan. Cities and villages are typically responsible for all public roads within their geographic boundary with the exception of the previously mentioned state trunkline roads within the county's geographic boundary, with the exception of those managed by cities, villages, and MDOT.

In cases where non-trunkline roads fall along jurisdictional borders, local and intergovernmental agreements dictate ownership and maintenance responsibility. Quite frequently, roads owned by one agency may be maintained by another agency because of geographic features that make it more cost effective for a neighboring agency to maintain the road instead of the actual road owner. Other times, road-owning agencies may mutually agree to coordinate maintenance activities in order to create economies of scale and take advantage of those efficiencies.

The GCRC is responsible for a total of 592.844 lane of public roads, as shown in Figure 7.

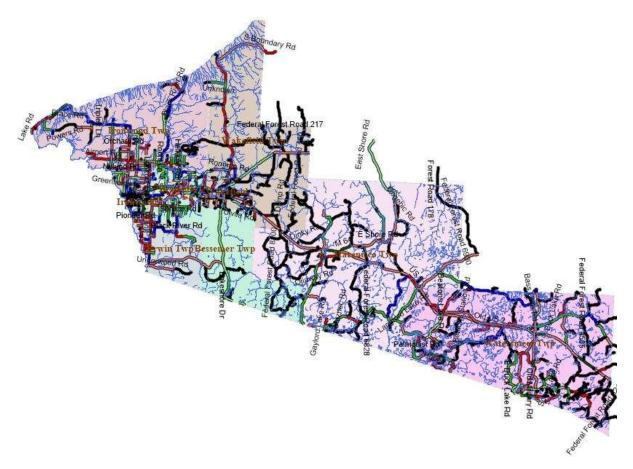


Figure 7: Map showing location of GCRC's paved roads (i.e., those managed by GCRC) and their current condition for paved roads with green for good (i.e., PASER 10, 9, 8), yellow for fair (i.e., PASER 7, 6, 5), and red for poor (i.e., PASER 4, 3, 2, 1), as well as the location of GCRC's unpaved roads in blue

Inventory

Michigan Public Act 51 of 1951 (PA 51), which defines how funds from the Michigan Transportation Fund (MTF) are distributed to and spent by road-owning agencies, classifies roads owned by GCRC as either county primary or county local roads. State statute prioritizes expenditures on the county primary road network.

Of the 592.844 lane of public roads owned and/or managed by GCRC, approximately 82% of all County Primary roads are classified as federal aid eligible, which allows them to receive federal funding for their maintenance and construction. Only 1% of County Local roads are considered federal aid eligible, which means state and local funds must be used to manage these roads.

Figure 8 illustrates the percentage of roads owned by GCRC that are classified as county primary and county local roads. ..Figure 9 illustrates this breakdown of these road networks by township boundary within GCRC's jurisdiction.

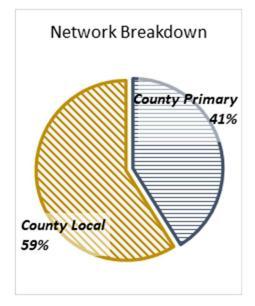
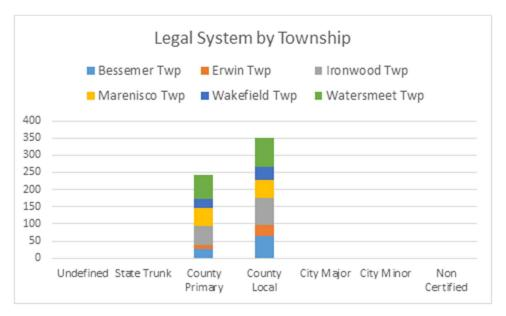


Figure 8: Percentage of county primary and county local roads for GCRC.



.. Figure 9: county primary and county local roads by township for GCRC's jurisdiction.

GCRC manages 0 miles of roads that are part of the National Highway System (NHS)—in other words, those roads that are critical to the nation's economy, defense, and mobility—and monitors and maintains their condition. The NHS is subject to special rules and regulations and has its own performance metrics dictated by the FHWA. While most NHS roads in Michigan are managed by MDOT, GCRC manages a percentage of those roads located in its jurisdiction, as shown in Figure 10.

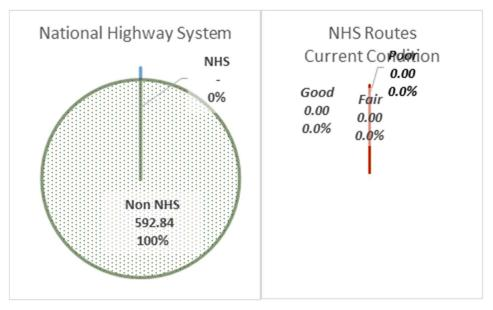


Figure 10: Miles of roads managed by GCRC that are part of the National Highway System and condition.

GCRC also owns and manages 276.831 miles of unpaved roads.

Types

GCRC has multiple types of pavements in its jurisdiction, including: asphalt, sealcoat, and undefined; it also has unpaved roads (i.e., gravel and/or earth). Factors influencing pavement type include cost of construction, cost of maintenance, frequency of maintenance, type of maintenance, asset life, and road user experience. More information on pavement types is available in the Introduction's Pavement Primer.

Figure 11 illustrates the percentage of various pavement types that GCRC has in its network. Figure 12 shows the pavement type by Township boundary for GCRC's jurisdiction.

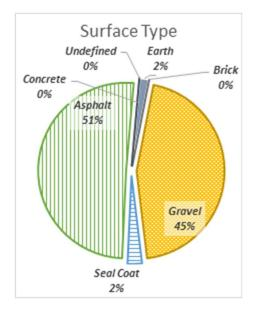


Figure 11: Pavement type by percentage maintained by GCRC Undefined pavements have not been inventoried in GCRC's asset management system to date, but will be included as data becomes available.

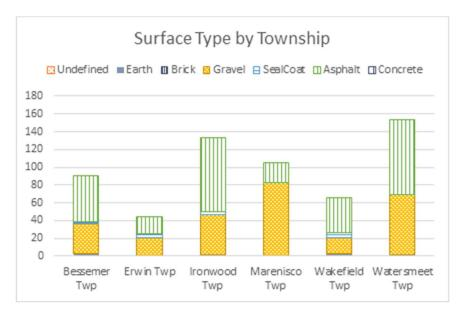


Figure 12: Pavement type by township within GCRC's jurisdiction. Undefined pavements have not been inventoried in GCRC's asset management system to date, but will be included as data becomes available.

Locations

Locations and sizes of each asset can be found in GCRC's Roadsoft database. For more detail, please refer to the agency contact listed in the *Introduction* of this pavement asset management plan.

Condition

The road characteristic that road users most readily notice is pavement condition. Pavement condition is a major factor in determining the most cost-effective treatment—that is, routine maintenance, capital preventive maintenance, or structural improvement—for a given section of pavement. GCRC uses pavement condition and age to anticipate when a specific section of pavement will be a potential candidate for preventive maintenance. Pavement condition data enables GCRC to evaluate the benefits of preventive maintenance projects and to identify the most cost-effective use of road construction and maintenance dollars. Historic pavement condition data can be used to predict future road conditions based on budget constraints and to determine if a road network's condition will improve, stay the same, or degrade at the current or planned investment level. This analysis helps to determine how much additional funding is necessary to meet a network's condition improvement goals. More detail on this topic is included in the Introduction's *Pavement Primer*.

Paved Roads

GCRC is committed to monitoring the condition of its road network and using pavement condition data to drive cost-effective decision-making and preservation of valuable road assets. GCRC uses the Pavement Surface Evaluation and Rating (PASER) system, which has been adopted by the TAMC for measuring statewide pavement conditions, to assess its paved roads. The PASER system provides a simple, efficient, and consistent method for evaluating road condition through visual inspection. More information regarding the PASER system can be found in the Introduction's Pavement Primer.

GCRC collects 100 percent of its PASER data every two years on all federal-aid-eligible roads in Michigan. In addition, every 2 years GCRC collects 100 percent of its paved non-federal-aid-eligible network using its own staff and resources.

GCRC's 2021 paved county primary road network has 24 percent of roads in the TAMC good condition category, 41 percent in fair, and 35 percent in poor (Figure 13A). The paved county local road network has 9 percent in good, 27 percent in fair, and 65 percent in poor (Figure 13B).

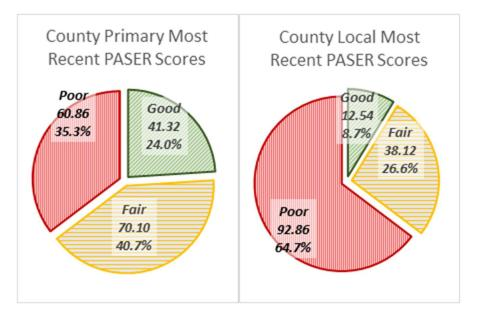


Figure 13: (A) Left: GCRC paved county primary road network conditions by percentage of good, fair, or poor, and (B) Right: paved county local road network conditions by percentage of good, fair, or poor

In comparison, the statewide paved county primary road network has 40 percent of roads in the TAMC good condition category, 40 percent in fair, and 20 percent in poor (Figure 14A). The statewide paved county local road network has 20 percent in good, 15 percent in fair, and 65 percent in poor (Figure 14B). Comparing Figure 13A and Figure 14A shows that GCRC's paved county primary road network is better than similarly-classified roads in the rest of the state, while Figure 13B and Figure 14B show that GCRC's paved county local road network is worse than similarly-classified roads in the rest of the state. Other road condition graphs can be viewed on the TAMC pavement condition dashboard at: http://www.mcgi.state.mi.us/mitrp/Data/PaserDashboard.aspx.

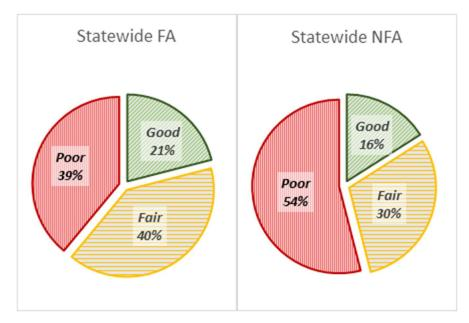


Figure 14: (A) Left: Statewide paved county primary road network conditions by percentage of good, fair, or poor, and (B) Right: paved county local road network conditions by percentage of good, fair, or poor

The GCRC network is exposed to high seasonal tourist traffic volumes, commercial timber harvest and harsh winter conditions.

Figure 15 and Figure 16 show the number of miles for GCRC's roads with PASER scores expressed in TAMC definition categories for the paved county primary road network (Figure 15) and the paved county local road network (Figure 16). GCRC considers road miles on the transition line between good and fair (PASER 8) and the transition line between fair and poor (PASER 5) as representing parts of the road network where there is a risk of losing the opportunity to apply less expensive treatments that gain significant improvements in service life.

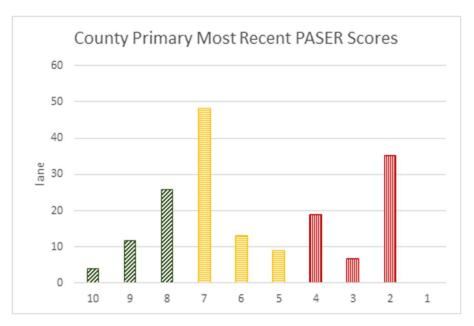


Figure 15: GCRC paved county primary road network conditions. Bar graph colors correspond to good/fair/poor TAMC designations.

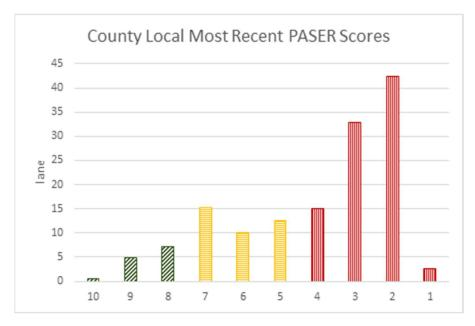


Figure 16: GCRC paved county local network condition by PASER rating. Bar graph colors correspond to good/fair/poor TAMC designations.

Figure 17 illustrates GCRC's entire paved road network divided by township into the TAMC good/fair/poor designations.

Figure 18 provides a map illustrating the geographic location of paved roads and their respective PASER condition. An online version of the most recent PASER data is located at https://www.mcgi.state.mi.us/tamcMap/.

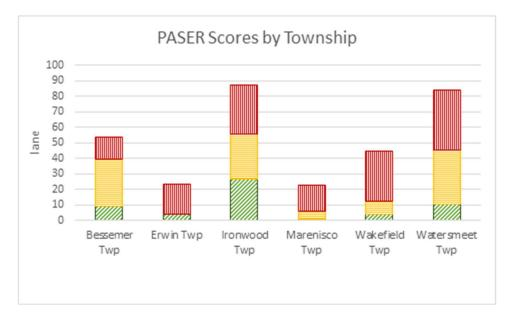


Figure 17: Number of miles of paved road in each township divided in categories of good (PASER 10, 9, 8), fair (PASER 7, 6, 5), and poor (PASER 4, 3, 2, 1).

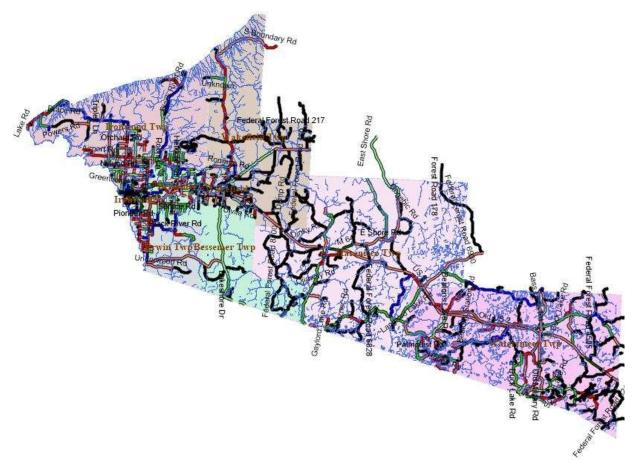


Figure 18: Map of the current paved road condition in good (PASER 10, 9, 8) shown in green, fair (PASER 7, 6, 5) shown in yellow, and poor (PASER 4, 3, 2, 1) shown in red. Only Roads owned by GCRC are shown.

Historically, the overall quality of GCRC's paved county primary roads have been increasing, as can be observed in Figure 19.

Comparing GCRC's paved county primary road condition trends illustrated in Figure 19 with overall statewide condition trends for similarly-classified roads, which are illustrated in Figure 20, shows a similar trend locally as in the rest of the state.

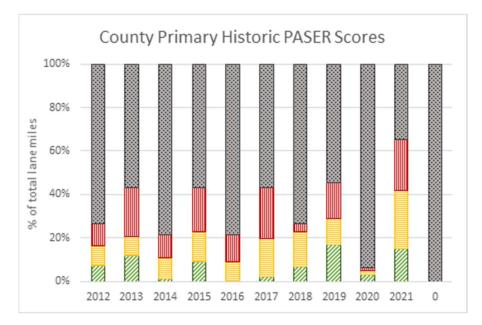


Figure 19: Historical GCRC paved county primary road network condition trend

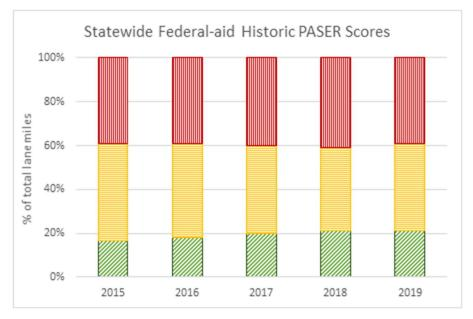


Figure 20: Historical statewide county primary road network condition trend

Historically, the overall quality of GCRC's paved county local roads have been decreasing than the paved county primary road network because they lack a source of state and federal funding and therefore must be supported locally. Figure 21 illustrates the condition of the paved county local road network in GCRC while Figure 22 illustrates these conditions statewide.

Comparing GCRC's paved county local road condition trends illustrated in Figure 21 with overall statewide condition trends for all paved county local roads illustrated in Figure 22 indicates a similar

trend locally as in the rest of the state. The year-to-year variation in the paved county local road network is likely due to the fact that only a portion of the network is collected each year, both locally and statewide. This variation is likely a result of reporting bias since a representative sample of roads is not collected each year.

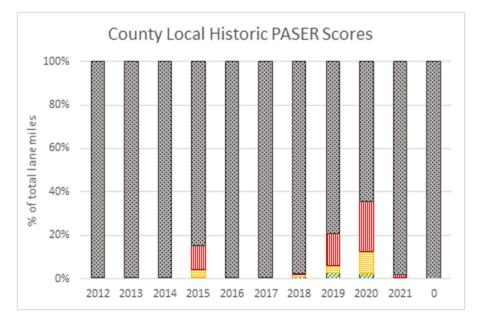


Figure 21: Historical GCRC paved county local road network condition trend

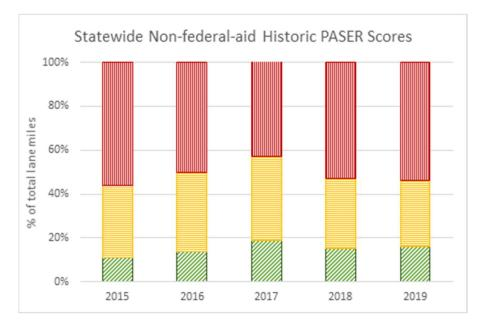


Figure 22: Historical statewide paved county local road network condition trend

Unpaved Roads

The condition of unpaved roads can be rapidly changing, which makes it difficult to obtain a consistent surface condition rating over the course of weeks or even days. The TAMC adopted the Inventory Based Rating (IBR) System[™] for rating unpaved roads, and GCRC uses the IBR System[™] for rating its unpaved roads. More information regarding the IBR System[™] can be found in Introduction's Pavement Primer.

The GCRC maintains gravel Primary and Local roads. Townships have requested local paved roads in poor condition and low usage to be turned back to gravel. GCRC has turned paved primary roads back to gravel for the same reasons. Low volume gravel roads can be more easily maintained than a paved road in poor condition.

Figure 23 shows the percentage of unpaved roads in each IBR number ranges of 10, 9, and 8; 7, 6, and 5; and 4, 3, 2, and 1, for all roads. Figure 24 illustrates the miles of unpaved roads in IBR number ranges of 10, 9, and 8; 7, 6, and 5; and 4, 3, 2, and 1, for each township.

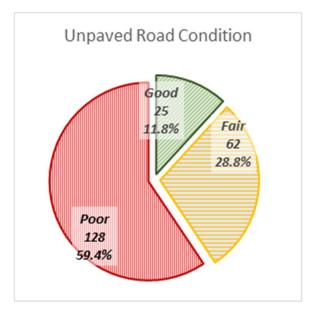


Figure 23: GCRC's unpaved road network condition by percentage of roads with IBR numbers of 10, 9, and 8; roads with IBR numbers of 7, 6, and 5; and IBR numbers of 4, 3, 2, and 1.

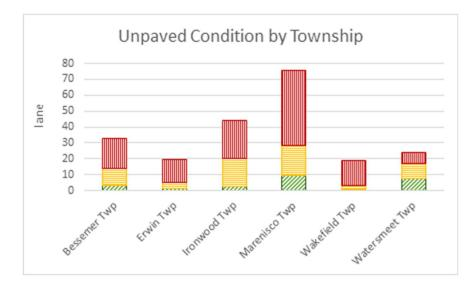


Figure 24: Number of miles of unpaved road in each township divided in categories of roads with IBR numbers of 10, 9, and 8; IBR numbers of 7, 6, and 5; and IBR numbers of 4, 3, 2, and 1.

Figure 25, Figure 26, and Figure 27 are maps illustrating the geographic location of unpaved roads and the assessment of the IBR elements, respectively: surface width, drainage adequecy, and structural adequecy.

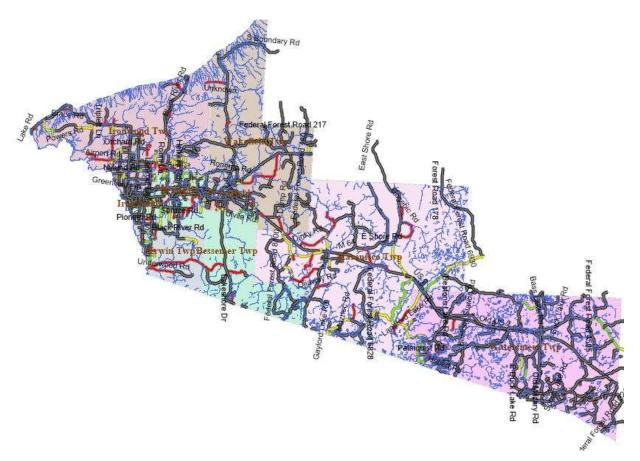


Figure 25: Map of the current IBR for surface width with good (22' and greater) shown in green, fair (16' to 21') shown in orange, and poor (15' or less) shown in red. Only unpaved roads owned by GCRC are shown.

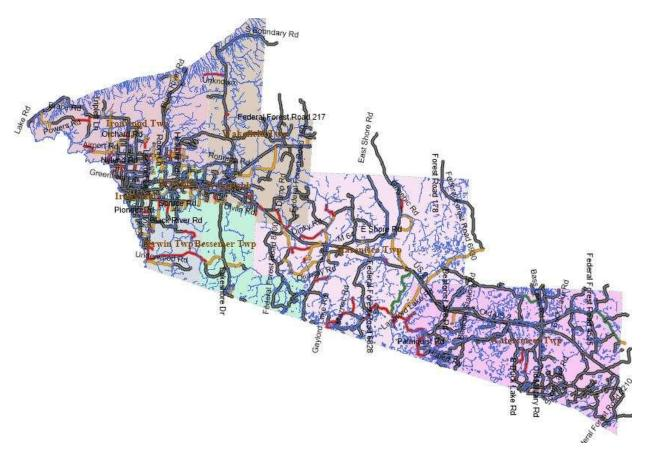


Figure 26: Map of the current IBR for drainage adequacy with good (2' or more) shown in green, fair (0.5' to less than 2') shown in orange, and poor (less than 0.5') shown in red. Only unpaved roads owned by GCRC are shown.



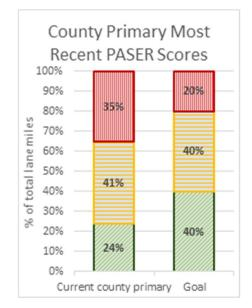
Figure 27: Map of the current IBR structural adequacy good (greater than 7") shown in green, fair (4" to 7") shown in orange, and poor (less than 4") shown in red. Only unpaved roads owned by GCRC are shown.

Recently the GCRC has established a local roads re-graveling program. Where input from the 6 Townships is used to establish a re-graveling list for each township in a year. We coordinate with the County Forestry department to have them cut trees within the road ROW when they have an adjacent timber sale, to help with drainage. There is room for improvement with drainage and width in areas. Gravel structure has been trending upwards with the Township gravel program.

Goals

Goals help set expectations to how pavement conditions will change in the future. Pavement condition changes are influenced by water infiltration, soil conditions, sunlight exposure, traffic loading, and repair work performed. GCRC is not able to control any of these factors fully due to seasonal weather changes, traffic pattern changes, and its limited budget. In spite of the uncontrollable variables, it is still important to set realistic network condition goals that efficiently use budget resources to build and maintain roads meeting taxpayer expectations. An assessment of the progress toward these goals is provided in the *1*. *Pavement Assets: Gap Analysis* section of this plan.

Goals for Paved County Primary Roads



The overall goal for GCRC's paved county primary road network is to maintain or improve road conditions network-wide at 2021 levels. The baseline condition for this goal is illustrated in Figure 28.

Figure 28: GCRC's 2021 county primary road network condition by percentage of good/fair/poor

GCRC's network-level pavement condition strategy for paved county primary roads is:

- 1. Prevent its good and fair (PASER 10 5) paved county primary from becoming poor (PASER 4 1).
- 2. Move 15 percent of paved county primary roads out of the poor category.

Goals for Paved County Local Roads

The overall goal for GCRC's paved county local road network is to maintain or improve road conditions network-wide at 2021 levels. The baseline condition for this goal is illustrated in Figure 29.

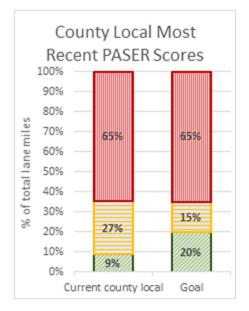


Figure 29: GCRC 2021 paved county local road network condition by percentage of good/fair/poor

GCRC's network-level pavement condition strategy for paved county local roads is:

- Prevent its good and fair (PASER 10 5) paved county local roads from becoming poor (PASER 4 1).
- 2. Move 0 percent of paved county local roads out of the poor category.
- 3. Utilize all available funds (grant, collaboration) to maintain and/or improve the safety / driving quality for the traveling public.

Goals for Unpaved Roads

The overall goal for GCRC's unpaved road network is to maintain or improve road conditions networkwide at 2021 levels. The baseline condition for this goal is illustrated in Figure 30.

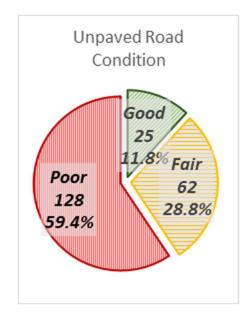


Figure 30: GCRC's 2021 unpaved road network condition by percentage of good/fair/poor

Our year-round unpaved roads will be maintained at their current structural adequacy assessments and current drainage adequacy assessments for roads where these two IBR elements are assessed as good or fair. Currently, 41 percent of GCRC's year-round unpaved roads have good or fair structural adequacy and 41 percent have good or fair drainage adequacy. Year-round unpaved roads that have either or both of these two categories assessed as poor will be strategically upgraded as funding is available to address, first, drainage issues and, then, structural issues. Surface widths will be addressed on an as-needed basis to provide service or to address safety issues. Seasonal roads will be addressed to provide passability and safety but do not have a goal associated with them.

Modelled Trends

Roads age and deteriorate just like any other asset. All pavements are damaged by water, freeze/thaw cycles, sunlight, and traffic weight. To offset natural deterioration and normal wear-and-tear on the road, GCRC must complete treatment projects that either protect and/or add life to its pavements. The year-end condition of the whole network depends upon changes or preservation of individual road section condition that preservation treatments have affected.

GCRC uses many types of repair treatments for its roads, each selected to balance costs, benefits, and road life expectancy. When agency trends are modelled, any gap between goals and accomplishable work becomes evident. Financial resources influence how much work can be accomplished across the network within agency budget and what treatments and strategies can be afforded; a full discussion of GCRC's financial resources can be found in the *5. Financial Resources* section.

Treatments and strategies that counter pavement-damaging forces include reconstruction, structural improvement, capital preventive maintenance, innovative treatments, and maintenance. For a complete discussion on the pavement treatment tools, refer to the *1. Introduction*'s *Pavement Primer*.

Correlating with each PASER score are specific types of treatments best performed either to protect the pavement (CPM) or to add strength back into the pavement (structural improvement) (Table 1). MDOT provides guidance regarding when a specific pavement may be a candidate for a particular treatment. These identified PASER scores "trigger" the timing of projects appropriately to direct the right pavement fix at the right time, thereby providing the best chance for a successful project. The information provided in Table 1 is a guide for identifying potential projects; however, this table should not be the sole criteria for pavement treatment selection. Other information such as future development, traffic volume, utility projects, and budget play a role in project selection. This table should not be a substitute for engineering judgement.

Table 1: Service Life Extension (in Years) for Pavement Types Gained by Fix Type¹

	Life	Extension (in ye	ears)*	
Fix Туре	Flexible	Composite	Rigid	PASER
HMA crack treatment	1-3	1-3	N/A	6-7
Overband crack filling	1-2	1-2	N/A	6-7
One course non-structural HMA overlay	5-7	4-7	N/A	4-5****
Mill and one course non-structural HMA overlay	5-7	4-7	N/A	3-5
Single course chip seal	3-6	N/A	N/A	5-7 [†]
Double chip seal	4-7	3-6	N/A	5-7 [†]
Single course microsurface	3-5	**	N/A	5-6
Multiple course microsurface	4-6	**	N/A	4-6****
Ultra-thin HMA overlay	3-6	3-6	N/A	4-6****
Paver placed surface seal	4-6	**	N/A	5-7
Full-depth concrete repair	N/A	N/A	3-10	4-5***
Concrete joint resealing	N/A	N/A	1-3	5-8
Concrete spall repair	N/A	N/A	1-3	5-7
Concrete crack sealing	N/A	N/A	1-3	4-7
Diamond grinding	N/A	N/A	3-5	4-6
Dowel bar retrofit	N/A	N/A	2-3	3-5***
Longitudinal HMA wedge/scratch coat with surface treatment	3-7	N/A	N/A	3-5****
Flexible patching	**	**	N/A	N/A
Mastic joint repair	1-3	1-3	N/A	4-7
Cape seal	4-7	4-7	N/A	4-7
Flexible interlayer "A"	4-7	4-7	N/A	4-7
Flexible interlayer "B" (SAMI)	4-7	4-7	N/A	3-7
Flexible interlayer "C"	4-7	4-7	N/A	3-7
Fiber reinforced flexible membrane	4-7	4-7	N/A	3-7
Fog seal	**	**	N/A	7-10
GSB 88	**	**	N/A	7-10
Mastic surface treatment	**	**	N/A	7-10
Scrub seal	**	**	N/A	4-8

* The time range is the expected life extending benefit given to the pavement, not the anticipated longevity of the treatment.

** Data is not available to quantify the life extension.

*** The concrete slabs must be in fair to good condition.

**** Can be used on a pavement with a PASER equal to 3 when the sole reason for rating is rutting or severe raveling of the surface asphalt layer.

[†] For PASER 4 or less providing structural soundness exists and that additional pre-treatment will be required for example, wedging, bar seals, spot double chip seals, injection spray patching or other pre-treatments.

¹ Part of Appendix D-1 from *MDOT Local Agency Programs Guidelines for Geometrics on Local Agency Projects* 2017 Edition Approved Preventive Maintenance Treatments

Roadsoft Pavement Condition Forecast to Forecast Future Trends

GCRC uses Roadsoft, an asset management software suite, to manage road- and bridge-related infrastructure. Roadsoft is developed by Michigan Technological University and is available for Michigan local agencies at no cost to them. Roadsoft uses pavement condition data to drive network-level deterioration models that forecast future road conditions based on planned construction and maintenance work. A screenshot of Roadsoft's pavement condition model and the associated output is shown in Figure 31.

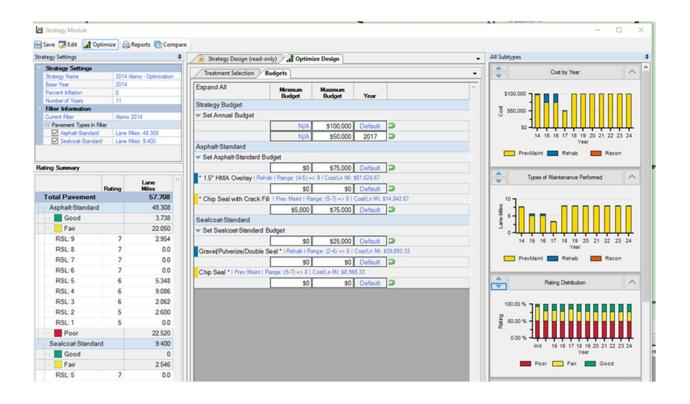


Figure 31: Pavement condition forecast model in the software program Roadsoft.

Paved County Primary Roads

Table 4 illustrates the network-level model inputs for Roadsoft on the paved county primary road network. Other pavement types in this network were neglected due to their small numbers relative to HMA pavements. The treatments outlined in Table 4 are the average treatment volume of planned projects scheduled to be completed in 2021-2023. See Appendix A of this plan for details on planned projects. Full model inputs and outputs are included in Appendix D.

Table 4: Roadsoft Modelled Trends, Planned Projects, and Gap Analysis for 's Road
Assets—Modelled Trends: Roadsoft Annual Work Program for the Paved County
Primary Road Network Forecast

Treatment Name	Annual Miles of Treatment	Years of Life	Trigger-Reset
Crack Seal	30	2	7–7
Chip Seal	15	7	5, 6-8
		9	3, 4–9
		12	1, 2, 3-10
Cold in Place Recycling	2.8	12	2, 3-10
& 2" Overlay			
[Treatment 6]			
[Treatment 7]			
[Treatment 8]			

Results from the Roadsoft network condition model for the county primary roads are shown in Figure 32. The Roadsoft network analysis of GCRC's planned projects from its currently-available budget does allow GCRC to reach its pavement condition goals given the projects planned for the next three years.

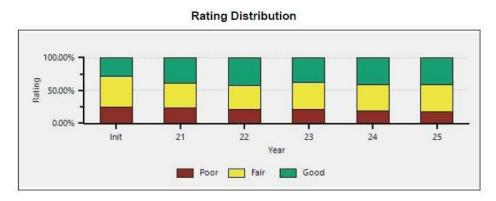


Figure 32: Forecast good/fair/poor changes to GCRC network condition from planned projects on the county primary road network.

Paved County Local Road

A screenshot of Roadsoft's pavement condition model and the associated output is shown in Figure 33.

Figure 33: Pavement condition forecast model in the software program Roadsoft.

rategy Settings		, p	Strategy Design						•	All Subtypes Automatic Subtype Manual Subtype
Strategy Settings		<u>^</u>	Expand All							
Strategy Name	2021 TAM	MC Road Plan: Primary H		D	dget	Lane Miles	Miles Remaining	Year		Rating Distribution
Base Year	2021		Asphalt-Standard		uger	MICS	ricinairang	real	2 2	
Percent Inflation	5		Crush, Reshape and Overl	av i Recon l	Ranner (1.3	0 => 10 Cor	t/1 nMF \$104 495			100.00%
Number of Years	5		crush, reshape and over				AND REAL PROPERTY AND	2024	Э	
Filter Information		v			\$0	0.000	74.590			
Strategy Settings				-	\$0	0.000	69.270	2022	2	援 50.00%
	rent stratery	Use the Edit button on the		-	33,573	5.500	66.856	2023	2	
ool bar to change.	rent strategy.	ose the Eat batton on the			5,252	5.500	63.960	2024	2	0.00%
ating Summary				\$54	13,571	4.280	59.680	2025	2	Init 21 22 23 24 25
			Major Drainage Structure	Recon Ra	nge: (1 - 1) =	> 10 Cost/L	nMi:\$104,427			Year
	Rating	Lane	CIR & 1.5" Overlay Rehab	Range: (3-6) => 10 Cd	st/LnMi: \$13	2,587			Poor 🦲 Fair 🔜 Good
Total Pavement		353.785	CIR & 2" HMA (Rehab (Rang	ge:(1-3)=>	10 Cost/Lr	Mi: \$1,22,027	r -			
Asphalt-Standard		349.657		\$71	5.076	5.860	68.730	2021	3	Cost by Year
Good		99.318		_	4,704	5.500	63.770	2022	=	cost by fear
- Fair		164.019	Overlay 2" Thick (Rehab (Ra					2022		
Poor		86.320								\$1,500,000
Composite		4.128	Chip Seal - Single (Prev Mair	-			851102			
Good		0		\$32	29,130	30.910	29.620	2021	9	s1,000,000
Fair		2.546		\$38	30,134	34.000	10.364	2022	3	S \$500,000
Poor		1.582		\$41	2,000	35.095	-19.693	2023	2	
				\$42	4,359	34.427	22.661	2024	2	so
				\$43	37,999	33.841	15.439	2025	3	21 22 23 24 25 Year
			Composite							Tear
			Composite							PrevM Rehab Recon

Table 5 illustrates the network-level model inputs for Roadsoft on the paved county local road network. Other pavement types in this network were neglected due to their small numbers relative to HMA pavements. The treatments outlined in Table 5 are the average treatment volume of planned projects scheduled to be completed in 2021 - 2023. Details on planned projects are included in Appendix A, and full model inputs and outputs are included in Appendix D.

Table 5: Roadsoft Modelled Trends, Planned Projects, and Gap Analysis for 's Road
Assets—Modelled Trends: Roadsoft Annual Work Program for the Paved County
Local Road Network Forecast

Treatment Name	Annual Miles of Treatment	Years of Life	Trigger-Reset
Crack Seal	10	2	7–7
Chip Seal	3	7	5, 6-8
	0.5	9	3, 4-9
Pulverize and 3" HMA	1.1	20	1, 2, 3-10
Cold in Place Recycling		25	2, 3-10
& 2" Overlay			
[Treatment 6]			
[Treatment 7]			
[Treatment 8]			

Results from the Roadsoft network condition model for the paved county local roads are shown in Figure 34. The Roadsoft network analysis of GCRC's planned projects from its currently available budget does allow GCRC to reach its pavement condition goal given the projects planned for the next three years.

Rating Distribution

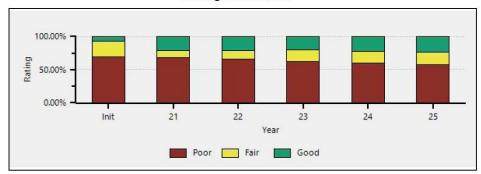


Figure 34: Forecast good/fair/poor changes to GCRC network condition from planned projects on the paved county local road network.

Planned Projects

GCRC plans construction and maintenance projects several years in advance. A multi-year planning threshold is required due to the time necessary to plan, design, and finance construction and maintenance projects on the paved county primary road network. This includes planning and programming requirements from state and federal agencies that must be met prior to starting a project and can include studies on environmental and archeological impacts, review of construction and design documents and plans, documentation of rights-of-way ownership, planning and permitting for storm water discharges, and other regulatory and administrative requirements.

Per PA 499 of 2002 (later amended by PA 199 of 2007), road projects for the upcoming three years are required to be reported annually to the TAMC. Planned projects represent the best estimate of future activity; however, changes in design, funding, and permitting may require GCRC to alter initial plans. Project planning information is used to predict the future condition of the road networks that GCRC maintains. The *1. Pavement Assets: Modelled Trends* section of this plan provides a detailed analysis of the impact of the proposed projects on their respective road networks.

For 2021-2023, GCRC plans to do the following projects:

Paved County Primary Projects

GCRC is currently planning the construction and maintenance projects listed in Appendix A for the paved county primary road network. The locations of these projects are shown in Figure 35, Figure 36, and Figure 37. The total cost of these projects is approximately \$2,500,000.

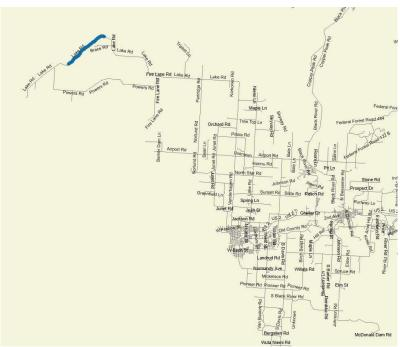


Figure 35: Map showing paved county primary road projects planned for 2021.

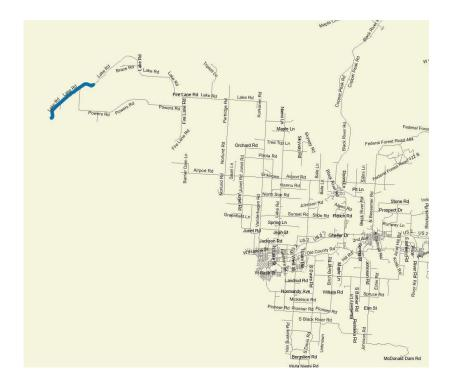


Figure 36: Map showing paved county primary road projects planned for 2022.

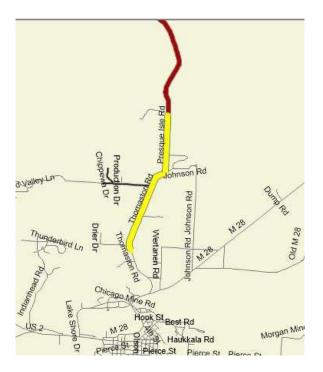


Figure 37: Map showing paved county primary road projects planned for 2023.

Paved County Local Projects

GCRC does not have a currently list of planned construction for the paved county local road network. Gogebic CRC has a 60 / 40 split with Townships agreement for local road paving. 60% township cost for construction. All 6 of our townships do not have a township adopted road plan. Therefore it is not realistic to include County Local Road planning information beyond the assumed \$600k per year. The locations of these projects are shown in Figure 38, Figure 39, and Figure 40. The total cost of these projects is approximately \$1,800,000.

Unpaved Road Projects

GCRC does not have a current maintenance projects list for the unpaved road network. The location of these projects vary year to year based on conditions observed during the spring drive around with the Township local officials. \$300k per year in local road gravel program is the current budget for placing gravel on local roads.

More detailed information on these projects can be found in Appendix A.

Gap Analysis

The current funding levels that GCRC receives are not sufficient to meet the goals for the paved county primary road network, the paved county local road network, and the unpaved road network. The *1. Pavement Assets: Goals* section of this plan provides further detail about the goals and the *1. Pavement Assets: Modelled Trends* section provides further detail on the shortfall given the current budget. However, GCRC believes that the overall condition of this network can be maintained or improved with additional funding for construction and maintenance. An alternate strategy may be used to overcome the current shortfall and meet the goals on the paved county primary road network, the paved county local road network, and the unpaved road network:

Roadsoft Pavement Condition Forecast for the Paved County Primary and County Local Network

GCRC used Roadsoft to forecast the necessary additional construction and maintenance work for meeting agency goals on the paved county primary and county local road networks. Table 8 and Table 9 illustrate the network-level model inputs used for this simulation. Full model inputs and outputs are included in Appendix D.

Table 8: Roadsoft Modelled Trends, Planned Projects, and Gap Analysis for 'sRoad Assets—Pavement Condition Forecast and Gap Analysis: RoadsoftAnnual Work Program for Paved County Primary Road Network Forecast

Treatment	Annual Miles of	Years of Life	Trigger-Reset
Name	Treatment		
Crack Seal	20	1	7–7
Chip Seal	15	7	5, 6-8
		9	3, 4-9
		12	1, 2, 3-10
Pulverize or	2.8	12	2, 3-10
Cold in Place			
Recycling & 2"			
Overlay			
[Treatment 6]			
[Treatment 7]			
[Treatment 8]			
Treatment	Annual Miles of Treatment	Years of Life	Trigger-Reset
		1	7–7
			1-1
Chip Seal		7	5, 6-8
Chip Seal			
Chip Seal		7	5, 6-8
Chip Seal Cold in Place		7 9	5, 6-8 3, 4-9
		7 9 12	5, 6-8 3, 4-9 1, 2, 3-10
Cold in Place		7 9 12	5, 6-8 3, 4-9 1, 2, 3-10
Cold in Place Recycling & 2"		7 9 12	5, 6-8 3, 4-9 1, 2, 3-10

[Treatment 7] [Treatment 8]

43

Table 9: Roadsoft Modelled Trends, Planned Projects, and Gap Analysis for 'sRoad Assets—Pavement Condition Forecast and Gap Analysis: RoadsoftAnnual Work Program for Paved County Local Road Network Forecast

Treatment	Annual Miles of	Years of Life	Trigger-Reset
Name	Treatment		
	20	1	7–7
Chip Seal	1	7	5, 6-8
HMA Overlay	0.5	9	3, 4-9
Pulverize and Pave	2	20	1, 2, 3-10
Cold in Place Recycling & 2" Overlay		25	1, 2, 3-10
[Treatment 6]			
[Treatment 7]			
[Treatment 8]			
Additional Work Treatment	Necessary to Overcome Defice Annual Miles of Treatment	t Years of Life	Trigger-Reset
		2	7–7
Chip Seal		7	5, 6-8
		9	3, 4-9
Pulverize & Pave		20	1, 2, 3-10
Cold in Place		25	2, 3-10
Recycling & 2"			
Overlay			
[Treatment 6]			
[
[Treatment 7]			

Results for the paved county local road network from the Roadsoft network condition model given the inputs in Table 9 are shown in Figure 42 below. Results indicate that the necessary additional work needed to meet the agency condition goal would cost and additional \$1.5M per year.



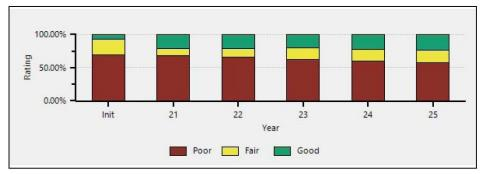


Figure 42: Forecast good/fair/poor Changes to GCRC Network Condition from planned projects on the county local paved road network.

Planned projects on the Local paved network will vary year by year, as funding from the Township and GCRC budgets allow. GCRC plans to invest in local paved road network with total patching, crack filling, chip sealing, HMA overlay and pulverize/repave – as funds allow and per the needs of the Township that the road is located in.

2. FINANCIAL RESOURCES

Public entities must balance the quality and extent of services they can provide with the tax resources provided by citizens and businesses, all while maximizing how efficiently funds are used. GCRC will overview its general expenditures and financial resources currently devoted to pavement maintenance and construction. This financial information is not intended to be a full financial disclosure or a formal report. Michigan agencies are required to submit an Act 51 Report to the Michigan Department of Transportation each year; this is a full financial report that outlines revenues and expenditures. This report can be obtained on our website at https://gogebiccountyroadcommission.org/transparency-dashboard.

GCRC has a total budget for pavement asset management of \$1,297,500.

County Primary Network

GCRC has historically spent \$1,654,373 annually on pavement-related projects. Over the next three years, GCRC plans to spend \$1,700,000 on county primary-network projects consisting of, but not limited to, reconstruction, overlay, culvert replacement, and preventive maintenance. Spending on projects depends on revenue from Michigan Transportation Fund (MTF), township contributions, and federal/state programs.

County Local Network

GCRC has historically spent \$398,831 annually on pavement-related projects. Over the next three years, GCRC plans to spend \$514,500 on county local-network projects consisting of, but not limited to, reconstruction, overlay, culvert replacement, and preventive maintenance. Spending on projects depends

on revenue from Michigan Transportation Fund (MTF), township contributions. The following Townships have dedicated road millages: Ironwood and Watersmeet.

3. RISK OF FAILURE ANALYSIS

Transportation infrastructure is designed to be resilient. The system of interconnecting roads and bridges maintained by GCRC provides road users with multiple alternate options in the event of an unplanned disruption of one part of the system. There are, however, key links in the transportation system that may cause significant inconvenience to users if they are unexpectedly closed to traffic. Figure 43 illustrates the key transportation links in GCRC's road network, including those that meet the following types of situations:

- A. **Geographic divides:** Areas where a geographic feature (river, lake, mountain or limited access road) limits crossing points of the feature
- B. Emergency alternate routes for high-volume roads: Roads which are routinely used as alternate routes for high volume roads or roads that are included in an emergency response plan
- C. Limited access areas: Roads that serve remote or limited access areas that result in long detours if closed
- D. **Main access to key commercial districts:** Areas where large number or large size business will be significantly impacted if a road is unavailable.

Our road network includes the following critical assets: Lake Road, Jackson Road, Country Club Road, Big Powderhorn Road, Black River Road, Chaney Lake Road, Presque Isle Road, East Shore Road, Roddis Road, Thousand Island Lake Road, Old US-2 and Indian Village Road. (see Figure 43).

The 2016 flood event caused multiple culverts along Lake Road near Little Girls Point to be washed out. Many residents were unable to drive to town due to washouts on each side of their homes.



Figure 43: Key transportation links in GCRC's road network

4. COORDINATION WITH OTHER ENTITIES

An asset management plan provides a significant value for infrastructure owners because it serves as a platform to engage other infrastructure owners using the same shared right of way space. GCRC communicates with both public and private infrastructure owners to coordinate work in the following ways:

There are water and sewer assets in the following Townships: Ironwood, Bessemer, Wakefield, Marenisco and Watersmeet. A variety of utility companies utilize the public road right-of-ways, under permit.

COORDINATED PLANNING

Multiple Townships maintains drinking water, sanitary and storm sewer assets within the GCRC public ROW. GCRC coordinates with Townships annually regarding planned projects. To take advantage of other work throughout the County.

GCRC takes advantage of coordinated infrastructure work to reduce cost and maximize value using the following policies:

- E. Subsurface infrastructure projects which will cause damage to pavements in good condition will be delayed as long as possible, or will consider methods that do not require pavement cuts.
- F. Subsurface utility projects will be coordinated to allow all under pavement assets to be upgraded in the same project regardless of ownership.

SUMMIT

GCRC coordinates with utility owners throughout the year regarding planned projects. Infrastructure owners are encouraged to discuss planned projects that would disrupt transportation services or cause damage to pavements. Projects which may cause damage to pavements in good or fair condition are discussed and mitigation measures are proposed to minimize the impact to pavements.

APPENDIX A: GOGEBIC COUNTY ROAD COMMISSION PAVED COUNTY PRIMARY ROAD PLANNED PROJECTS



- 2021: Lake Road from Oman's Creek Bridge, westerly 2.93 miles
- 2022: Lake Road from Montreal River Bridge, easterly 2.75 miles
- 2023: Thomaston Road from City of Wakefield limits, northerly 2 miles

APPENDIX D

A Quick Check of Your Highway Network Health

By Larry Galehouse, Director, National Center for Pavement Preservation and

Jim Sorenson, Team Leader, FHWA Office of Asset Management

Historically, many highway agency managers and administrators have tended to view their highway systems as simply a collection of projects. By viewing the network in this manner, there is a certain comfort derived from the ability to match pavement actions with their physical/functional needs. However, by only focusing on projects, opportunities for strategically managing entire road networks and asset needs are overlooked. While the "bottom up" approach is analytically possible, managing networks this way can be a daunting prospect. Instead, road agency administrators have tackled the network problem from the "top down" by allocating budgets and resources based on historical estimates of need. Implicit in this approach, is a belief that the allocated resources will be wisely used and prove adequate to achieve desirable network service levels.

Using a quick checkup tool, road agency managers and administrators can assess the needs of their network and other highway assets and determine the adequacy of their resource allocation effort. A quick checkup is readily available and can be usefully applied with minimum calculations.

It is essential to know whether present and planned program actions (reconstruction, rehabilitation, and preservation) will produce a <u>net</u> improvement in the condition of the network. However, before the effects of any planned actions on the highway network can be analyzed, some basic concepts should be considered.

Assume every lane-mile segment of road in the network was rated by the number of years remaining until the end of life (terminal condition). Remember that terminal condition does not mean a failed road. Rather, it is the level of deterioration that management has set as a minimum operating condition for that road or network. Consider the rated result of the current network condition as shown in Figure 1.

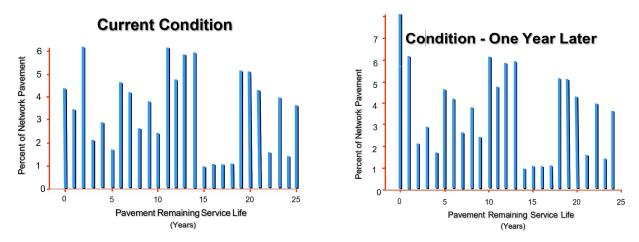


Figure 1 - Current Condition

Figure 2 – Condition 1-Year Later

If no improvements are made for one year, then the number of years remaining until the end of life will decrease by one year for each road segment, except for those stacked at zero. The zero- stack will increase significantly because it maintains its previous balance and also becomes the recipient of those roads having previously been stacked with one year remaining. Thus, the entire network will age one year to the condition shown in Figure 2, with the net lane-miles in the zero stack raised from 4% to 8% of the network.

Some highway agencies still subscribe to the old practice of assigning their highest priorities to the reconstruction or rehabilitation of the worst roads. This practice of "worst first", i.e., continually addressing only those roads in the zero-stack, is a proven death spiral strategy because reconstruction and rehabilitation are the most expensive ways to maintain or restore serviceability. Rarely does sufficient funding exist to sustain such a strategy.

The measurable loss of pavement life can be thought of as the network's total lane-miles multiplied by 1 year, i.e., lane-mile-years. Consider the following quantitative illustration. Suppose your agency's highway network consisted of 4,356 lane-miles. Figure 3 shows that without intervention, it will lose 4,356 lane-mile-years per year.

Agency Highway Network = 4,356 lane miles

Each year the network will lose

4.356 lane-mile-years

Figure 3 – Network Lane Miles

To offset this amount of deterioration over the entire network, the agency would need to annually perform a quantity of work equal to the total number of lane-mile-years lost just to maintain the status quo. Performing work which produces fewer than 4,356 lane-mile-years would lessen the natural decline of the overall network, but still fall short of maintaining the status quo. However, if the agency produces more than 4,356 lane-mile-years, it will improve the network.

In the following example, an agency can easily identify the effect of an annual program consisting of reconstruction, rehabilitation, and preservation projects on its network. This assessment involves knowing the only two components for reconstruction and rehabilitation projects: lane-miles and design life of each project fix. Figure 4 displays the agency's programmed activities for reconstruction and Figure 5 displays it for rehabilitation.

Reconstruction Evaluation

Projects this Year = 2

Project	<u>Design</u> Life	Lane Miles	Lane Mile Years	Lane Mile Cost	Total Cost
No. 1	25 yrs	22	550	\$463,425	\$10,195,350
No. 2	30 yrs	18	540	\$556,110	\$10,009,980
	Total	=	1,090		\$20,205,330

Figure 4 - Reconstruction

Rehabilitation Evaluation

Projects this Year = 3

Project	Design <u>Life</u>	Lane <u>Miles</u>	Lane Mile <u>Years</u>	Lane Mile <u>Cost</u>	Total Cost
No. 10	18 yrs	22	396	\$263,268	\$5,791,896
No. 11	15 yrs	28	420	\$219,390	\$6,142,920
No. 12	12 yrs	32	384	\$115,848	\$3,707,136
	Total	=	1,200		\$15,641,952

Figure 5 – Rehabilitation

When evaluating pavement preservation treatments in this analysis, it is appropriate to think in terms of "extended life" rather than design life. The term design life, as used in the reconstruction and rehabilitation tables, relates better to the new pavement's structural adequacy to handle repetitive loadings and environmental factors. This is not the goal of pavement preservation. Each type of treatment/repair has unique benefits that should be targeted to the specific mode of pavement deterioration. This means that life extension depends on factors such as type and severity of distress, traffic volume, environment, etc. Figure 6 exhibits the agency's programmed activities for preservation.

Preservation Evaluation

Project	Life Extension	Lane <u>Miles</u>	Lane Mile <u>Years</u>	Lane Mile <u>Cost</u>	Total Cost
No. 101	2 yrs	12	24	\$2,562	\$30,744
No. 102	3 yrs	22	66	\$7,743	\$170,346
No. 103	5 yrs	26	130	\$13,980	\$363,480
No. 104	7 yrs	16	112	\$29,750	\$476,000
No. 105	10 yrs	8	80	\$54,410	\$435,280
	Total	=	412		\$1,475,850

Figure 6 – Preservation

To satisfy the needs of its highway network, the agency must accomplish 4,356 lanemile-years of work per year. The agency's program will derive 1,090 lane-mile-years from reconstruction, 1,200 lane-mile-years from rehabilitation, and 412 lane-mile-years from pavement preservation, for a total of 2,702 lane-mile-years. Thus, these programmed activities fall short of the minimum required to maintain the status quo, and hence would contribute to a net loss in network pavement condition of 1,653 lane-mile-years. The agency's programmed tally is shown in Figure 7.

Network Trend

Programmed Activity	Lane-Mile-Years	Total Cost
Reconstruction	1,090	\$20,205,330
Rehabilitation	1,200	\$15,641,952
Preservation	412	\$1,475,850
Total	2,702	\$37,323,132
Network Needs (Loss)	(-) 4,356	
Deficit =	- 1,654	

Figure 7 – Programmed Tally

This exercise can be performed for any pavement network to benchmark its current trend. Using this approach, it is possible to see how various long-term strategies could be devised and evaluated against a policy objective related to total-network condition.

Once the pavement network is benchmarked, an opportunity exists to correct any shortcomings in the programmed tally. A decision must first be made whether to improve the

network condition or just to maintain the status quo. This is a management decision and system goal.

Continuing with the previous example, a strategy will be proposed to prevent further network deterioration until additional funding is secured.

The first step is to modify the reconstruction and rehabilitation (R&R) programs. An agonizing decision must be made about which projects to defer, eliminate, or phase differently with multi- year activity. In Figure 8, reductions are made in the R&R programs to recover funds for less costly treatments in the pavement preservation program. The result of this decision recovered slightly over \$6 million.

Program Modification

Programmed Activity		Lane-Mile-Years	<u>Cost Savings</u>
Reconstruction	31 lane miles (40 lane miles)	<mark>820</mark> (1,090)	\$5,004,990
Rehabilitation	77 lane miles (82 lane-miles)	1,125 (1,200)	\$1,096,950
Pavement Preservation (84 lane-miles)		(412)	0
Total =		2,357 (2,702)	\$6,101,940

Figure 8 – Revised R & R Programs

Modifying the reconstruction and rehabilitation programs has reduced the number of lane-mile- years added to the network from 2,702 to 2,357 lane-mile-years. However, using less costly treatments elsewhere in the network to address roads in better condition will increase the number of lane-mile-years added to the network. A palette of pavement preservation treatments, or mix of fixes, is available to address the network needs at a much lower cost than traditional methods.

Preservation treatments are only suitable if the right treatment is used on the right road at the right time. In Figure 9, the added treatments used include concrete joint resealing, thin hotmix asphalt (HMA) overlay (≤ 1.5 "), microsurfacing, chip seal, and crack seal. By knowing the cost per lane-mile and the treatment life-extension, it is possible to create a new strategy (costing \$36,781,144) that satisfies the network need. In this example, the agency saved in excess of \$500,000 from traditional methods (costing \$37,323,132), while erasing the 1,653 lane-mile-year deficit produced by the initial program tally. Network Strategy

Programmed Activity		Lane Mile Years	Total Cost
Reconstruction			
	(31 lane-miles)	820	\$15,200,340
Rehabilitation			
	(77 lane-miles)	1,125	\$14,545,002
Pavement			
Preservation			
	(84 lane-miles)	412	\$1,475,850
Concrete Resealing	(4 years x 31 lane-miles)	124	\$979,600
Thin HMA Overlay	(10 years x 16 lane-miles)	160	\$870,560
Microsurfacing	(7 years x 44 lane-miles)	308	\$1,309,000
Chip Seal	(5 years x 79 lane-miles)	395	\$1,104,420
Crack Seal	(2 years x 506 lane-miles)	1,012	\$1,296,372
	Total =	4,356	\$36,781,144

Figure 9 – New Program Tally

In a real-world situation, the highway agency would program its budget to achieve the greatest impact on its network condition. Funds allocated for reconstruction and rehabilitation projects must be viewed as investments in the infrastructure. Conversely, funds directed for preservation projects must be regarded as protecting and preserving past infrastructure investments.

Integrating reconstruction, rehabilitation, and preservation in the proper proportions will substantially improve network conditions for the taxpayer while safeguarding the highway investment.

APPENDIX F: MEETING MINUTES VERIFYING PLAN ACCEPTANCE BY GOVERNING BODY

B. BRIDGE ASSET MANAGEMENT PLAN

An attached bridge asset management plan follows.

Gogebic County Road Commission 2021 Bridge Asset Management Plan



A plan describing the Gogebic County Road Commission's transportation assets and conditions

Prepared by: Philip Strong, P.E. Highway Engineer 200 N. Moore Street Courthouse Annex Bessemer, MI 49911

CONTENTS

Table of Figures	iii
Table of Tables	iv
Executive Summary	v
Introduction	1
Bridge Primer	
1. Bridge Assets	
Inventory	
Goals	
Prioritization, Programmed/Funded Projects, and Planned Projects	
Gap Analysis	
2. Financial Resources	20
Anticipated Revenues	
Anticipated Expenses	
3. Risk Management	21
Appendix 1	24
Appendix 2	
Appendix 3	40
Appendix 4	
Appendix 5	

TABLE OF FIGURES

Figure 1: Girder bridge	2
Figure 2: Slab bridge	2
Figure 3: Truss bridge	2
Figure 4: Three-sided box bridge	2
Figure 5: Examples of common bridge construction materials used in Michigan	3
Figure 6: Diagram of basic elements of a bridge	4
Figure 7: Map illustrating locations GCRC's of bridge assets	10
Figure 8: Progress tracking graph indicating GCRC's historic and current bridge conditions, projected trends, and goals.	12

TABLE OF TABLES

Table 1: Summary of the NBI Rating Scale	3
Table 2: Bridge Assets by Type: Inventory, Size, and Condition	11
Table 3: Summary of Preservation Criteria	13
Table 4: Cost Projection Table	18
Table 5: Bridges that are Considered Scour Critical	22
Table 6: Posted or Close Bridges that are Critical Links	23

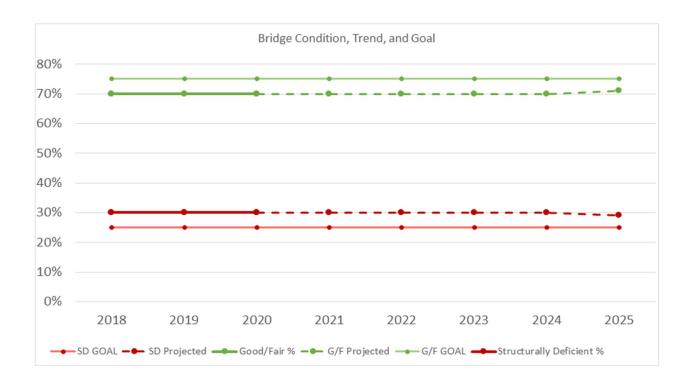
EXECUTIVE SUMMARY

As conduits for commerce and connections to vital services, bridges are among the most important assets in any community along with other assets like roads, culverts, traffic signs, traffic signals, and utilities that support and affect the road network. The Gogebic County Road Commission's (GCRC) bridges, other road-related assets, and support systems are some of the most valuable and extensive public assets, all of which are paid for with taxes collected from ordinary citizens and businesses. The cost of building and maintaining bridges, their importance to society, and the investment made by taxpayers all place a high level of responsibility on local agencies to plan, build, and maintain the road and bridge network in an efficient and effective manner. This asset management plan is intended to report on how GCRC is meeting its obligations to maintain the bridges for which it is responsible.

This plan overviews GCRC's bridge assets and conditions and explains how Gogebic County Road Commission works to maintain and improve the overall condition of those assets. These explanations can help answer:

- A. What kinds of bridge assets GCRC has in its jurisdiction and the different options for maintaining these assets.
- B. What tools and processes GCRC uses to track and manage bridge assets and funds.
- C. What condition GCRC's bridge assets are in compared to statewide averages.
- D. Why some bridge assets are in better condition than others and the path to maintaining and improving bridge asset conditions through proper planning and maintenance.
- E. How agency bridge assets are funded and where those funds come from.
- F. How funds are used and the costs incurred during GCRC's bridge assets' normal life cycle.
- G. What condition GCRC can expect of its bridge assets if those assets continue to be funded at the current funding levels
- H. How changes in funding levels can affect the overall condition of all of GCRC's bridge assets.

GCRC owns and/or manages 61 bridges. A summary of its historical and current bridge asset conditions, projected trends, and goals can be seen in the figure, below.



An asset management plan is required by Michigan Public Act 325 of 2018, and this document represents fulfillment of some of GCRC's obligations towards meeting these requirements. This asset management plan also helps demonstrate GCRC's responsible use of public funds by providing elected and appointed officials as well as the general public with inventory and condition information of GCRC's bridge assets, and gives taxpayers the information they need to make informed decisions about investing in essential transportation infrastructure.

INTRODUCTION

Asset management is defined by Public Act 325 of 2018 as "an ongoing process of maintaining, preserving, upgrading, and operating physical assets cost effectively, based on a continuous physical inventory and condition assessment and investment to achieve established performance goals". In other words, asset management is a process that uses data to manage and track assets, like roads and bridges, in a cost-effective manner using a combination of engineering and business principles. This process is endorsed by leaders in municipal planning and transportation infrastructure, including the Michigan Municipal League, County Road Association of Michigan, the Michigan Department of Transportation (MDOT), and the Federal Highway Administration (FHWA). The Gogebic County Road Commission is supported in its use of asset management principles and processes by the Michigan Transportation Asset Management Council (TAMC), formed by the State of Michigan.

Asset management, in the context of this plan, ensures that public funds are spent as effectively as possible to maximize the condition of the bridges in Gogebic County Road Commission's road network. Asset management also provides a transparent decision-making process that allows the public to understand the technical and financial challenges of managing infrastructure with a limited budget.

The Gogebic County Road Commission (GCRC) has adopted an "asset management" business process to overcome the challenges presented by having limited financial, staffing, and other resources while needing to meet safety standards and bridge users' expectations. GCRC is responsible for maintaining and operating 61 bridges.

This 2021 plan outlines how GCRC determines its strategy to maintain and upgrade bridge asset condition given agency goals, priorities of its bridge users, and resources provided. An updated plan is to be released approximately every three years to reflect changes in bridge conditions, finances, and priorities.

Questions regarding the use or content of this plan should be directed to Philip Strong at 200 N. Moore Street, Courthouse Annex, Bessemer, MI 4911 or at (906) 667-0233.

Key terms used in this plan are defined in GCRC's comprehensive transportation asset management plan (also known as the "compliance plan") used for compliance with PA 325 or 2018.

Knowing the basic features of an asset class is a crucial starting point to understanding the rationale behind an asset management approach. The following primer provides an introduction to bridges.

Bridge Primer

Bridge Types

Bridges are structures that span 20 feet or more. These bridges can extend across one or multiple spans.

If culverts are placed side by side to form a span of 20 feet or more (for example, three 6-foot culverts with one-foot between each culvert), then this culvert system would be defined as a bridge. (Note: The Compliance Plan Appendix C contains a primer on culverts not defined as bridges.)

Bridge types are classified based on two features: design and material.

The most common bridge design is the **girder system** (Figure 1). With this design, the bridge deck transfers vehicle loads to girders (or beams) that, in turn, transfer the load to the piers or abutments (see Figure 6).

A similar design that lacks girders (or beams) is a **slab bridge** (Figure 2, and see Figure 6). A slab bridge transfers the vehicle load directly to the abutments and, if necessary, piers.

Truss bridges were once quite common and consist of a support structure that is created when structural members are connected at joints to form interconnected triangles (Figure 4). Structural members may consist of steel tubes or angles connected at joints with gusset plates.

Another common bridge design in Michigan is the three-sided pre-cast box or arch bridge (Figure 4).

Michigan is also home to several unique bridge designs.

Adding another layer of complexity to bridge typing is the primary construction materials used (Figure 5). Bridges are generally constructed from concrete, steel, prestressed concrete, or timber. Some historical bridges or bridge components in Michigan may be constructed from stone or masonry.



Figure 1: Girder bridge



Figure 2: Slab bridge



Figure 3: Truss bridge



Figure 4: Threesided box bridge



Figure 5: Examples of common bridge construction materials used in Michigan

Bridge Condition

Michigan inspectors rate bridge condition on a 0-9 scale known as the National Bridge Inventory (NBI) rating scale (see Table for a summary of the NBI Rating scale). Elements of the bridge's superstructure, deck, and substructure receive a 9 if they are in excellent condition down to a 0 if they are in failed condition. A complete guide for Michigan bridge condition rating according to the NBI can be found in the MDOT Bridge Field Services' *Bridge Safety Inspection NBI Rating Guidelines* (https://www.michigan.gov/documents/mdot/BIR_Ratings_Guide_Combined_2017-10-30_606610_7.pdf).

Table 1: Summary of the NBI Rating Scale				
NBI Rating	General Condition			
9-7	Like new/good			
6-5	Fair			
4-3	Poor/serious			
2-0	Critical/failed			

Bridge Treatments

Replacement

Replacement work is typically performed when a bridge is in poor condition (NBI rating of 4 or less) and will improve the bridge to good condition (NBI rating of 7 or more). The Local Bridge Program, a part of MDOT's Local Agency Program, defines bridge replacement as full replacement, which removes the entire bridge (superstructure, deck, and substructure) before re-building a bridge at the same location (Figure 6). The decision to perform a total replacement over rehabilitation (see below) should be made based on a life-cycle cost analysis. Generally, replacement is selected if rehabilitation costs more than two-thirds of the cost of replacement. Replacement is generally the most expensive of the treatment options.

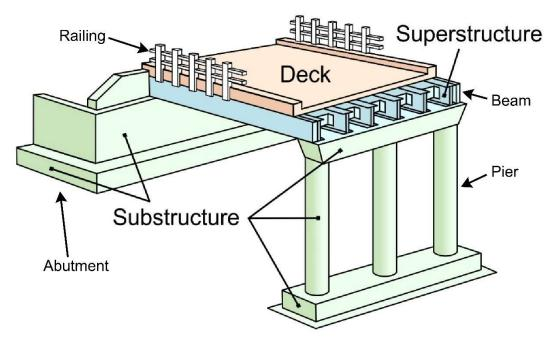


Figure 6: Diagram of basic elements of a bridge

Rehabilitation

Rehabilitation involves repairs that improve the existing condition and extend the service life of the structure and the riding surface. Most often, rehabilitation options are associated with bridges that have degraded beyond what can be fixed with preventive maintenance. Rehabilitation is typically performed on poor-rated elements (NBI rating of 4 or less) to improve them to fair or good condition (NBI rating of 5 or more). Rehabilitation can include superstructure replacement (removal and replacement of beams and deck) or deck replacement. While typically more expensive than general maintenance, rehabilitation treatments may be more cost-effective than replacing the entire structure.

- A. **Railing retrofit/replacement:** A railing retrofit or replacement either reinforces the existing railing or replaces it entirely (Figure 6). This rehabilitation is driven by a need for safety improvements on poor-rated railings or barriers (NBI rating less than 5).
- B. **Beam repair:** Beam repair corrects damage that has reduced beam strength (Figure 6). In the case of steel beams, it is performed if there is 25 percent or more of section loss in an area of the beam that affects load-carrying capacity. In the case of concrete beams, this is performed if there is 50 percent or more spalling (i.e., loss of material) at the ends of beams.
- C. **Substructure concrete patching and repair:** Patching and repairing the substructure is essential to keep a bridge in service. These rehabilitation efforts are performed when the abutments or piers are fair or poor (NBI rating of 5 or 4), or if spalling and delamination affect less than 30 percent of the bridge surface.

Preventive Maintenance

The Federal Highway Administration's (FHWA) *Bridge Preservation Guide* (2018) defines preventive maintenance as "a strategy of extending service life by applying cost-effective treatments to bridge elements...[that] retard future deterioration and avoid large expenses in bridge rehabilitation or replacements."

Preventive maintenance work is typically done on bridges rated fair (NBI rating of 5 or 6) in order to slow the rate of deterioration and keep them from falling into poor condition.

- D. Concrete deck overlay: A concrete deck overlay involves removing and replacing the driving surface. Typically, this is done when the deck surface is poor (NBI rating is less than 5) and the underneath portion of the deck is at least fair (NBI rating greater than 4). A shallow or deep concrete overlay may be performed depending on the condition of the bottom of the deck. The MDOT *Bridge Deck Preservation* matrices provide more detail on concrete deck overlays (see https://www.michigan.gov/mdot/0,4616,7-151-9625 24768 24773---,00.html).
- E. Deck repairs: Deck repairs include three common techniques: HMA overlay with or without waterproof membranes, concrete patching, deck sealing, crack sealing, and joint repair/replacement. An HMA overlay with an underlying waterproof membrane can be placed on bridge decks with a surface rating of fair or lower (NBI of 5 or less) and with deficiencies that cover between 15 and 30 percent of the deck surface and deck bottom. An HMA overlay without a waterproof membrane should be used on a bridge deck with a deck surface and deck bottom rating of serious condition or lower (NBI rating of 3 or less) and with deficiencies that cover greater than 30 percent of the deck surface and bottom; this is considered a temporary holdover to improve ride quality when a bridge deck is scheduled to undergo major rehabilitation within five years. All HMA overlays need to be accompanied by an updated load rating. Patching of the concrete on a bridge deck is done in response to an inspector's work recommendation or when the deck surface is in good, satisfactory, or fair condition (NBI rating of 7, 6, or 5) with minor delamination and spalling. To preserve a good bridge deck in good condition, a deck sealer can be used.

Deck sealing should only be done when the bridge deck has surface rating of fair or better (NBI of 5 or more). Concrete sealers should only be used when the top and bottom surfaces of the deck are free from major deficiencies, cracks, and spalling. An epoxy overlay may be used when between 2 and 5 percent of the deck surface has delaminations and spalls, but these deficiencies must be repaired prior to the overlay. An epoxy overlay may also be used to repair an existing epoxy overlay. Concrete crack sealing is an option to maintain concrete in otherwise good condition that has visible cracks with the potential of reaching the steel reinforcement. Crack sealing may be performed on concrete with a surface rating of good, satisfactory, or fair (NBIS rating of 7, 6, or 5) with minor surface spalling and delamination; it may also be performed in response to a work recommendation by an inspector who has determined that the frequency and size of the cracks require sealing.

- F. Steel bearing repair/replacement: Rather than sitting directly on the piers, a bridge superstructure is separated from the piers by bearings. Bearings allow for a certain degree of movement due to temperature changes or other forces. Repairing or replacing the bearings is considered preventive maintenance. Girders and a deck in at least fair condition (NBI of 5 or higher) and bearings in poor condition (NBI rating of 4 or less) identifies candidates for this maintenance activity.
- G. **Painting:** Re-painting a bridge structure can either be done in totality or in part. Total re-painting is done in response to an inspector's work recommendation or when the paint condition is in serious condition (NBI rating of 3 or less). Partial re-painting can either consist of zone re-painting, which is a preventive maintenance technique, or spot re-painting, which is scheduled maintenance (see below). Zone re-painting is done when less than 15 percent of the paint in a smaller area, or zone, has failed while the rest of the bridge is in good or fair condition. It is also done if the paint condition is fair or poor (NBI rating of 5 or 4).
- H. **Channel improvements:** Occasionally, it is necessary to make improvements to the waterway that flows underneath the bridge. Such channel improvements are driven by an inspector's work recommendation based on a hydraulic analysis or to remove vegetation, debris, or sediment from the channel and banks (Figure 6).
- I. **Scour countermeasures:** An inspector's work recommendations or a hydraulic analysis may require scour countermeasures (see the *Risk Management* section of this plan for more information on scour). This is done when a structure is categorized as scour critical and is not scheduled for replacement or when NBI comments in abutment and pier ratings indicate the presence of scour holes.
- J. **Approach repaving:** A bridge's approach is the transition area between the roadway leading up to and away from the bridge and the bridge deck. Repaving the approach areas is performed in response to an inspector's work recommendation, when the pavement surface is in poor condition (NBI rating of 4 or less), or when the bridge deck is replaced or rehabilitated (e.g., concrete overlay).
- K. **Guardrail repair/replacement:** A guardrail is a safety feature on many roads and bridges that prevents or minimizes the effects of lane departure incidents. Keeping bridge guardrails in good condition is important. Repair or replacement of bridge guardrail should be done when a guardrail is missing or damaged, or when it needs a safety improvement.

Scheduled Maintenance

Scheduled maintenance activities are those activities or treatments that are regularly scheduled and intend to maintain serviceability while reducing the rate of deterioration.

L. **Superstructure washing:** Washing the superstructure, or the main structure supporting the bridge, typically occurs in response to an inspector's work recommendation or when salt-

contaminated dirt and debris collected on the superstructure is causing corrosion or deterioration by trapping moisture.

- M. Drainage system cleanout/repair: Keeping a bridge's drainage system clean and in good working order allows the bridge to shed water effectively. An inspector's work recommendation may indicate drainage system cleanout/repair. Signs that a drainage system needs cleaning or repair include clogs and broken, deteriorated, or damaged drainage elements.
- N. **Spot painting:** Spot painting is a form of partial bridge painting. This scheduled maintenance technique involves painting a small portion of a bridge. Generally, this is done in response to an inspector's work recommendation and is used for zinc-based paint systems only.
- O. **Slope repair/reinforcement:** The terrain on either side of the bridge that slopes down toward the channel is called the slope. At times, it is necessary to repair the slope. Situations that call for slope repair include when the slope is degraded, when the slope has significant areas of distress or failure, when the slope has settled, or if the slope is in fair or poor condition (NBI rating of 5 or less). Other times, it is necessary to reinforce the slope. Reinforcement can be added by installing Riprap, which is a side-slope covering made of stones. Riprap protects the stability of side slopes of channel banks when erosion threatens the surface.
- P. Vegetation control and debris removal: Keeping the area around a bridge structure free of vegetation and debris safeguards the bridge structure from these potentially damaging forces. Removing or restricting vegetation around bridges prevents damage to the structure. Vegetation control is done in response to an inspector's work recommendation or when vegetation traps moisture on structural elements or is growing from joints or cracks. Debris in the water channel or in the bridge can also cause damage to the structure. Removing this debris is typically done in response to an inspector's work recommendation or when vegetation, debris, or sediment accumulates on the structure or channel.
- Q. **Miscellaneous repairs:** These are uncategorized repairs in response to an inspector's work recommendation.

1. BRIDGE ASSETS

GCRC seeks to implement an asset management program for its bridge structures. This program balances the decision to perform reconstruction, rehabilitation, preventive maintenance, scheduled maintenance, or new construction, with GCRC's bridge funding in order to maximize the useful service life and to ensure the safety of the local bridges under its jurisdiction. In other words, GCRC's bridge asset management program aims to preserve and/or improve the condition of its local bridge network within the means of its financial resources.

Nonetheless, GCRC recognizes that limited funds are available for improving the bridge network. Since preservation strategies like preventive maintenance are generally a more effective use of these funds than costly alternative management strategies like major rehabilitation or replacement, GCRC seeks to identify those bridges that will benefit from a planned maintenance program while addressing those bridges that pose usability and/or safety concerns.

The three-fold goal of GCRC's asset management program is the preservation and safety of its bridge network, increase of its bridge assets' useful service life by extending of the time that bridges remain in good and fair condition, and reduction of future maintenance costs. To quantify this goal, GCRC specifically aims to have to have 75% or more of the agency's local bridges in fair to good condition and to have less than 25% classify as structurally deficient over its three-year plan.

Thus, GCRC's asset management plan objectives are:

- To establish the current condition of the county's bridges
- To develop a "mix of fixes" that will:
 - Program scheduled maintenance actions to impede deterioration of bridges in good condition
 - Implement selective corrective repairs or rehabilitation for degraded bridge elements order to restore functionality
 - Identify and program those eligible bridges in need of replacement
- To identify available funding sources, such as:

- Dedicated county resources
- o County funding through Michigan's Local Bridge Program
- Opportunities to obtain other funding
- To prioritize the programmed actions within available funding limitations
- To preserve bridges currently rated fair (5) or higher in their current condition in order to extend their useful service life.

Inventory

GCRC is responsible for 61 local bridges. Table 2 summarizes GCRC's bridge assets by type, sizes by bridge type, and condition by bridge type. Additional inventory data, condition ratings, and proposed preventive maintenance actions for each bridge are contained in the tables in Appendixes 3, 4, and 5. The bridge inventory data was obtained from MDOT MiBRIDGE and other sources, and the 2020 condition data and maintenance actions are taken from the inspector's summary report (see Appendix 2).

Types

Of the GCRC's 61 structures, 14 are concrete bridges, 20 are steel bridges, 25 are pre-stressed concrete bridges, and 2 are timber bridges.

Locations and Sizes

Figure 7 illustrates the locations of bridge assets owned by GCRC. Details about the locations and sizes of each individual asset can be found in GCRC's MiBRIDGE database. For more information, please refer to the agency contact listed in the *Introduction* of this bridge asset management plan.

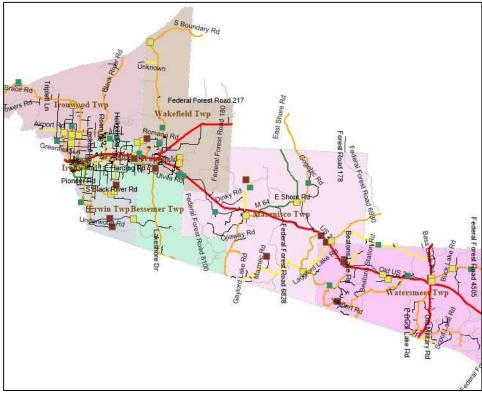


Figure 7: Map illustrating locations GCRC's of bridge assets

Condition

GCRC evaluates its bridges according to the National Bridge Inspection Standards rating scale, with a rating of 9 to 7 being like new to good condition, a rating of 6 and 5 being fair condition, and a rating of 4 or lower being poor or serious/critical condition. The current condition of GCRC's bridge network is 11 (18%) are good, 32 (52%) are fair, and 18 (30%) are poor or lower.

Another layer of classification of GCRC's bridge inventory classifies 18 (30%) bridges as structurally deficient, 12 (20) bridges as posted, and 1 (2) bridges as closed. Structurally deficient bridges are those with a deck, superstructure, substructure, and/or culvert rated as "poor" according to the NBI rating scale, with a load-carrying capacity significantly below design standards, or with a waterway that regularly overtops the bridge during floods. Posted bridges are those that have declined in condition to a point where a restriction is necessary for what would be considered a safe vehicular or traffic load passing over the bridge; designating a bridge as "posted" has no influence on its condition rating. Closed bridges are those that are closed to all traffic; closing a bridge is contingent upon its ability to carry a set minimum live load.

Table 2: Bridge Assets by Type: Inventory, Size, and Condition								
	Total Number	Total Deck	Condition: Structurally Deficient, Posted, Closed			2020 Condition		
Bridge Type	of Bridges	Area (sq ft)	Struct. Defic			Poor	Fair	Good
Concrete - Culvert	7	5,410	0	0	0	0	3	4
Concrete – Girder and floorbeam	2	4,280	2	2	0	2	0	0
Concrete – Tee beam	5	4,668	2	1	0	2	3	0
Prestressed concrete – Box beam/girders— multiple	25	55,940	1	0	0	1	17	7
Steel - Culvert	3	2,174	2	0	0	2	1	0
Steel – Girder and floorbeam	2	5,926	1	1	0	1	1	0
Steel – Multistringer	13	15,506	7	5	0	7	6	0
Steel – Truss—thru and pony	2	1,966	2	1	1	2	3	0
Timber – Multistringer	2	1,590	1	2	0	1	1	0
	0	0	0	0	0	0	0	0
	0	0	0	0	0	0	0	0
	0	0	0	0	0	0	0	0
Total SD/Posted/Closed			18	12	1			
Total	61	97,460				18	32	11
Percentage (%)			30%	20%	2%	30%	52%	18%

Statewide, MDOT's statistics for local agency bridges show that 14% are poor and 86% are good/fair, indicating that the GCRC has a greater percentage of poor bridges compared to the statewide average for local agencies. Correspondingly, GCRC has 70% of its bridges in fair/good condition versus the statewide average of 86% for local agency bridges. Statewide, 8% of local agency bridge deck area classifies as structurally deficient compared to 30% of GCRC's bridge deck area.

Goals

The goal of GCRC's asset management program is the preservation and safety of its bridge network; it also aims to extend the period of time that bridges remain in good and fair condition, thereby increasing their useful service life and reducing future maintenance costs.

Specifically, this goal translates into long-range goals of having 75% of its bridges rated fair/good and having less than 25% classify as structurally deficient within 15 years. These goals are juxtaposed with the historic and current condition and the projected trend in Figure 8.

Several metrics will be used to assess the effectiveness of this asset management program. GCRC will monitor and report the annual change in the number of its bridges rated fair/good (5 or higher) and the annual change in the number of its bridges classified as structurally deficient.

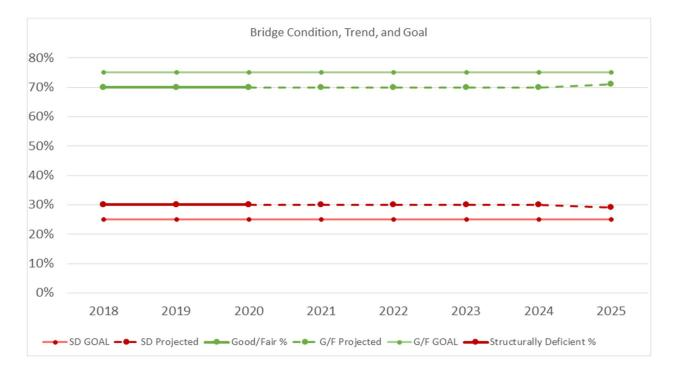


Figure 8: Progress tracking graph indicating GCRC's historic and current bridge conditions, projected trends, and goals.

Based on past inspection records and condition ratings, GCRC will establish a baseline of past performance by determining the average period of time that a bridge remains in good or fair condition. The performance measure will be the increased average amount of time a bridge is in the good or fair condition status after implementation of the asset management strategy when compared to the baseline time before implementation.

Prioritization, Programmed/Funded Projects, and Planned Projects

Prioritization

GCRC's asset management program aims to address the structures of critical concern by targeting elements rated as being in poor condition and to improve and maintain the overall condition of the bridge network to good or fair condition through a "mix of fixes" strategy. Therefore, GCRC prioritizes bridges for projects by evaluating five factors and weighting them as follows: condition -10%, load capacity -25%, traffic -25%, safety -10%, and detour -30%. There are several components within each factor that

are used to arrive at its score. Each project under consideration is scored, and its total score is then compared with other proposed project to establish a priority order.

GCRC annually reviews the current condition of each of the its bridges using the NBIS inspection data contained in the *MDOT Bridge Safety Inspection Report* and the inspector's work recommendations contained in MDOT's *Bridge Inspection Report*. The inspection inventory and condition data are consolidated in spreadsheet format for GCRC's bridges in Appendix 3. GCRC then determines management and preservation needs and corresponding actions for each bridge(Appendix 4) As well as inspection follow-up actions (Appendix 5). The management and preservation actions are selected in accordance with criteria contained in the *Summary of Preservation Criteria* table (below) and adapted to GCRC's specific bridge network.

	Table 3: Summary of Preservation Criteria	
Preservation Action	Bridge Selection Criteria	Expected Service Life
Replacement		
Total Replacement	NBI rating of 3 or less [1] [2]	70 years
	OR Cost of rehabilitation exceeds cost of replacement [1]	
	OR Bridge is scour critical with no counter-measures available [1]	
Rehabilitation		
Superstructure	NBI rating of 4 or less for the superstructure [1] [2]	40 years ^[1]
Replacement	OR Cost of superstructure and deck rehabilitation exceeds cost of	
	replacement [1]	
Deck Replacement	Use guidelines in MDOT's Bridge Deck Preservation Matrix [3] [4]	60+ years ^{[3] [4]}
Epoxy Coated Steel	NBI rating of 4 or less for the deck surface and deck bottom [1] [2]	
Black Steel	Deck bottom has more than 25% total area with deficiencies [1]	
	OR Replacement cost of deck is competitive with rehabilitation [1]	
Substructure	NBI rating of 4 or less for abutments, piers, or pier cap [1] [2]	40 years [1*]
Replacement	Has open vertical cracks, signs of differential settlement, or active	
(Full or Partial)	movement [1]	
	• Pontis rating of 3 or 5 for more than 30 percent of the substructure [1]	
	[5]	
	OR Bridge is scour critical with no counter-measures available	
Steel Beam Repair	More than 25% section loss in an area of the beam that affects load	40 years ^[1*]
	carrying capacity [1]	
	OR To correct impact damage that impairs beam strength [1]	
Prestressed Concrete	 More than 5% spalling at ends of prestressed I-beams [1] 	40 years ^[1*]
Beam Repair	OR Impact damage that impairs beam strength or exposes	
	prestressing strands [1]	
Substructure Concrete	• NBI rating of 5 or 4 for abutments or piers, and surface has less than	
Patching and Repair	30% area spalled and delaminated [1] [2]	
	• OR Pontis rating of 3 or 4 for the column or pile extension, pier wall,	
	and/or abutment wall and surface has between 2% and 30% area	
	with deficiencies [1] [5]	
	• OR In response to inspector's work recommendation for substructure	
	patching [1]	

	Table 3: Summary of Preservation Criteria	
Preservation Action	Bridge Selection Criteria	Expected Service Life
Abutment	NBI rating of 4 or less for the abutment [1] [2]	
Repair/Replacement	• OR Has open vertical cracks, signs of differential settlement, or active	
	movement	
Railing/Barrier	NBI rating greater than 5 for the deck [1] [2]	
Replacement	• NBI rating less than 5 for the railing with more than 30% total area	
	having deficiencies [1] [2]	
	OR Pontis rating is 4 for railing [1] [5]	
	OR Safety improvement is needed [1]	
Culvert	NBI rating of 4 or less for culvert or drainage outlet structure	
Repair/Replacement	OR Has open vertical cracks, signs of deformation, movement, or	
	differential settlement	
Preventive Maintenand	çe	1
Shallow Concrete	NBI rating is 5 or less for deck surface, and deck surface has more	12 years
Deck Overlay	than 15% area with deficiencies [1] [2]	
	NBI rating of 4 or 5 for deck bottom, and deck bottom has between	
	5% and 30% area with deficiencies [1] [2]	
	OR In response to inspector's work recommendation [1]	
Deep Concrete Deck	NBI rating of 5 or less for deck surface, and deck surface has more	25 years
Overlay	than 15% area with deficiencies [1] [2]	
	• NBI deck bottom rating is 5 or 6, and deck bottom has less than 10%	
	area with deficiencies [1] [2]	
	OR In response to inspector's work recommendation [1]	
HMA Overlay with	NBI rating of 5 or less for deck surface, and both deck surface and	
Waterproofing	bottom have between 15% and 30% area with deficiencies [1] [2]	
Membrane	• OR Bridge is in poor condition and will be replaced in the near future	
	and the most cost-effective fix is HMA overlay [1]	
HMA Overlay Cap	Note: All HMA caps should have membranes unless scheduled for	3 years
without Membrane	replacement within five years.	
	NBI rating of 3 or less for deck surface and deck bottom, and deck	
	surface and deck bottom have more than 30% area with deficiencies.	
	Temporary holdover to improve ride quality for a bridge in the five-	
Ormanata Darah	year plan for rehab/replacement. [1] [2]	F
Concrete Deck	NBI rating of 5, 6, or 7 for deck surface, and deck surface has	5 years
Patching	between 2% and 5% area with delamination and spalling [1] [2]	
Staal Baaring	OR In response to inspector's work recommendation [1]	
Steel Bearing	NBI rating of 5 or more for superstructure and deck, and NBI rating 4 or less for bearing [2]	
Repair/Replacement Deck Joint	or less for bearing [2] Always include when doing deep or shallow concrete overlays [1]	
	 Always include when doing deep or shallow concrete overlays [1] NBL rating of 4 or loss for joints [4] [2] 	
Replacement	NBI rating of 4 or less for joints [1] [2] OR laint leaking heavily [1]	
	 OR Joint leaking heavily [1] OR In response to inspector's work recommendation for replacement 	
	[1]	
Pin and Hanger	 NBI rating of 4 or less for superstructure for pins and hangers [1] [2] 	15 years
Replacement	 Pontis rating of 1, 2, or 3 for a frozen or deformed pin and hanger [1] 	io years
	$1 \rightarrow 1$ on a rading of 1, 2, or a tota nozen of deformed pill and hall $ 1 $	1

	Table 3: Summary of Preservation Criteria	
Preservation Action	Bridge Selection Criteria	Expected Service Life
	OR Presence of excessive section loss, severe pack rust, or out-of-	
	plane distortion [1]	
Zone Repainting	• NBI rating of 5 or 4 for paint condition, and paint has 3% to 15% total	10 years
	area failing [1] [2]	
	• OR During routine maintenance on beam ends or pins and hangers	
	[1]	
	• OR less than 15% of existing paint area has failed and remainder of	
	paint system is in good or fair condition [1]	
Complete Repainting	NBI rating of 3 or less for paint condition [1] [2]	
	OR Painted steel beams that have greater than 15% of the existing	
	paint area failing [1]	
Partial Repainting	See Zone or Spot Painting	
Channel	Removal of vegetation, debris, or sediment from channel and banks	
Improvements	to improve channel flow	
	OR in response to inspector's work recommendation	
Scour	• Pontis scour rating of 2 or 3 and is not scheduled for replacement [1]	
Countermeasures	[5]	
	OR NBI comments in abutment and pier ratings indicate presence of	
	scour holes [1] [2]	
Approach Repaving	Approach pavement relief joints should be included in all projects that	
	contain a significant amount of concrete roadway (in excess of 1000'	
	adjacent to the structure). The purpose is to alleviate the effects of	
	pavement growth that may cause distress to the structure. Signs of	
	pavement growth include:	
	 Abutment spalling under bearings [1] 	
	 Beam end contact [1] 	
	 Closed expansion joints and/or pin and hangers [1] 	
	• Damaged railing and deck fascia at joints [1]	
	• Cracking in deck at reference line (45 degree angle) [1]	
Guard Rail	Guard rail missing or damaged ^[2*]	
Repair/Replacement	OR Safety improvement is needed ^[2*]	
Scheduled Maintenan		
Superstructure	When salt contaminated dirt and debris collected on superstructure is	2 years
Washing	causing corrosion or deterioration by trapping moisture [1]	
	• OR Expansion or construction joints are to be replaced and the steel	
	is not to be repainted [1]	
	OR Prior to a detailed replacement [1]	
Drainaga System	OR In response to inspector's work recommendation [1]	2 1/2 2 72
Drainage System	When drainage system is clogged with debris [1] OP Drainage elements are broken deteriorated or demaged [1]	2 years
Clean-Out/Repair	OR Drainage elements are broken, deteriorated, or damaged [1] OR NRL rating commonts for drainage system indicate pood for	
	OR NBI rating comments for drainage system indicate need for cleaning or repair [1] [2]	
Spot Repainting	 cleaning or repair [1] [2] For zinc-based paint systems only. Do not spot paint with lead-based 	5 years
Spot Repainting		5 years
	 paints. Less than 5% of paint area has failed in isolated areas [1] 	
	OR In response to inspector's work recommendation [1]	

	Table 3: Summary of Preservation Criteria	
Preservation Action	Bridge Selection Criteria	Expected Service Life
Slope Paving Repair	NBI rating is 5 or less for slope protection [1] [2]	
	OR Slope is degraded or sloughed	
	OR Slope paving has significant areas of distress, failure, or has	
	settled [1]	
Riprap Installation	• To protect surface when erosion threatens the stability of side slopes	
	of channel banks	
Vegetation Control	When vegetation traps moisture on structural elements [1]	1 year
	OR Vegetation is growing from joints or cracks [1]	
	OR In response to inspector's work recommendation for brush cut [1]	
Debris Removal	• When vegetation, debris, or sediment accumulates on the structure or	1 year
	in the channel	
	OR In response to inspectors work recommendation	
Deck Joint Repair	Do not repair compression joint seals, assembly joint seals, steel	
	armor expansions joints, and block out expansion joints; these should	
	always be replaced. [1]	
	NBI rating is 5 for joint [1] [2]	
	OR In response to inspector's work recommendation for repair [1]	
Concrete Sealing	Top surface of pier or abutments are below deck joints and, when	
	contaminated with salt, salt can collect on the surface [1]	
	• OR Surface of the concrete has heavy salt exposure. Horizontal	
	surfaces of substructure elements are directly below expansion joints	
Concrete Crack	Concrete is in good or fair condition, and cracks extend to the depth of the start print fragment [4]	5 years
Sealing	of the steel reinforcement [1]	
	• <i>OR</i> NBI rating of 5, 6, or 7 for deck surface, and deck surface has	
	 between 2% and 5% area with deficiencies [1] [2] OR Unsealed cracks exist that are narrow and/or less than 1/8" wide 	
	and spaced more than 8' apart [1]	
	 OR In response to inspector's work recommendation [1] 	
Minor Concrete	 Repair minor delaminations and spalling that cover less than 30% of 	
Patching	the concrete substructure [1]	
ratorning	 OR NBI rating of 5 or 4 for abutments or piers, and comments 	
	indicate that their surface has less than 30% spalling or delamination	
	 OR Pontis rating of 3 or 4 for the column or pile extension, pier wall 	
	and/or abutment wall, and surface has between 2% and 30% area	
	with deficiencies [1] [5]	
	 OR In response to inspector's work recommendation [1] 	
HMA Surface	HMA surface is in poor condition	
Repair/Replacement	OR In response to inspector's work recommendation	
Seal HMA	HMA surface is in good or fair condition, and cracks extend to the	
Cracks/Joints	surface of the underlying slab or sub course	
	 OR In response to inspector's work recommendation 	
Timber Repair	NBI rating of 4 or less for substructure for timber members	
1	 OR To repair extensive rot, checking, or insect infestation 	

Table 3: Summary of Preservation Criteria					
Preservation Action	Bridge Selection Criteria	Expected Service Life			
Miscellaneous Repair	 Uncategorized repairs in response to inspector's work recommendation 				
	This table was produced by TransSystems and includes information from the following sources: [1] MDOT, <i>Project Scoping Manual</i> , MDOT, 2019.				
[2] MDOT, MDOT NBI Rating Guidelines, MDOT, 2017.					
	[3] MDOT, Bridge Deck Preservation Matrix - Decks with Uncoated "Black" Rebar, MDOT, 2017.				
	[4] MDOT, Bridge Deck Preservation Matrix - Decks with Epoxy Coated Rebar, 2017.				
[5] MDOT, Pontis Bridge Inspection Manual, MDOT, 2009.					
	* From source with interpretation added.				

In terms of management and preservation actions, GCRC's asset management program uses a "mix of fixes" strategy that is made up of replacement and preventive maintenance.

Replacement involves substantial changes to the existing structure, such as bridge deck replacement, superstructure replacement, or complete structure replacement, and is intended to improve critical or closed bridges to a good condition rating.

Rehabilitation is undertaken to extend the service life of existing bridges. The work will restore deficient bridges to a condition of structural or functional adequacy, and may include upgrading geometric features. Rehabilitation actions are intended to improve the poor or fair condition bridges to fair or good condition.

Preventive maintenance work will improve and extend the service life of fair bridges, and will be performed with the understanding that future rehabilitation or replacement projects will contain appropriate safety and geometric enhancements. Preventive maintenance projects are directed at limited bridge elements that are rated in fair condition with the intent of improving these elements to a good rating. Most preventive maintenance projects will be one-time actions in response to a condition state need. Routine preventive work will be performed by the agency's inhouse maintenance crews while larger, more complex work will be contracted.

GCRC's **scheduled maintenance** program is an integral part of the preservation plan, and is intended to extend the service life of fair and good structures by preserving the bridges in their current condition for a longer period of time. Scheduled maintenance is proactive and not necessarily condition driven. In-house maintenance crews will perform much of this work.

Certain of the severely degraded and structurally deficient bridges require replacement or major rehabilitation. Several of the remaining bridges require one-time preventive maintenance actions to repair defects and restore the structure to a higher condition rating. Most bridges are included in a scheduled maintenance plan with appropriate maintenance actions programmed for groups of bridges of similar material and type, bundled by location.

The replacement, rehabilitation, and preventive maintenance projects are generally eligible for funding under the local bridge program, and any requests for funding will be submitted with Gogebic County Road Commission's annual applications.

To achieve its goals, a primary objective of GCRC's asset management program is improvement of one bridges rated poor (4 or lower) to a rating of fair (5) or higher within a three-year time period through management and/or preservation activities. The primary work activities that will be used to meet this improvement objective include replacement. The work has been prioritized by considering each individual bridge's needs, its importance, the present costs of improvements, and the impact of deferral (i.e., cost increase due to increased degradation). Additionally, GCRC's asset management program incorporates preservation of bridges currently rated fair (5) or higher in their current condition in order to extend their useful service life. The primary work activities used to meet this preservation objective include preventive maintenance. A bridge-by-bridge preservation—or maintenance—plan is presented in the Appendix 4.

Programmed/Funded Projects

To achieve its goals, GCRC plans to spend 50,000 - 150,000 per year on preventive maintenance of bridges from our own MTF funds. GCRC plans to replace 0 bridges at a cost of \$. By performing the aforementioned preventive maintenance and replacement of bridge structures, GCRC will not meet its overall bridge network condition goals.

GCRC computes the estimated cost of each typical management and/or preservation action using unit prices in the latest *Bridge Repair Cost Estimate* spreadsheet contained in MDOT's *Local Bridge Program Call for Projects*. The cost of items of varying complexity, such as maintenance of traffic, staged construction, scour counter-measures, and so forth, are computed on a bridge-by-bridge basis. The cost estimates are reviewed and updated annually. A summary of the programmed/funded projects and investments can be found in Table 4, the Cost Projection table, below.

Planned Projects

GCRC identifies additional priority projects that remain unfunded. These are identified according to high, medium, and low priority in Table 4.

Strategy	2021	2022	2023	2024	2025	GAP
New						
Subtotal	\$0	\$0	\$0	\$0	\$0	\$0
Replacem	ient					
3018	\$50,000					
2991					\$708,000	
Subtotal	\$50,000	\$0	\$0	\$0	\$708,000	\$0

Table 4: Cost Projection Table

Rehabilita	ation					
Subtotal	\$0	\$0	\$0	\$0	\$0	\$0
Scheduled Maintenance						
Subtotal	\$0	\$0	\$0	\$0	\$0	\$0
Preventive Maintenance						
Subtotal	\$0	\$0	\$0	\$0	\$0	\$0
Other						
Subtotal	\$0	\$0	\$0	\$0	\$0	\$0

Gap Analysis

When GCRC compares its funding and its programmed/funded projects with all of its prioritized projects as shown in Table 4, GCRC believes it should be able to achieve some of its asset management goals for the period of this plan. For projects that it is unable to complete, GCRC will continue to monitor those bridge assets and take any necessary steps within its budget to prevent or mitigate a condition decline or a need to post or close the structure.

If additional funding sources are secured, GCRC will be able to exceed our bridge asset management goals. Such as any bridge replacements from a state funded Local Bridge Program. Which is currently in the planning phase.

2. FINANCIAL RESOURCES

Anticipated Revenues

GCRC has programmed projects and/or has been granted a county appropriation of monies for bridge preservation for the purpose(s) of preventive maintenance for the following bridge(s): 2977, 2982, 3014, and 3015. This funding is intended for use in the following funding year(s): 2021 and 2022.

GCRC applied for a county appropriation of monies for bridge preservation in the current and/or previous year(s) for the purpose(s) of replacement, rehabilitation, preventive maintenance, and/or scheduled maintenance for identified and selected bridges. This funding would be intended for use in the current and/or subsequent year(s)

GCRC plans to prepare and submit applications for MDOT local-aid funding for the purpose(s) of replacement for the following bridge(s): 2991, 3000, and 3032. This funding would be intended for use in the following funding year(s): 2025. It is anticipated that only one of these bridges will be funded, due to the competitive nature of the MDOT Local Bridge Program.

Any projects submitted to the local aid program that are not selected for funding will be added to the agency's program, if funding allows.

Anticipated Expenses

Scheduled maintenance activities and minor repairs that are not affiliated with any applications, grants, or other funded projects will be performed by the agency's in-house maintenance forces and funded through the agency's annual operating budget.

3. RISK MANAGEMENT

GCRC recognizes that the potential risks associated with bridges generally fall into several categories:

- Personal injury and property damage resulting from a bridge collapse or partial failure;
- Loss of access to a region or individual properties resulting from bridge closures, restricted load postings, or extended outages for rehabilitation and repair activities; and
- Delays, congestion, and inconvenience due to serviceability issues, such as poor quality riding surface, loose expansion joints, or missing expansion joints.

GCRC addresses these risks by implementing regular bridge inspections and a preservation strategy consisting of preventive maintenance.

GCRC administers the biennial inspection of its bridges in accordance with NBIS and MDOT requirements. The inspection reports document the condition of GCRC's bridges and evaluates them in order to identify new defects and monitor advancing deterioration. The summary inspection report in Appendix 1 identifies items needing follow-up, special inspection actions, and recommended bridge-by-bridge maintenance activities.

Bridges that are considered "scour critical" pose a risk to GCRC's road and bridge network. Scour is the depletion of sediment from around the foundation elements of a bridge commonly caused by fast-moving water. According to MDOT's *Michigan Structure Inventory and Appraisal Coding Guide*, a scour critical bridge is one that has unstable abutment(s) and/or pier(s) due to observed or potential (based on an evaluation study) scour. Bridges receiving a scour rating of 3 or less are considered scour critical. GCRC has scour critical bridges, which are listed in Table 5.

	Ň	Scour Critical Bridges
Bridge Structure Number Rating		Description
2976	3	Old County Road over Black River
2979	3	Van Buskirk Road over Montreal River
2980	3	Lake Road over Spring Creek
2981	3	Lake Road over Mud Creek
2983	3	Lake Road over Montreal River
2987	3	Chaney Lake Road over Little Black River
2991	3	Ormes Langford Road over Tenderfoot Creek
2998	3	Copps Mine Road over Presque Isle River
3000	3	North Thayer Road over Cisco Br. Ontonagon River
3005	3	Mosinee Grade over Black River
3007	3	Ketola Grade Road over Black River
3014	3	Hedberg Road over Black River
3015	3	North Moore Road over Black River
3018	3	Mazanec Road over East Br. Presque Isle River
3019	3	Old US-2 over Tenderfoot Creek
3020	3	Old US-2 over Grosbeck Creek
3021	3	Wittanen Road over Jackson Creek
3022	3	Morgan Mine Road over Jackson Creek
3024	3	Planter Road over Jackson Creek
3025	3	Indianhead Valley over Jackson Creek
3027	3	Miller Road over Cisco Br. Ontonagon River
3028	3	Old US-2 over Cisco Br. Ontonagon River
3029	3	Fire Tower Road over Middle Br. Ontonagon River
3030	3	Old US-2 over Middle Br. Ontonagon River
3034	3	Crozer Street over Middle Br. Ontonagon River

Table 5: Bridges that are Considered Scour Critical

In 2021, GCRC crews installed scour protection at 3014 and 3015.

GCRC has posted or closed bridges that are critical to accessing entire areas or individual properties within its jurisdiction. These bridges are listed in Table 6.

Posted/Closed Bridges that are Critical Links				
Bridge Structure Number	P/K	Comments		
2991	Р	Ormes Langford Lake Rd over Tenderfoot Creek. Primary Road		
2996	Р	Sucker Lake Rd over Two Mile Creek. Primary Road		
3005	Р	Mosinee Grade over Black River. Primary Road		
3021	Р	Wittanen Road over Jackson Creek. Local Road: dead end w/full time residents beyond bridge.		
3028	Р	Old US-2 over Cisco Br. Ontanagon River. Primary Road		

Table 6: Posted or Close Bridges that are Critical Links

The preservation strategy identifies actions in the operations and maintenance plan that are preventive or are responsive to specific bridge conditions. The actions are prioritized to correct critical structural safety and traffic issues first, and then to address other needs based on the operational importance of each bridge and the long-term preservation of the network. The inspection results serve as a basis for modifying and updating the operations and maintenance plan annually.

Appendix 1

Gogebic County Road Commission 2020 Bridge Inspection Report Summary of Additional Inspection Recommendations

- 2983 Lake Road over Montreal River: Underwater inspection, every 60 months.
- 2976 Old County Road over Black River: 12 month inspection frequency.
- 2998 Copps Mine Road over Presque Isle River: 12 month inspection frequency.
- 3005 Mosinee Grade Road over Black River: 12 month inspection frequency.
- 3011 Vanderhagen Road over Welch Creek: 12 month inspection frequency.
- 3013 Vanderhagen Road over Welch Creek: 12 month inspection frequency.
- 3018 Mazanec Road over Presque Isle River: 12 month inspection frequency.
- 3020 Old US-2 over Grosbeck Creek: Vanderhagen Road over Welch Creek: 12 month inspection frequency.
- 3027 Miller Road over Cisco Branch of Ontonagon River: 12 month inspection frequency.
- 3028 Old US-2 over Cisco Branch of Ontonagon River: 12 month inspection frequency.
- 3030 Old US-2 over Middle Branch of Ontonagon River: 12 month inspection frequency.
- 3034 Crozer Street over Middle Branch of Ontonagon River: 12 month inspection frequency.

Appendix 2

Gogebic County Road Commission 2020 Bridge Inspection Report Executive Summary

General Recommendations

- Remove brush from around guardrail
- Repair guardrail
- Stabilize slopes
- Replace HMA overlay
- Replace expansion joint
- Seal bridge deck
- Paint beams
- Schedule bridge for replacement

The following recommendations are from Ayers Associates inspections of all of our bridges in 2020:

A.RES

	-	2020	2020 Recommendations for Gogebic County
BRIDGE ID			MAINTENANCE
	PRIORITY	RECOMMENDATION TYPE	DESCRIPTION
	Σ	Approach Repair	Wedge sidewalk approach in the NW and NE quadrants.
CTD 2075	Σ	Brush Cut	Remove brush from around wingwalls and under bridge.
C167 V	-	Railing Repair	Repair railing damage in NE and SW quadrant.
	Σ	Joint Repair	Seal end of deck joint.
	Σ	Other	Repair approach guardrail end in NW quad.
	PRIORITY	RECOMMENDATION TYPE	DESCRIPTION
	т	Detailed Insp.	Consider detailed inspection, due to height, would like closer look at deterioration.
	Σ	Approach Repair	Fix pavement
	Σ	Brush Cut	Clear brush and trees from along both fascias.
9700 GT9	Σ	Slope Repair	Stabilize slopes in front of the abutments.
0/67 V	т	Deck Patching	Sound and chip loose delaminated concrete from bottom of deck and repair
	п	Super Repl.	Replace the concrete thru girder and deck.
	т	Bridge Repl.	Schedule bridge for replacement.
	т	Other	Add advance load posting signs.
	W	Other	Clean dirt off of deck, remove tree from west pier.
	PRIORITY	RECOMMENDATION TYPE	DESCRIPTION
	Σ	Scour Repair	Add riprap in front of the west abutment.
	×	Approach Repair	Mill and wedge approaches.
	Σ	Slope Repair	Stabilize approach side stope in NW and NE quadrants.
STR 2977	т	Remove Debris	Remove debris accumulation at the upstream nose of the pier.
	Σ	Railing Repair	Add approach G.R.
	т	Joint Repair	Replace expansion joint.
	т	Other	Seal deck end joints. Clean sediment and debris off deck. Add object markers in the NW and SE guadrants.

A-RES

		2020	2020 Recommendations for Gogebic County
BRIDGE ID			MAINTENANCE
	PRIORITY	RECOMMENDATION TYPE	DESCRIPTION
	L	Brush Cut	Clear vegetation from guardrail in the SE and SW quadrants.
STR 2978	Ð	Railing Repair	Repair damaged rail in NW and SE quadrants.
	×	Other	Add object markers at bridge in NE, SW, and SE quadrants. Replace deteriorated object marker in NW quadrant and move to end of bridge.
	PRIORITY	RECOMMENDATION TYPE	DESCRIPTION
0200 020	_	Approach Repair	Mill and replace HMA approaches.
LK 23/3	_	Brush Cut	Cut brush.
	Σ	HMA Overlay	Mill and replace HMA wearing surface.
	PRIORITY	RECOMMENDATION TYPE	DESCRIPTION
	_	Scour Repair	Add riprap in front of both abutments.
	_	Brush Cut	Trim vegetation growth from around bridge railing.
STR 2980	_	Substr Repair	Repair cracks in abutment walls.
	×	Other	Add object markers at bridge.
	PRIORITY	RECOMMENDATION TYPE	DESCRIPTION
STR 2981	×	Full Paint	Paint beams and rail.
and the second second	Σ	Other	Add object markers in the NE and SW quadrants.
	PRIORITY	RECOMMENDATION TYPE	DESCRIPTION
C000 013	т	Approach Repair	Fill the undermining of the concrete approach pavement in the NW, SW, and SE quadrants.
7067 V	т	Slope Repair	Complete repairs to approach side slopes to prevent further undermining of concrete approach pavement.
	×	Other	Add object markers at bridge.
	PRIORITY	RECOMMENDATION TYPE	DESCRIPTION
STR 2983	_	Joint Repair	Clean expansion joint.
	W	Zone Paint	Paint beam ends.

		2020	2020 Recommendations for Gogebic County
BRIDGE ID			MAINTENANCE
	PRIORITY	RECOMMENDATION TYPE	DESCRIPTION
	L	Channel Repair	Remove beaver dam upstream of bridge.
STR 2984		Brush Cut	Remove brush at wingwalls.
	п	HMA Overlay	Mill off overlay, replace waterproof membrane and repave.
	Ψ	Other	Add object markers at bridge.
	PRIORITY	RECOMMENDATION TYPE	DESCRIPTION
	-	Brush Cut	Trim vegetation along approach guardrails in all quadrants.
STR 2985	_	Railing Repair	Replace damaged rail in NE quadrant and replace random loose blocks.
	Σ	HMA Overlay	Replace overlay and waterproof membrane.
	Σ	Other	Add object markers at bridge.
	PRIORITY	RECOMMENDATION TYPE	DESCRIPTION
STR 2986	I	HMA Overlay	Mill and replace membrane and overlay.
	Σ	Other	Add object markers at bridge. Bepair damaged approach guardrail in NW quadrant.
	VTIOCIOO	DECOMMENDATION TVDE	DESCRIPTION
	-	Brush Cut	Removed vegetation overgrowth along approach guardrails.
STR 2987	2	Remove Debris	Remove debris and vegetation off of the edge of bridge deck and clear deck drains.
	Σ	Full Paint	Paint steel beams throughout.
	Σ	Other	Repair broken utility conduit.Add missing object markers in the NE and SW quads.
	PRIORITY	RECOMMENDATION TYPE	DESCRIPTION
STR 2988	I	Remove Debris	Remove debris from upstream end.
	Σ	Other	Add object markers delineating culvert location.
	PRIORITY	RECOMMENDATION TYPE	DESCRIPTION
STR 2989	Σ	Other	Clean out channel.
	2	Other	Add object markers delineating culvert location.

A-RES

		2020	2020 Recommendations for Gogebic County
BRIDGE ID			MAINTENANCE
	PRIORITY	RECOMMENDATION TYPE	DESCRIPTION
0000 GTD	Σ	Brush Cut	Remove tree from under bridge in span 2.
0667 VIC	т	Joint Repair	Clean sediment out of expansion joint.
	Ψ	Other	Add object markers at bridge.
	PRIORITY	RECOMMENDATION TYPE	DESCRIPTION
	Γ	Approach Repair	Fill potholes.
	т	Railing Repair	Replace rail.
STP 2001	т	Deck Patching	Patch spalls.
	L	Super Repl.	Replace superstructure.
	-	Bridge Repl.	Replace bridge.
	Σ	Other	Clean dirt off of deck. Replace the object marker in the SE and NW quads.
COOC 010	PRIORITY	RECOMMENDATION TYPE	DESCRIPTION
7667 110			None
	PRIORITY	RECOMMENDATION TYPE	DESCRIPTION
STR 2993	н	Joint Repair	Clean out sediment from expansion device.
	ω	Other	Add object markers at the bridge.
2-11- C	PRIORITY	RECOMMENDATION TYPE	DESCRIPTION
STR 2994	т	Other	Attach the EAT to the approach guardrail post in the NE and SW quadrant and replace the broken EAT post in the NW quadrant.
	L	Other	Add object markers delineating location of culvert.
	Σ	Other	Patch spalled areas in the box culvert.
	PRIORITY	RECOMMENDATION TYPE	DESCRIPTION
STR 2995	-	Brush Cut	Remove the vegetation/brush from along the approach guardrail.
	_	Other	Add object markers delineating location of culvert.

		2020	2020 Recommendations for Gogebic County
BRIDGE ID			MAINTENANCE
	PRIORITY	RECOMMENDATION TYPE	DESCRIPTION
	н	Railing Repair	Add approach GR.
STR 2996	т	Other	Advance load posting signs in both approaches. Replace deteriorated object markers in the NE and SW quadrants. Add object markers in the NW and SE quadrants.
	PRIORITY	RECOMMENDATION TYPE	DESCRIPTION
7000 GT3	_	Brush Cut	Remove vegetation around approach guardrail and EAT.
1667 110	Σ	Joint Repair	Clean sediment out of expansion joints.
	Σ	Other	Add object markers at bridge.
	PRIORITY	RECOMMENDATION TYPE	DESCRIPTION
	т	Slope Repair	Repair slope erosion.
0000 010	т	Deck Patching	Replace timber deck.
0667 VI	т	Bridge Replacement	Replace structure.
	н	Other	Add barricades or guardrail with bridge closed sign to prevent travel across bridge.
	т	Other	Remove advanced warning weight limit signage in north approach.
	PRIORITY	RECOMMENDATION TYPE	DESCRIPTION
STR 2999	Σ	Joint Repair	Clean out sediment from expansion joint.
	Σ	Other	Add object markers at bridge.
	PRIORITY	RECOMMENDATION TVPF	DESCRIPTION
	Т	Approach Repair	Repair the erosion hole in the asphalt approach shoulder in the SW quadrant.
	T	Railing Repair	Replace rail.
STR 3000	Σ	Deck Patching	Patch spalls on south facia
	Σ	Substr Repair	Brace wingwalls.
	M	Other	Replace missing narrow bridge markers. Add object markers

		2020	2020 Recommendations for Gogebic County
BRIDGE ID			MAINTENANCE
	PRIORITY	RECOMMENDATION TYPE	DESCRIPTION
	Σ	Approach Repair	Add additional gravel to the west approach.
6TD 2004	Σ	Railing Repair	Add approach GR
	L	Full Paint	Paint beams and pier cap
	Σ	Substr Repair	Consider repairing the east abutment and wingwalls.
	н	Other	Consider replacing all timber piles. Clean dirt off deck to help preserve timber.
	PRIORITY	RECOMMENDATION TYPE	DESCRIPTION
	Σ	Approach Repair	Clean dirt from approaches, east and west side.
	Σ	Slope Repair	Replace washed out riprap SE quad.
	L	Railing Repair	Replace traffic damaged rail.
STR 3002	Σ	Joint Repair	Clean and seal the joints at the end of deck.
	Σ	HMA Overlay	Replace HMA overlay and waterproofing membrane.
	Σ	Super Repair	Patch PT hole grout.
	Σ	Other	Add object markers at bridge. Remove vegetation overgrowth from approach guardrail.
1 1 1 1 1 1 1 1 1 1 1 1 1 1 1 1 1 1 1	PRIORITY	RECOMMENDATION TYPE	DESCRIPTION
COOC 010	г	Brush Cut	Trim brush and tress from along east fascia and around wingwalls.
21K 3003	Σ	HMA Overlay	Replace HMA overlay.
	Σ	Other	Add object markers at bridge.
	PRIORITY	RECOMMENDATION TYPE	DESCRIPTION
STR 3004	L	Substr Repair	Replace steel plate back walls between beams at west abutment.
	2	Other	Place riprap under bridge to protect west abutment and repair NW quad.

		2020	2020 Recommendations for Gogebic County
BRIDGE ID			MAINTENANCE
	PRIORITY	RECOMMENDATION TYPE	DESCRIPTION
	Ļ	Approach Repair	Grade approaches.
	Σ	Brush Cut	Trim brush in NW and SE quadrants.
STR 3005	т	Deck Patching	Clean dirt off deck.
	Σ	Full Paint	Repaint stringers.
	Σ	Other	Add object markers in the NW and SE quadrants.
	н	Other	Update advance load posting sign in east approach to match west approach advance posting.
	PRIORITY	RECOMMENDATION TYPE	DESCRIPTION
STR 3006	Ψ	Scour Repair	Add riprap at the up and downstream ends of the culvert.
	Σ	Other	Add object markers in the SE and NW quadrants.
	PRIORITY	RECOMMENDATION TYPE	DESCRIPTION
2000 01	т	Deck Patching	Clean dirt and gravel off deck.
1000 110	Σ	Zone Paint	Paint beams.
	W	Other	Add object markers at bridge.
	PRIORITY	RECOMMENDATION TYPE	DESCRIPTION
	Σ	Approach Repair	Mill and replace asphalt approach.
STR 3008	Μ	Brush Cut	Remove vegetation from around bearings and along fascia of bridge at north abutment. Clear vegetation from around approach guardrails.
	I	HMA Overlay	Mill and replace overlay and waterproof membrane.
	Σ	Other	Add object markers at bridge.
	PRIORITY	RECOMMENDATION TYPE	DESCRIPTION
	L	Approach Repair	Mill and replace HMA approaches.
STR 3009	L	Brush Cut	Trim vegetation around north approach guardrails.
	Σ	HMA Overlay	Mill and replace HMA overlay and waterproof membrane.
	2	Other	Add object markers at the bridge.

	-	2020	2020 Recommendations for Gogebic County
BRIDGE ID			MAINTENANCE
	PRIORITY	RECOMMENDATION TYPE	DESCRIPTION
CTD 2010	Σ	Brush Cut	Trim vegetation around approach guardrail.
	L	Railing Repair	Repair random rotten approach guardrail posts in NE quadrant.
	Ţ	Other	Move object markers at east approach to the end of bridge.
	PRIORITY	RECOMMENDATION TYPE	DESCRIPTION
	W	Scour Repair	Add riprap at the ends of the culverts
STR 3011	I	Slope Repair	Add guardrail to protect the steep drop off along edge of shoulder, or culvert end treatment so the foreslope can be flattened out.
	Г	Culvert Replacment	Consider culvert replacement.
	н	Other	Add object markers to delineate culvert location.
	PRIORITY	RECOMMENDATION TYPE	DESCRIPTION
STR 3012	т	Slope Repair	Add guardrail to protect the steep drop off along edge of shoulder, or culvert end treatment so the foreslope can be flattened out.
	-	Culvert Replacment	Replace 2 smaller culverts.
	н	Other	Add object markers to delineate culvert location.
	PRIORITY	RECOMMENDATION TYPE	DESCRIPTION
	н	Channel Repair	Remove debris at the upstream end of culvert.
STR 3013	т	Slope Repair	Add guardrail to protect the steep drop off along edge of shoulder, or culvert end treatment so the foreslope can be flattened out.
	Μ	Culvert Replacment	Repair inverts or replace culverts.
	н	Other	Add object markers to delineate culvert location.
	PRIORITY	RECOMMENDATION TYPE	DESCRIPTION
	Т	Approach Repair	Clean and seal end of deck joints.
STR 3014	_	Railing Repair	Repair damaged rail and broken rail posts in SE and SW quadrants.
	W	HMA Overlay	Replace deck HMA overlay and waterproof membrane.
	W	Other	Add object markers at bridge.

		2020	2020 Recommendations for Gogepic County
BRIDGE ID			MAINTENANCE
	PRIORITY	RECOMMENDATION TYPE	DESCRIPTION
	Σ	Railing Repair	Replace damaged approach rail. Replace approach guardrail post at the end in the SW quadrant.
STR 3015	W	Joint Repair	Clean and seal the end of deck joints.
	Μ	HMA Overlay	Replace HMA overlay and waterproof membrane.
	M	Other	Add object markers at bridge.
	PRIORITY	RECOMMENDATION TYPE	DESCRIPTION
CTD 2016	M	Brush Cut	Remove vegetation overgrowth along guardrails.
	Ψ	Other	Repair approach guardrail in the NW quad.
	I	Other	Add object markers to delineate culvert location.

		2020	
BRIDGE ID			MAINTENANCE
	PRIORITY	RECOMMENDATION TYPE	DESCRIPTION
STR 3017	L	Approach Repair	Seal cracks.
	Σ	Joint Repair	Clean sediment out of expansion joint.
	Σ	Other	Add object markers at bridge.
	PRIORITY	RECOMMENDATION TYPE	DESCRIPTION
		Approach Repair	Fill in potholes N & S approach
	т	Railing Repair	Replace missing railing on west side and replace the railing attached to rotten timber deck boards.
STR 3018	L	Full Paint	Repaint beams
	т	Deck Replace	CRITICAL - Remove and replace the timber decking.
	Г	Bridge Repl.	Plan for bridge replacement.
	т	Other	Replace object markers in the north approach. Add advanced load posting sign in south approach.
	PRIORITY	RECOMMENDATION TYPE	DESCRIPTION
	т	Approach Repair	Fill in sink hole/undermining in the SW and SE quadrants. Mill and repave the HMA approaches and seal end of deck joint.
	Σ	Railing Repair	Patch spalled conc.
STR 3019	Σ	Full Paint	Paint beams.
	Σ	Super Repl.	Replace deck.
	-	Bridge Repl.	Plan for bridge replacement.
	т	Other	Replace the damaged end section of the NE approach guardrail. Trim vegetation from around approach guardrails and at the wingwalls.
	PRIORITY	RECOMMENDATION TYPE	DESCRIPTION
	I	Approach Repair	Seal cracks and mill and pave the approaches.
	Σ	Shallow Overlay	Mill and repave the HMA protective surface.
2115 3020	Σ	Substr Repair	Monitor west abutment for settlement and wingwalls for tilting.
	_	Bridge Repl.	Plan for bridge replacement.
		Other	Add object markers in all quadrants.

35

		2020	2020 Recommendations for Gogebic County
BRIDGE ID			MAINTENANCE
	PRIORITY	RECOMMENDATION TYPE	DESCRIPTION
	т	Channel Repair	Remove beaver dam at the upstream fascia.
CTD 2024	Σ	Approach Repair	Wedge approach and fix potholes.
1700 1	н	Deck Patching	Clean gravel from deck
	W	Full Paint	Repaint beams
A DATE	Σ	Other	Replace damaged object markers.
	PRIORITY	RECOMMENDATION TYPE	DESCRIPTION
	Σ	Brush Cut	Trim vegetation and brush from around object markers in NW, SE, and NE quadrants.
	т	Deck Patching	Clean dirt and gravel off deck.
STR 3022	Σ	Full Paint	Paint beams.
	M	Substr Repair	Fill undermining of the west abutment.
	т	Other	Replace missing object marker sign in SW quad. Replace damaged and deteriorated object markers in NW, SE, NE quadrants.
	PRIORITY	RECOMMENDATION TYPE	DESCRIPTION
STR 3023	_	Brush Cut	Clear brush overgrowth in SE quad.
	Σ	Other	Add object markers at bridge.
	PRIORITY	RECOMMENDATION TYPE	DESCRIPTION
	т	Deck Patching	Clean deck patch spalls.
STR 3024	Σ	Full Paint	Paint steel.
	т	Super Repair	Replace missing bolt at floor beam and girder connection on the south end of floor beam 4W.
	H	Substr Repair	Patch abutments.
	PRIORITY	RECOMMENDATION TYPE	DESCRIPTION
STD 3035	Σ	Slope Repair	Fix erosion of approach slopes in the NE and NW quadrants.
	Σ	Full Paint	Paint Steel Beams.
	M	Other	Add object markers in the NE and SW quads.

		2020	2020 Recommendations for Gogebic County
BRIDGE ID			MAINTENANCE
	PRIORITY	RECOMMENDATION TYPE	DESCRIPTION
	Σ	Brush Cut	Clear brush from along bridge fascia.
2006 013	Σ	Railing Repair	Repair approach NW terminal.
070C VIC	т	Joint Repair	Clean out and seal joints at reference lines to stop leakage to deck at north abutment.
	Ĺ	Super Repair	Repair PT ducts
	Σ	Other	Add object markers at bridge.
	PRIORITY	RECOMMENDATION TYPE	DESCRIPTION
	т	Railing Repair	Add bridge and approach guardrail.
	Σ	Deck Patching	Clean deck and patch spalls.
STR 3027	г	Full Paint	Paint structure.
	т	Substr Repair	Monitor displacement of abutment walls and wingwalls.
	Σ	Bridge Repl.	Replace structure.
	т	Other	Clean dirt off of bottom chord and from around bearings. Replace missing object marker in NE quad.
	PRIORITY	RECOMMENDATION TYPE	DESCRIPTION
	т	Approach Repair	Repair cracks and large settlement/undermining/voids under the wingwalls.
	т	Railing Repair	Replace rail
0000 110	н	Zone Paint	Paint beam ends.
S1K 3028	Σ	Full Paint	Paint beams
	Σ	Bridge Repl.	Plan for bridge replacement.
	т	Other	Remove dirt from gutter. Place object markers at the structure in all 4 quadrants. advanced load posting signs to the west and east approaches.

		2020	2020 Recommendations for Gogebic County
BRIDGE ID			MAINTENANCE
	PRIORITY	RECOMMENDATION TYPE	DESCRIPTION
	M	Approach Repair	Fill potholes and raise approach to match bridge deck.
	Μ	Brush Cut	Trim vegetation and brush from all bridge quadrants.
STD 2020	Γ	Railing Repair	Add approach rail.
		Full Paint	Paint beams
	M	Substr Repair	Repair timber abutment backwall that is deflecting and deteriorating.
	W	Bridge Repl.	Replace
	W	Other	Remove sediment and vegetation off of timber deck.
	PRIORITY	RECOMMENDATION TYPE	DESCRIPTION
	н	Approach Repair	Mill and pave approaches. Seal end of deck joint.
STR 3030	W	Deck Patching	Repair spalled concrete.
	Ψ	Super Repair	Repair spalled concrete.
	W	Other	Add object markers at the bridge.

	-	2020	2020 Recommendations for Gogebic County
BRIDGE ID			MAINTENANCE
	PRIORITY	RECOMMENDATION TYPE	DESCRIPTION
	M	Approach Repair	Wedge HMA at bridge seat
	J	Railing Repair	Replace NW lower rail bullnose
STR 3031	Σ	Deep Overlay	Replace HMA overlay and waterproof membrane.
	Σ	Shallow Overlay	Replace HMA overlay and waterproof membrane.
	Σ	Other	Clean dirt off of abutments near bearings. Add object markers at bridge.
	PRIORITY	RECOMMENDATION TYPE	DESCRIPTION
	Þ	Approach Repair	Mill and wedge the north approach.
0000 110	I	Slope Repair	Repair the erosion in the SE approach slope.
51K 303Z	Σ	Railing Repair	Replace the bridge rail in the SE quadrant.
	т	Deck Patching	Replace timber deck wearing surface.
	Σ	Bridge Repl.	Plan for bridge replacement.
	PRIORITY	RECOMMENDATION TYPE	DESCRIPTION
	Σ	Brush Cut	Remove vegetation from around the approach guardrail.
STR 3033	Σ	Railing Repair	Repair damaged approach guardrail and rail post.
	Ļ	Sustr Repair	Patch spalls.
	-	Other	Add object markers delineating location of culvert.
	PRIORITY	RECOMMENDATION TYPE	DESCRIPTION
	I	Scour Repair	Place riprap in front of both abutments.
STR 3034	т	Deck Patching	Patch spalls on underside of deck
	т	Bridge Repl.	Plan for bridge replacement.
	т	Other	Replace the object markers in the NE, NW, and SE quadrant. Replace narrow bridge sign in NW quadrant.
	PRIORITY	RECOMMENDATION TYPE	DESCRIPTION
	Ļ	Brush Cut	Remove tress from along bridge fascia.
STR 13135	т	Deck Patching	Most of the deck surface spalling at south abutment has been repaired with HMA. Repair with concrete.
	т	Shallow Overlay	Hydrodemolish loose concrete from surface and overlay. Suspect surface froze during winter construction of this bridge.

Appendix 3

	-		÷					-	-				-	-	-	-					-		-	-	-				_	-
-	=			-	H	-				-	11	-			H	1	-	H.	1	il.	1h.	1		-		=	1	-		-
STATISTICS.		120510	and the second	1005	THEN.		1	+	4.	-			-	1000	+	+	+	- 1 -	- 1 -	+	-				-	+	-		-	+
			BURNING STORY		The .									1000							Η	-				_	-			
					1		_							1000			_		_	-	-	-	_	-		+	-	-	ł	
on the fact that		12020-0020-002	AND SOLE	And the second second	Titled.			1	24	100				* activities																
A CONTRACTOR OF		12000000000	140.014	ALC: NO	- Class					100	1 1			ACCURATE OF TAXABLE PARTY OF TAXABLE PAR						-										
				1000	200		1						- 11		- 1		-	-	1	-	-	-	-	-	-	-	-	-		
		The second second	1040100	10000	104									Provide and								-		-		_	-			
Carl County - Barrison Martine - Science	-	1700000000	AMOUNT	AND NO.	Plant.						+ +	-	-	and the second									-				Sec. 1	-		
C. Martine		The state of the	THE COURSE	State States	The second									0.000			-										and the second second			
					- 10										-			-	-				-	-		-				
Contraction of Contract States of Contract			The second second	10000	100											-				-			_			_		-		
NUM CANAD		120000000000000000000000000000000000000	The local division in the	TRANSPORT UNIT	Dist				100	100				MODULE.													Sec. 1			
State of the second state	-	15 BORNESS	THE OWNER OF	THE R. LOCK CO.	Total				-	-	-		-	1000		-							-							-
and a state of the				Contraction of the local division of the loc	1000					1.00					-					-	ŀ			-		-				
			100											100			ł	l	ŀ	ł	I	-								I
Contraction of the second second second		10 mm		ALC: NOT THE OWNER.	- 22	_	-	_				_		100				_		-	-	-	_	_			S			
A DOM TO A		12000000000000	DOM AND THE	COMPANY NAMED IN COMPANY	Annual Voters		2 BLOCK		101	100	1 · · · · ·			UACURE.		1.1						1.1			222		Summer of		_ I _	
Contract of the local division of the		100.000	ALC: NO. OF CO.	ALC: NO. OF THE OWNER.	200		1			180		-	- 11	1000	+	-	-	-	- 1	-		-	-						_	-
A COMPANY OF THE OWNER			10.00	1000	Sec. 1		1	- 1-				1		ALC: NO.	- A			- T		-			-		-	1		-		-
					-							H		100	l.		ł		ŀ	ł	ŀ						-	ļ	ł	
and the second state of th	-	Concession of the local division of the loca	Autom style	BATTER .	Sector Sector									COLUMN STATE														-		-
Carlos		COLUMN NO.	Manager and the second	MUTT	bistor					100	100		-	- 800/00M													Second of	_		
			STATE OF THE		Sec.4				-		1.1.1.1		-	1000			-			-						-	-			
Construction of the local data and the local data		CONTRACTOR OF THE OWNER	1000000	Contract of the										and the			ľ				H									
														PORT I					Γ		-	_		1			_			
ALC: NAME	-	12000000	COLUMN TWO IS NOT	ALC: NO. OF THE OWNER.	And a local division of the local division o					-		-		ACCOUNT OF									-				Sec. 1	-		-
		100000000	and the second second	and the second s	Balanders				-	100			-	Provent .	- A -							· ·					_	· · · ·		
Contraction of the local data and the		Contraction of the local division of the loc		THE R.	200	_	_	_						100	-			-	-		÷		_	-			1000	-	_	
The second		ALC: NO DE LOS		10000										100			-	_				_						-		
ALC: NOT		CONTRACTOR OF	DOM: NO	Internation of the	Supplements		- 14			100		-	-	MACHINE.											<u>.</u>					
A AMERICAN CONTRACTOR		TRACE AND	Including State	Annual Section	Automatica State					100			-	1000													Married Woman	-		-
And the second se		Darmer and the		A CONTRACTOR OF THE OWNER	10000	_				-				100				-		-	ŀ		-	-		-				
					1000	_	-		-			ł		100	-		ł		ł		ł						100			
		1000				_		_						100	-	_	_	_	_	_	_	_	_	-			Married			
Contractory - Address of the Address		C Court of Courts	VALUE AND	ACCURATE AND	Minde								-	UACURE.		1		· · ·				1.1			1		_		_	
- discourses		100500	And the second second	210.01	2000					100		-	-	1000	-					-		-			÷.		and the second	-		
Contractory of the second states of the second stat		No. of Concession, Name		1000	Sec. 1				-			1		1000		1	-		1.1	-				-			-		i.	
					-				-		-	ł		100		_					ľ	_		_	_		1		ŀ	
		COLUMN STR	International Volume	Address of the Party of the Party of the	And and a local division of the local divisi					100	100			1000													Texas and			
Statistic strategies and		CONTRACTOR OF	10.00	MERCH IN COLUMN 2 IN	history			-	- 84	100	-			10000													Second a	-		
		The second second	10.00	Long to the second second	Sector Sec				1 10		1.1.1		-	1000						-			-		-		-	-		-
A DECK STORE		the second second					1							100																
and a state of the local state of the state			1000	And in case of the second s										1000													-			

Appdx3

Appendix 4	
------------	--

		_		-							-	_			_	_	-	_	_	_				-		-							-	-		 	_
-	1	1	-	1		間	ų	1	1	1		-	1	1	1	-	1	1	ľ	j,	11	1	1	4	1	4	l	1	i i	1	1	4	1	1	1	 1	-
	-	-	-	-	-	_	-				_	_	_	-	-	_	_	-	-	-	_	_	_	_		_		_	-	-	-	-	_		_		-
			-																				_					-									#
			-				-				-		_					-		-	-												-	-			₽
									* *				_												_												4
COLUMN COLUMN				-					* • •		_		_		-			_					_			_								_			-
				1			ł																							_							₽
State State State			ALC: NOT	-			-			-																_				_				_			#
							-																														4
				-						-																											
		100	-				-						_					_												_							
	_		100	-			-			-													_										_				-
			A DECISION OF				-			-	_			-	-			-			_		_											_			=
				1			ł		-																												
			2005	-			-						_				-		-	-										_	-	_					
				-					*								-	-	-											_	-						4
		1000		-																										_	-		_	-			+
			ł				ľ		-				_					-	ľ											_							
			-				-			•								-					-							_							ŧ
Contraction of the local division of the loc			1000		-														l																		
and the second division of the second divisio		-	and the second							-																								-			
			-								-		_	-			_	-		_										_	-						
				-	and the local division of the local division		-			-																					-						
							ļ																														

Appendix 5

	_			Inventory Date		PRODAT		_						-	the large	_	_
Boliges Types	H		No. We Cardial	Particles Internation	Mandata Tapa Mata Space (Sala Mata Space (Sala						11	ļti	Sec.	1	Panella	ļi f	
sund concerts - has been/girdens - welligts		27303004208000		EXCENSE.		1 1	- 2	-		360							
Siriar and Fundament	303	AND CONTRACTOR OF A DESCRIPTION OF A DES	Discousive some	EAX MIN				206.8	3.5	Sile							
Color and Therbeam				MILES OF REF ROM	1	10 J.	1.2	10.8									
and concerns - Rechance/globers - multiple		27300121018000		Deces State			- 1	111									
nal secolo - Sa baan/gi dan - multuta a-Tau baan		275000000000000		UNITED COM				34	83				4				
And in the second	200	27 2000 (1000 (1000		WILD CRIME			1	318	83			4		╧	<u>↓</u>	↓	+
and converter - the inster/of the - wellight	381			CAMAR CREW	1 1	1 1	1 1		16.1	1004	+	t	+	1000	+	\leftarrow	+
Statisting a	2003	2010/00/00/00/00/00	LAKE SCHO	MININUL SINK	1		- 2 -	100					1				1
and county - the back/order - sollings	384	2100004300000	TRUCCHORNER IN	BLCS MADE		1	1	16.0	30.4	25/6							100
stant concepts - the bases/girdene - exciting	388	273000340068030	ICHASON SOLIS	BLACK ANVEL	2 #2 3	- A		10	10.2	2814							
sand amount of the base / for the e-walling	31	27200000000000000		NOWERRALL CHINE			2 2	10	16.1								
N,Reinge				CTRU ALCEL RVII		1			10								
a-CAN		271000000000000		ROUTE A AVENUE AND	+++-		1	2	<u> </u>	718	\leftarrow	↓		÷	4 - 1		+
and income - the last of the - malling		Support of the local data		ACC ACCURATE	+		1	100	54.1	718	\leftarrow	 +	+	+		━	-
to - Ter bears	200	2710000000000000	COMIT LANDING IS	THERE A CARE	+		+ i -	200		-	+ -		+	+	+		+
and county - for hear/picture - maligie		The subscription of the local division of th		DEC IS CONSERVED	1	1	1		34	1344		t	10-0-				100
mant concerns - The lasts/girdene multiple	2003	273000080008000	NODOIS NOAD	LINDILLY LINE CHANNEL	1	1 A. 1	. 1	186	80.3	4830							
te-Cavet				DECOM	1		2 2	244		745							
at-Colum				WSHOUSH SHIRE	T t		. 4	213		778							
- Malletinger	384			Two will cares	7		1 1	380	39.3	258			1	4	4		1
east around - the barry prime - maligner		27000000000000		AND DUTING				- 112							-	<u> </u>	10
Tool - this and party	301			TATE NAME			1.1	114	10.4	340	\leftarrow		1	1 – 7	$+ \rightarrow$	-	+
nie - Terlann	3000	2720218-208-000	NOTS THAT READ	DEC III ON TOAMEN INTE	1		1 1	-	12.2		+	<u>+</u>	1	+ -	+ -	\leftarrow	1
-Main Age	100	2010/10/00/00/00	EXCLUSIO	RUCH KOM					18.3	1000	-	<u>+</u>	1	<u>+</u>			100
ested county - he have grades - multiple	1002	27903.0000000000	Decisione	BLACK HOME		1	1	104									
anal second a - Ken bases/girdensmultiple		2010.00000000		STEELSACK RVDF			1 1										
mand concerts - has been /prober - multiple		27502.6000068230		BACCION BACCION			1		16.2								
-Mallel Ager	100	275000007805	Access and a local state	BLACK THEM	+ + + + + + + + + + + + + + + + + + + +	1 1			- 11	108				╧╼┙	↓ ∕	↓	
inte - Calent - Mallet riger	1001			NACO MAIN CARE	1	2	1	28	14	MO NO	+	\leftarrow	1	4 – •	+ -		-
- State repr	1004	HTCLA STADE HOAD	BUACE BIVER	PROST TOTAL	1	1	1				<u>+</u>		1	+			1
man and a feature for hear of the manufacture		2700000000000		SCITH BUT MAD CARE		1	1		84	140			10				100
inexed search a - Bar Janua /ginters - weltigte	1616	2750500000000000	MIRLING BOND	MORTHUL MININ		1.1	- 1	45.0	18.2	3873							
t-Calvert	No.	275200000000000		w6251268	1		1 1	24		60							
-Calvet				which child	1			518		84							
-Select	MOA			VALUE AND				24		50				4			
intend concerts - Der insen/ginders - multiple intend concerts - Der insen/ginders - multiple				EACT TO BE			4	61.0		218			-timer i	╧	₩ ₩	↓	-
ninesel counts - for teary/grains - multiple	100		DORNAL BOAD	UTU NEELS BUT	4 1		++-	1 1		218			+	+	$+ \rightarrow$	-	1
nevel counts - the law, giving - million		2780800010810		MODELE BUT GOD	3 8: 3	1	- 1	254	163				1000				
- Malia inger	100	2780400000000000	MACINE NOW	E BRUTHENCE IF IS A ROOM	1 1 1	S 53	1		13.8	80							
- Multin Report	1000	2044020303	000.082	SINCH COMPANY COMPANY	1	3	1	111		1721							1
mate Tee lange		27924400063020		distance the fit	4.1	5	1	. 24									
-Millinge -Millinge		27034600088000		ACCESCION ACCESC	1 1	1	1		14	63		-	1	-	4		1
- Multist reger		2760600074610		ACIENCIES UCIENCIES	+ + -	+ +			34					╞╼╼┙	4	↓	+
- Online and Partners	1004	273048000318010	Russen acted	ACCESS COME	1	1 1	1	11.4	34	104	+	\leftarrow	1	+	+ -	\leftarrow	+
-Maid dep	1 101	276.800.0002	SECONDE VILLON	LAND COM	- i -	1 1	1	11.4			4	\leftarrow	+	+	+	4	+
internal concerts - fea bases/girdere - realitys	1001	2710-00000000000	SCHOLA MILL	ACCESSION.													100
E- Duss-throad pine	1027	2010/00/00/00/00/00	MiLLIR ROAD	CIEC MI CRICOWICH INVE	1	22	1	10	28.4	1001							
-Male inge		20030000000000		SECTION SECONDS IN				867									
- Multin Argan		2120200010000		MICCLE MI CONCERNING MY			1.1	8	24								
unte-facturer	NO.	27508-000158-50		MICH IN CRITINAL IN	1			11.8	14.1	10				4			-
inerend unserte - Der been /ginders - multigen ber - Multisk ingen	NOL NOL			MIDDLE M. ONTOHADON RV MIDDLE M. ONTOHADON RV		-	1 1	81.8	26.8	101	\leftarrow		-	4 – 1	<i>₩</i>	- +	-
min Calvet	100	100000000000000000000000000000000000000	Email.	SUCCESSION IN CONTRACTOR INCOMENTS	1 1		1 1	344		781	+		+	+	+ -	\leftarrow	+
unia - Onley and Restletant		STREET COLORED		MILLI II SPOALSH RV	0 1 2	1	1.1	56.8					1000				100
the second a contract of a line beauty of the second states	1919			TACLY MICCO	1	1 1	1 1	71	8.3		+	t	1	1	1 0	+	+

C. CULVERT ASSET MANAGEMENT PLAN SUPPLEMENT

Culvert Primer

Culverts are structures that lie underneath roads, enabling water to flow from one side of the roadway to the other (Figure C-1 and Figure C-2). The important distinguishing factor between a culvert and a bridge is the size. Culverts are considered anything under 20 feet while bridges, according to the Federal Highway Administration, are 20 feet or more. While similar in function to storm sewers, culverts differ from storm sewers in that culverts are open on both ends, are constructed as straight-line conduits, and lack intermediate drainage structures like manholes and catch basins. Culverts are critical to the service life of a road because of the important role they play in keeping the pavement layers well drained and free from the forces of water building up on one side of the roadway.

44

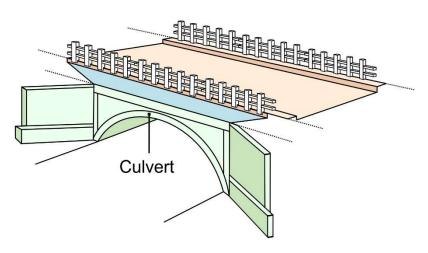


Figure C-1: Diagram of a culvert structure



Figure C-2: Examples of culverts. Culverts allow water to pass under the roadway (left), they are straight-line conduits with no intermediate drainage structures (middle), and they come in various materials (left: metal; middle and right: concrete) and shapes (left: arch; middle: round; right: box).

Culvert Types

Michigan conducted its first pilot data collection on local agency culverts in the state in 2018. Of almost 50,000 culverts inventoried as part of the state-wide pilot project, the material type used for constructing culverts ranged from (in order of predominance) corrugated steel, concrete, plastic, aluminum, and masonry/tile, to timber materials. The shapes of the culverts were (in order of predominance) circular, pipe arch, arch, rectangular, horizontal ellipse, or box. The diameter for the majority of culverts ranged from less than 12 inches to 24 inches; a portion, however, ranged from 30 inches to more than 48 inches.

Culvert Condition

Several culvert condition assessment practices exist. The FHWA has an evaluation method in its 1986 *Culvert Inspection Manual*. In conjunction with descriptions and details in the Ohio Department of Transportation's 2017 *Culvert Inspection Manual* and Wisconsin DOT's *Bridge Inspection Field Manual*, the FHWA method served as the method for evaluating Michigan culverts in the pilot. In 2018, Michigan local agencies participated in a culvert pilot data collection, gathering inventory and condition data; full detail on the condition assessment system used in the data collection can be found in Appendix G of the final report (https://www.michigan.gov/documents/tamc/TAMC_2018_Culvert_Pilot_Report_Complete_634795_7.pdf).

The Michigan culvert pilot data collection used a 1 through 10 rating system, where 10 is considered a new culvert with no deterioration or distress and 1 is considered total failure. Each of the different culvert material types requires the assessment of features unique to that material type, including structural deterioration, invert deterioration, section deformation, blockage(s) and scour. Corrugated metal pipe, concrete pipe, plastic pipe, and masonry culverts require an additional assessment of joints and seams. Slab abutment culverts require an additional assessment of the masonry abutment. Assessment of timber culverts only relied on blockage(s) and scour. The assessments come together to generate condition rating categories of good (rated as 10, 9, or 8), fair (rated as 7 or 6), poor (rated as 5 or 4), or failed (rated as 3, 2, or 1).

Culvert Treatments

The *MDOT Drainage Manual* addresses culvert design and treatments. Of most importance to the longevity of culverts is regular cleaning to prevent clogs. More extensive treatments may include repositioning the pipe to improve its grade and lining a culvert to achieve more service life after structural deterioration has begun.

45

D. TRAFFIC SIGNALS ASSET MANAGEMENT PLAN SUPPLEMENT

Traffic Signals Primer

Types

Electronic traffic control devices come in a large array of configurations, which include case signs (e.g., keep right/left, no right/left turn, reversible lanes), controllers, detection (e.g., cameras, push buttons), flashing beacons, interconnects (e.g., DSL, fire station, phone line, radio), pedestrian heads (e.g., hand-man), and traffic signals. This asset management plan is only concerned with traffic signals (Figure D-1) as a functioning unit and does not consider other electronic traffic control devices.



Figure D-1: Example of traffic signals

Condition

Traffic signal assessment considers the functioning of basic tests on a pass/fail basis. These tests include battery backup testing, components testing, conflict monitor testing, radio testing, and underground detection.

Treatments

Traffic signals are maintained in accordance with the *Michigan Manual on Uniform Traffic Control Devices*. Maintenance of traffic signals includes regular maintenance of all components, cleaning and servicing to prevent undue failures, immediate maintenance in the case of emergency calls, and provision of stand-by equipment. Timing changes are restricted to authorized personnel only.

E. GLOSSARY & ACRONYMS

Glossary

Alligator cracking: Cracking of the surface layer of an asphalt pavement that creates a pattern of interconnected cracks resembling alligator hide. This is often due to overloading a pavement, sub-base failure, or poor drainage.⁵

Asset management: A process that uses data to manage and track road assets in a cost-effective manner using a combination of engineering and business principles. Public Act 325 of 2018 provides a legal definition: "an ongoing process of maintaining, preserving, upgrading, and operating physical assets cost effectively, based on a continuous physical inventory and condition assessment and investment to achieve established performance goals".⁶

Biennial inspection: Inspection of an agency's bridges every other year, which happens in accordance with National Bridge Inspection Standards and Michigan Department of Transportation requirements.

Bridge inspection program: A program implemented by a local agency to inspect the bridges within its jurisdiction systematically in order to ensure proper functioning and structural soundness.

Capital preventative maintenance: Also known as CPM, a planned set of cost-effective treatments to address of fair-rated infrastructure before the structural integrity of the system has been severely impacted. These treatments aim to slow deterioration and to maintain or improve the functional condition of the system without significantly increasing the structural capacity. Light capital preventive maintenance is a set of treatments designed to seal isolated areas of the pavement from water, such as crack and joint sealing, to protect and restore pavement surface from oxidation with limited surface thickness material, such as fog seal; generally, application of a light CPM treatment does not provide a corresponding increase in a segment's PASER score. Heavy capital preventive maintenance is a set of surface treatments designed to protect pavement from water intrusion or environmental weathering without adding significant structural strength, such as slurry seal, chip seal, or thin (less than 1.5-inch) overlays for bituminous surfaces or patching or partial-depth (less than 1/3 of pavement depth) repair for concrete surfaces.

Chip seal: An asphalt pavement treatment method consisting of, first, spraying liquid asphalt onto the old pavement surface and, then, a single layer of small stone chips spread onto the wet asphalt layer.

City major: A road classification, defined in Michigan Public Act 51, that encompasses the generally more important roads in a city or village. City major roads are designated by a municipality's governing body and are subject to approval by the State Transportation Commission. These roads do not include roads under the jurisdiction of a county road commission or trunkline highways.

City minor: A road classification, defined in Michigan Public Act 51, that encompasses the generally less important roads in a city or village. These roads include all city or village roads that are not city major road and do not include roads under the jurisdiction of a county road commission.

⁵ https://en.wikipedia.org/wiki/Crocodile_cracking

⁶ Inventory-based Rating System for Gravel Roads: Training Manual

Composite pavement: A pavement consisting of concrete and asphalt layers. Typically, composite pavements are old concrete pavements that were overlaid with HMA in order to gain more service life.

Concrete joint resealing: Resealing the joints of a concrete pavement with a flexible sealant to prevent moisture and debris from entering the joints. When debris becomes lodged inside a joint, it inhibits proper movement of the pavement and leads to joint deterioration and spalling.

Concrete pavement: Also known as rigid pavement, a pavement made from portland cement concrete. Concrete pavement has an average service life of 30 years and typically does not require as much periodic maintenance as HMA.

Cost per lane mile: Associated cost of construction, measured on a per lane, per mile basis. Also see *lane-mile segment*.

County local: A road classification, defined in Michigan Public Act 51, that encompasses the generally less important and low-traffic roads in a county. This includes all county roads that are not classified as county primary roads.

County primary: A road classification, defined in Michigan Public Act 51, that encompasses the generally more important and high-traffic roads in a county. County primary roads are designated by board members of the county road commissions and are subject to approval by the State Transportation Commission.

CPM: See *Capital preventive maintenance*.

Crack and seat: A concrete pavement treatment method that involves breaking old concrete pavement into small chunks and leaving the broken pavement in place to provide a base for a new surface. This provides a new wear surface that resists water infiltration and helps prevent damaged concrete from reflecting up to the new surface.

Crack seal: A pavement treatment method for both asphalt and concrete pavements that fills cracks with asphalt materials, which seals out water and debris and slows down the deterioration of the pavement. Crack seal may encompass the term "crack filling".

Crush and shape: An asphalt pavement treatment method that involves pulverizing the existing asphalt pavement and base and then reshaping the road surface to correct imperfections in the road's profile. Often, a layer of gravel is added along with a new wearing surface such as an HMA overlay or chip seal.

Crust: A very tightly compacted surface on an unpaved road that sheds water with ease but takes time to be created.

Culvert: A pipe or structure used under a roadway that allows cross-road drainage while allowing traffic to pass without being impeded; culverts span up to 20 feet.⁷

Dowel bar retrofit repair: A concrete pavement treatment method that involves cutting slots in a cracked concrete slab, inserting steel bars into the slots, and placing concrete to cover the new bars and fill the slots. It aims to reinforce cracks in a concrete pavement.

⁷ Adapted from Inventory-based Rating System for Gravel Roads: Training Manual

Dust control: A gravel road surface treatment method that involves spraying chloride or other chemicals on the gravel surface to reduce dust loss, aggregate loss, and maintenance. This is a relatively short-term fix that helps create a crusted surface.

Expansion joint: Joints in a bridge that allow for slight expansion and contraction changes in response to temperature. Expansion joints prevent the build up of excessive pressure, which can cause structural damage to the bridge.

Federal Highway Administration: Also known as FHWA, this is an agency within the U.S. Department of Transportation that supports state and local governments in the design, construction, and maintenance of the nation's highway system.⁸

Federal-aid network: Portion of road network that is comprised of federal-aid routes. According to Title 23 of the United States Code, federal-aid-eligible roads are "highways on the federal-aid highways systems and all other public roads not classified as local roads or rural minor collectors".⁹ Roads that are part of the federal-aid network are eligible for federal gas-tax monies.

FHWA: See Federal Highway Administration.

Flexible pavement: See *hot-mix asphalt pavement*.

Fog seal: An asphalt pavement treatment method that involves spraying a liquid asphalt coating onto the entire pavement surface to fill hairline cracks and prevent damage from sunlight and oxidation. This method works best for good to very good pavements.

Full-depth concrete repair: A concrete pavement treatment method that involves removing sections of damaged concrete pavement and replacing it with new concrete of the same dimensions in order to restore the riding surface, delay water infiltration, restore load transfer from one slab to the next, and eliminate the need to perform costly temporary patching.

Geographic divides: Areas where a geographic feature (e.g., river, lake, mountain) limits crossing points of the feature.

Grants: Competitive funding gained through an application process and targeted at a specific project type to accomplish a specific purpose. Grants can be provided both on the federal and state level and often make up part of the funds that a transportation agency receives.

Gravel surfacing: A low-cost, easy-to-maintain road surface made from aggregate and fines.

Heavy capital preventive maintenance: See Capital preventive maintenance.

HMA: See hot-mix asphalt pavement.

Hot-mix asphalt overlay: Also known as HMA overlay, this a surface treatment that involves layering new asphalt over an existing pavement, either asphalt or concrete. It creates a new wearing surface for traffic and to seal the pavement from water, debris, and sunlight damage, and it often adds significant structural strength.

Hot-mix asphalt pavement: Also known as HMA pavement, this type of asphalt creates a flexible pavement composed of aggregates, asphalt binder, and air voids. HMA is heated for placement and

⁸ Federal Highway Administration webpage <u>https://www.fhwa.dot.gov/</u>

⁹ Inventory-based Rating System for Gravel Roads: Training Manual

compaction at high temperatures. HMA is less expensive to construct than concrete pavement, however it requires frequent maintenance activities and generally lasts 18 years before major rehabilitation is necessary. HMA makes up the vast majority of local-agency-owned pavements.

IBR: See *IBR element*, *IBR number*, and/or *Inventory-based Rating System*[™].

IBR element: A feature used in the IBR System[™] for assessing the condition of roads. The system relies on assessing three elements: surface width, drainage adequacy, and structural adequacy.¹⁰

IBR number: The 1-10 rating determined from assessments of the weighted IBR elements. The weighting relates each element to the intensity road work needed to improve or enhance the IBR element category.¹¹

Interstate highway system: The road system owned and operated by each state consisting of routes that cross between states, make travel easier and faster. The interstate roads are denoted by the prefix "I" or "U.S." and then a number, where odd routes run north-south and even routes run east-west. Examples are I-75 or U.S. 2.¹²

Inventory-based Rating SystemTM: Also known as the IBR SystemTM, a rating system designed to assess the capabilities of gravel and unpaved roads to support intended traffic volumes and types year round. It assesses roads based on how three IBR elements, or features—surface width, drainage adequacy, and structural adequacy—compare to a baseline, or "good", road.¹³

Investment Reporting Tool: Also known as IRT, a web-based system used to manage the process for submitting required items to the Michigan Transportation Asset Management Council. Required items include planned and completed maintenance and construction activity for roads and bridges and comprehensive asset management plans.

IRT: See Investment Reporting Tool.

Jurisdiction: Administrative power of an entity to make decisions for something. In Michigan, the three levels of jurisdiction classification for transportation assets are state highways, county roads, and city and village streets. State highways are under the jurisdiction of the Michigan Department of Transportation, county roads are under the jurisdiction of the road commission for the county in which the roads are located, and city and village streets are under the jurisdiction of the municipality in which the roads are located.

Jurisdictional borders: Borders between two road-owning-agency jurisdictions, or where the roads owned by one agency turn into roads owned by another agency. Examples of jurisdictional borders are township or county lines.

Lane-mile segment: A segment of road that is measured by multiplying the centerline miles of a roadway by the number of lanes present.

Lane-mile-years: A network's total lane-miles multiplied by one year; a method to quantify the measurable loss of pavement life.

¹⁰ Inventory-based Rating System for Gravel Roads: Training Manual

¹¹ Inventory-based Rating System for Gravel Roads: Training Manual

¹² <u>https://www.fhwa.dot.gov/interstate/faq.cfm#question3</u>

¹³ Adapted from Inventory-based Rating System for Gravel Roads: Training Manual

Light capital preventive maintenance: See Capital preventive maintenance.

Limited access areas: Areas—typically remote areas—serviced by few or seasonal roads that require long detours routes if servicing roads are closed.

Main access to key commercial districts: Areas where large number or large size business will be significantly impacted if a road is unavailable.

Maintenance grading: A surface treatment method for unpaved roads that involves re-grading the road to remove isolated potholes, washboarding, and ruts, and then restoring the compacted crust layer.

MDOT: See Michigan Department of Transportation.

MDOT's Local Bridge Program Call for Projects: A call for project proposals for replacement, rehabilitation, and/or preventive maintenance of local bridges that, if granted, receives bridge funding from the Michigan Department of Transportation. The Call for Projects is made by the Local Bridge Program.

MGF: See Michigan Geographic Framework.

Michigan Department of Transportation: Also known as MDOT, this is the state of Michigan's department of transportation, which oversees roads and bridges owned by the state or federal government in Michigan.

Michigan Geographic Framework: Also known as MGF, this is the state of Michigan's official digital base map that contains location and road information necessary to conduct state business. The Michigan Department of Transportation uses the MGF to link transportation assets to a physical location.

Michigan Public Act 51 of 1951: Also known as PA 51, this is a Michigan legislative act that served as the foundation for establishing a road funding structure by creating transportation funding distribution methods and means. It has been amended many times.¹⁴

Michigan Public Act 325 of 2018: Also known as PA 325, this legislation modified PA 51 of 1951 in regards to asset management in Michigan, specifically 1) re-designating the TAMC under Michigan Infrastructure Council (MIC); 2) promoting and overseeing the implementation of recommendations from the regional infrastructure asset management pilot program; 3) requiring local road three-year asset management plans beginning October 1, 2020; 4) adding asset classes that impact system performance, safety or risk management, including culverts and signals; 5) allowing MDOT to withhold funds if no asset management plan submitted; and 6) prohibiting shifting finds from a country primary to a county local, or from a city major to a city minor if no progress toward achieving the condition goals described in its asset plan.¹⁵

Michigan Public Act 499 of 2002: Also known as PA 499, this legislation requires road projects for the upcoming three years to be reported to the TAMC.

Michigan Transportation Asset Management Council: Also known as the TAMC, a council comprised of professionals from county road commissions, cities, a county commissioner, a township official, regional and metropolitan planning organizations, and state transportation department personnel. The

¹⁴ Inventory-based Rating System for Gravel Roads: Training Manual

¹⁵ Inventory-based Rating System for Gravel Roads: Training Manual

council reports directly to the Michigan Infrastructure Council.¹⁶ The TAMC provides resources and support to Michigan's road-owning agencies, and serves as a liaison in data collection requirements between agencies and the state.

Michigan Transportation Fund: Also known as MTF, this is a source of transportation funding supported by vehicle registration fees and the state's per-gallon gas tax.

Microsurface treatment: An asphalt pavement treatment method that involves applying modified liquid asphalt, small stones, water, and portland cement for the purpose of protecting a pavement from damage caused by water and sunlight.

Mill and hot-mix asphalt overlay: Also known as a mill and HMA overlay, this is a surface treatment that involves the removal of the top layer of pavement by milling and the replacement of the removed layer with a new HMA layer.

Mix-of-fixes: A strategy of maintaining roads and bridges that includes generally prioritizes the spending of money on routine maintenance and capital preventive maintenance treatments to impede deterioration and then, as money is available, performing reconstruction and rehabilitation.

MTF: See Michigan Transportation Fund.

National Bridge Inspection Standards: Also known as NBIS, standards created by the Federal Highway Administration to locate and evaluate existing bridge deficiencies in the federal-aid highway system to ensure the safety of the traveling public. The standards define the proper safety for inspection and evaluation of all highway bridges.¹⁷

National Center for Pavement Preservation: Also known as the NCPP, a center that offers education, research, and outreach in current and innovative pavement preservation practices. This collaborative effort of government, industry, and academia entities was established at Michigan State University.

National Functional Class: Also known as NFC, a federal grouping system for public roads that classifies roads according to the type of service that the road is intended to provide.

National highway system: Also known as NHS, this is a network of roads that includes the interstate highway system and other major roads managed by state and local agencies that serve major airports, marine, rail, pipelines, truck terminals, railway stations, military bases, and other strategic facilities.

NBIS: See National Bridge Inspection Standards.

NCPP: See National Center for Pavement Preservation.

NCPP Quick Check: A system created by the National Center for Pavement Preservation that works under the premise that a one-mile road segment loses one year of life each year that it is not treated with a maintenance, rehabilitation, or reconstruction project.

NFC: See National Functional Class.

Non-trunkline: A local road intended to be used over short distances but not recommended for longdistance travel.

¹⁶ Inventory-based Rating System for Gravel Roads: Training Manual

¹⁷ https://www.fhwa.dot.gov/bridge/nbis/

Other funds: Expenditures for equipment, capital outlay, debt principal payment, interest expense, contributions to adjacent governmental units, principal, interest and bank fees, and miscellaneous for cities and villages.

PA: See Michigan Public Act 51, Michigan Public Act 325, and/or Michigan Public Act 499.

Partial-depth concrete repair: A concrete pavement treatment method that involves removing spalled or delaminated areas of concrete pavement, usually near joints and cracks, and replacing with new concrete. This is done to provide a new wearing surface in isolated areas, to slow down water infiltration, and to help delay further freeze-thaw damage.

PASER: See Pavement Surface Evaluation and Rating system.

Pavement reconstruction: A complete removal of the old pavement and base and construction of an entirely new road. This is the most expensive rehabilitation of the roadway and also the most disruptive to traffic patterns.

Pavement Surface Evaluation and Rating system: Also known as the PASER system, the PASER system rates surface condition on a 1-10 scale, where 10 is a brand new road with no defects, 5 is a road with distress but that is structurally sound and requires only preventative maintenance, and 1 is a road with extensive surface and structural distresses that is in need of total reconstruction. This system provides a simple, efficient, and consistent method for evaluating the condition of paved roads.¹⁸

Pothole: A defect in a road that produces a localized depression.¹⁹

Preventive maintenance: Planned treatments to an existing asset to prevent deterioration and maintain functional condition. This can be a more effective use of funds than the costly alternative of major rehabilitation or replacement.

Proactive preventive maintenance: Also known as PPM, a method of performing capital preventive maintenance treatments very early in a pavement's life, often before it exhibits signs of pavement defect.

Public Act 51: See Michigan Public Act 51 of 1951

Public Act 325: See Michigan Public Act 325 of 2018

Public Act 499: See Michigan Public Act 499 of 2002

Reconstruction and rehabilitation programs: Programs intended to reconstruct and rehabilitate a road.

Restricted load postings: A restriction enacted on a bridge structure when is incapable of transporting a state's legal vehicle loads.

Rights-of-way ownership: The owning of the right-of-way, which is the land over which a road or bridge travels. In order to build a road, road agencies must own the right-of-way or get permission to build on it.

Rigid pavement: See concrete pavement.

¹⁸ Adapted from Inventory-based Rating System for Gravel Roads: Training Manual

¹⁹ Inventory-based Rating System for Gravel Roads: Training Manual

Road infrastructure: An agency's road network and assets necessary to make it function, such as traffic signage and ditches.

Road: The area consisting of the roadway (i.e., the travelled way or the portion of the road on which vehicles are intended to drive), shoulders, ditches, and areas of the right of way containing signage.²⁰

Roadsoft: An asset management software suit that enables agencies to manage road and bridge related infrastructure. The software provides tools for collecting, storing, and analyzing data associated with transportation infrastructure. Built on an optimum combination of database engine and GIS mapping tools, Roadsoft provides a quick, smooth user experience and almost unlimited data handling capabilities.²¹

Ruts/rutting: Deformation of a road that usually forms as a permanent depression concentrated under the wheel path parallel to the direction of travel.²²

Scheduled maintenance: Low-cost, day-to-day activities applied to bridges on a scheduled basis that mitigates deterioration.²³

Sealcoat pavement: A gravel road that has been sealed with a thin asphalt binder coating that has stone chips spread on top.

Service life: Time from when a road or treatment is first constructed to when it reaches a point where the distresses present change from age-related to structural-related (also known as the critical distress point).²⁴

Slurry seal: An asphalt pavement treatment method that involves applying liquid asphalt, small stones, water, and portland cement in a very thin layer with the purpose of protecting an existing pavement from being damaged by water and sunlight.

Structural improvement: Pavement treatment that adds strength to the pavement. Roads requiring structural improvement exhibit alligator cracking and rutting and are considered poor by the TAMC definitions for condition.

Subsurface infrastructure: Infrastructure maintained by local agencies that reside underground, for example, drinking water distribution systems, wastewater collection systems, and storm sewer systems.

TAMC: See Michigan Transportation Asset Management Council.

TAMC pavement condition dashboard: Website for viewing graphs of pavement and bridge conditions, traffic and miles travelled, safety statistics, maintenance activities, and financial data for Michigan's cities and villages, counties, and regions, as well as the state of Michigan.

TAMC's good/fair/poor condition classes: Classification of road conditions defined by the Michigan Transportation Asset Management Council based on bin ranges of PASER scores and similarities in defects and treatment options. Good roads have PASER scores of 8, 9, or 10, have very few defects, and require minimal maintenance. Fair roads have PASER scores of 5, 6, or 7, have good structural support but a deteriorating surface, and can be maintained with CPM treatments. Poor roads have PASER scores

²⁰ Inventory-based Rating System for Gravel Roads: Training Manual

²¹ Inventory-based Rating System for Gravel Roads: Training Manual

²² Paving Class Glossary

²³ Inventory-based Rating System for Gravel Roads: Training Manual

²⁴ Inventory-based Rating System for Gravel Roads: Training Manual

of 1, 2, 3, or 4, exhibit evidence that the underlying structure is failing, such as alligator cracking and rutting. These roads must be rehabilitated with treatments like heavy overlay, crush and shape, or total reconstruction.

Tax millages: Local tax implemented to supplement an agency's budget, such as road funding.

Thin hot-mix asphalt overlay: Application of a thin layer of hot-mix asphalt on an existing road to reseal the road and protect it from damage caused by water. This also improves the ride quality and provides a smoother, uniform appearance that improves visibility of pavement markings.²⁵

Transportation infrastructure: All of the elements that work together to make the surface transportation system function including roads, bridges, culverts, traffic signals, and signage.

Trigger: When a PASER score gives insight to the preferred timeline of a project for applying the correct treatment at the correct time.

Trunkline abbreviations: The prefixes *M*-, *I*-, and *US* indicate roads in Michigan that are part of the state trunkline system, the Interstate system, and the US Highway system. These roads consist of anything from 10-lane urban freeways to two-lane rural highways and even one non-motorized highway; they cover 9,668 centerline miles. Most of the roads are maintained by MDOT.

Trunkline bridges: Bridge present on a trunkline road, which typically connects cities or other strategic places and is the recommended rout for long-distance travel.²⁶

Trunkline maintenance funds: Expenditures under a maintenance agreement with MDOT for maintenance activities performed on MDOT trunkline routes.

Trunkline: Major road that typically connects cities or other strategic places and is the recommended route for long-distance travel.²⁷

Washboarding: Ripples in the road surface that are perpendicular to the direction of travel.²⁸

Wedge/patch sealcoat treatment: An asphalt pavement treatment method that involves correcting the damage frequently found at the edge of a pavement by installing a narrow, 2- to 6-foot-wide wedge along the entire outside edge of a lane and layering with HMA. This extends the life of an HMA pavement or chip seal overlay by adding strength to significantly settled areas of the pavement.

Worst-first strategy: Asset management strategy that treats only the problems, often addressing the worst problems first, and ignoring preventive maintenance. This strategy is the opposite of the "mix of fixes" strategy. An example of a worst-first approach would be purchasing a new automobile, never changing the oil, and waiting till the engine fails to address any deterioration of the car.

²⁵ [second sentence] <u>http://www.kentcountyroads.net/road-work/road-treatments/ultra-thin-overlay</u>

²⁶ <u>https://en.wikipedia.org/wiki/Trunk_road</u>

²⁷ <u>https://en.wikipedia.org/wiki/Trunk_road</u>

²⁸ Inventory-based Rating System for Gravel Roads: Training Manual

List of Acronyms

CPM: capital preventive maintenance FHWA: Federal Highway Administration HMA: hot-mix asphalt I: trunkline abbreviation for routes on the Interstate system **IBR:** Inventory-based Rating M: trunkline abbreviation for Michigan state highways MDOT: Michigan Department of Transportation MTF: Michigan Transportation Fund NBIS: National Bridge Inspection Standards NCPP: National Center for Pavement Preservation NHS: National Highway System PA 51: Michigan Public Act 51 of 1951 PASER: Pavement Surface Evaluation and Rating R&R: reconstruction and rehabilitation programs TAMC: (Michigan) Transportation Asset Management Council US: trunkline abbreviation for routes on the US Highway system