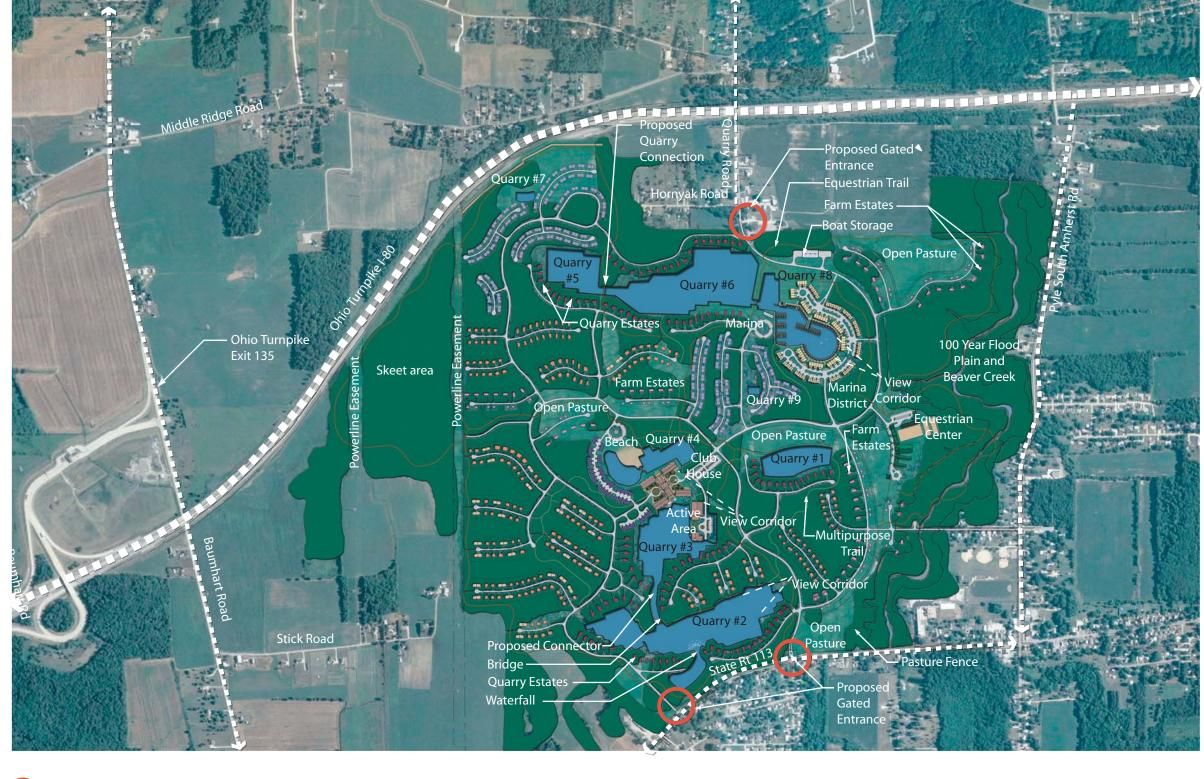


**IRG** 

Amherst LLC





Site Master Plan

O' 600' 1200' 2400'

Total Residential Units = 1,150 Units

Land Area where existing trees will remain

2007© All ideas, arrangements, and plans indicated or represented by the above drawings are property of **ka** inc. and were created for the sole use in connection with the specified project.

No part of the drawings, arrangements, or ideas therein shall be duplicated or used in whole or part for any other purpose whatsoever without the expressed written permission of **ka** inc.





Design Intent for Sales Center




Stairway to Residential Property
60'-0"Wooded Setback to Residential Property

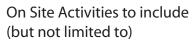
Common Quarry Pedestrian Walkway
Railing with Sandstone Piers
8'-0"Safety Bench

Quarry Buffer and Pedestrian Walkway









- Multipurpose and Equestrian Trails
- Equestrian Shows
- Orienteering
- Kayaking/ Canoeing
- Cross Country Skiing
- Rock Climbing
- Indoor Fitness Facility
- Indoor Tennis, Basketball and Racquetball Courts
- Sled Riding
- Swimming (indoor and outdoor)
- Ice Skating
- Sleigh and Carriage Rides
- Boating

Activities





Clubhouse design intent



View of the pool/patio area



View of the patio adjacent to the restaurant



Clubhouse design intent

Phase 1- Clubhouse Suites 8,000 sq. ft./floor 6 floors each building= 96,000 sq.ft. 70-1,000 sq. ft. suites 15,000 sq. ft. of amenities 1-restaurant 1-cafe

1-bar

1-centralized kitchen for all uses

-Ballroom

-Meeting rooms

-Spa

-Business center

-Concierge

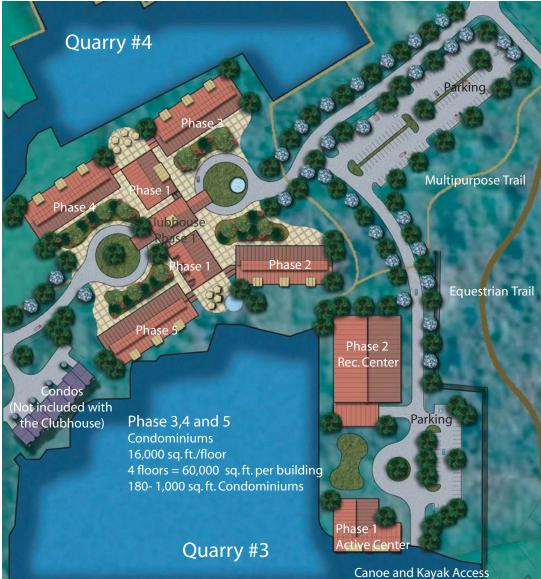
Phase 1-Active Center 13,000 sq. ft./floor 2 floors=26,000 sq.ft. -instructed activities

-storage -offices

View of the pool area and Clubhouse design intent



View of the main entry



Phase 2-Condominiums 16,000 sq. ft./floor 4 floors = 64,000 sq. ft.60-1,000 sq.ft. condos

Phase 2-Recreation Center 30,000 sq. ft./floor 2 floors = 59,800 sq. ft.-tennis courts -racquetball courts -basketball courts -fitness center

-lap pool

-locker room











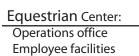




Stables Design Intent







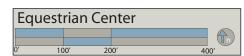
Visitor facilities Show office Indoor Arena

Concessions

## Stables:

Capacity- 60 horses permanent Observation rooms Tack rooms Equipment rooms Feed barns Grooming and washing facilities Quarantine area







Horse Pasture



**Equestrian Center Entrance** 

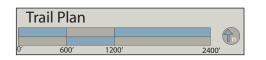
2007© All ideas, arrangements, and plans indicated or represented by the above drawings are property of **ka** inc. and were created for the sole use in connection with the specified project.

No part of the drawings, arrangements, or ideas therein shall be duplicated or used in whole or part for any other purpose whatsoever without the expressed written permission of **ka** inc.



Equestrian Trail

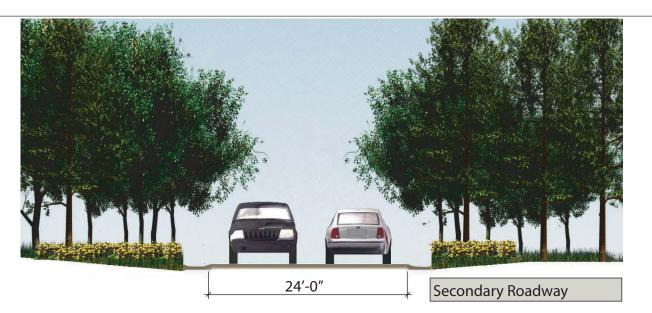
Multipurpose Trail













Multipurpose Trail and Equestrian Trail



- -Clear Width 10'-0" with 2'-0" buffer each side
- -Clear Height 10'-0"

## Multipurpose Trail

- -Clear Width 6'-0" with 2'-0" buffer each side
- -Clear Height 8'-0"




20'-0"

Private Residential Drive



Multipurpose Trail



30'-0"

Main Entrance Roadway

IRG
Amherst
LLC



Marina District design intent



Marina District design intent



Marina District design intent



Marina District design intent



Marina District design intent













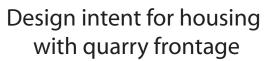














Vicinity Map



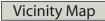










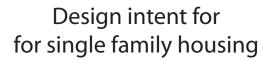


























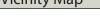








Design intent for housing and stables along Beaver Creek and adjacent to Quarry 4













Location Map

<sup>2007®</sup> All ideas, arrangements, and plans indicated or represented by the above drawings are property of **ka** inc. and were created for the sole use in connection with the specified project. No part of the drawings, arrangements, or ideas therein shall be duplicated or used in whole or part for any other purpose whatsoever without the expressed written permission of **ka** inc.



















IRG
Amherst
LLC











Location Map

