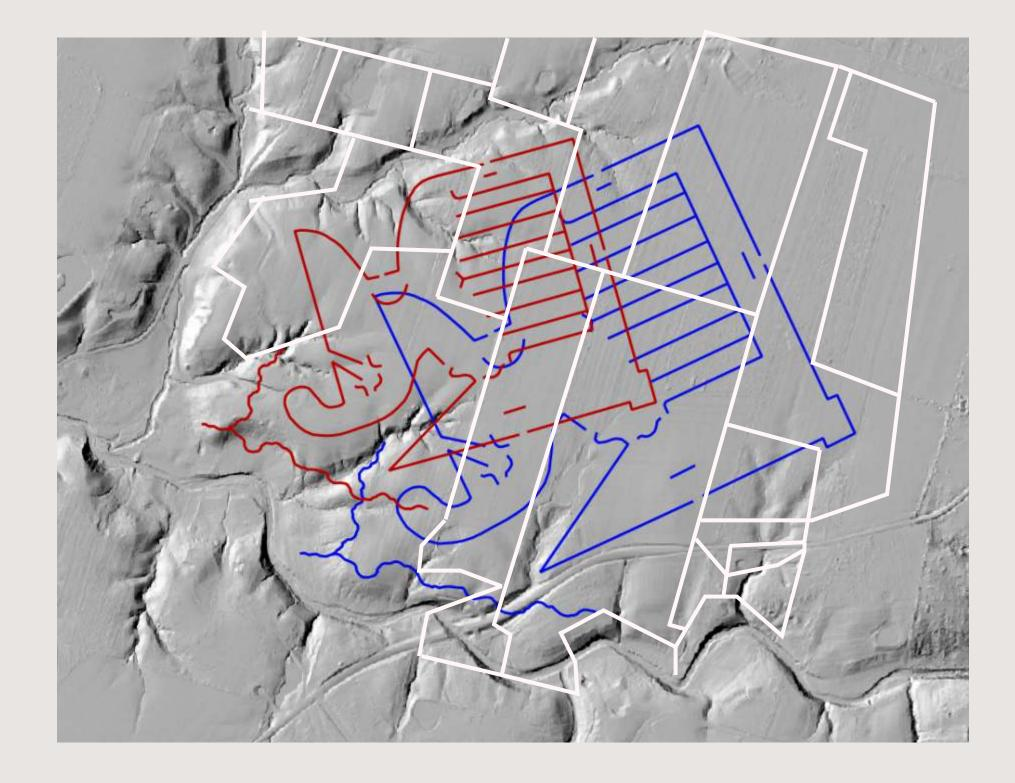
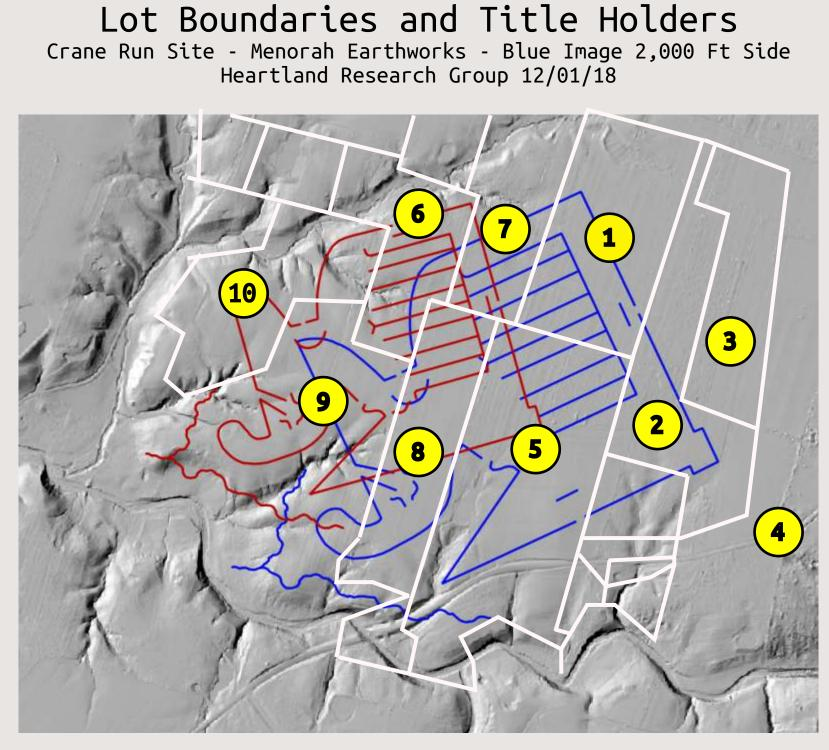


he Virginia Military District was approximately 4.2 million acres of land in Ohio which was reserved by Virginia as payment in lieu of cash for its veterans of the American Revolutionary War. William Lytle's father was an officer in George Washinton' army. William Lytle made an important amount of money with the Virginia Military District. The possibility of Crane Run as the site for the Menorah Earthworks is increased because in 1803 Lytle owned Land Parcel M.S. 4247. It seems that his 1803 Map, which he showed to President Thomas Jefferson, was drawn from earthworks which were on his land. GPS Coordinates for site are 39.072232,-84.021498.

- John Lefgren, 11/29/18





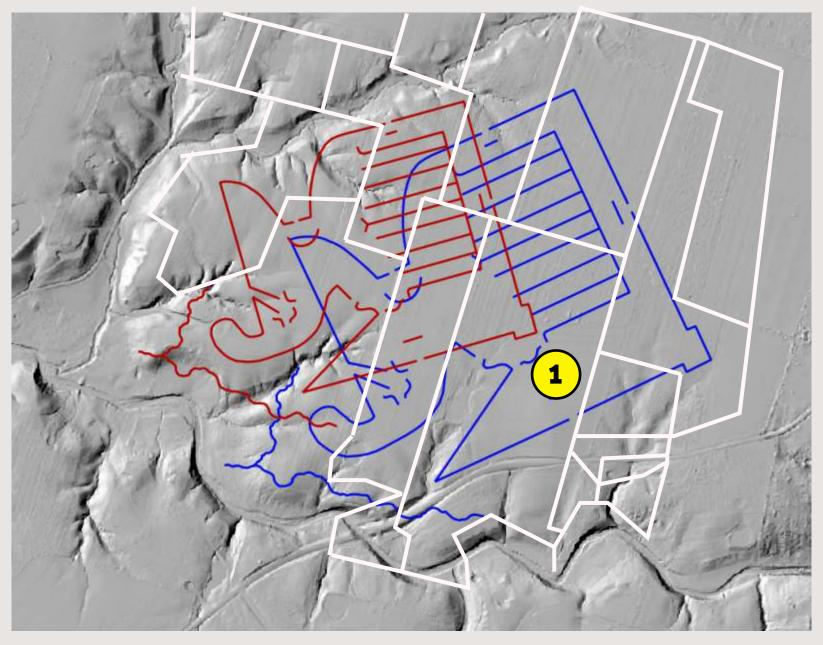



Lot	Title Name	Title Address		Acres
1	Melanie S. Dopp Trustee	3749 Glancy Greenbush Road	Williamsburg OH 45176	35.07
2	Steve & Loretta Mezger Farms LLC	2947 State Route 286	Williamsburg OH 45176	29.452
3	Brassell James C. Jr, Et Al	4253 State Route 131	Fayetteville OH 45118	22.252
4	Bailey Ival L. & Marlene S.	3792 Glancy Greenbush Rd	Williamsburg OH 45176	40.06
5	Deel R. Trustee & Deel Marily J. Trustee	5 Pebblestone Court	Milford OH 45150	60.01
6	Lamar Joseph D. & Pamela S.	4456 Ireton Road	Williamsburg OH 45176	22.221
7	Dopp Melanie S. Trustee	3749 Glancy Greenbush Road	Williamsburg OH 45176	24.988
8	Kirk John R. Trustee	4317 Dela Palma Drive	Williamsburg OH 45176	25.28
9	MSM	PO Box 526	Williamsburg OH 45176	62.541
10	Snell Charles R & L	4466 Ireton Road	Williamsburg OH 45176	28.09

SCAN 1

SENSYS Magnetic Image from Crane Run Site 12/15/18 Menorah Earthworks Blue Image 2,000 Ft Side

## No Sign of Any Man-Made Destruction in Soil





SCAN 2

SENSYS Magnetic Image from Crane Run Site 12/15/18 Menorah Earthworks Blue Image 2,000 Ft Side

## Signs of Man-Made Destruction in Soil

