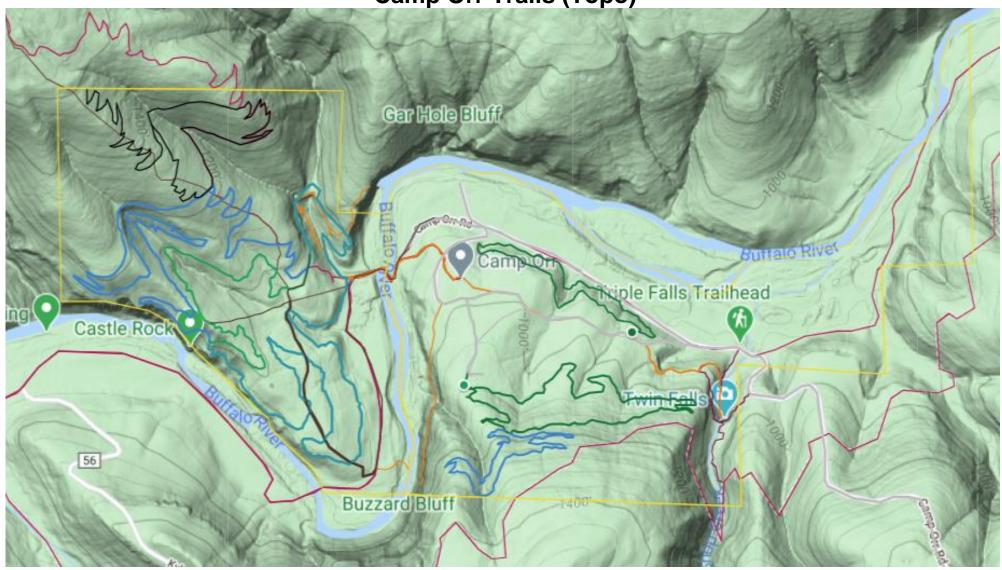
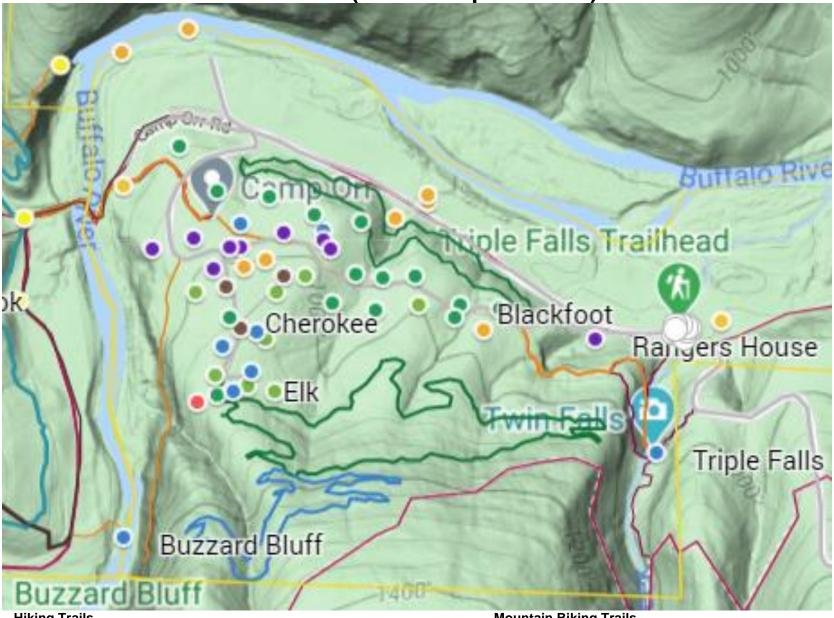
Camp Orr Trails (Topo)



Camp Orr property Boundaries = Yellow
Buffalo River Trails = Red
Triple Falls Trails = Dark Red
Mountain Biking Trails = Green, Blue, and Black
Hiking Trails = Orange
Old Logging Roads = Brown

East Side (Main Camp Orr Area)



Hiking Trails

0.13 Miles (665 ft) Parking to Bottom of Falls

0.19 Miles (1,024 ft) Trail to Top of Falls

0.14 Miles (742 ft) Top of Falls to BRT

0.64 Miles - Flagpole to Bottom of Twin Falls

Mountain Biking Trails

0.91 Miles - Green Lower Bike

1.34 Miles - Green Upper Loop

0.94 Miles - Blue East Bike

0.68 Miles – Rd Through Camp to Upper East Trails

0.83 Miles - Rd Triple Falls Parking to River Crossing

0.62 Miles - Rd Upper East to River

5.32 Miles on East Side

West Side – Camp Orr Trails (Ultimate Adventure)



Hiking Trails

0.52 Miles – Living History to Flagpole 1.62 Miles – Kyles to Flagpole

Mountain Biking Trails

1.94 Miles – Blue Lower West

0.90 Miles - Blue Connector

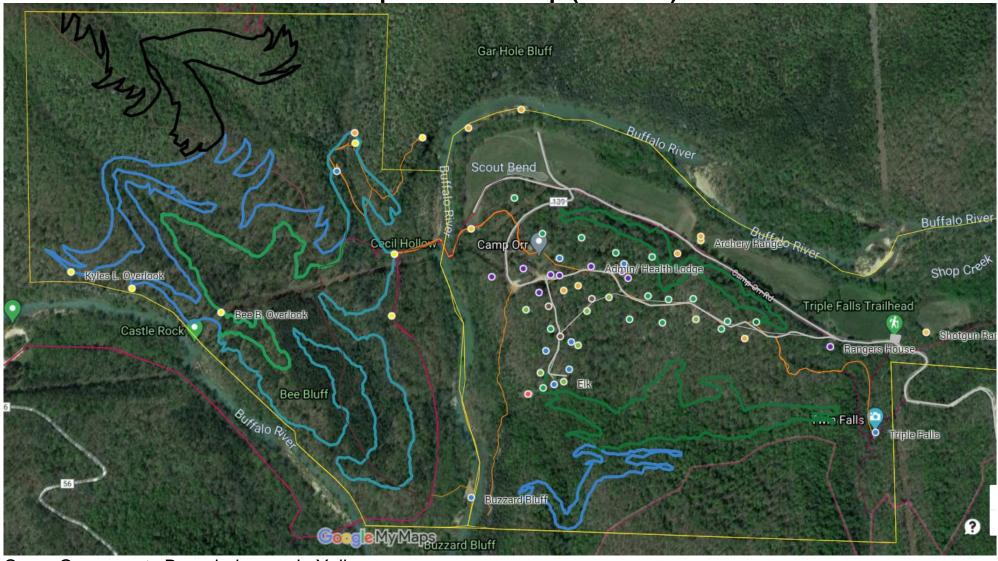
2.15 Miles – Blue Upper West

1.06 Miles - Black Bike Trail

<u>0.63 Miles – Black Out & Back</u> (no loop)

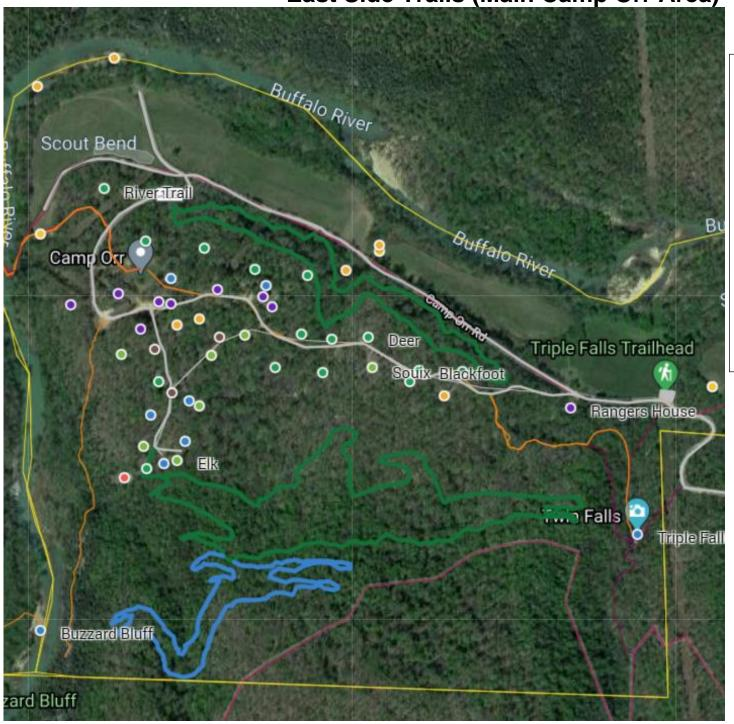
6.68 Miles on West Side

Camp Orr Trails Map (Satellite)



Camp Orr property Boundaries are in Yellow
Buffalo River Trails are in Red
Triple Falls Trails in Dark Red
Mountain Biking Trails are in Green, Blue, and Black
Hiking Trails in Orange
Old Logging Roads in Brown

East Side Trails (Main Camp Orr Area)



Hiking Trails

0.13 Miles (665 ft) Parking to Bottom of Falls 0.19 Miles (1,024 ft) Trail to Top of Falls 0.14 Miles (742 ft) Top of Falls to BRT 0.64 Miles – Flagpole to Bottom of Twin Falls

Mountain Biking Trails

0.91 Miles – Green Lower Bike

1.34 Miles - Green Upper Loop

0.94 Miles - Blue East Bike

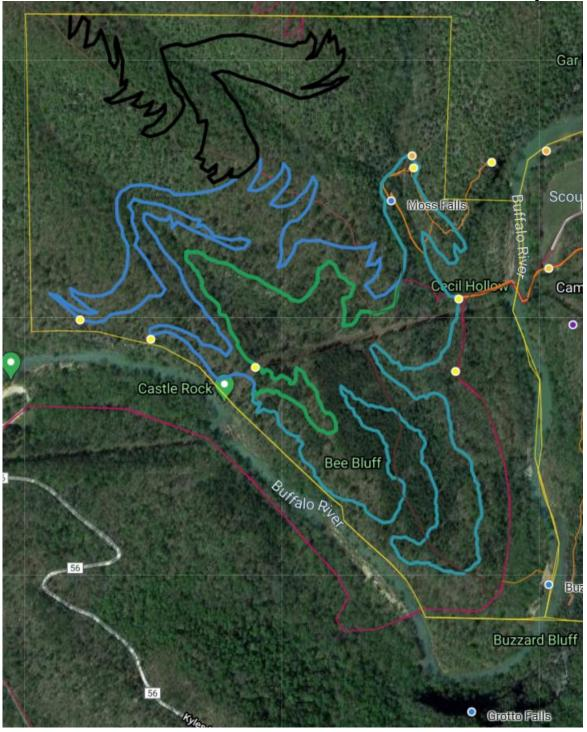
0.68 Miles – Rd Thru Camp to Upper Trails

0.83 Miles – Rd T. Falls to River Crossing

0.62 Miles - Rd Upper East to River

5.32 Miles on East Side

West Side - Camp Orr Trails



Hiking Trails

0.52 Miles – Living History to Flagpole 1.62 Miles – Kyles to Flagpole

Mountain Biking Trails

1.94 Miles – Blue Lower West

0.90 Miles - Blue Connector

2.15 Miles - Blue Upper West

1.06 Miles – Black Bike Trail

<u>0.63 Miles – Black Out & Back</u> (no loop)

6.68 Miles on West Side