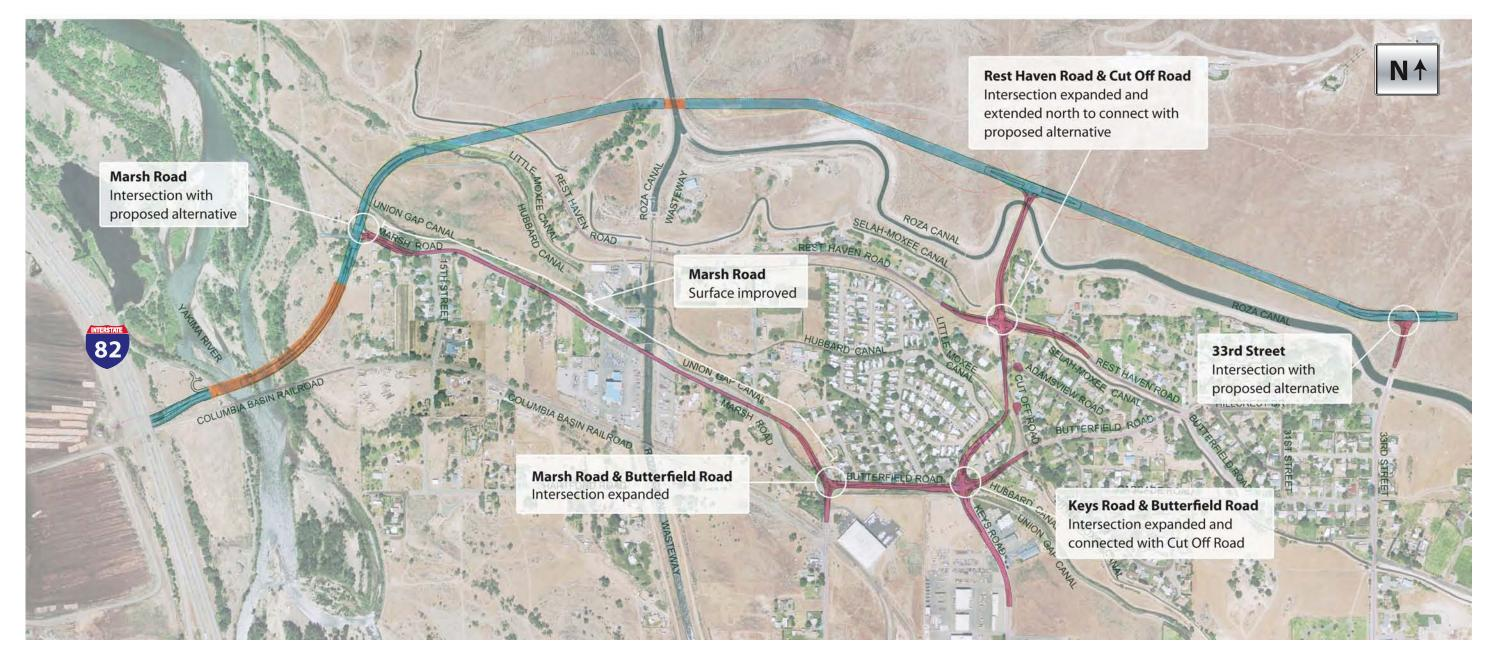
East-West Corridor Project Final Alignment Alternatives Study

Appendix I Alternatives Alignments – Suggested Improvements to Existing Roadway Network

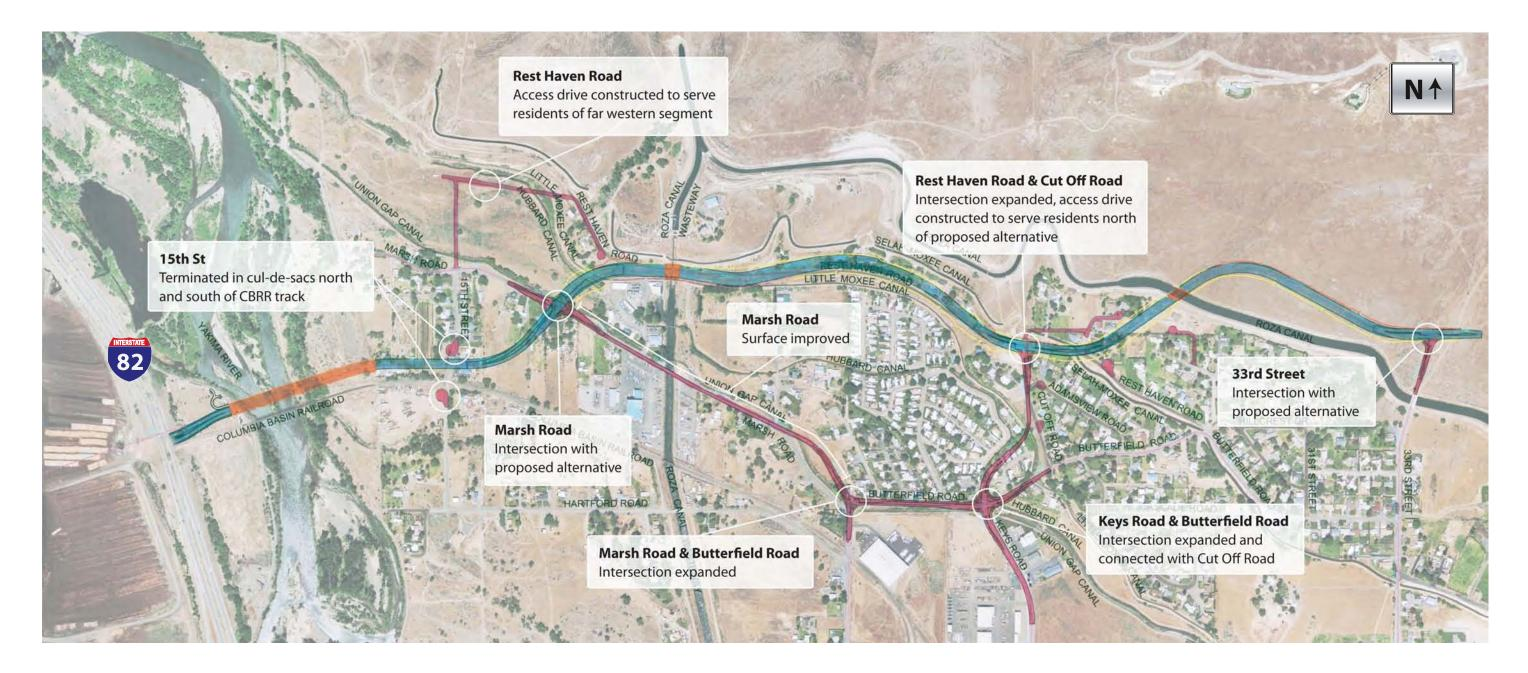


Proposed roadway

Proposed bridge

Suggested improvements to existing roadway network

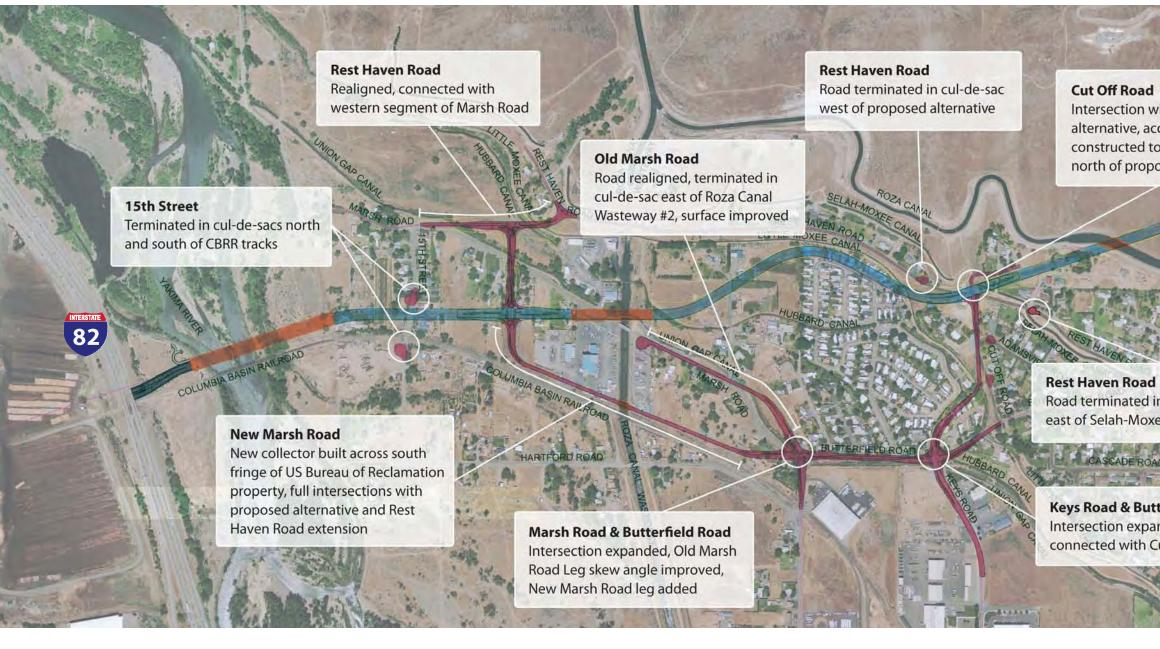
Yakima County Department of Public Services East West Corridor Project Final Alignment Alternatives Study Yakima County, Washington



Proposed roadway

Proposed bridge

Suggested improvements to existing roadway network



Proposed roadway

Proposed bridge

Suggested improvements to existing roadway network

Yakima County Department of Public Services East West Corridor Project Final Alignment Alternatives Study Yakima County, Washington

Cut Off Road

Intersection with proposed alternative, access drive constructed to serve residents north of proposed alternative

1

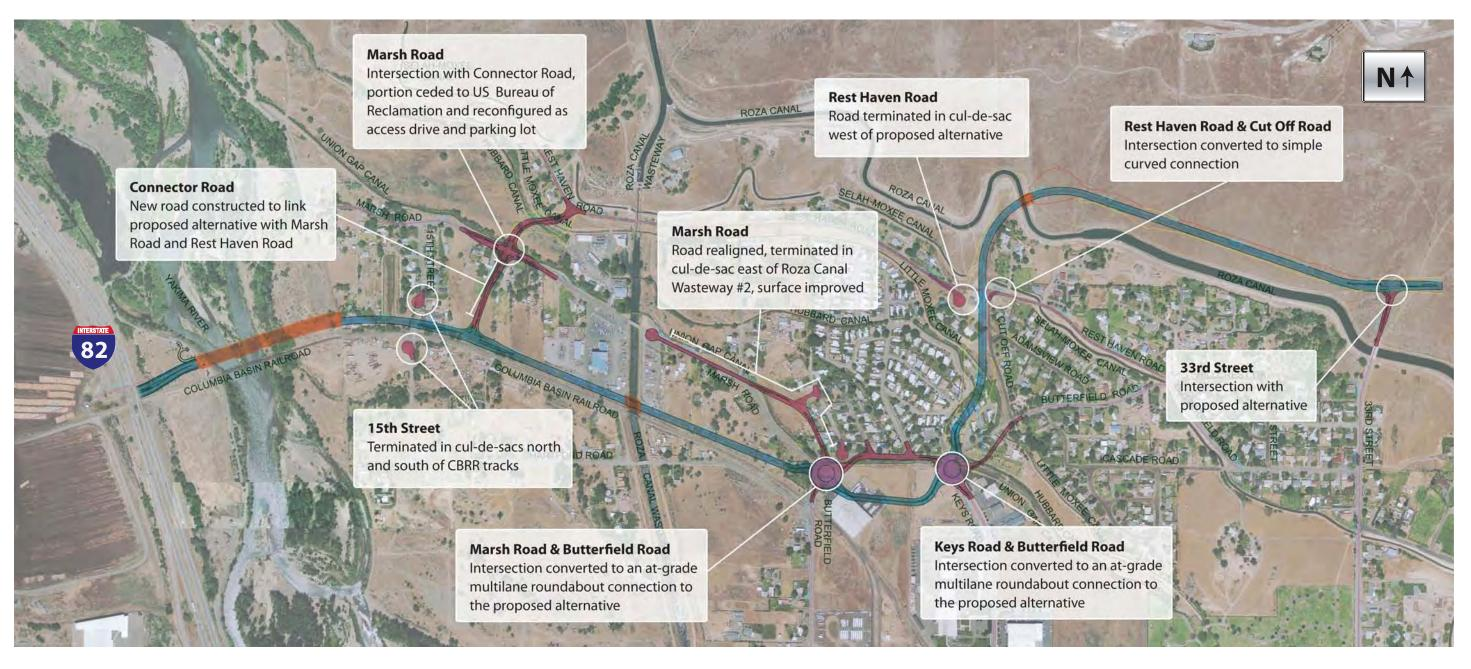
fred 1

NT

Road terminated in cul-de-sac east of Selah-Moxee Canal

Keys Road & Butterfield Road Intersection expanded and connected with Cut Off Road

33rd Street Intersection with proposed alternative



Proposed roadway

Proposed bridge

Suggested improvements to existing roadway network