EXAMPLE SOUTHWEST RANCH & FARM SALES PRESENTS



138 +/- Acre Atoka McEntire Ranch \$5,000 per acre

Oklahoma Cattle and Hunting Land

Information in this brochure is from sources deemed reliable, but no warranty or representation is made as to the accuracy by the seller or its agents. The seller and its agents expressly disclaim any liability for errors, omissions or changes regarding any information provided for this sale.

Property Description

Acres: $138 \pm \text{Acres}$.

Price: \$ 5,000 per acre.

Animal Units: 50 steers.

Terms: No owner financing.

Location: Atoka County, 10 miles south of Kiowa, OK. 30 miles south of McAlester, OK. 15 miles north of Atoka, OK.

Comments: Over ½ mile of Highway 69/75 frontage, one of the busiest roads in Oklahoma. Great views from ridgetops. Mostly open with scattered trees.

Water: 3 ponds, rural water, and electricity available next door.

Terrain: Rolling hills and excellent views.

Fences: Good barbed wire fences.

Grasses: Native grasses.

Game: Whitetail deer, hogs, and some wild turkeys.

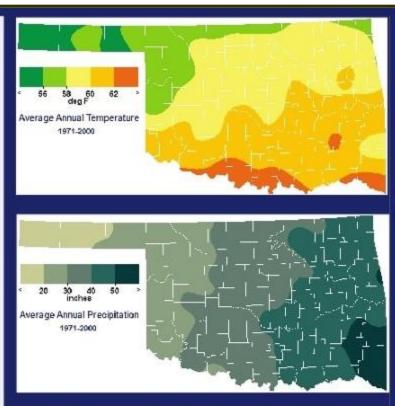
When buying property, offered by Southwest Ranch & Farm Sales, the buyer's agent, if applicable, must be identified on first contact and must be present at initial showing of the property in order to participate in real estate commission. If this condition is not met, fee participation, if any, will be at sole discretion of Southwest Ranch & Farm Sales.

For more information on this Oklahoma Cattle and Hunting Land please contact Southwest Ranch & Farm Sales at (972) 542-8511.



TEMPERATURE

Average Annual: 62 degrees Average Maximum: 73 degrees Average Minimum: 51 degrees Highest: 113 degrees (Atoka, August 16, 1943) Lowest: -8 degrees (Atoka, February 2, 1951) Days of 90 Degrees or Higher: 74 Days of 20 Degrees or Lower: 15



PRECIPITATION

Average Annual: 46.57 inches Days With Precipitation: 76 Wettest Year: 80.98 inches in 1990 Driest Year: 20.38 inches in 1963 Greatest Daily Rainfall: 8.10 inches (Atoka, July 13, 1927)

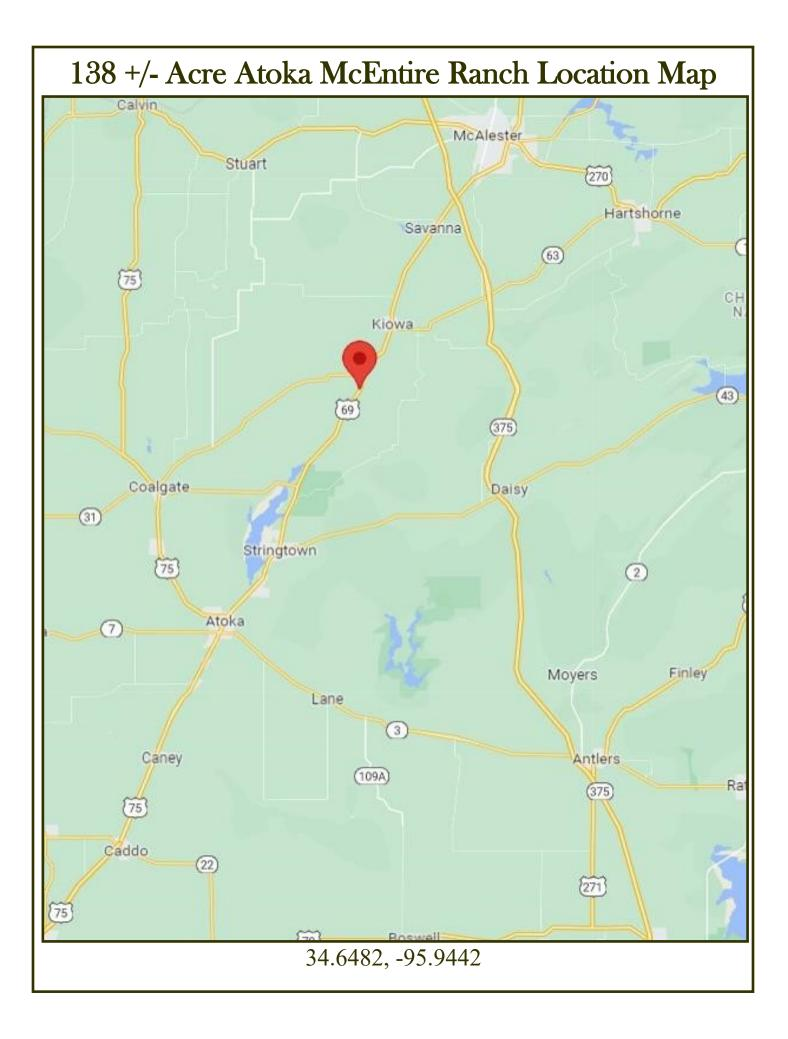
OTHER FACTS

Average Wind Speed: 6 mph Sunshine: 50- 75% Average Humidity: 73% Thunderstorm Days: 54 Hail Events: 3 per year Tornadoes (1950-2003): 31

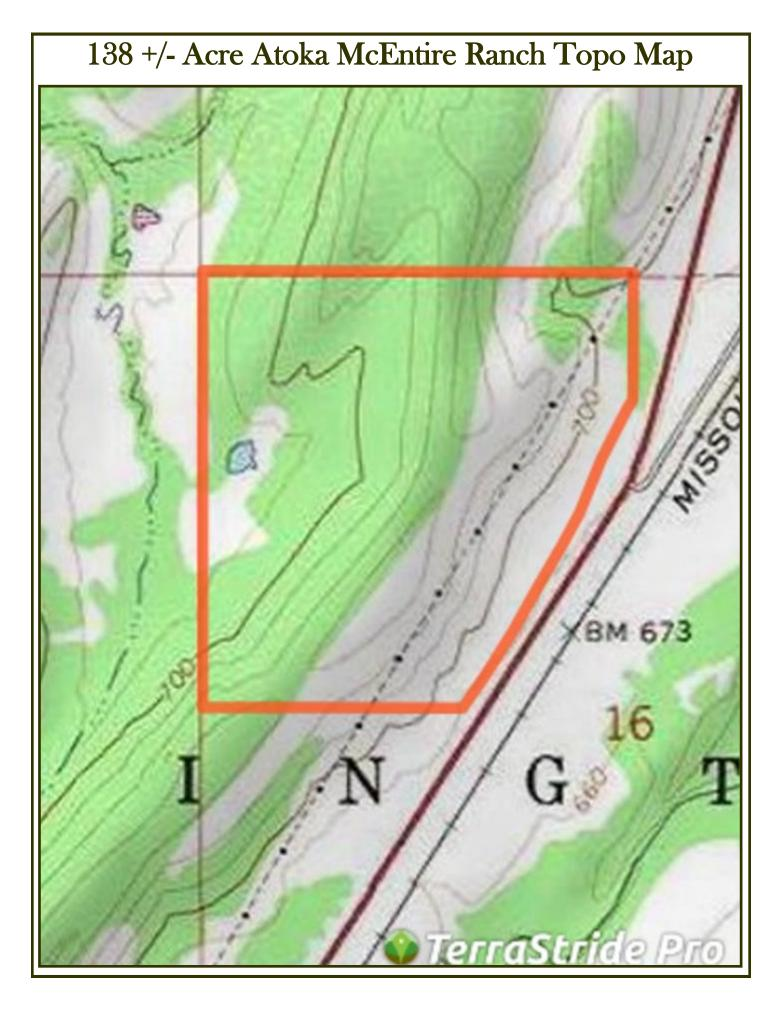
WINTER WEATHER

Average Annual Snowfall: 2.9 inches Days with snow on ground: 1 Greatest Seasonal Snowfall: 22.0 inches (1977-1978) Greatest Daily Snowfall: 8.0 inches (Daisy, January 7, 1988) Last Freeze in Spring: March 30 First Freeze in Autumn: November 6 Growing Season: 220 Days


























Ranch and Farm Sales with a Difference

Southwest Ranch & Farm Sales; Your Experts in Ranch Real Estate



Jim Long grew up in Mt. Vernon, Texas and has lived in East Texas all his life. After graduating from The University of Texas in Austin, he and his wife, Sara, moved to McKinney and have lived there ever since.

Jim began selling real estate in 2000 and received his Texas broker license in 2004 and his Oklahoma broker's license in 2005. He grew up in a family that raised cattle and continues to raise cattle himself.

The dynamics of land have changed drastically in the last 10 years, especially the value. Staying abreast of the market is crucial in our business and we make every effort to be the most knowledgeable company out there.

Jim Long is a licensed Real Estate Broker with the Oklahoma Real Estate Commission and Texas Real Estate Commission.



Scott Johnston is a native of Oklahoma where he has lived his entire life. He currently lives in Velma, Oklahoma with his wife Christi Johnston. Scott's passion for hunting and fishing led him to guiding hunters for the past 25 years. Scott is knowledgeable on the features you want for your hunting land, farm or cattle ranch. Give Scott a call if you are looking to buy or sell property in Central or Southwest Oklahoma.

Scott Johnston is a licensed Real Estate Sales Associate with the **Oklahoma Real Estate Commission.**

Cattle Ranches, Farm Land, Hunting Properties, and Recreational Properties, 1031 Exchanges.

> Call us at (972) 542-8511 or check out our website at www.swranchsales.com