



This property to be sold by 'Sealed Bid Auction'

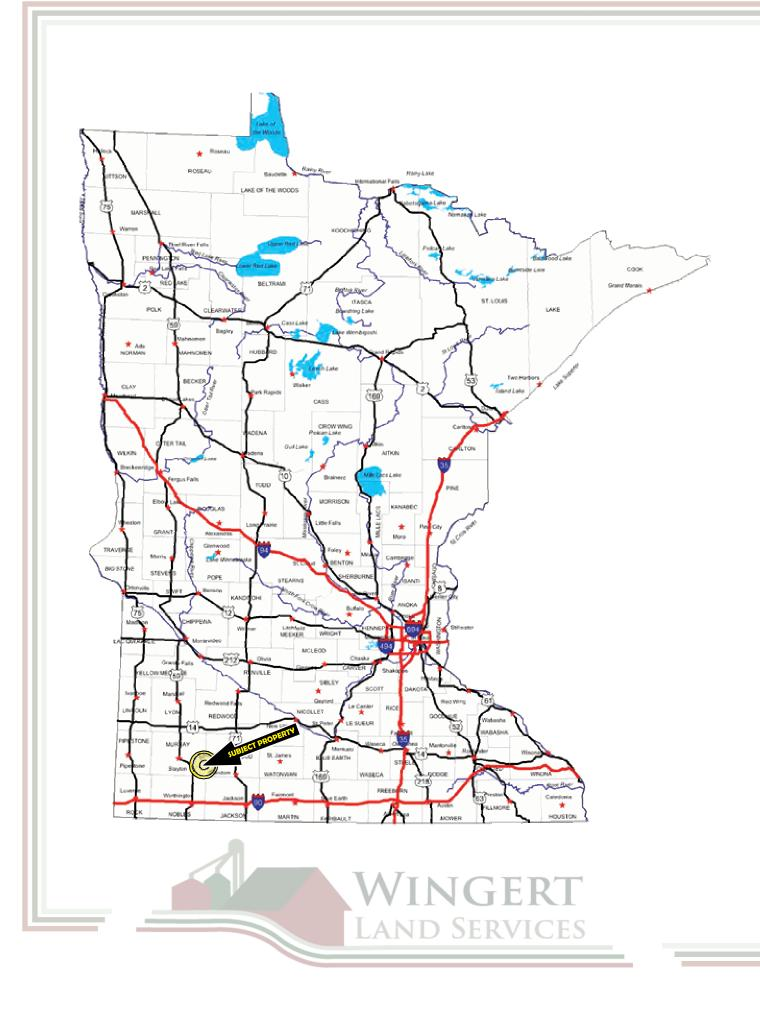
Owner:	Deutschman Family Farm
Date & Time:	Friday, November 17, 2023 @ 11 a.m.
Attorney:	Dan Birkholz, Birkholz & Associates, LLC, Mankato, MN
Location:	4H Building at the Fair Grounds,
	3048 Broadway Avenue, Slayton, MN 56172
Note:	See 'Sealed Bid Information' page in the back of this brochure for more details.
	Only registered bidders may attend. Must be registered prior to auction date.

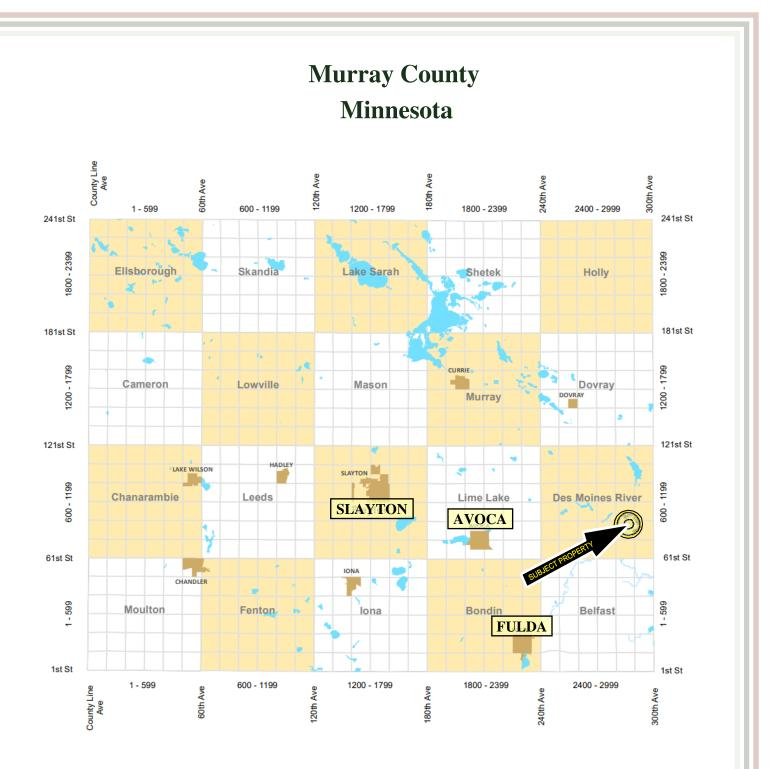
For Additional Information, contact: Chuck Wingert, ALC Auctioneer #07-53 Direct: 507-381-9790 www.WingertLandServices.com

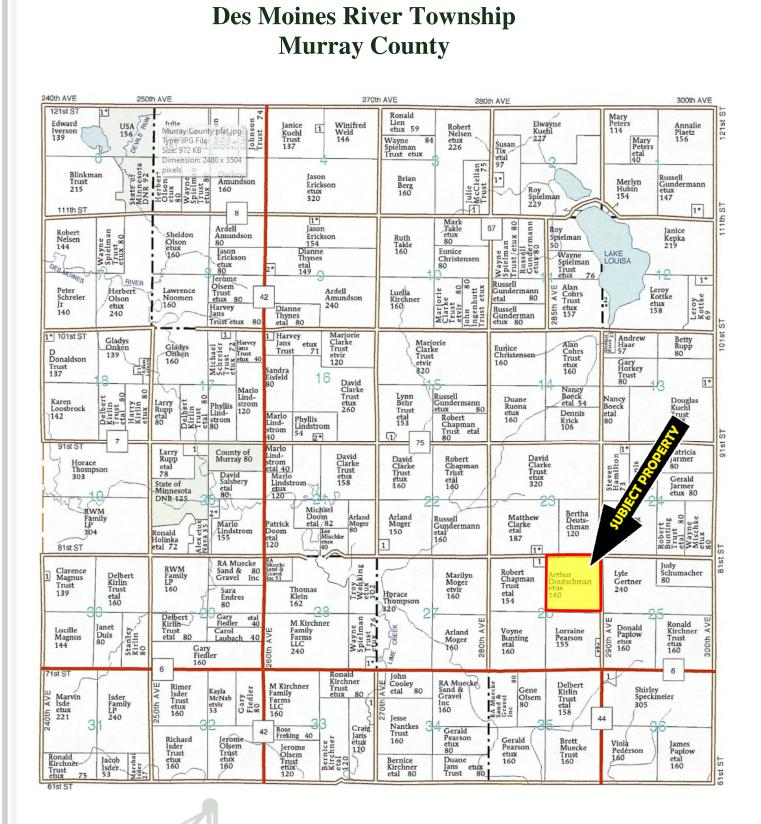


WINGERT

LAND SERVICES

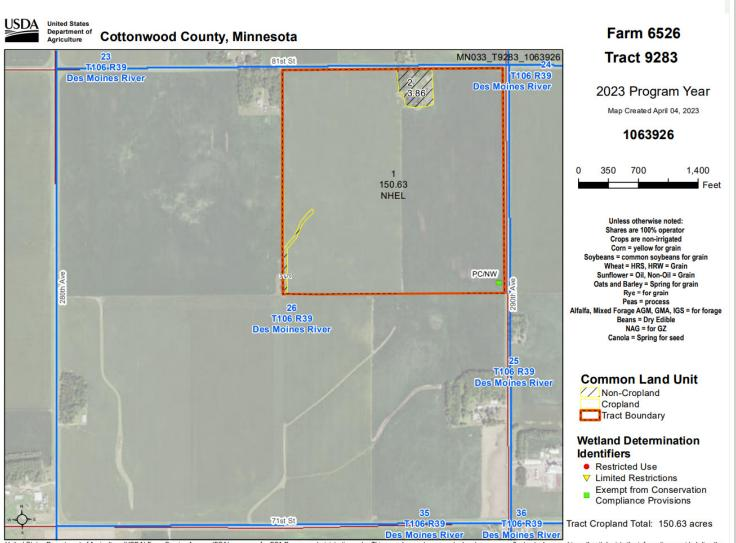







WINGERT LAND SERVICES

FSA Aerial/Information



United States Department of Agriculture (USDA) Farm Service Agency (FSA) maps are for FSA Program administration only. This map dees not represent a legal survey or reflect actual ownership; rather it depicts the information provided directly from the producer and/or National Agricultural Imagery Program (NAIP) imagery. The producer arecepts the data 'as is' and assumes all risks associated with its use. USDA-FSA assumes no responsibility for actual or consequential damage incurred as a result of any user's reliance on this data outside FSA Programs. Wetland identifiers do not represent the size, shape, or specific determination of the area. Refer to your original determination (CPA-026 and attached maps) for exact boundaries and determination or contact USDA Natural Resources Conservation Service (NRCS). This map displays the 2021 NAIP imagery.





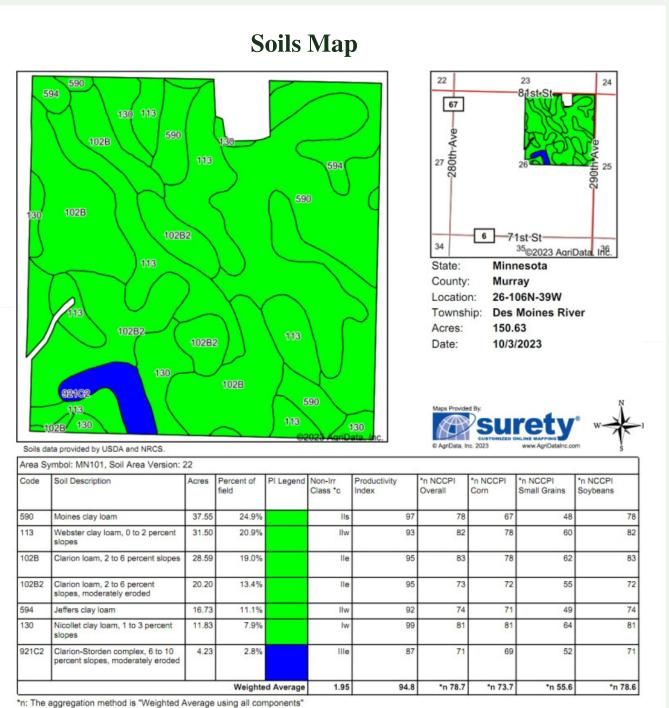
PROPERTY INFORMATION

DESCRIPTION:	Lots 1 & 2 – NE1/4 Section 26, T106N-R39W (Des Moines River Township, Murray County, Minnesota)		
TAX ID #:	05-026-1101		
REAL ESTATE TAXES:	2023 Estimated Ag Non-Homestead taxes Special Assessments Total Estimated Tax & Specials		= \$4,368.00 = \$ 28.00 = \$4,396.00
FSA INFORMATION:	Total acres FSA Tillable Corn Base Acres Corn PLC yield Soybean base acres Soybean ARC CO. yield	= 160+/- acres =150.63+/- ac =76.10+/- acres =152+/- bushe = 74.50+/- acr = 43+/- bushe	res es els res
2023 RENT INFO:	Seller will receive all 2023 rent income and pay all real estate taxes and special assessments due and payable for 2023.		
SOIL DESCRIPTION:	Nicollet Clay loam, Clarion Loam, Webster Clay Loam, Moines Clay Loam, Jeffers Clay Loam, Clarion-Storden Complex. See Soil Map.		
CPI:	Crop Productivity Index = 94.8		
TOPOGRAPHY:	Level to s rolling		
DRAINAGE:	Outlet: Open ditch in northeast corner, numerous private outlets. Tile: Private mains and random tile. See Tile Map		
NRCS CLASSIFICATION ON TILLABLE ACRES:	PC/NW-Prior Converted/No V	Vetland, NHEL-N	No Highly Erodible Lands.
BUILDINGS:	The house is abandoned and uninhabitable. Sellers Disclosure Alternatives information will be furnished upon request. There is a functioning well on the property. Numerous sheds, barn and buildings.		

WINGERT LAND SERVICES, INC stipulated they are representing the Seller exclusively in this transaction.

The information gathered for this brochure in its entirety is from sources deemed reliable, and cannot be guaranteed by Seller, Wingert Land Services, Inc., or its staff. Package is subject to prior sale, price change, correction or withdrawal. The buyer must make their own independent investigation of the property. The buyer is purchasing the property 'as is, where is''.





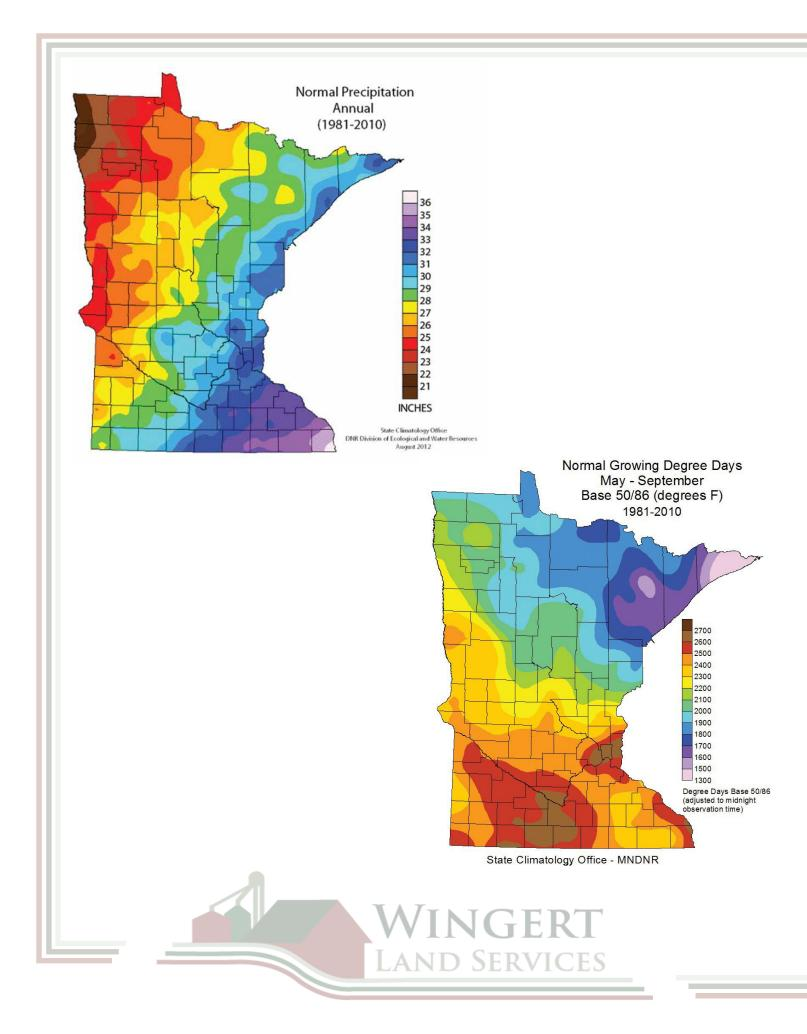
*c: Using Capabilities Class Dominant Condition Aggregation Method



This tile map is an approximation. No guarantee is made of tile condition, location, size, grade or depth.









SEALED BID AUCTION INSTRUCTIONS

Sealed Bid Location and Time:

4H Building at the Fair Grounds, 3048 Broadway Avenue, Slayton, MN 56172 Friday, November 17, 2023 @ 11 a.m.

Sealed Bid Instructions:

1. *Only registered bidders may attend. Must be registered prior to the auction date.* All potential buyers shall deliver or mail a sealed bid, postmarked by November 14, 2023 to:

Wingert Land Services 18928 Jasmine Road Mankato, MN 56001

- 2. The written bid shall state the *total price for total deeded acres*.
- 3. All persons submitting a written bid will be allowed to raise their bid after all bids have been opened.
- 4. The premise described herein will be sold "as is, where is".
- 5. Seller will retain the 2023 lease income and pay the real estate taxes and special assessments due and payable for 2023. Buyer will have possession after the 2023 crop is harvested.
- 6. The successful bidder or bidders will enter into a Purchase Agreement and shall pay as earnest money 10% of the successful bid on the day of auction.
- 7. A 2% Buyer Premium will be added to the final bid price to arrive at a final contract price.
- 8. The entire balance of the purchase price, without interest, will be due and payable on December 19, 2023 at which time marketable title shall be conveyed.
- 9. The Seller(s) reserves the right to reject any and all bids and to waive any irregularities in the bidding.
- 10. Announcements made the day of the auction take precedence over written material.

For additional information, contact: Charles 'Chuck' Wingert, ALC, Auctioneer #07-53 Cell: 507-381-9790 Email: <u>Charles@WingertLandServices.com</u> Website: <u>WingertLandServices.com</u>



REGISTRATION / BIDDING FORM

Bid Submitting Instructions:

• Write in your total price for total deeded acres for each parcel you would like to bid on

• Write in your name, address, telephone number and e-mail address

• All bids must be accompanied by a \$5,000 check (this check covers any and all parcels you wish to bid on) for earnest money made out to

Wingert Land Services Trust Account.

• *Only registered bidders may attend. Must be registered prior to auction date.* All potential buyers shall deliver or mail a sealed bid, postmarked by Wednesday, November 14th, 2023 to:

Wingert Land Services, Inc., Attn: Charles Wingert 18928 Jasmine Rd Mankato, MN 56001

Cell: 507-381-9790 Email: <u>Charles@WingertLandServices.com</u> Website: <u>WingertLandServices.com</u>

If you are unable to get postmarked bid in on time, call our office for other arrangements.

		ACRES	TOTAL BID AMOUNT (Nearest \$1,000)
	SUBJECT PROPERTY	160 ±	\$
NAME:			
ADDRESS:			
CITY / STATE / ZIP:			
E-MAIL ADDRESS:			

**IF you are the successful bidder the day of the auction, we will need the following information: (NOTE: We do not need this information in order for you to place a bid.)

Attorney and Lender's:

- Name
- Office Name & City
- Office Phone Number
- Email Address