We are pleased to present

Adrianna Evers Recreational Property 160.44 ± Acres

Cambria Township, Blue Earth County



This property to be sold by a 'Private Treaty' sale

Owners: Adrianna Evers

SALE PRICE: \$561,000

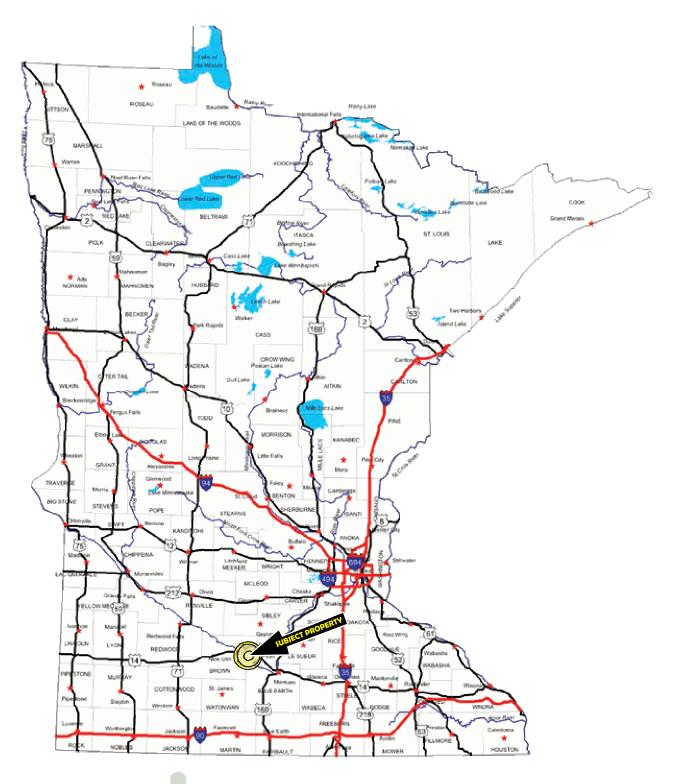
For Additional Information, contact: Chuck Wingert, ALC Auctioneer #07-53

Direct: 507-381-9790

www.WingertLandServices.com

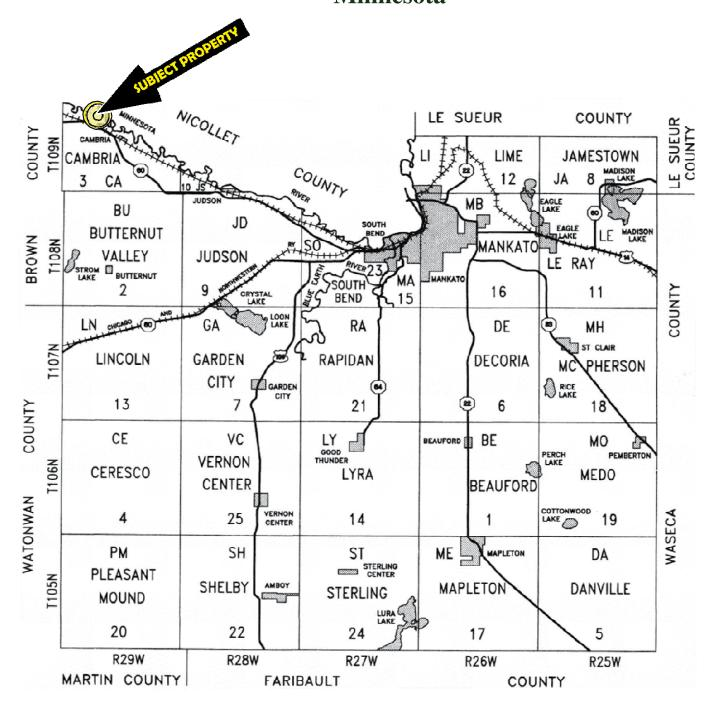




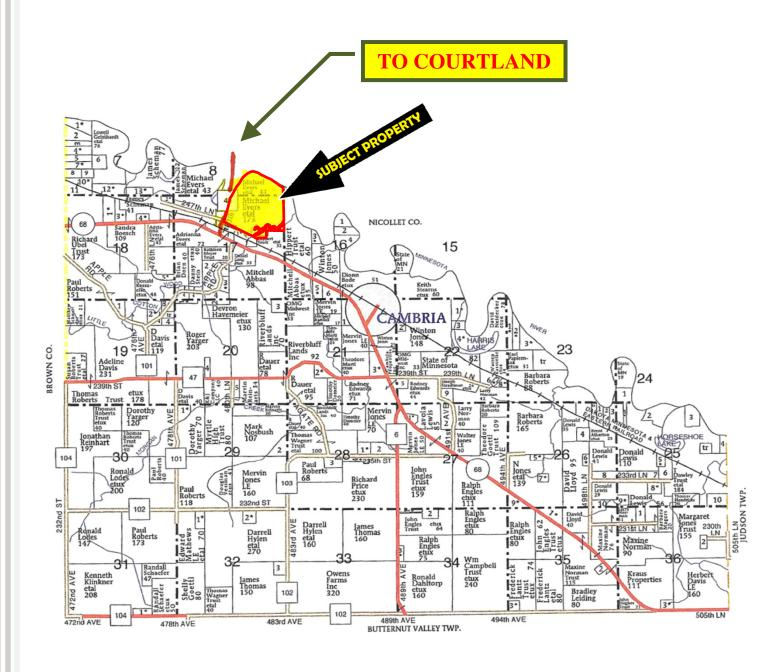




Blue Earth County Minnesota

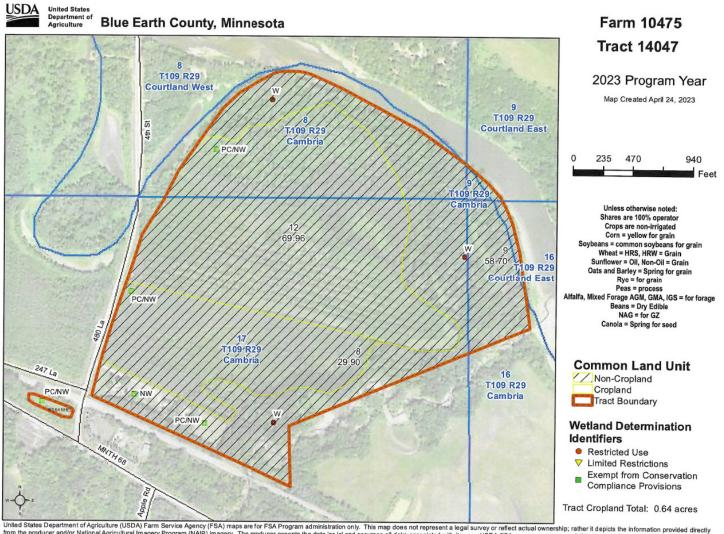


Cambria Township Blue Earth County



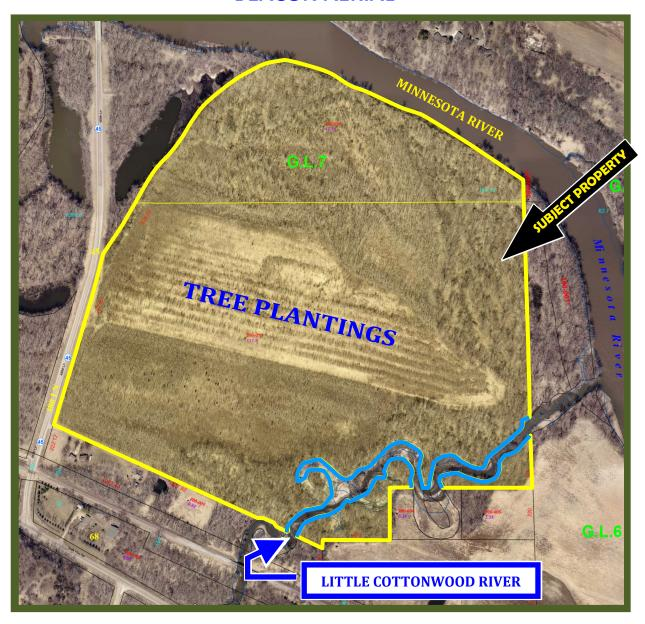


FSA Aerial/Information



United States Department of Agriculture (USDA) Farm Service Agency (FSA) maps are for FSA Program administration only. This map does not represent a legal survey or reflect actual ownership; rather it depicts the information provided directly from the producer and/or National Agricultural Imagery Program (NAIP) imagery. The producer accepts the data 'as is' an assumes all risks associated with its use. USDA-FSA assumes no responsibility for actual or consequential damage incurred as a result of any user's reliance on this data outside FSA Programs. Weltand identifiers do not represent the size, shape, or specific determination of the area. Refer to your original determination (CPA-026 and attached maps) for exact boundaries and determinations or contact USDA Natural Resources Conservation Service (NRCS). This map displays the 2021 NAIP imagery.

BLUE EARTH COUNTY BEACON AERIAL





PROPERTY INFORMATION

PROPERTY

CHARACTERISTICS: Prime hunting, fishing and recreational property. The Minnesota

River provides the northerly boundary of the property and the Little Cottonwood River runs through the south and east side of the

property.

DESCRIPTION: 117.80a in NE1/4 Section 17 T109N-R29W

42.74a in Govt Lot 7 and meandered riverbed adj Section 8

T109N-R29W

TAX ID: R32.01.17.200.013 - 117.80 acres

R32.01.08.400.005 - 42.74 acres

REAL ESTATEBoth parcels are classified as 2A-Agricultural Non-Homestead and

CLASSIFICATION: 2B-Rural Vacant Land/Non-Productive, Non-Homestead.

2023 REAL R32.01.17.200.013 - \$846.00 **ESTATE TAXES:** R32.01.08.400.005 - \$218.00

SWCD INFORMATION: 65 acres are enrolled in a perpetual Reinvestment in Minnesota

(RIM) Easement with the State of Minnesota, Board of Water and

Soil Resources. Document will be provided upon request. There is approximately another 32 acres enrolled in the RIM

Program but the documents were not available.

SOILS DESCRIPTION: Le Sueur loam, 1 to 3 percent slopes, Dorchester loam,

occasionally flooded, Lomax loam, 1 to 3 percent slopes, Oshawa silt loam, Alluvial land, gently sloping, Chaska loam. See Soil

Map.

CROP PRODUCTIVITY

RATING (CPI): 61.5

TOPOGRAPHY: Level to slightly rolling.

WINGERT LAND SERVICES, INC stipulated they are representing the Seller exclusively in this transaction.

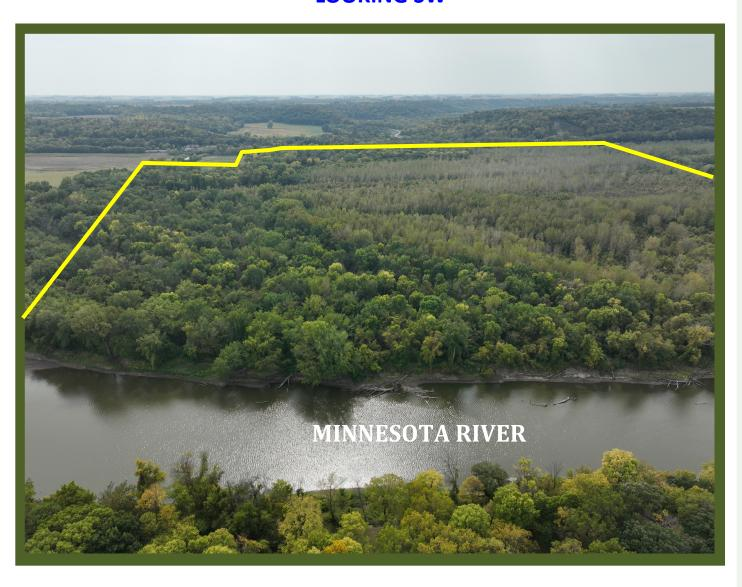
The information gathered for this brochure in its entirety is from sources deemed reliable, and cannot be guaranteed by Seller, Wingert Land Services, Inc., or its staff. Package is subject to prior sale, price change, correction or withdrawal. The buyer must make their own independent investigation of the property. The buyer is purchasing the property 'as is, where is'.

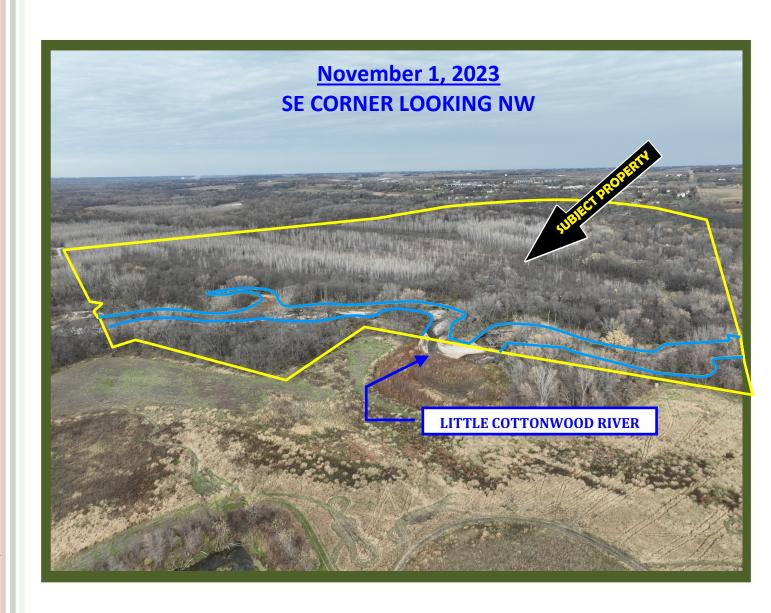
November 1, 2023 NW CORNER LOOKING SE





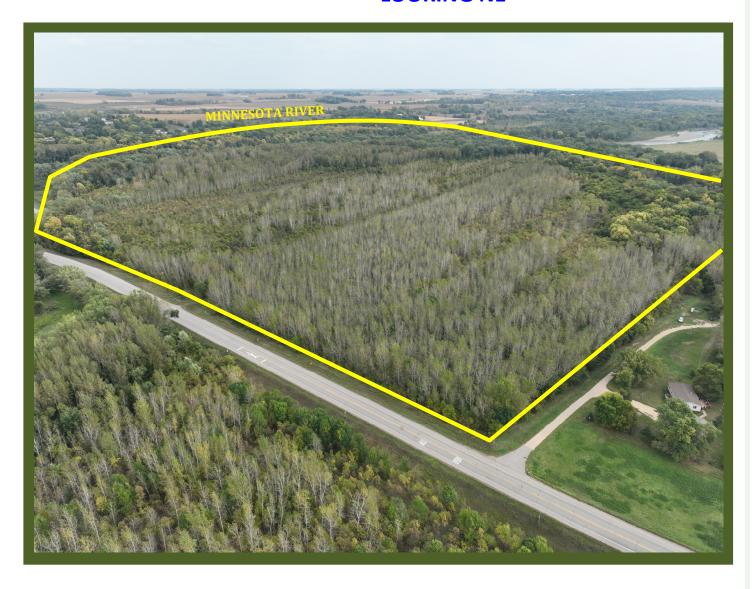
September 21, 2023 NE CORNER LOOKING SW








September 21, 2023 SW CORNER LOOKING NE




September 21, 2023 EAST SIDE OF PROPERTY LOOKING WEST – NOTE: TREE PLANTING

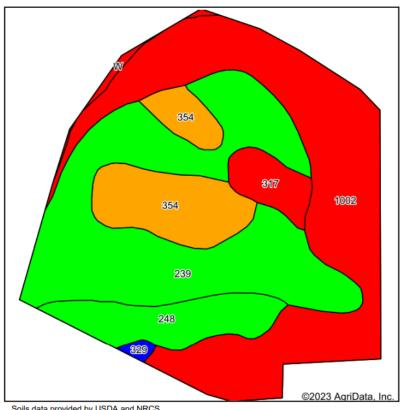


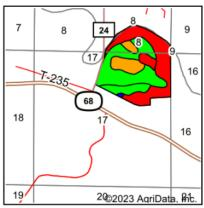


November 1, 2023 TYPICAL PHOTO OF LITTLE COTTONWOOD RIVER



Soils Map





State: Minnesota **Blue Earth** County: Location: 17-109N-29W Township: Cambria 154.36 Acres:

Date:



11/8/2023



Soils data provided by USDA and NRCS.

Area Symbol: MN013, Soil Area Version: 21

Area S	Area Symbol: MN103, Soil Area Version: 19									
Code	Soil Description	Acres	Percent of field	PI Legend	Non-Irr Class *c	Productivity Index	*n NCCPI Overall	*n NCCPI Corn	*n NCCPI Small Grains	*n NCCPI Soybeans
1002	Alluvial land, frequently flooded	58.39	37.8%		Vw	20	36	18	36	8
239	Le Sueur loam, 1 to 3 percent slopes	56.24	36.4%		lw	97	90	90	76	84
354	Dorchester loam, occasionally flooded	18.89	12.2%		llw	74	79	69	62	79
248	Lomax loam, 1 to 3 percent slopes	13.20	8.6%		1	98	75	75	59	52
317	Oshawa silt loam	5.91	3.8%		VIw	20	33	15	33	8
W	Water	1.00	0.6%			0				
329	Chaska loam	0.73	0.5%		llw	86	80	53	37	80
	Weighted Average				*-	61.5	*n 64.1	*n 55.3	*n 55.4	*n 48.4

- *n: The aggregation method is "Weighted Average using all components" *c: Using Capabilities Class Dominant Condition Aggregation Method
- *- Non Irr Class weighted average cannot be calculated on the current soils data due to missing data. Soils data provided by USDA and NRCS.



NOTES

