## We are pleased to present Jon Kietzer Farm 181.65 ± Acres Vernon Center Township, Blue Earth County



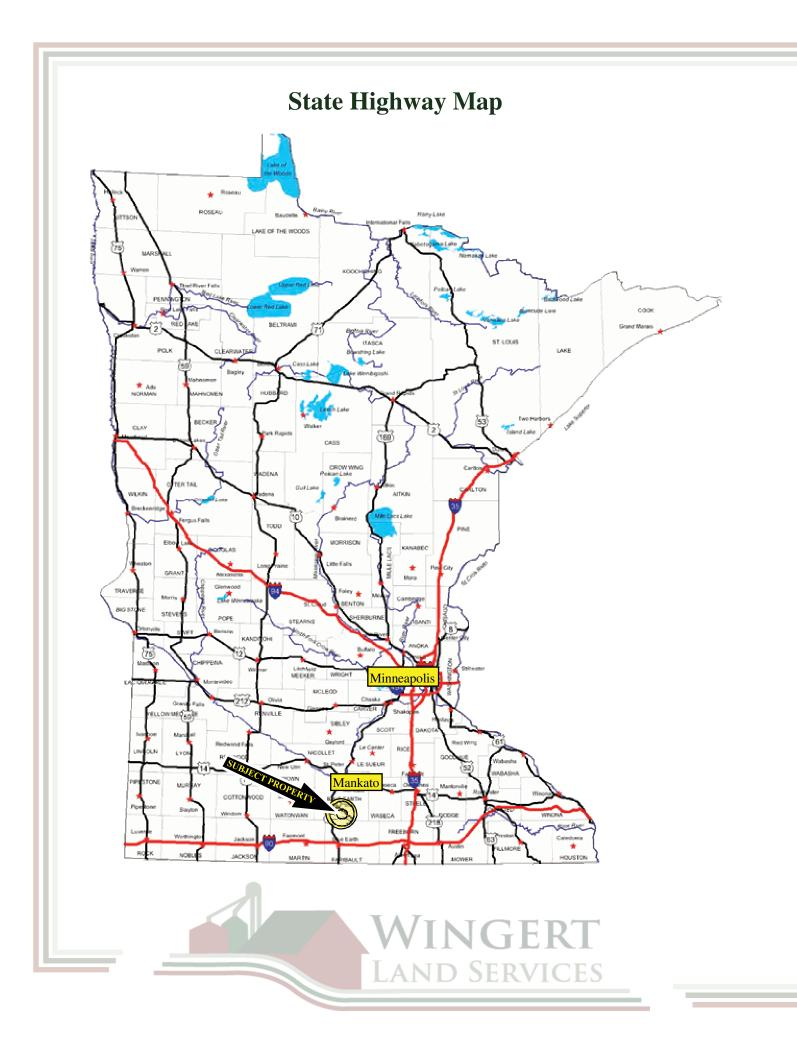
### This property to be sold by 'Sealed Bid Auction'

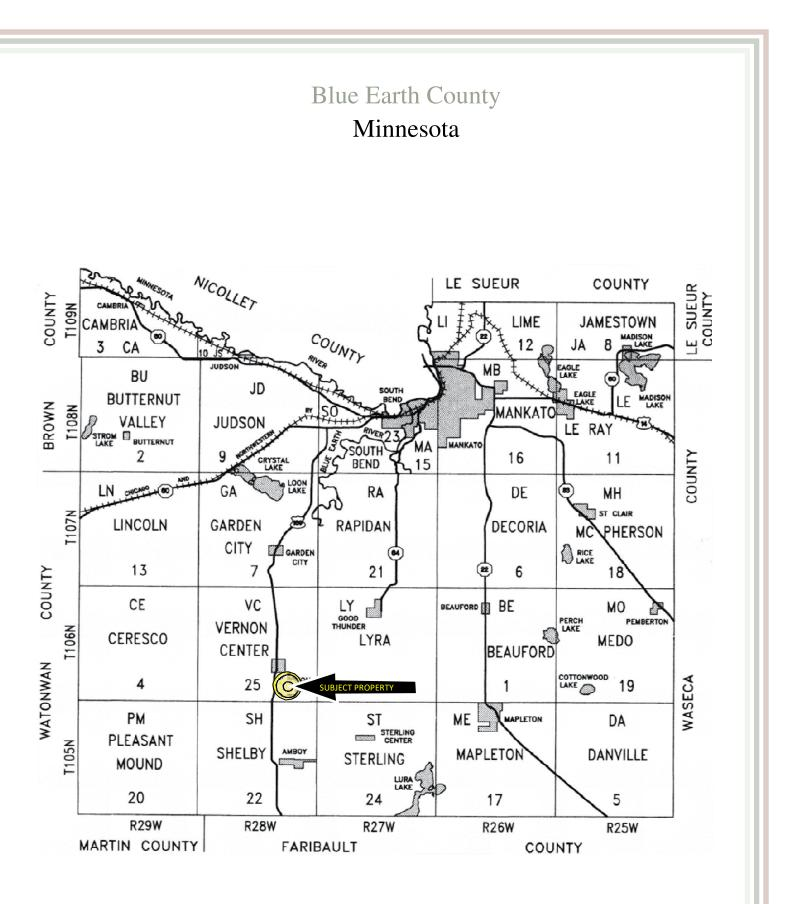
| Owner:       | Jon Kietzer Farm   |
|--------------|--|
| Date & Time: | Thursday, July 27, 2023 @ 11 a.m.  |
| Location:    | Snowbird Event Center,   |
|              | 224 State Hwy 30, Amboy, MN  |
| Note:        | See 'Sealed Bid Information' page in the back of this brochure for more details. |
|              | Only registered bidders may attend. Must be registered prior to auction date.    |

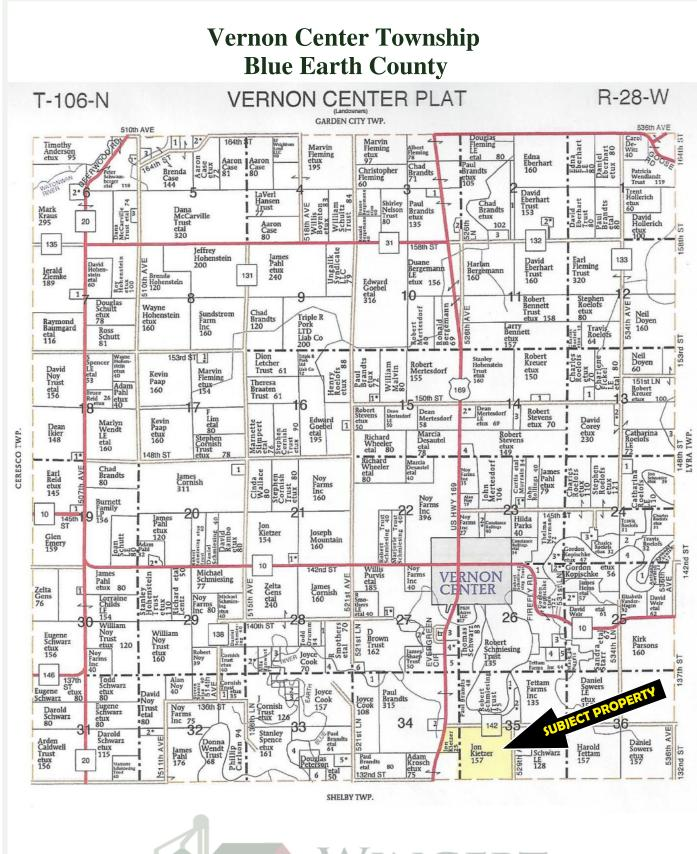
For Additional Information, contact: Glen Fladeboe, Auctioneer # 2720220042 Cell: 651-208-3262 Chuck Wingert, ALC Auctioneer #07-53 Direct: 507-381-9790





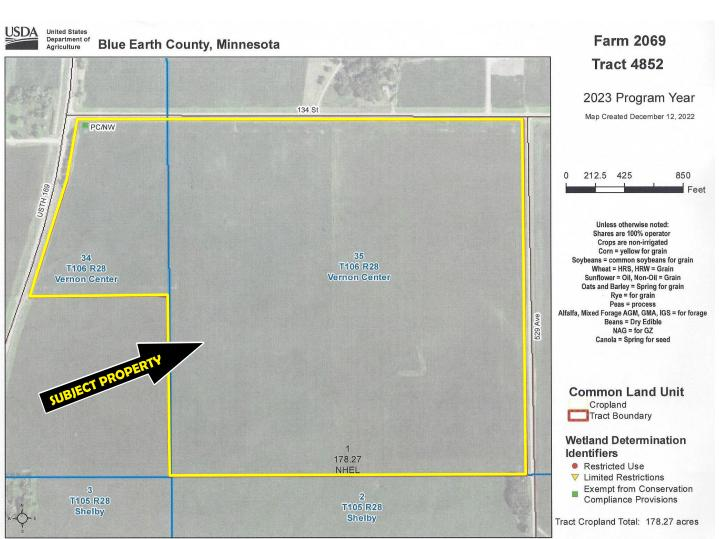







WINGERT Land Services

## **FSA Aerial/Information**



United States Department of Agriculture (USDA) Farm Service Agency (FSA) maps are for FSA Program administration only. This map does not represent a legal survey or reflect actual ownership; rather it depicts the information provided directly from the producer and/or National Agricultural Imagery Program (NAIP) imagery. The producer accepts the data is is and assumes all risks associated with its use. USDA-FSA assumes no responsibility for actual or consequential damage incurred as a result of any user's reliance on this data outside FSA Programs. Wetland identifiers do not represent the size, shape, or specific determination of the area. Refer to your original determination (CPA-026 and attached maps) for exact boundaries and determinations or contact USDA Natural Resources Conservation Service (NRCS). This map displays the 2021 NAIP imagery.



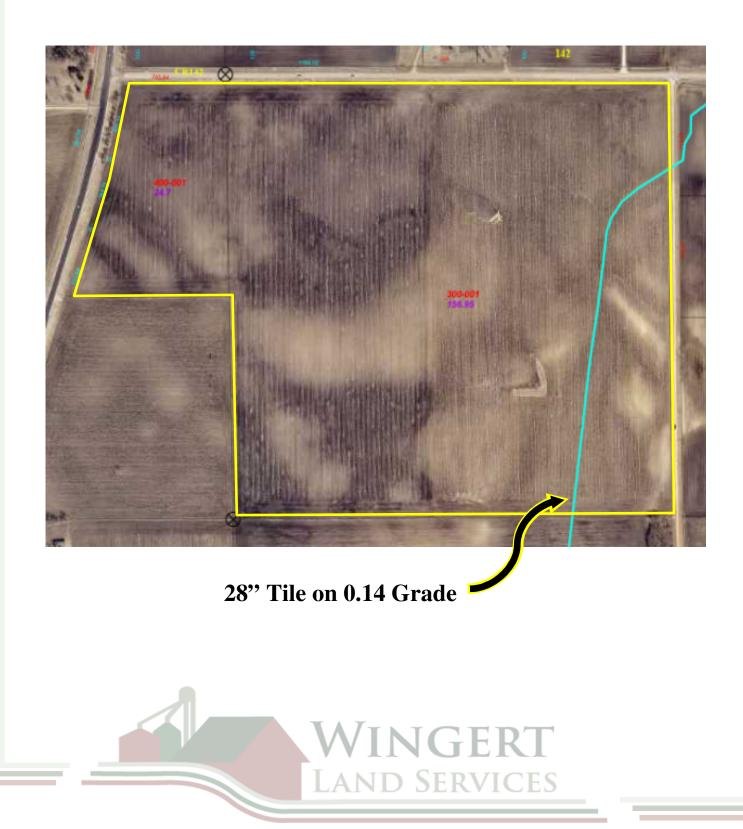
## **PROPERTY INFORMATION**

| DESCRIPTION:                                 | SW1/4 exc 3.05a Co. ROW Section 35 and NE1/4 of SE1/4 East of HWY exc 1.14a HWY ROW & exc .6a Co. ROW, Section 34, all in TI06N-R28W  |   |  |  |  |
|--|---|---|--|--|--|
| TAX ID #:                                    | R52.17.35.300.001 & R52.17.34.400.001   |   |  |  |  |
| REAL ESTATE TAXES:                           | 2023 Ag Non-Homestead tax<br>Special Assessment<br>Total 2023 Tax & Specials<br>Special Assessment paid in full after   | = \$8,701.36<br>= \$ 460.64<br>= \$9,162.00<br>2023 payment   |  |  |  |
| FSA INFORMATION:                             | Total acres<br>FSA Tillable acres<br>Com Base Acres<br>Com PLC yield<br>Soybean base acres<br>Soybean ARC CO. yield   | = 181.65<br>= 178.27+/- acres<br>= 88+/- acres<br>= 142+/- bushels<br>= 88+/- acres<br>= 43+/- bushel |  |  |  |
| 2023 RENT INFO:                              | Property is leased for 2023 crop year. Seller will retain the 2023 Lease income and pay the 2023 real estate taxes and specials.  |   |  |  |  |
| SOIL DESCRIPTION:<br>& CPI:                  | Guckeen silty clay loam, Mama silty clay loam, Lura silty clay,<br>Okoboji silty clay loam, Kamrar silty clay, Clarion-Storden<br>complex. Crop Production Index = 90.50 See Soil Map.                                  |   |  |  |  |
| <b>TOPOGRAPHY:</b>                           | Level to Rolling  |   |  |  |  |
| DRAINAGE:                                    | Outlets - Judicial Ditch # 40 - 28" tile (draining northeast). Private<br>outlet draining north, Private outlet drainage west. See County<br>Ditch Map. Tile - Numerous tile systems and random tiling See<br>Tile Map. |   |  |  |  |
| NRCS<br>CLASSIFICATION<br>ON TILLABLE ACRES: | PC/NW - Prior Converted/No Wetlands, NHEL - No Highly Erodible Lands.   |   |  |  |  |

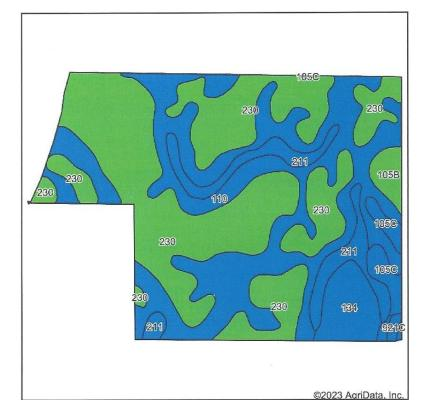
WINGERT LAND SERVICES, INC stipulated they are representing the Seller exclusively in this transaction.

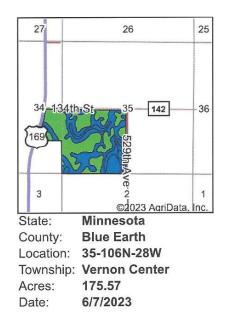
The information gathered for this brochure in its entirety is form sources deemed reliable, cannot be guaranteed by Seller, Wingert Land Services, Inc. or its staff. Package is subject to prior sale, price change, correction or withdrawal. The buyer must make their own independent investigation of the property. The buyer is purchasing the property 'as is, where is".

# **JUDICIAL DITCH # 40**



## **Soils Map**





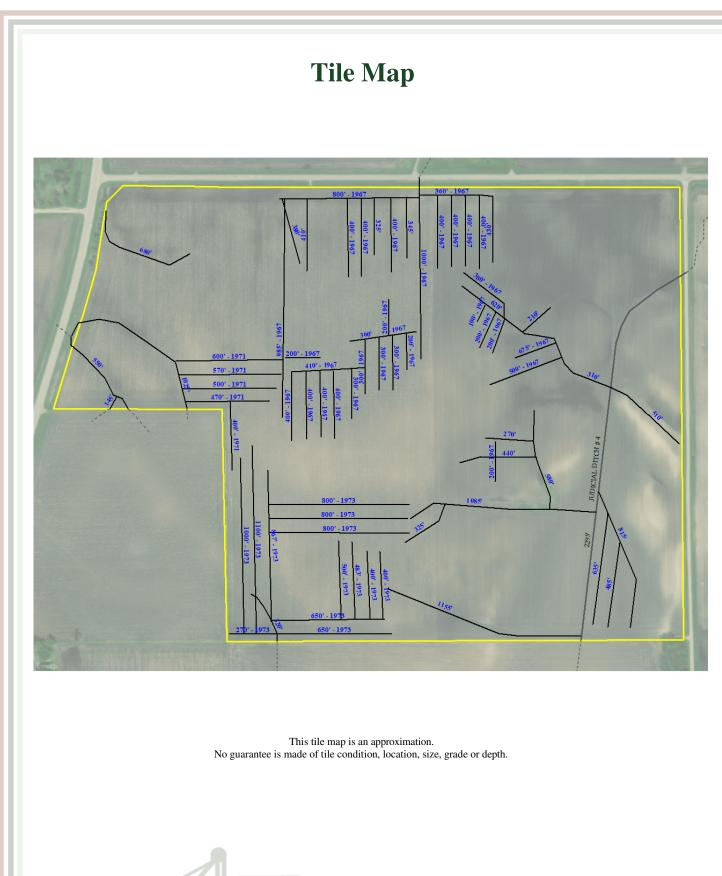


| Area | a Symbol: MN013, Soil Area Ve  | rsion: 2 | 0                   |              |                     |                       |                     |                     |                             |                      |
|------|--|----------|---------------------|--------------|---------------------|-----------------------|---------------------|---------------------|-----------------------------|----------------------|
| Code | Soil Description   | Acres    | Percent<br>of field | PI<br>Legend | Non-Irr<br>Class *c | Productivity<br>Index | *n NCCPI<br>Overall | *n<br>NCCPI<br>Corn | *n NCCPI<br>Small<br>Grains | *n NCCPI<br>Soybeans |
| 230  | Guckeen silty clay loam, 1 to 3 percent slopes                           | 84.03    | 47.9%               |              | llw                 | 95                    | 81                  | 81                  | 63                          | 74                   |
| 110  | Marna silty clay loam, 0 to 2 percent slopes                             | 62.89    | 35.8%               |              | llw                 | 87                    | 77                  | 77                  | 59                          | 72                   |
| 211  | Lura silty clay, 0 to 1 percent slopes                                   | 12.26    | 7.0%                |              | IIIw                | 81                    | 59                  | 55                  | 19                          | 55                   |
| 134  | Okoboji silty clay loam, 0 to 1 percent slopes                           | 8.41     | 4.8%                |              | IIIw                | 86                    | 76                  | 74                  | 64                          | 74                   |
| 105C | Kamrar silty clay, 6 to 12<br>percent slopes                             | 4.28     | 2.4%                |              | Ille                | 88                    | 69                  | 69                  | 50                          | 59                   |
| 105B | Kamrar clay loam, 2 to 6<br>percent slopes                               | 3.12     | 1.8%                |              | lle                 | 95                    | 79                  | 79                  | 59                          | 70                   |
| 921C | Clarion-Storden complex, 6<br>to 10 percent slopes,<br>moderately eroded | 0.58     | 0.3%                |              | llle                | 87                    | 71                  | 69                  | 52                          | 71                   |
|      | Weighted Average   |          |                     |              | 2.15                | 90.5                  | *n 77.4             | *n 77               | *n 58.1                     | *n 71.5              |

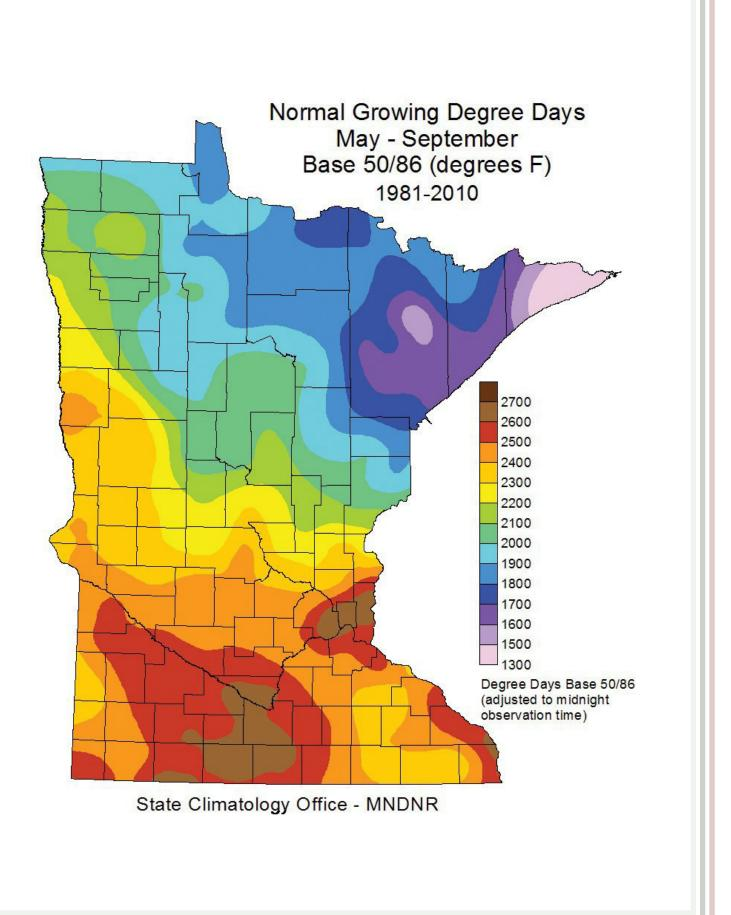
\*n: The aggregation method is "Weighted Average using all components"

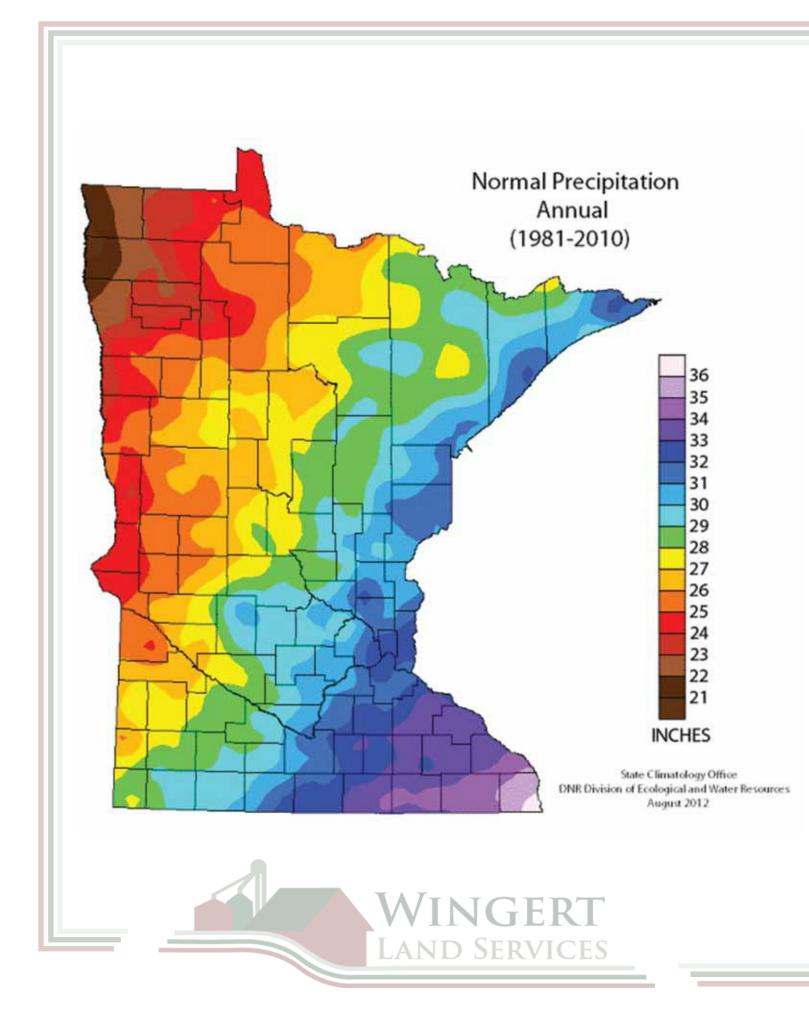
\*c: Using Capabilities Class Dominant Condition Aggregation Method

Soils data provided by USDA and NRCS.



WINGERT LAND SERVICES





### SEALED BID AUCTION INSTRUCTIONS

### Sealed Bid Location and Time:

Snowbird Event Center 224 State Hwy 30 Amboy, MN 56010 July 27, 2023 @ 11 AM

### **Sealed Bid Instructions:**

- Only registered bidders may attend. Must be registered prior to the auction date. All potential buyers shall deliver or mail a sealed bid, postmarked by July 24, 2023 to: Wingert Land Services 18928 Jasmine Road Mankato, MN 56001
- 2. The written bid shall state the *total price for total deeded acres*.
- 3. All persons submitting a written bid will be allowed to raise their bid after all bids have been opened.
- 4. The premise described herein will be sold "as is, where is".
- 5. Seller will retain the 2023 lease income and pay the real estate taxes and special assessments due and payable for 2023. Buyer will have possession after the 2023 crop is harvested.
- 6. The successful bidder or bidders will enter into a Purchase Agreement and shall pay as earnest money 10% of the successful bid on the day of auction.
- 7. A 2% Buyer Premium will be added to the final bid price to arrive at a final contract price.
- 8. The entire balance of the purchase price, without interest, will be due and payable on September 20, 2023 at which time marketable title shall be conveyed.
- 9. The Seller(s) reserves the right to reject any and all bids and to waive any irregularities in the bidding.
- 10. Announcements made the day of the auction take precedence over written material.

For additional information, contact: Glen Fladeboe, Auctioneer # 2720220042 Cell: 651-208-3262 Email: <u>Glen@FladeboeLand.com</u> Charles 'Chuck' Wingert, ALC, Auctioneer #07-53 Cell: 507-381-9790 Email: <u>Charles@WingertLandServices.com</u>

## **REGISTRATION / BIDDING FORM**

Bid Submitting Instructions:

• Write in your total price for total deeded acres for each parcel you would like to bid on

• Write in your name, address, telephone number and e-mail address

• All bids must be accompanied by a \$5,000 check (this check covers any and all parcels you wish to bid on) for earnest money made out to

#### Wingert Land Services Trust Account.

• *Only registered bidders may attend. Must be registered prior to auction date.* All potential buyers shall deliver or mail a sealed bid, postmarked by Monday, July 24th, 2023 to:

Wingert Land Services, Inc., Attn: Charles Wingert 18928 Jasmine Rd Mankato, MN 56001

\*\*If you are unable to get postmarked bid in on time, call our office for other arrangements.\*\*

| 100 39/01-01 102 | ACRES            | TOTAL BID AMOUNT<br>(Nearest \$1,000) |
|------------------|------------------|---------------------------------------|
|                  | 181.65 ±         | \$                                    |
|                  | SUBJECT PROPERTY |                                       |

| NAME:               |                 |  |
|---------------------|-----------------|--|
| ADDRESS:            |                 |  |
|                     |                 |  |
|                     |                 |  |
| CITY / STATE / ZIP: |                 |  |
| CELL PHONE: ()      | /RESIDENTIAL () |  |
| E-MAIL ADDRESS:     |                 |  |

\*\*IF you are the successful bidder the day of the auction, we will need the following information: (NOTE: We do not need this information in order for you to place a bid.)

### Attorney and Lender's:

- Name
- Office Name & City
- Office Phone Number
- Email Address