ESRI Web AppBuilder

Build your own apps, no coding required! You don't have to be a developer. You don't have to be a designer.

You don't even have to be a map expert.

You can build amazing mapping apps using your own brand, without doing any coding.

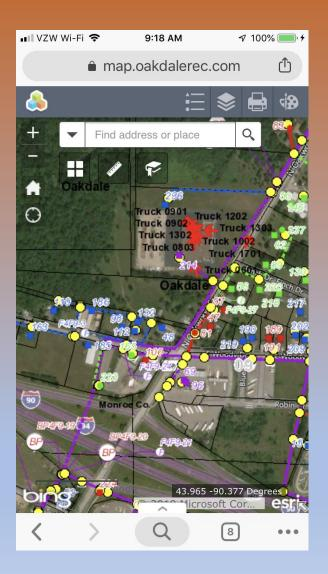
Source: https://www.esri.com

Build one app for all devices

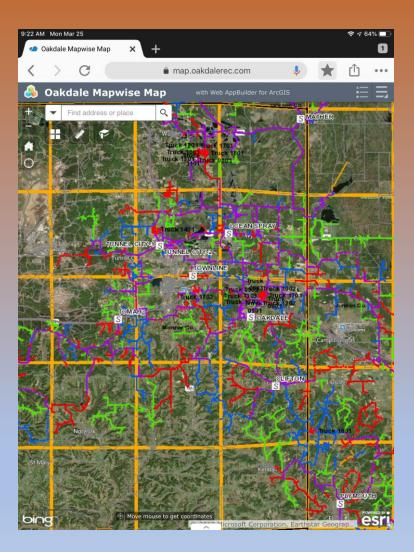
Multiplatform or single platform, build your app to run on all devices including iOS, Android, Windows, OS X, and Linux. Templates make it quick and easy.

Source: https://www.esri.com

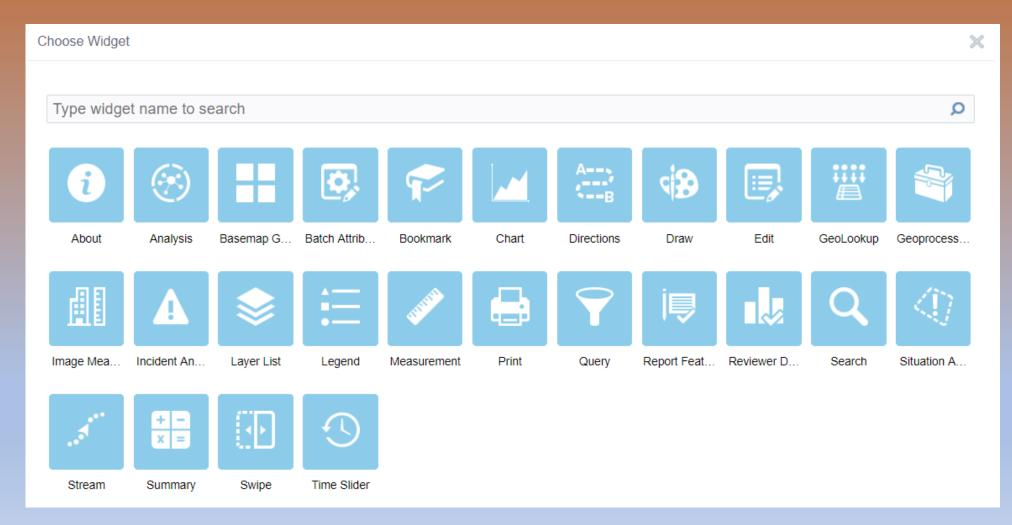
iPhone



iPad



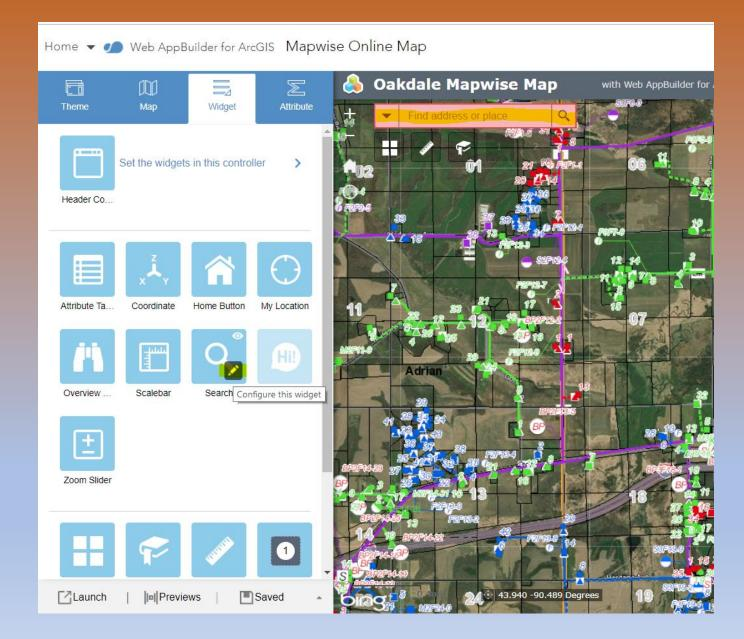
Out of the box WebApp Builder comes with just about any widget you might need.



Instantly View Tabular Data with export to CSV options

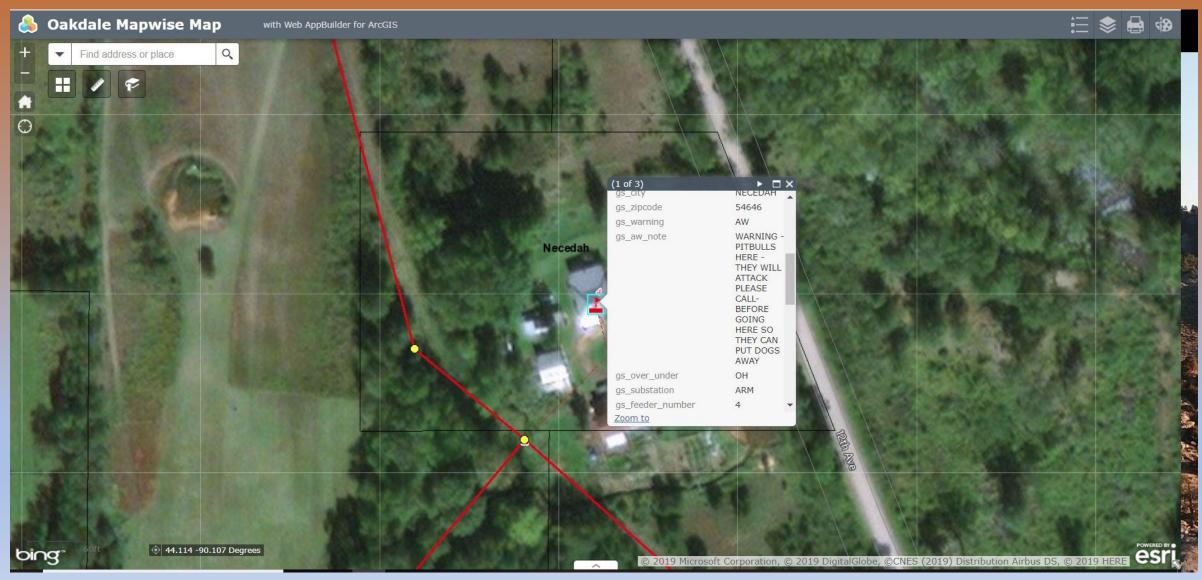
💫 Oal	kdale M	apwise Ma	P with	Web AppBuilder fo		4			-						≥ ≣	
	Torin					a Grange	36	22				31			To and	2
Pange S	WINILINE	195			1 12						25 F4742		14 14			
							Monroe Co.	all the second se	3							8 80
1.1	Nº CON		02			200			1 martine	1. 2 3			kdale			12
		College 1				and the second	1/-		Suff Ba				IKCIAI		054	
		43.983 -90	Figures 475 Degrees						© 2019 Microso	off Corporation.		10		tribution Airbus	05. @ 2019 1	
Options		 (43.983 - 90 (ap Extent) 		election C Refres	h	46			© 2019 Microso	off Corporation,		10		tribution Airbus E	05. 05, © 2019 H	
Options Show Sele	Filter C. A cted Records ted Records	ap Extent Q Zoo	om to 🛛 Clear Se				ce_point gs_ov	rercurrent_device(F	© 2019 Microso use) gs_capacitor		© 2019 Digital(Globe, ©CNE	5 (2019) Dis			
Options Show Sele Show Rela	cted Records ted Records	ap Extent Q Zoo	om to 🛛 Clear Se	aged Elements g	s_electric_static	on gs_servi				r_bank gs_volta	© 2019 Digital	Globe, ©CNE	S (2019) Dis	ines gs_switch	gs_anchor_gu	ıy gs_su
Options how Sele how Rela ilter how/Hide	cted Records ted Records	ap Extent S Zoo	om to 🛛 Clear Se (IS Predicted Outa	aged Elements g	s_electric_static	on gs_servi			use) gs_capacitor	r_bank gs_volta	© 2019 Digital age_regulator g gs_serial_nun	Globe, ©CNE	S (2019) Dis	ines gs_switch	gs_anchor_gu	ıy gs_su
Options how Sele how Rela ilter how/Hide xport All	cted Records ted Records	ap Extent ect Devices PY)	om to 🛛 Clear Se (IS Predicted Outa	ged Elements g gs_comments CONTROLS UG TAP GOING	s_electric_static s gs_bank_id 0	on gs_servi			use) gs_capacitor	r_bank gs_volta	© 2019 Digital age_regulator g gs_serial_nun	Globe, ©CNE s_repeater gs_line_num	S (2019) Dis gs_repeater_l b gs_overcu	ines gs_switch Irrer gs_date_mo 9/6/2018,	gs_anchor_gu odi gs_expor	ıy gs_su
Options show Sele show Rela ilter Show/Hide export All	cted Records ted Records e Columns to CSV	ap Extent ect Devices PY)	om to 🛛 Clear Se (IS Predicted Outa	gs_comments gs gs_comments CONTROLS UG TAP GOING NORTH	s_electric_static s gs_bank_id 0	n gs_servi gs_substa TC		r_nuigs_phase B	use) gs_capacitor	r_bank gs_volta	© 2019 Digital(age_regulator g gs_serial_nun	Globe, ©CNE s_repeater gs_line_nun 3E3600023	5 (2019) Dis gs_repeater_I b gs_overcu Fuse	ines gs_switch Jirrer gs_date_mo 9/6/2018, 6:47 AM 3/6/2018,	gs_anchor_gu odi gs_expor Yes	ıy gs_su
Show Sele	cted Records ted Records columns to CSV	ap Extent ect Devices PY)	om to 🛛 Clear Se (IS Predicted Outa	gs_comments gs gs_comments CONTROLS UG TAP GOING NORTH UG TAP NORTH CONTROLS UG	s_electric_static s gs_bank_id 0	on gs_servi gs_substa TC OAK	ation gs_feeder 5 1	r_nui gs_phase B B	use) gs_capacitor gs_installation	r_bank gs_volta	© 2019 Digital(age_regulator g gs_serial_nun	Globe, ©CNE s_repeater 4 gs_line_nun 3E3600023 4F0500008	5 (2019) Dis gs_repeater_I b gs_overcu Fuse Fuse	ines gs_switch Irrer gs_date_mo 9/6/2018, 6:47 AM 3/6/2018, 8:26 AM 3/6/2018,	gs_anchor_gu odi gs_expor Yes Yes	ıy gs_su

Easy to build Custom Search Capabilities

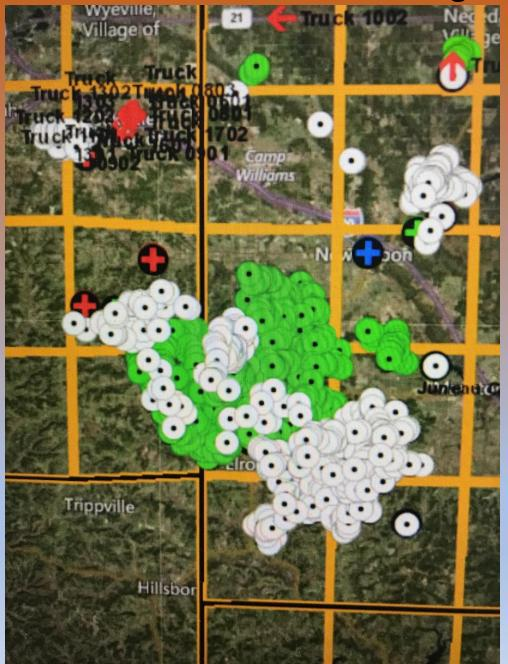


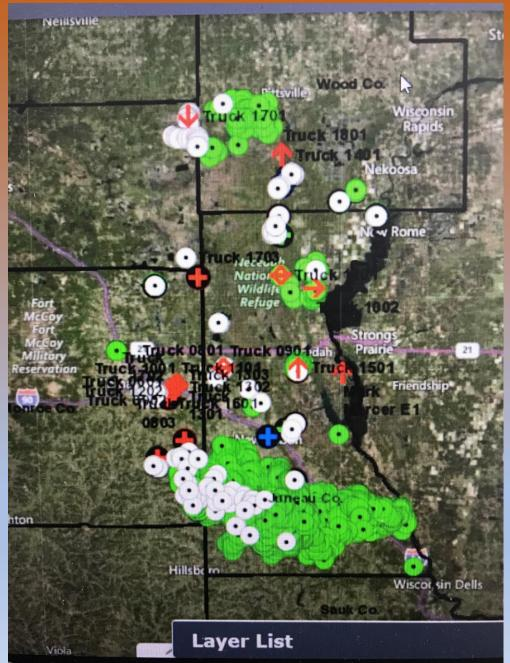
Search		
change widget icon		Learn more about this w
Search Source Settings		
Add and configure geocode services or feature	e layers as search sources. The	se specified sources determine what is searchable within the search box.
• Add Search Source		
Name	Layer Source	ps://map.oakdalerec.com/arcgis/rest/services/Maps/Mapwise_Online_NSet
Location	Name	Location
New Pole Number	Disse haldes Text	
Old Pole Number	Placeholder Text	
capacitor_bank	Search Fields	gs_service_map_location
voltage_regulator	Display Field	gs_service_map_location
Recloser		
Repeater	Maximum Results	20
Fuse	Exact Match	
Transformer	Only search in cu	irrent map extent
Substation		
st_workorder_ref	•	
General Settings		
Placeholder text for searching all:		
haddholadh text for coardining all.		

Why? – Access to Critical Information From the Field



Large Scale Outage



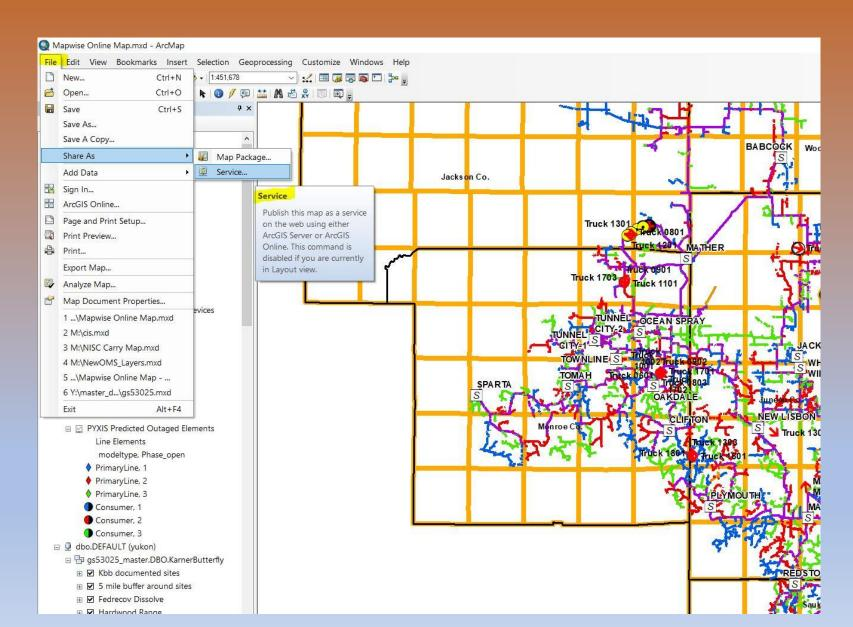


Seamless integration

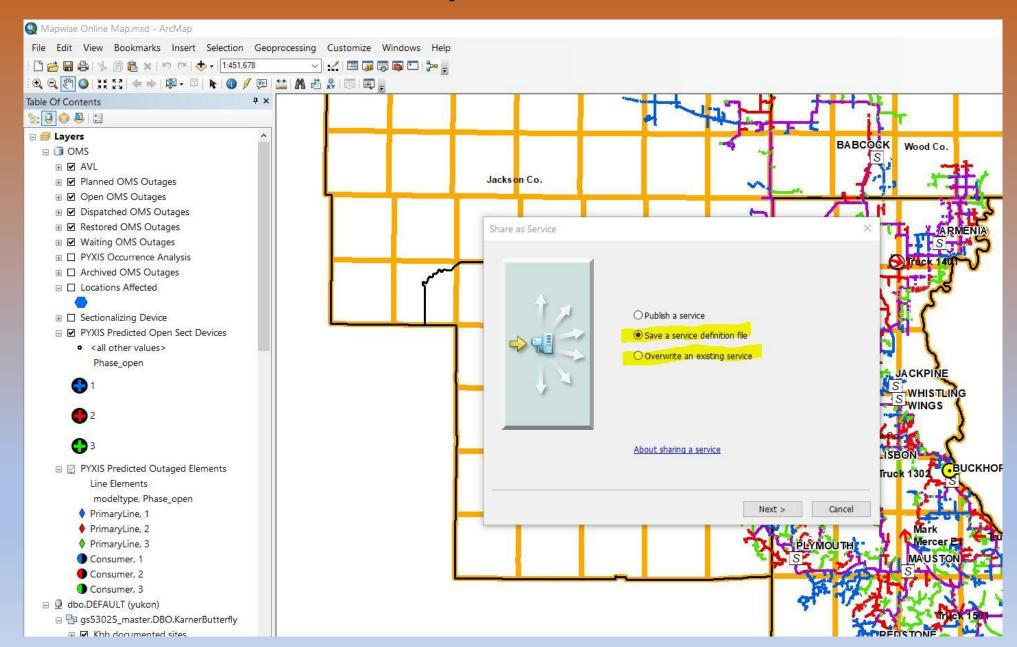
Web AppBuilder for ArcGIS is built into ArcGIS Online, ArcGIS Enterprise, and it comes with ArcGIS Server Standard for Workgroups, with the same security settings.

A Quick Tour before a Live Demo!

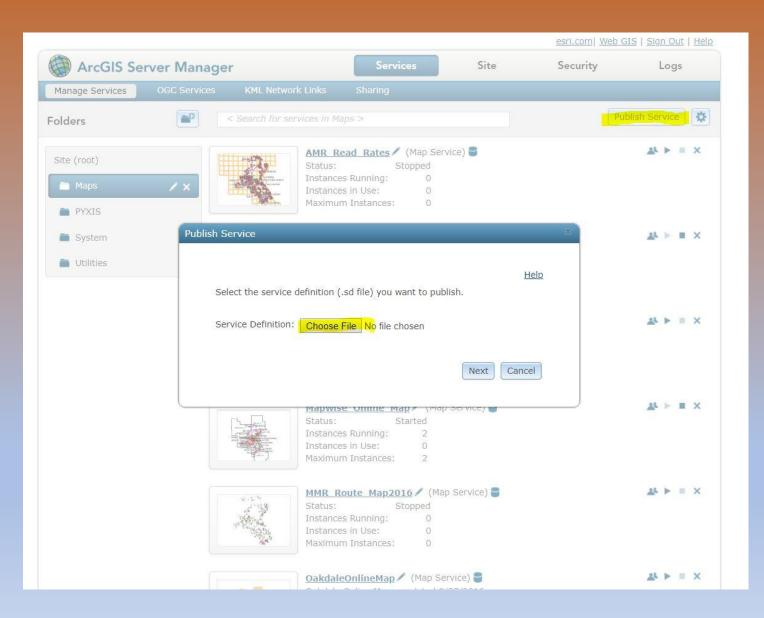
Open the MXD and choose File and Share As a Service.



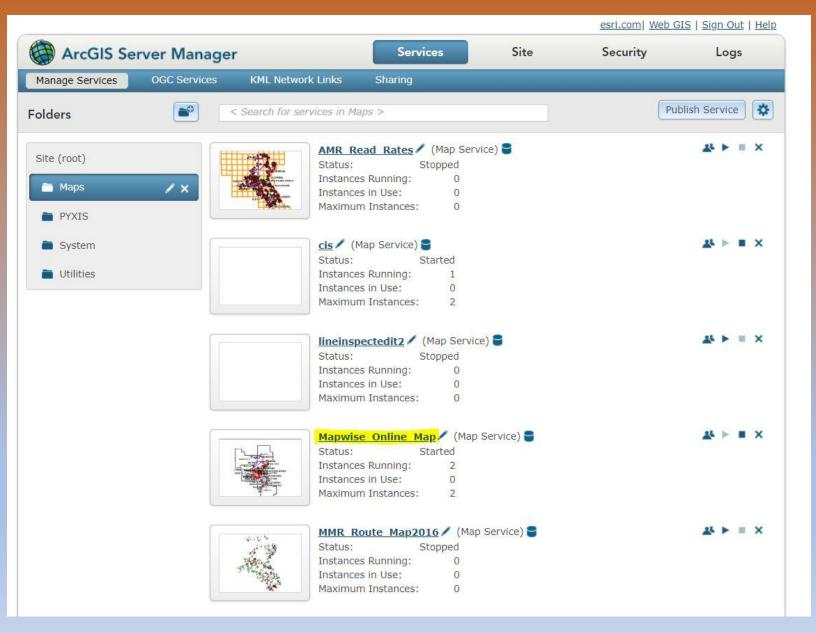
Choose how you want to share it.



If you Overwrote an existing service you can skip this step. If you want to publish from an SD file, Click Publish Service and select your file.



Once that process completes you will now see it in Server Manager



Click on the service link and notice the REST URL under the Capabilities section. You will use this to build the Web Map.

ArcGIS Se	rver Manage	r	Services	Site	Security	Logs	
Manage Services	OGC Services	KML Network Links	Sharing				
diting: <u>Site (root</u>)	> <u>Maps</u> > Mapv	vise_Online_Map			Help Save and	Restart Can	
General							
Parameters	S	elect and configure cap	abilities				
Capabilities		🔄 Mapping (always ena	bled)	Schematics			
Pooling		WCS		WFS			
Processes		Network Analysis		KML			
Caching		WMS		Feature Access			
Item Description		Mobile Data Access		NiscViewerSOE			
		URLs					
			oakdalerec.com/ar	cgis/rest/services/Maps/Map	wise Online Man/M	lanServer	
		Contraction of the second s		cgis/services/Maps/Mapwise			
		Operations Allowed					
		Map	💟 Query	🔽 Data			
		Dynamic Workspaces	dification of laver	order and symbology			
				pefile or raster workspace, c	lick Add	Add	

Log in to Portal and click Add Item to create your Web Map

 \times

My Content

Fol

Sh

ders	+ Add	d Itei	m 🔫 🛅 Create 👻 🍈 Share 🗡 Delet	Prosesson and			
			▲ Title	Item fro	m the web 🕐		>
DELETE			AGO World Elevation (cschauf)	Reference an i	item on the Web.		
esriadmin (Home) temp			AMR_Read_Rates	Type:	ArcGIS Server web service	e 🔿 KML	
w			cis	 1	O OGC (WMS)	O Docume	nt
l.			Geometry	URL:	https://map.oakdalerec.co	m/arcgis/rest/ser	vices/Maps/Mapwise_C
aps		0	lineinspectedit2	Title:	Mapwise_Online_Map		
iyers cenes			lineinspectedit2	Tags:	Add tag(s)		
pps			Mapwise Online Map	1		ADD I	TEM CANCEL
ols es			Mapwise Online Map	1		ADD I	CANCEL
			Mapwise Online Map-copy2	Web Mapping Ap	plication Oct 1	1, 2017	Everyone
			Mapwise Online Map-Copy2	Web Map	Oct 1	1, 2017	Everyone
			Mapwise_Online_Map	 Map Image Laye	r Mar 1	8, 2019	Everyone
			MMR Route Map 2016	Web Map	Dec 3	0, 2015	Everyone
			MMR_Route_Map2016	Map Image Laye	r Dec 3	0, 2015	Everyone
		101	OakdaleAOIs	Feature Layer	Mar 2	3, 2017	Everyone
			OakdaleAOIs	Map Image Laye	r Jun 2,	. 2015	Everyone
			OakdaleMap	Map Image Laye	r Sep 2	2, 2016	Everyone
	0		OakdaleOnlineMap	Map Image Laye	r Mar 3	0, 2017	Everyone

Open the Web Map in Map Viewer

Home Gallery Map Scene Groups My Content My Organization

My Content

Folders	+ Add	l Item 👻 🚼 Create	🗕 🐁 Share 🗙 Delete	🖴 Move 👻 🌡	Change Owner
c%		▲ Title		Туре	
<mark>ể new</mark> 🔛 delete		📕 AGO World Eleva	tion (cschauf)	T	Geoprocessing Service
🚘 esriadmin (Home) 🚘 temp		AMR_Read_Rates	;		Map Image Layer
Show		📓 cis		T	Map Image Layer
All		Geometry		V	Geometry Service
Maps		Iineinspectedit2		V	Feature Layer
Layers Scenes		lineinspectedit2		$\overline{\mathbf{v}}$	Map Image Layer
Apps		🔣 Mapwise Online N	1ap		Web Map item details
Tools Files		Mapwise Online N	Лар	Open	in map viewer
		Mapwise Online N	1ар-сору2		in ArcGIS for Desktop e presentation
		Mapwise Online N	1ар-Сору2	$\overline{\mathbf{v}}$	Web Map
1		Mapwise_Online_	Мар		Map Image Layer
		MMR Route Map	2016	-	Web Map
		MMR_Route_Map	2016	-	Map Image Layer

Configure Zoom levels, Pop-ups and other settings. When you are ready – Share it!

Home - Mapwise Online Map	
Details 🚵 Add 👻 🔡 Basemap	🖬 Save 👻 🍩 Share 🖧 Print 🗎 🗮 Measure 🕻
1 About 🔄 Content 🔚 Legend	+ Share
Contents	
A 🖉 Mapwise Online Map	Choose who can view this map.
	Your map is currently shared with these people.
AVL	Everyone Everyone
Planned OMS Outages	Portal for ArcGIS
	Members of these groups:
Open OMS Outages	Basemap Featured Maps and Apps
Dispatched OMS Outages	
Restored OMS Outages	
Waiting OMS Outages	
PYXIS Occurrence Analysis	Link to this map http://map.oakdalerec.com/arcgis_portal/home/webmap/viewer.html?
	webmap=9a27b4dc792846899003022b338d6ea6&extent=-90.3956,4 3.9553,-90.3679,43.966
Archived OMS Outages	Share current map extent
PYXIS Historical Outage Export	Embed this map
	EMBED IN WEBSITE CREATE A WEB APP
Locations Affected	
Sectionalizing Device	
▲ ✓ PYXIS Outage Prediction	3

PYXIS Predicted Open Sect

Now you are ready to edit the Application

Home Gallery Map Scene Groups My Content My Organization

Administrato

My Content

Folders	+	Add Ite	m 👻 🔀 Create 👻 🐁 Share 🗡 Dèle	te 📔 Move 👻	🔏 Change Owner	
NEW STELETE			▲ Title		Туре	Modified
NEW DELETE			AGO World Elevation (cschauf)	Ŧ	Geoprocessing Service	Aug 19, 2016
iii esriadmin (Home) 글 temp			AMR_Read_Rates	*	Map Image Layer	Jun 2, 2015
Show			cis	-	Map Image Layer	Feb 20, 2019
		-	Geometry		Geometry Service	Jun 2, 2015
Maps		0	lineinspectedit2	w	Feature Layer	Mar 23, 2017
Layers Scenes			lineinspectedit2		Map Image Layer	Aug 21, 2015
Apps			Mapwise Online Map		Web Map	Mar 19, 2019
Tools Files			Mapwise Online Map		Web Mapping Application	May 14, 2018
			Mapwise Online Map-copy2	Vie	w item details w Application plication t Application	Oct 11, 2017
			Mapwise Online Map-Copy2	-	Web Map	Oct 11, 2017
	: 🗆		Mapwise_Online_Map		Map Image Layer	Mar 18, 2019
			MMR Route Map 2016		Web Map	Dec 30, 2015
			MMR_Route_Map2016	W	Map Image Layer	Dec 30, 2015
		0	OakdaleAOIs		Feature Layer	Mar 23, 2017
			OakdaleAOIs		Map Image Layer	Jun 2, 2015

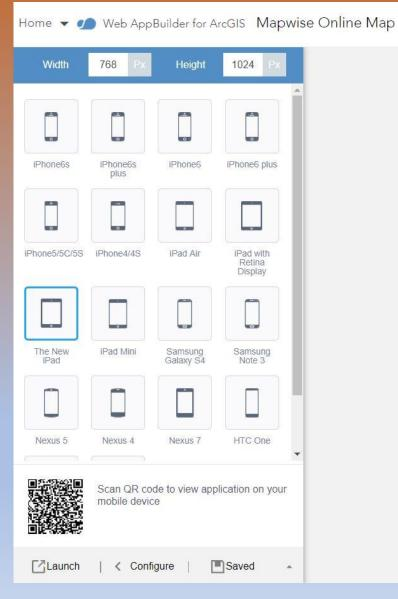
This is where you will choose your themes, widgets, build searches etc etc.

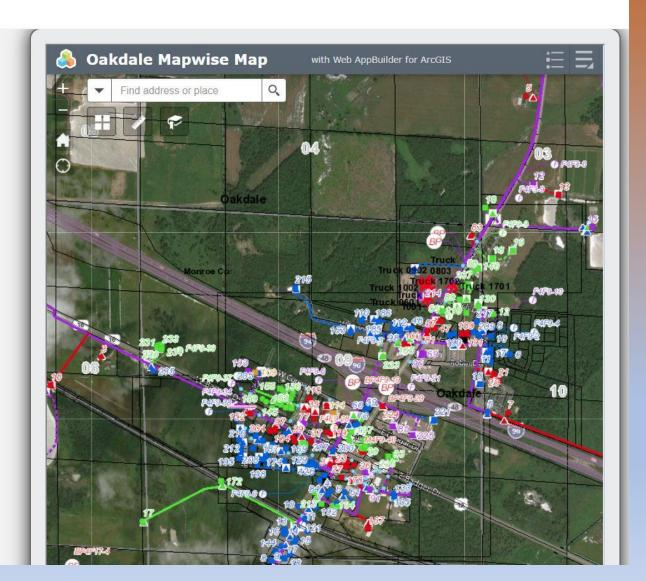
esriadmin 🔻

Home 👻 🂋 Web AppBuilder for ArcGIS Mapwise Online Map

Oakdale Mapwise Map \mathbb{Z} with Web AppBuilder for ArcGIS Fi Widget Attribute Theme Мар Find address or place Q Foldable Billboard Box Theme Dart Theme Theme Theme aunchoa Theme Style 10 Layout 43.955 -90.384 Degree Launch Saved bing Previews 9 Microsoft Corporation, © 2019 DigitalGlobe, ©CNES (2019) Distribution A

Here is the Preview page for mobile devices. If your mobile can access the site, you can even scan the QR code from your device





Questions before the Demo?