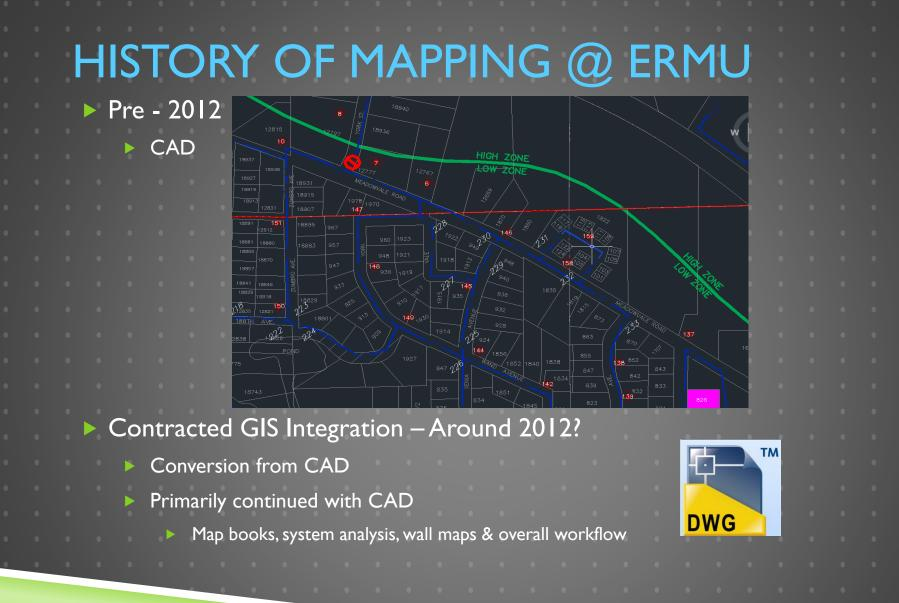
						• 🗖	<u> </u>	ńг	1 *	• г	-	0				0								
						•	늘		17		R	ĬΝ	$\sqrt{7}$		Γ	$\Box^{\mathcal{U}}($	2							
						. L	5	ШЦ	$\overline{\mathbf{V}}$	L			V/			. C	9							
						E	Ξ,		乙			ארור	л г					• •						
						E	31	\square	JL))			5(6)) •						
							•	•	•	•			•	•	•		•	•						
		•] •			• 0) •			•		•	• () •		^ °			
				ົງເ				ΠΓ	1 [/	2 L	กโ	٦ ľ	ົງ (05			$) \cap$	Ыļ	٦ľ	ገነ	`۲			
				Ů,	$\mathbf{\mathcal{G}}$		U '	Y_	Ц	Ц	ĻL			ත්			C	ッ	ЦГ	Ц (5			
													•											



INTRODUCTION	•								
INTRODUCTION	•								
▶ Intro									
History of Mapping @ ERMU									
Current Mapping @ ERMU									
Enterprise									
GPSing – Hardware & Software									
Media – Print/Publishing									
 InfraMap (Water) 									
Build The Foundation									
Mapping Apps & Extensions									
In Use									
Future Use									
Up & Coming									
► Re-Cap									



2012-2015

Contracted GPSing

- Water:
 - Hydrants
 - Valves
 - Other water features

Contracted GIS



GeoExplorer 6000

Electr	ic dat	tabas	e con	structed														
The "	A" Te	am C		& gather	a d data													
• •	Liner	man	& Met	er Reade	er GPSing													
		Exc	cel Sh	eets – bas	sic fields,	uniq	lue i	numl	bers,	tab	les t	orou	ght i	nto	GIS			
			Ur	nique nun	nber issu	es. fi	eld	chec	ks									
					• •													
			No	o one kee	eping up v	with	sys	tem	chan	iges								
	0	•		No v	vorkflow	prad	ctice	es to	cato	h th	nem							

2016-2017	
GIS/Mapping Position Created	-
Brush the rust off & learn the latest	
► 10 years	
Tech changes in GIS	
Software & Hardware	
Learn Electric & Dug Into The Database	
What's everything, what does it do, how does the map showcase each item	
What is pertinent information?	
If this, than that	
Communicated with Linemen/Foremen	
What was useful for them in the field/office	
What did we need/potentially need for data from the field?	
Think outside the box	
Cleaned up the GIS & kept up with CAD	
System continually grew through large territory acquisition & new builds	
Tremendous learning opportunity	

Enterprise - 2017

ArcGIS for Server enables Web GIS in your infrastructure



e

Client applications E.g.: Collector, Dashboard, Explorer, Esri Maps for ... Apps, and Web AppBuilder

Portal for ArcGIS Includes data from ArcGIS Online

GIS server ArcGIS Web Adaptor, Enterprise geodatabase, ArcGIS Data Store

Portal

Company Connection

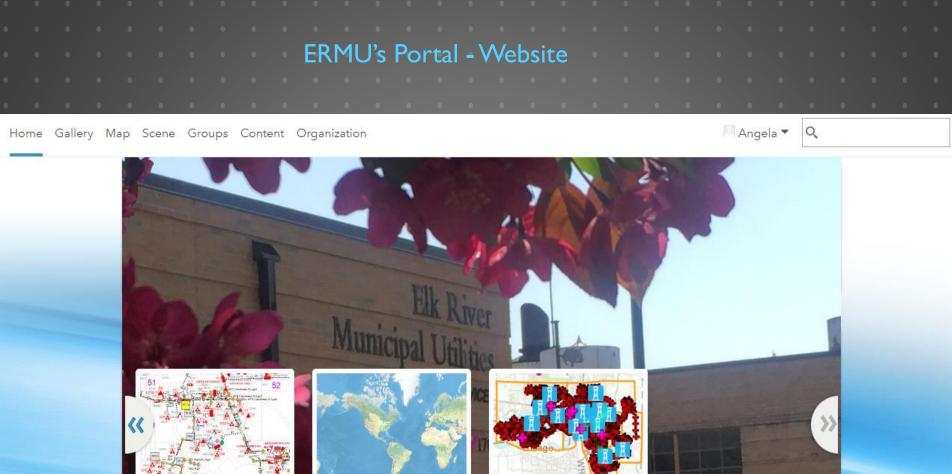


ArcGIS Enterprise – Distributed collaboration

Establishes a trusted environment among participants.

- ... Providing insight, visibility and accessibility to content.
- ... Extending beyond geographic & organizational boundaries.
- ... Allowing users to work towards goals, initiatives and projects together.



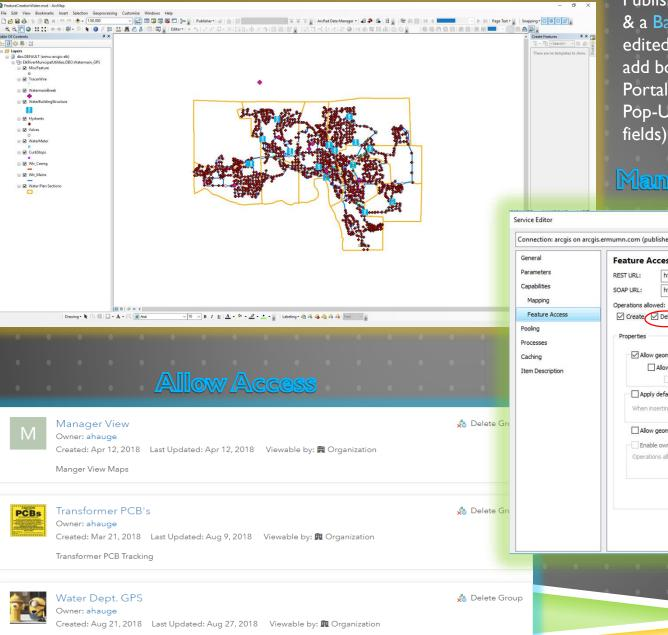


ManagerViewOnly

PCBmanager

WaterCpsMap

Publish Services To Portal



Publish a Features Map (editable items & a Background Map (items not to be edited by end user: GPSer or viewer), add both published maps to create a Portal Map & configure for the users. Pop-Ups (Labels), organize those fields), hide what they don't need.

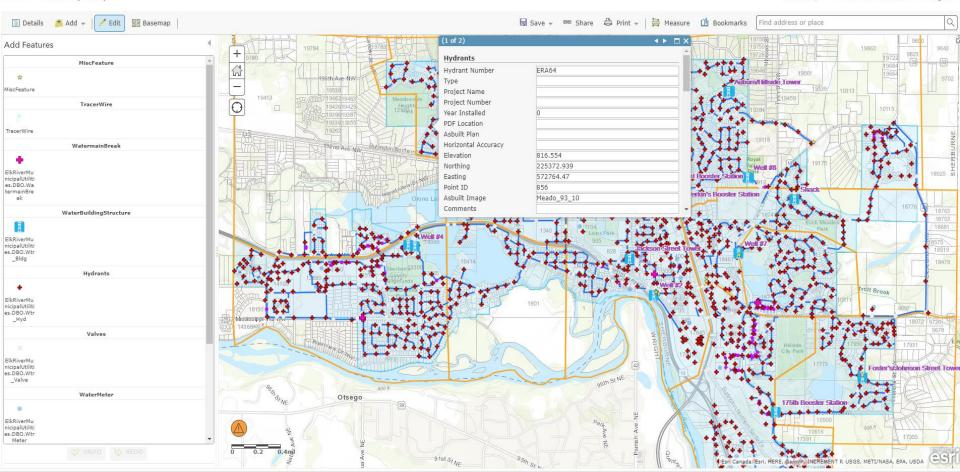
Manage Feature Editing

X

	Feature Access
	REST URL: https://arcgis.ermumn.com/arcgis/rest/services/Water/FeatureCreationWater/FeatureS
	SOAP URL: https://arcgis.ermumn.com/arcgis/services/Water/FeatureCreationWater/MapServer/Fe
,	Operations allowed:
•	Create Delete Extract Query Sync Update
	Properties
	Allow geometry updates
	Allow update of true curves
	Only allow true curve updates by true curve dients
	Apply default z-value
	When inserting or updating features with no z-values, set z-value to: 0
	Allow geometry updates without m-value
	Enable ownership-based access control on features
	Operations allowed on features created by other users :
	Query Update Delete
	Advanced Options

Collector – In The Field Editing

New Map ♥ Create Presentation Angela ♥



New Collector – Enable *Tracking* for certain fields if you want it to be a required data entry, some could be automatic....Timestamp, Date, User, etc...

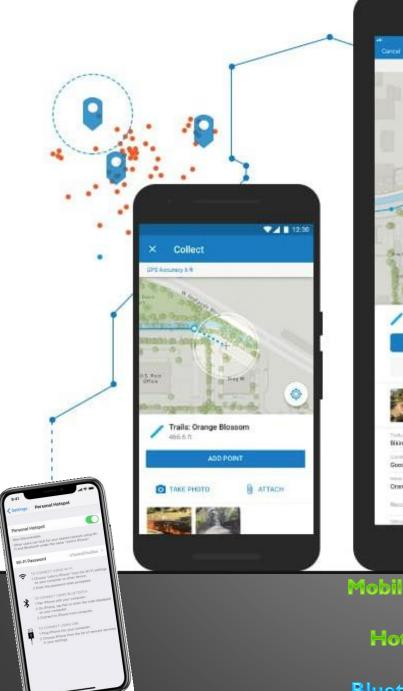
GPSing – Hardware & Software

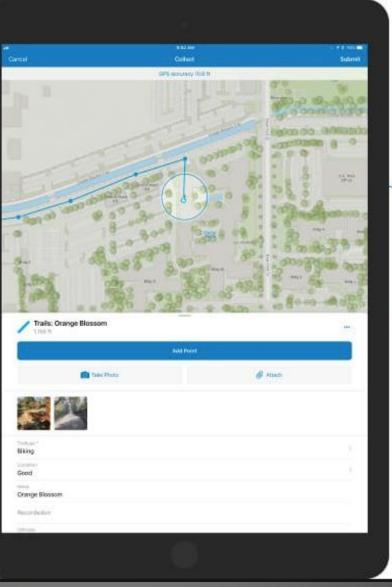
- Hardware
 - Cellphone Hotspot to iPad
 - RI Receiver Connect to Cell
 - iPad Operating Work Surface

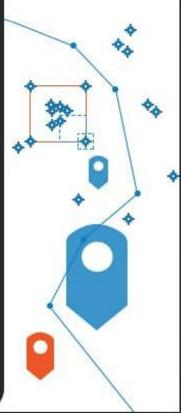
Ĝ

- Software
 - GIS Server Portal
 - ArcMap
 - Collector App
 - GNSS Status App









Mobile Data via phone cell company Or Hotspot from cellphone service


Wi-Fi to iPad from Cell Bluetooth to iPad from RI Receiver

GET THE MOST OUT OF YOUR TECHNOLOGY

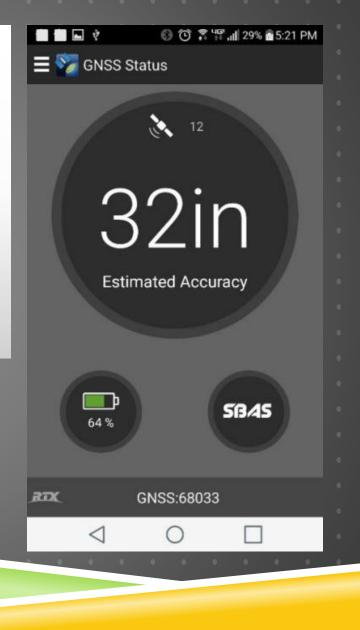


Trimble released a rugged R1 GNSS Receiver for smartphones and tablets **Receiver Firmware Update – April 6th**

The R1 is compatible with Android, iOS, Windows OS and enables to achieve up to 50 cm accuracy using various correction sources (via IP or over satellite).





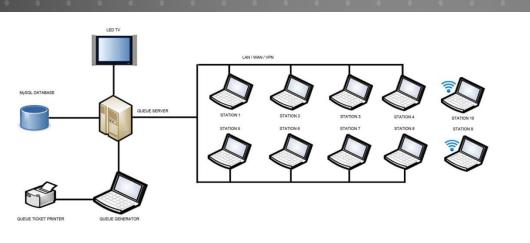


WATER – GIS USE

InfraMap

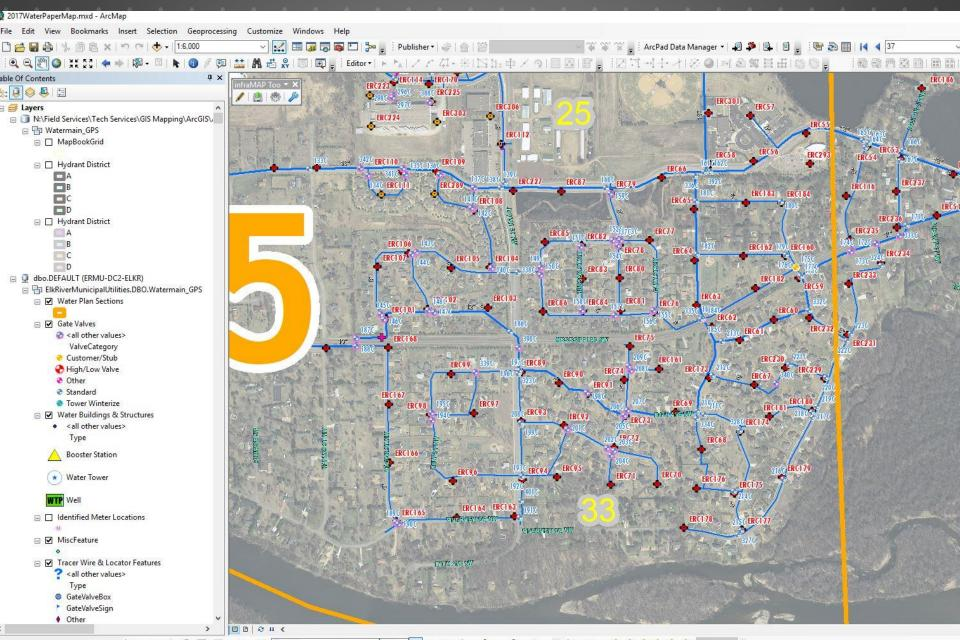


- Management, fieldworker & mapping interface
 - Data in Geodatabase on Server
 - Communicates by linking data pathways of feature fields in ArcMap from forms that you create in InfraMap





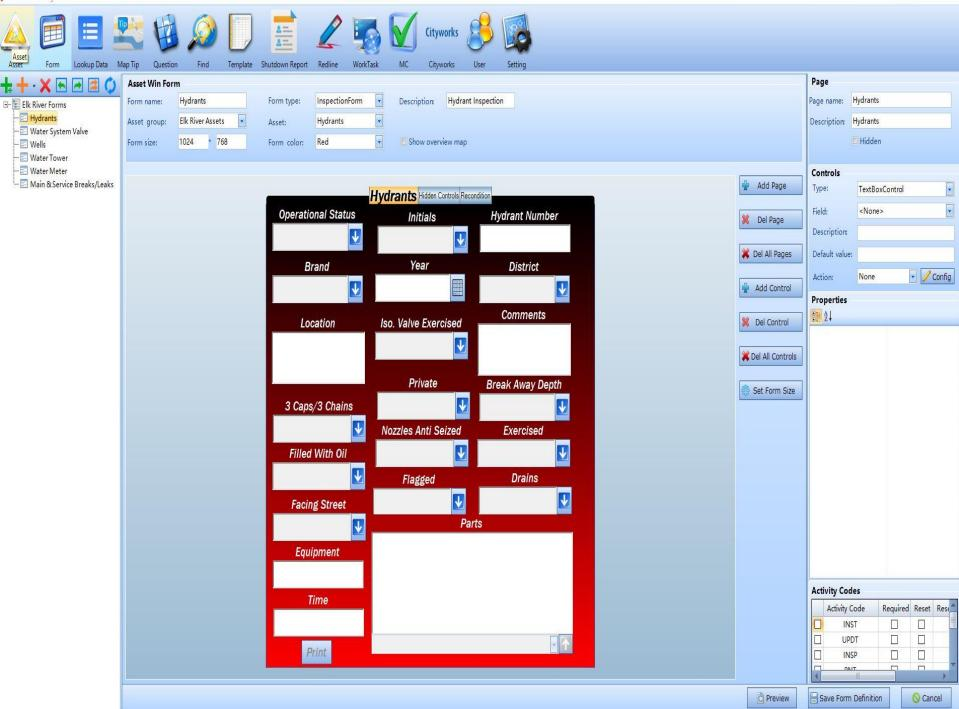
InfraMap



Drawing • 🔭 🐨 🔲 🗖 • A • 🖾 🚺 Arial

🗸 9.75 🗸 🖪 🛛 🖳 🗛 🔸 🔦 🖌 💆 🕶 👱 👻 🗸 📒 Labeling 🕶 🚔 🚑 🦓 🦓 🆓 🎉 Fast

1+

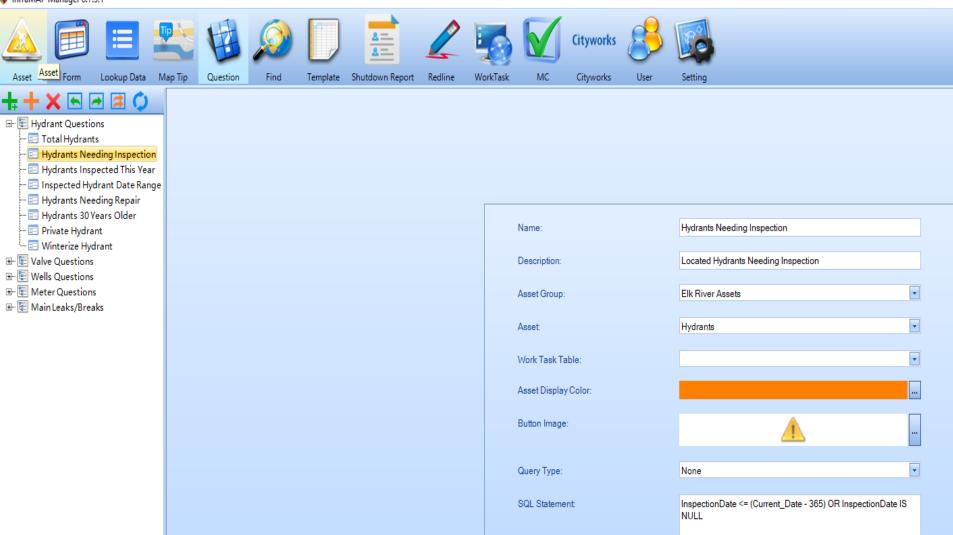


infraMAP Manager 8.7.3.1

Asset] 📃 🛓		<u>@</u> [2			Cityworks
Asset Form	n Lookup Data M	ap Tip Question	Find Templa	te Shutdown R	eport Redline	WorkTas	ik MC	Cityworks
Template: All	▼ 5	Status: New						
Туре	Description	Created Date	Computer Name	Created By	File Path		Template Na	ame 📍
Contains: 💎	Contains: 🌱	Equals: 🛛 🖓	Contains: 🛛 🏹	Contains: 🛛 🏹	Contains:	7 C	ontains:	7
New	add line	8/23/2018 1:23:19 PM	ERMU_MOBILE9	kolson	1317952219918114	36.jpg V	VaterDistribution	
New	remove valve	8/23/2018 1:22:55 PM	ERMU_MOBILE9	kolson	13179522175581578	B6.jpg V	VaterDistribution	
New	remove valve	6/21/2018 2:52:50 PM	ERMU_MOBILE9	kolson	1317408437042854	34.jpg V	VaterDistribution	
New	remove valve	6/21/2018 1:54:00 PM	ERMU_MOBILE9	kolson	1317408084054359	02.jpg V	VaterDistribution	
New	add gate valve	6/21/2018 1:40:44 PM	ERMU_MOBILE9		1317408004424996		VaterDistribution	
New	remove valve disregard add valve	6/21/2018 11:15:54 AM	ERMU_MOBILE9	kolson	1317407135447356	22.jpg V	VaterDistribution	
New	curbstop remove valve	6/21/2018 11:01:50 AM	ERMU_MOBILE9	kolson	1317407050982510		VaterDistribution	
New	it is hydrant isolation v	6/21/2018 10:33:54 AM	ERMU_MOBILE9		1317406883397353		VaterDistribution	
New	disregard add valve hydrant isolation valve	6/21/2018 10:26:17 AM	ERMU_MOBILE9	kolson	1317406837688683	33.jpg V	VaterDistribution	
New	add lines see sheet add lines	6/20/2018 2:00:00 PM	ERMU_MOBILE9	kolson	1317399479984162	11.jpg V	VaterDistribution	
New	see sheet	6/20/2018 1:55:43 PM	ERMU_MOBILE9	kolson	1317399454348098	76.jpg V	VaterDistribution	
New	add gate valve move line off of vards	6/19/2018 1:47:28 PM	ERMU_MOBILE9	kolson	1317390764799514	74.jpg V	VaterDistribution	
New	see sheet	6/19/2018 11:27:47 AM	ERMU_MOBILE9	kolson	1317389926751666	19.jpg V	VaterDistribution	
New	move line off of yard see sheet	6/19/2018 11:02:09 AM	ERMU_MOBILE9	kolson	1317389772898886	38.jpg V	VaterDistribution	
New	move line off of house see sheet	6/19/2018 10:59:40 AM	ERMU_MOBILE9	kolson	1317389757979150	86.jpg V	VaterDistribution	
New	add lines see sheet	6/19/2018 10:57:23 AM	ERMU_MOBILE9	kolson	1317389744293382	75.jpg V	VaterDistribution	
New	see sheet	6/19/2018 10:53:40 AM	ERMU_MOBILE9	kolson	1317389721982319	85.jpg V	VaterDistribution	
New	add lines see sheet	6/19/2018 10:53:09 AM	ERMU_MOBILE9	kolson	1317389718894899	11.jpg V	VaterDistribution	
New	move line off of yard see sheet	6/19/2018 10:36:28 AM	ERMU_MOBILE9	kolson	13173896188245772	26.jpg V	VaterDistribution	
New	add lines see sheet	6/19/2018 10:31:39 AM	ERMU_MOBILE9	kolson	1317389589908431	52.jpg V	VaterDistribution	
New	add line see sheet	6/19/2018 10:28:25 AM	ERMU_MOBILE9	kolson	13173895705286269	91.jpg V	VaterDistribution	
New	move valve see sheet and measure	6/19/2018 10:25:31 AM	ERMU_MOBILE9	kolson	1317389553120685	36.jpg V	VaterDistribution	
New	add gate valve	6/19/2018 10:24:18 AM	ERMU_MOBILE9	kolson	1317389545872125	86.jpg V	VaterDistribution	
New	move line off of garage see sheet	6/19/2018 8:55:23 AM	ERMU_MOBILE9	kolson	1317389012365238	23.jpg V	VaterDistribution	
New	add line see sheet	6/19/2018 8:52:53 AM	ERMU_MOBILE9	kolson	1317388997295251	78.jpg V	VaterDistribution	
New	add valve see sheet	6/19/2018 8:49:49 AM	ERMU_MOBILE9	kolson	1317388978955499	59.jpg V	VaterDistribution	
New	move line off of yard see sheet	6/19/2018 8:46:44 AM	ERMU_MOBILE9	kolson	1317388960460307	13.jpg V	VaterDistribution	
New	move line off of yard see sheet	6/19/2018 8:45:35 AM	ERMU_MOBILE9	kolson	1317388953474814	39.jpg V	VaterDistribution	
New	move line off of yard see sheet	6/19/2018 8:44:32 AM	ERMU_MOBILE9	kolson	1317388947175723	85.jpg V	VaterDistribution	
New	add line see sheet	6/19/2018 8:43:23 AM	ERMU_MOBILE9	kolson	13173889403587119	90.jpg V	VaterDistribution	
New	move line off of yard see sheet	6/19/2018 8:41:57 AM	ERMU_MOBILE9	kolson	1317388931693096	71.jpg V	VaterDistribution	
New	move line off of yard see sheet	6/19/2018 8:39:44 AM	ERMU_MOBILE9	kolson	1317388918468153	50.jpg V	VaterDistribution	
New	move line off of yard see sheet	6/19/2018 8:37:59 AM	ERMU_MOBILE9	kolson	1317388907920814	96.jpg V	VaterDistribution	
New	Add main	6/18/2018 3:21:18 PM	ERMU_MOBILE5	evolk	1317382687824316	59.jpg V	VaterDistribution	
New	add valve	6/15/2018 2:00:29 PM	ERMU_MOBILE5	evolk	1317356282933822	57.jpg V	VaterDistribution	-

Setting

🐤 infraMAP Manager 8.7.3.1



						-
Dien	lav th	ne to	tal h	ased	00.2	fiel

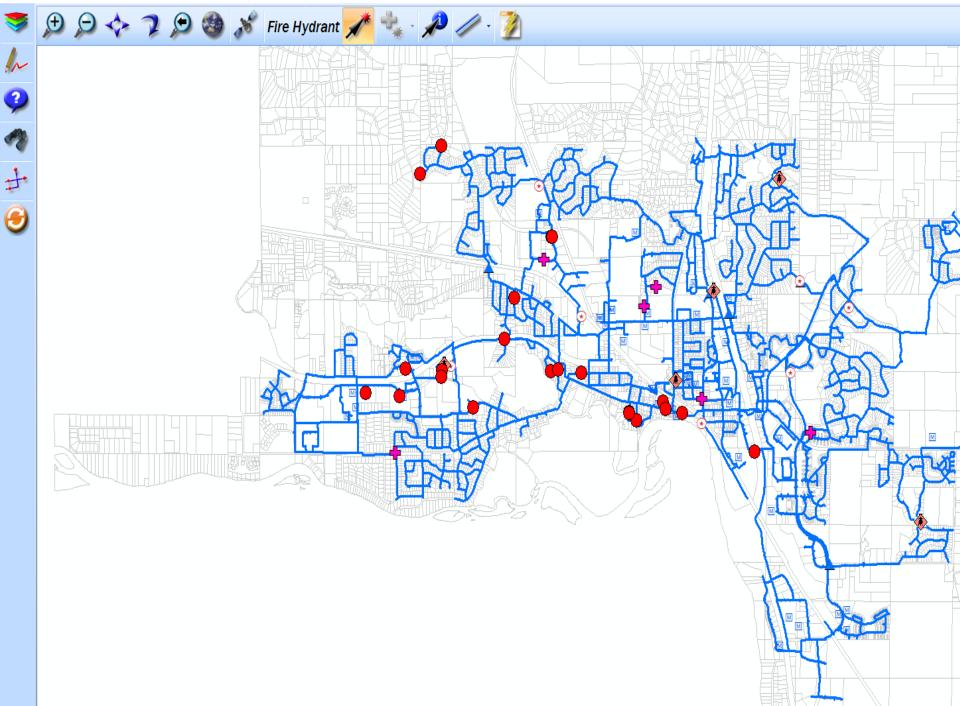
Letter Template:

SQL Query

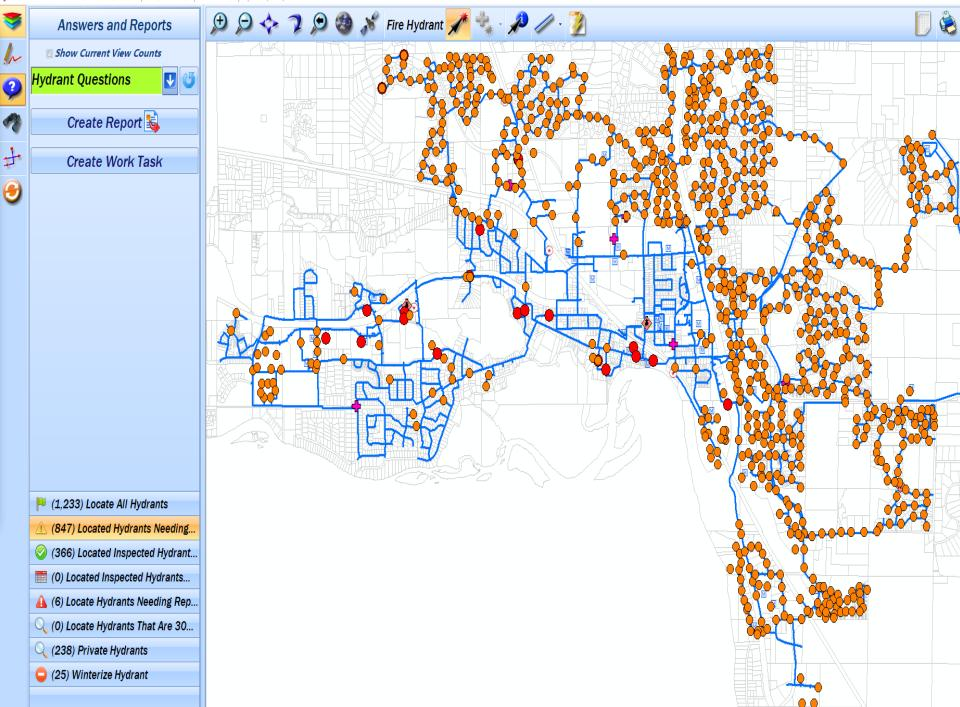
E Save Question Definition

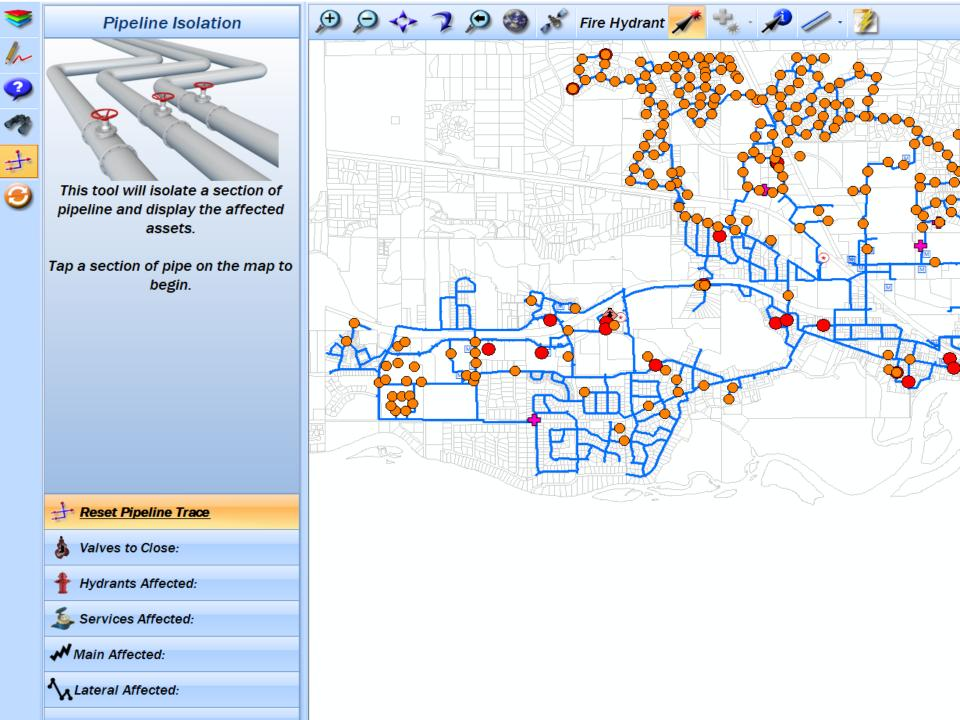
🚫 Cancel

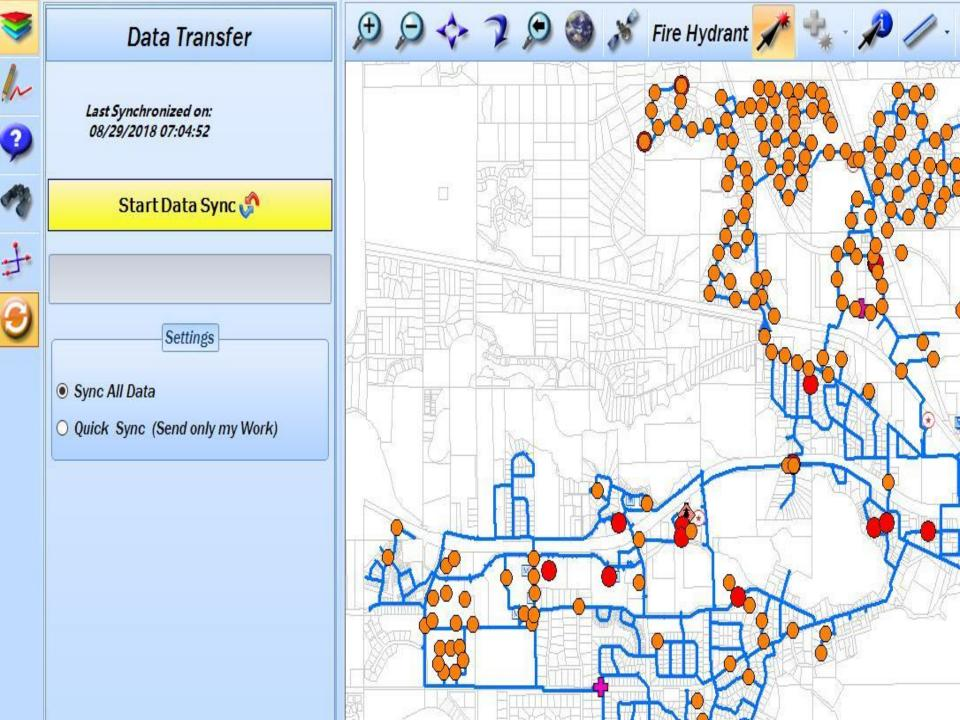
...



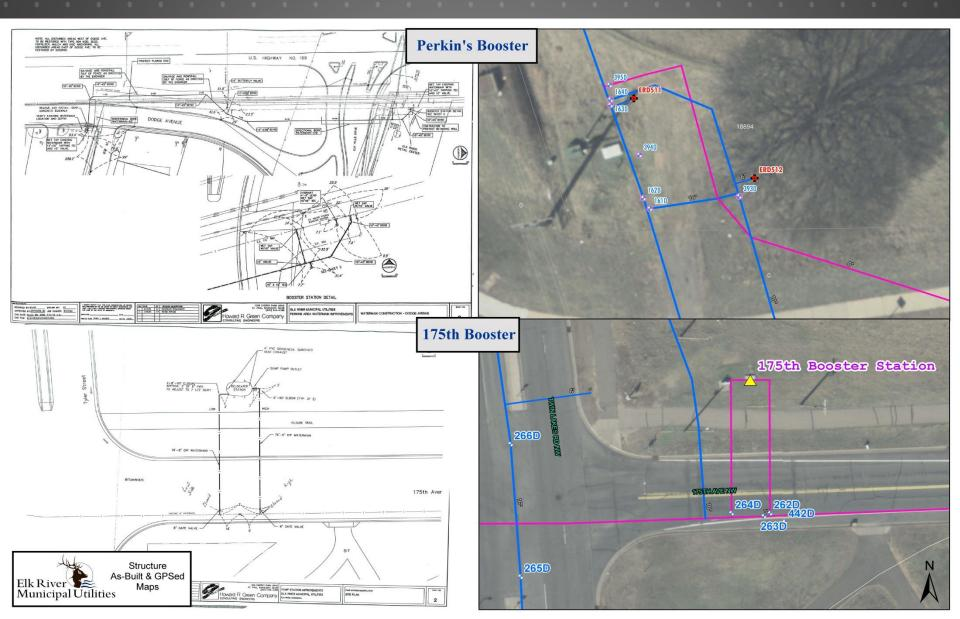
💠 infraMAP Field 8.7.2.0 - C:\infraMAP\Field\Templates\Elk River\MapDocuments\Laptop.mxd (evolk)



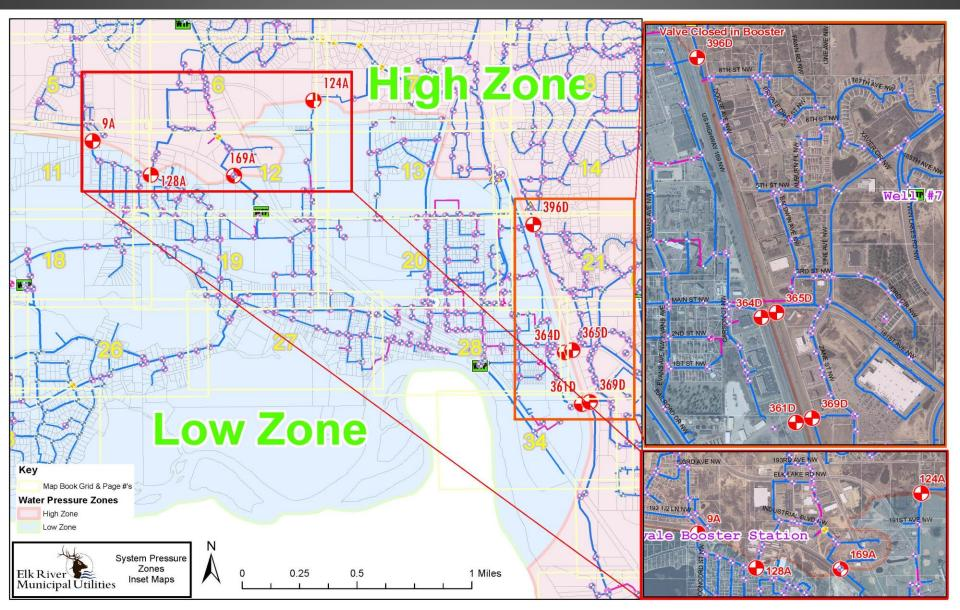




	Me	edia	• <u> </u>	Pri	nt/	Pu	blis	hin	g										



				ER	MU	l's ∖	Vat	er	Ma	ap	Boo	ok	Pag	ge						



Мар Кеу Gate Valves <all other values> /drants ivate, Winterize Hydrant Needs GIS Data Entered ValveCategory

Standard Hydrant eventiand - Winterize Hydrant

Customer/Stub High/Low Valve Other dard

Pressure Zones Low Zone High Zone Hydrant District <all other values> GateValveBox Туре

Tracer Wire & Locator Features

GateValveSign Other

SnakePit WaterMainLocatorSign anter Dirln ValveBox

6" RAW 10" - 24" RAW Abandoned Line Unknown Size

1.92

Watermains

2

5.8

10*-24*

under

000

...

BUILD THE FOUNDATION							
Communication is Key							
GIS opens the door to so many options							
You have to build it that way							
Field creation & planning will save so much time!							
Do the groundwork up front!							
 Think about every potential piece of data on each piece of equipment/materia) al/dat	o colcu	i hateli	n tha	ہ fiald		
 Domain/subtype creation 	all Gau	a carce	nated i		neid		
Write it down							
 Fields for comments/GIS comments/Mtc or repair comments (Flag Users) 							
Organize fields in Portal & Collector							
** Keep the order**							
You'll need it! Trust me ©							
Damage/Recovery Plan							
č							
Fail-Safes in place with IT							
Regular database maintenance							
Compress regularly, Copy databases for backup & be alert to database signs	of cor	ruptior	١				
VERY Slow, issues with snapping, glitchy items of concern							
Regular Server maintenance/updates							
Ours is copied every night automatically – Backup Server							
Have a plan in place to not forget things that will save you from issues later							

MAPPING APPS &	FX		=N	121							
In Use											
Collector, GNSS App, InfraMap											
In The Works											
Survey123 & StoryMaps											
Future Use											
AppSuite, Sites, ArcGIS Hub, Inst	ights &	Dasht	oard								
Beneficial To Industry											
Workforce (ERMU won't need -	- NISC)										
🔹 🔹 🕨 Assign tasks, locational referenc	e & recc	ord mai	ntèna	.nce/re	pair a	ctivit	ies				

SURVEY 123

A A	8	C	A		J		к	 L	
1 type 💌	name 💌		appearance			-			
integer	DamageReportNumber_2018	2018 Damage Report - Survey#:	hide-input						
3 dateTime		Date & Time Observed:		noi	w()				
select_multiple Emplo	Employee	Inspector(s):	minimal						
5 geopoint	DamageLocation	Location of Damage/Concern (Geo Point):							
select_multiple Damag	Damageditem	What is damaged or needs further inspection? (Comment w/specifics)	minimal						
7 image	DamagePhoto1	Photo of Damage:							
3 image	DamagePhoto2	Photo of Damage2:						S(DamagePhoto1)	
9 text	Survey123Comments	Initial Inspection Comments:	multiline						
10									
1 select_multiple yes_no	OILeakYNpcb	is there an oil leak / Any visible oil/weeping/oiscoloration to signity leak / (if so, contact PCR Manager &S&P)							
2 select_one yes_no	ContactPCBmgr	Did you contact the PCB Manager?						\${OilLeakYNpcb}=Yes	
3									
4 begin group	GroupOilLeakPCB	<center>Oil Leak - PCB Management</center>	compact					\${OilLeakYNpcb}='Yes	
5 text	AddressOilLeakPCB	Address of Leak (Please be specific + detailed):							
6 select_multiple OilLea	k TransformerType	Oil Leak Source Type (Complete a survey for each leaking item):							
select_one yes_no	LeakProtocolAdherence	Vvas Oli Leak Cleán-Up Protocol Pollowed / (Get Instructions From PCB							
g text	LeakingItemDescription	Manufacturar, PCR Tectino Data - PLEASE RE THOUROUGH	multiline						
select_one yes_no		Did 5 gallons of oil or less leak? (Educated Guess)							
image	LeakPhotoPCB	Photo of Leak:							
image	LeakPhotoPCB2	Photo of Leak2:						\${LeakPhotoPCB}	
2 image	LeakCleanupPhoto	Photo of Site Cleaned - Final:							
image	LeakCleanupPhoto2	2nd Photo of Site Cleaned - Final:						\${LeakCleanupPhoto}	
end group									
5									
5									
7									
select_multiple yes_no	CustomerUtilNeedsContact	Loss a customer or another utility need to be contacted to resolve an issuerto							
begin group	GroupCustUtilContact	<center>Customer/Utility/Owner Contact</center>	compact					\${CustomerUtilNeedsC	contact]='Yes'
text	AddressNameCustomerContact	Address(es) of Customers That Need/Had Contact From Damage of This Damaged Item Location:							
	r CustomersUtilsToContact	Who Needs/Needed To Be Contacted?							
2 select_multiple Custor		Customer Contacted?							
g dateTime		When Was Contact Made/Attempted?							
text	CustomerORutilityContactComm	made place detail in comments):	multiline						
5 select_one yes_no	CustomerUtilityFollowUpNeeded	Follow Up or Inspection Needed?							
() H survey choic	es settings types	1	along and a second s	11					

Storm Damage Test 🗏 🕐 🏢 7/17/18 - 8/27/18 🛛 Filter 🛛 Report (Beta) Export 🗸 Open in Map Viewer 🛛 Show individual response 🌑 Esri Canada, Esri, HERE, Garmi Form_2 (Features: 1, Selected: 0) Is there an oil leak? A Did you contact the Address of Leak Date & Time Inspector(s): What is damaged or Initial Inspection Oil Leak Source Type Was Oil Leak Clean- Leaking Item Did 5 gallons of oi needs further visible PCB Manager? (Please be specific + (Complete a survey Up Protocol Description (Size, or less leak? Comments: bserved: inspection? oil/weeping/discolorat detailed): for each leaking Followed? (Get LocationID (ex: D2), (Educated Guess) (Comment to signify leak? (If so, item): Instructions From weight, gallons, serial#, Manufacturer, PCB contact PCB Manager ASAP) w/specifics) PCB Manager) Testing Data -PLEASE BE THOUROUGH) ul 17, 2018 Ahauge, Mthiry Other Test yes

2018 Damage Report - Surv	ey#:
123	
Date & Time Observed:* Any comments?	
2018-08-27	③ 14:42
Inspector(s):* Angela Hauge Mark Fuchs	•
Tom Geiser	Point):*
Mitch Girtz	had been
Derek Groebner	
Angela Hauge	-
Elk River Ra	insey Rice Lake
Minneapol	lis St Paul Powered by P

Test: Storm Damage Survey For August 14, 2018

What is damaged or needs further inspection? (Comment w/specifics) -

Lon: -92.96754

Hardware

Photo of Damage:

(Lat: 45.40505

Click here to upload image file. (<10MB)	

Photo of Damage2:

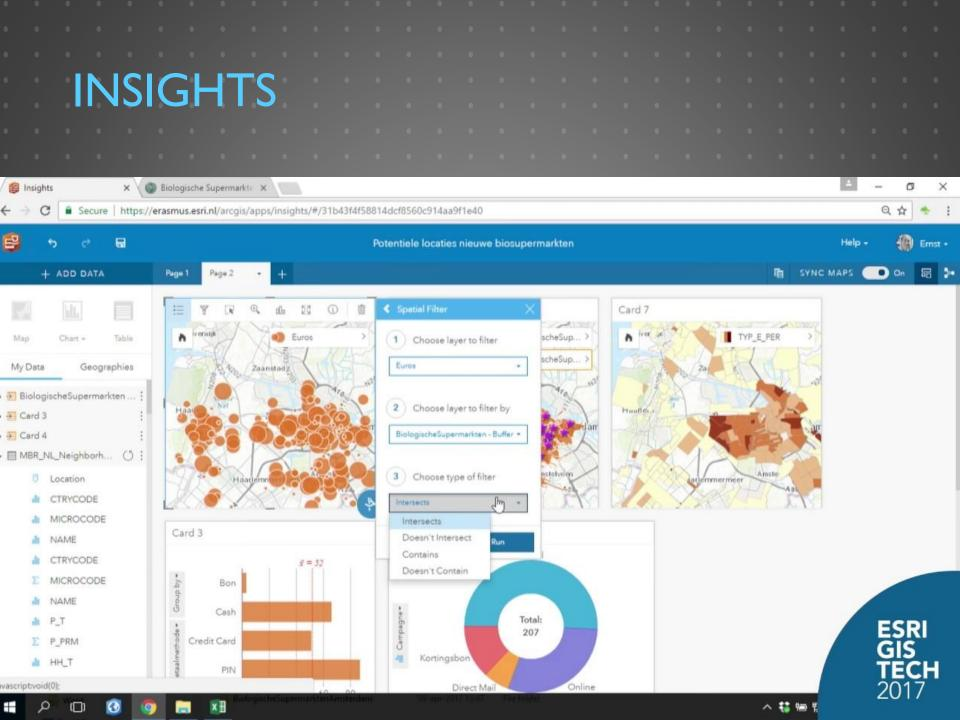
Click	here to	unload	image	file	(<10MB)

Initial Inspection Comments:

Is there an oil leak? Any visible oil/weeping/discoloration to signify leak? (If so, contact PCB Manager ASAP)

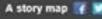
Yes

No No

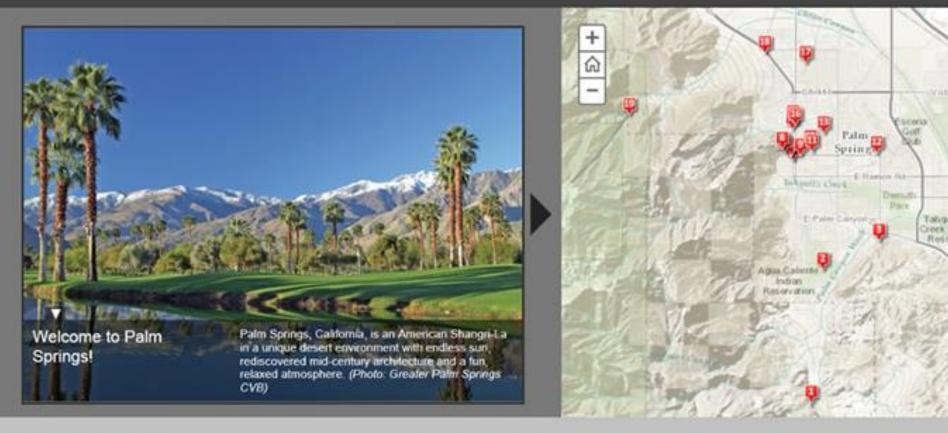


Palm Springs Map Tour

A selection of cool places to discover in this fantastic desert resort.









Indian Canyons



Indian Canyons Golf Recort



Eirod House

-



Palm Canyon Drive



Luis California Bistro

-





Paim Springs Art Huseum

UP & COMING																
In the next year																
Put into use across the comparison	iny															
Use out in the field																
Keep CAD going for a	nother	year	ort	wo												
Paper Map books?																
Management Utilization																
System analysis & Maintenane	ce Plan	ning														
Customer Utility Network I	Mana	gen	nen	It												
Next 5 years for ERMU			•		•	•	•	0		0			•		•	•
NISC Integration		_					-	-		TH AVE	_	۴	Se	rvice Conn	ection	
Next I-2 years							e	*	den	• (3)	17	÷.		drant		
			STON RI				6	*	(2 of 3)		<> = ×		1	 Out of Se In Service 		
* Any pointers??			N WATERIN						Lateral: 5833 Facility Identif Install Date	1.	31, 1899	piun Piask		Closed		
3 County Territory							8	T	Material Line Type Diameter	Copper Domestic			Ну	drant Valve		
Service Points							0		Water Type	Potable Wi	ater			Ball Butterfly Cone		
					NORTH	e Avt		+		• B	NORTH	0 6	0	Gato		Ψ

.

1 0

a-

I I

-0

a.

map USOS U

1

-00-

Province of Ontario, Earl HERE Del orme, Inte

*

5 50 6on

000

RE-CAP										
▶ Intro										
History of Mapping @ ERMU										
Current Mapping @ ERMU										
 Enterprise 										
 GPSing – Hardware & Software 										
Media – Print/Publishing										
▶ InfraMap (Water)										
Build The Foundation										
Mapping Apps & Extensions										
► In Use										
Future Use										
Up & Coming										
► Re-Cap										
	0	•	•							

THANK YOU!!

Elk

Elk

14th and 1

ANY QUESTIONS?

EIK