
Postcards

"Imagine Sending These Out While On Vacation."


To Navigate Photos Use The "Next" and "Previous" Arrows Below



IMG18001 AERIAL VIEW OF DOWNTOWN CEDAR KEY FLORIDA



IMG18002 BACK OF POST CARD READS - 2ND ST AT)



IMG18003 BACK OF POST CARD READS - VIEW OF MAIN STREET CEDAR



Bathing Party.

IMG18004 BATHING PARTY, CEDAR KEY FLORIDA



IMG18005 BAYOU CEDAR KEY 1910



S. T. WHITE

BIRD'S-EYE VIEW, LOOKING NORTH-EAST, CEDAR KEY, FLA.

IMG18006 BIRDS EYE VIEW LOOKING NORTH-EAST, CEDAR KEY FLA - S T WHITE



IMG18007 BIRDS EYE VIEW OF CEDAR KEY FROM DOCK



IMG18008 BUILDING MARKED 'X' WAS APPARENTLY USED BY THE CEDAR KEY




IMG18009 BUSINESS SECTION, CEDAR KEYS, FLA 1930



IMG18010 CEDAR KEY FISHHOUSE AND OYSTER HOUSE ON BIG DOCK



IMG18011 CEDAR KEY HISTORICAL MUSEUM COMING SOON



IMG18012 CEDAR KEY MAYOR TOM BREWER, MRS.



IMG18013 CEDAR KEY SPONGE DOCK - BACK OF POST CARD READS - THIS IS THE DOCKS WHERE WE TIE UP WHEN WE ARE NOT ON PATROL



IMG18014 CEDAR KEY WATERFRONT



IMG18015 CITY PARK, CEDAR KEY FLORIDA - EARLY 1900'S




IMG18016 DOWNTOWN CEDAR KEY FLORIDA



IMG18017 FAMILY




IMG18018 FREE TRAILER CAMP



IMG18019 HODGES, JOHNSON FISH HOUSE AND THE DEPOT, BARRELS ON THE TOP WERE FOR FIRE - CEDAR KEYS FLA



IMG18020 IMG01054 JOE WILSON'S HOME, CEDAR KEY



IMG18021 IMG01055 FISH HOUSE AND OYSTER FACTORY (IN BACKGROUND), CEDAR KEY




IMG18022 IMG01057 SPONGE DOCK, CEDAR KEY




IMG18023 IMG01058 FIBER FACTORY, CEDAR KEY, POSTMARK 1916



IMG18024 IMG01059 CEDAR KEY HIGH SCHOOL, POSTMARK 1919







IMG18026 IMG01061 OYSTER CANNING FACTORY, CEDAR KEY,



IMG18027 IMG01062 WATER FRONT, CEDAR KEY CA. 1915




IMG18028 IMG01063 PALMETTO FIBER FACTORY, CEDAR KEY, ONE OF 3 IN THE WORLD, PUBLISHED FOR TREWICK'S PHARMACY, CEDAR KEY



IMG18029 IMG01064 SAME AS IMG01055, POSTMARK 1909, PUBLISHED BY S.J. WHITE, CEDAR KEY




IMG18030 IMG01065 CEDAR KEY LIGHTHOUSE, POSTMARK 1907




IMG18031 IMG01066 ROAD TO SCHOOL



IMG18032 IMG01067 S.T. WHITE, PUBLISHER



IMG18033 IMG01068



IMG18034 IMG01069 LEWIS AIRSTRIP, 2,700 FOOT MACADAM RUNWAY ON PINEY POINT, CEDAR KEY



IMG18035 IMG01070 CEDAR KEY LOOKING NORTH, BOOTHBY HOUSE




IMG18036 IMG01072 SEAHORSE LIGHTHOUSE, CEDAR KEY




IMG18037 IMG01073 SHRIMP BOAT AT SUNSET, CEDAR KEY




IMG18038 IMG01074 BAYOU, CEDAR KEY, POSTMARK1910




IMG18039 IMG01075 AERIAL VIEW LOOKING NORTHWEST, CEDAR KEY, PARK PLACE NEXT TO BIG DOCK





IMG18041 IMG01077 SPONGE FLEET IN HARBOR, CEDAR KEY, EARLY 1900S



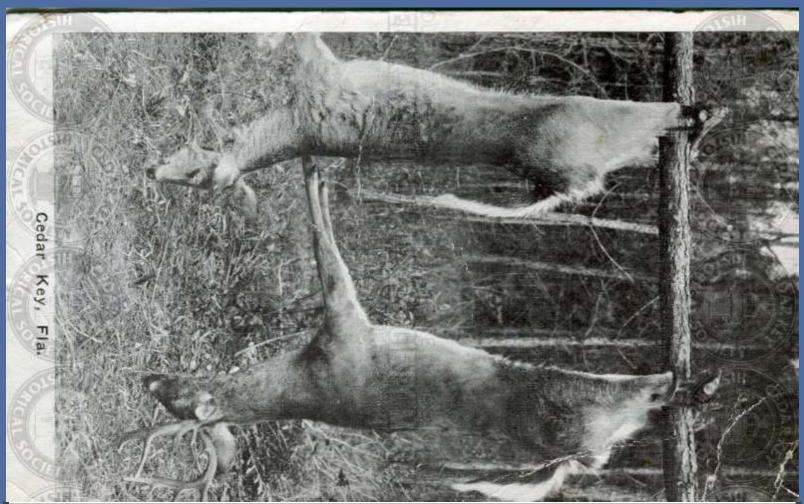
EDAR MEY HISTORICAL SOCIETY MUSEUL © 2021 ALL RIGHTS RESERVED



IMG18042 IMG01078 CEDAR KEY STREET SCENE, X MARKS BUILDING



IMG18043 IMG01079 HOME OF W.C. BRYCE, CEDAR KEY



IMG18044 IMG01080 CEDAR KEY, EARLY 1900S



IMG18045 IMG01081 MAIN STREET, CEDAR KEY, CAPTIONED AN ISLAND FISHING VILLAGE WITH THE PEACE AND CHARM OF YESTERYEAR



IMG18046 IMG01082 PALMETTO HOTEL. CEDAR KEY,EARLY 1900S,CORNER



IMG18047 IMG01083 BATHING PARTY, CEDAR KEY



W. B. Ellis' Restaurant.

IMG18048 IMG01084 W.B.ELLIS' RESTAURANT, CEDAR KEY



IMG18049 IMG01085 SEAHORSE LIGHT HOUSE, CEDAR KEY




IMG18050 IMG01086 BAYOU SCENE, CEDAR KEY, PUBLISHED (IN GERMANY) FOR R.T. WALKER, DRUGGIST, CEDAR KEY



R. T. WALKER, PUB.

RESIDENCE, CEDAR KEY, FLA.

IMG18051 IMG01087 BRICE HOUSE, BUILT BY C.B. ROGERS, POSTMARKED 1906



IMG18052 IMG01088 CEDAR KEY SHORE, ATSENA OTIE IN BACKGROUND



IMG18053 IMG01089 AERIAL VIES OF CEDAR KEY



IMG18054 IMG01091 BIRD'S EYE VIEW, CEDAR KEY



IMG18055 IMG01092 MAIN STREET, CEDAR KEY, 1950




IMG18056 IMG01093 BAYOU VIEW, CEDAR KEY, BRICE HOUSE ON LEFT



IMG18057 IMG01094 CEDAR KEY SCENE, 1920



IMG18058 IMG01095 CEDAR KEY SHORE LOOKING EAST



IMG18059 IMG01096 THE WHITE HOUSE, CEDAR KEY, S.T. WHITE, PROPRIETOR, \$2.00 PER DAY, EARLY 1900S



IMG18060 IMG01099 SHRIMP BOATS,DOCKED AT FISHING PIER OFF BIG DOCK, CEDAR KEY




IMG18061 IMG01100 BIRD'S EYE VIEW LOOKING NORTHEAST, CEDAR KEY





IMG18062 IMG01102 BUSY DOCKS AT FERNANDINA, RAILROAD TO CEDAR KEY IN FOREGROUND



IMG18063 IMG01103 BIG DOCK CEDAR KEY, LOOKING EAST



IMG18064 IMG01104 THE HARBOR, CEDAR KEY



IMG18065 IMG01105 BUSINESS SECTION, MAIN STREET CEDAR KEY, 1930



IMG18066 IMG01106 ISLAND HOTEL



IMG18067 IMG01107 BRYCE HOUSE WITH LITTLE RED BRIDGE (NOW ROAD IN FRONT OF NAPA)



IMG18068 IMG01108 CEDAR KEY COUNTRY STORE



IMG18069 IMG01109 FIBER FACTORY



IMG18070 IMG01110 BEACH FRONT MOTEL



IMG18071 IMG01111 SPONGES ON THE BIG DOCK



IMG18072 IMG01112 FREE TRALER CAMP, CEDAR KEY



TOMAN COMMAN COM

IMG18073 IMG01113 CEDAR KEY DINOSAUR ON HODGSON HILL, DESTROYED IN 1960 STORM



IMG18074 IMG01114 BUSINESS SECTION LOOKING EAST,



IMG18075 IMG01116 THOMAS'S GUEST HOUSE



IMG18076 IMG01117



IMG18077 IMG01118 MAIN STREET (2ND STREET) LOOKING WEST, ISLAND HOTEL ON RIGHT




IMG18078 IMG01119 CITY PARK BEACH, CEDAR COVE IN BACKGROUND



IMG18079 IMG01120 BAIT AND TACKLE AND SUNDRY STORE ON THE BIG DOCK



IMG18080 IMG01121 CITY PARK, EARLT 1900S




IMG18081 IMG01122 TRAIN ON BIG DOCK, HODGES, JOHNSON FISH _I



PUB. BY R. T. WALKER.

IMG18082 IMG01123 BIG DOCK, POSTMARKED 1910, SENDER MARKED ON



IMG18083 IMG01124 INDIAN MOUND, CEDAR KEY




IMG18084 IMG01125 BEACH AT FIRST STREET, CHARPIA'S HOUSES ON LEFT, HODGE'S COTTAGES ON RIGHT




IMG18085 IMG090



IMG18086 IMG107



IMG18087 IMG115



IMG18088 LEWIS AIRPORT, 2700' MACADAM RUNWAY ON PINEY POINT, ONE MILE FROM CENTER OF CEDAR KEY - PUBLISHED BY DON PIEL



IMG18089 LOOKING EAST OVER THE CEDAR KEY COASTLINE - CEDAR KEY POST CARD EARLY 1920'S




THE GULF, CEDAR KEYS, FLA.

PUB. BY R. T. WALKER.


IMG18090 LOOKING SOUTH OVER THE DEPOT - POST CARD READS - THE GULF, CEDAR KEYS FLA PUBLISHED BY R T WALKER 1910



IMG18091 MAIN STREET OF CEDAR KEY 1950



IMG18092 PALMETTO FIBRE FACTORY - PUBLISHED FOR TRAWICK'S PHARMACY, CEDAR KEY FLORIDA



IMG18093 POST CARD FROM THE WHITE HOUSE MOTEL EARLY 1920'S



IMG18094 POST CARD READ - ORIGINAL BANK BUILDING ESTABLISHED 1912, SAVINGS INSURED SAFE - CEDAR KEY STATE BANK



IMG18095 POST CARD SENT FROM CEDAR KEY FLA 1920



IMG18096 RESIDENCE OF W C BRYCE, CEDAR KEYS FLORIDA



IMG18097 ROAD TO SCHOOL




IMG18098 SEA HORSE LIGHT HOUSE, 1907



IMG18099 SEA HORSE LIGHT STATION - NOSTALGIC PHOTO ART BY JOE DAURER



IMG18100 SHRIMP BOATS AT BIG DOCK



IMG18101 SPONGE FLEET IN THE HARBOR, CEDAR KEYS FLORIDA – J.P. AMBROSE PUBLISHER



IMG18102 STANDING IN FRONT OF FISHBONZ LOOKING ACROSS THE BACK BAYOU - CEDAR KEY FLA



IMG18103 SUNSET BEHIND A SHRIMP BOAT AT THE DOCKS IN CEDAR KEY



IMG18104 VIEW OF HIGHWAY COMING INTO CEDAR KEY FLORIDA



W. P. Filis! Restaurant.
IMG18105
W B ELLIS' RESTAURANT CEDAR KEY FLA



IMG18106 WATER FRONT ON FIRST STREET ATSENA OTIE IN BACKGROUND - CEDAR KEY FLORIDA