

CAMPING | DINING | EXPLORING | FISHING | HISTORY | HOT SPRINGS | LODGING | SHOPPING | SPECIAL EVENTS



A land created by fire and ice, settled by hardy pioneers, with four seasons of scenic beauty and outdoor recreation, the Alpine Sierra region offers adventure and exploration, paired with a unique and restful vacation experience.



Chamber of Commerce Board of Directors, its members and staff, we would like to welcome you to the smallest county by population in California. seeking fame, fortune and a new life. Alpine County was officially founded at the height of

The name "Alpine" was chosen because Scandinavian miners who had immigrated from Europe thought that the region's grassy river valleys, vast surrounding forests and snowcapped peaks reminded them of mountain ranges of their homeland.

A world of "uns" - that is: untamed, uncommercialized, and nearly uninhabited, Alpine County beckons you. Experience our crystal clear alpine lakes, endless forests, mountain peaks, stars that meet the heavens, world class trout streams, small town hospitality, two people per square mile...and you.

The Alpine County Chamber of Commerce hopes that this Visitors Guide will be helpful to you in planning your next visit. Please use this guide to find dining, history, lodging, services, shopping, recreation, and helpful information with regards to our National Forest.

Ino people per square mile... And you.

n 1844, explorers discovered what was to eventually become California's least populated county. More than 150 years later, the population remains a whopping 1,200*.

In 1844, John Fremont and Kit Carson brought notice of a possible new travel route across the Sierras into California. In 1848, members of the Mormon Battalion began using the route, followed by the Gold Rush 49ers a year later.

The excitement was short lived as the ore proved too stubborn to recover at a profit and men began to leave the area. The finishing blow came with the demonetization of silver in 1873, collapsing prices and closing the remaining mines. With that, the population quickly dwindled to fewer than 1,200.

Ebbetts Pass, now designated as Highway 4, was named for "Major" John A. Ebbetts. Originally recommended as a railroad crossing, Major Ebbetts died before the highway could be completed, the road was completed in 1864 connecting Bear Valley/Lake Alpine and Markleeville. Today the pass is a favorite area for camping, fishing and hiking.

Alpine County remained sparsely populated until the late 1960s, when Bear Valley and Kirkwood Ski Resorts were developed, increasing the current population to 1,200. With about 96% of the land set aside for public use, Alpine County's biggest asset is that of an outdoor paradise.

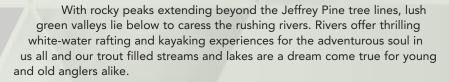
TOTAL AREA — 465,030 acres

(726.6 square miles)
Ranks 9th smallest of California's
58 counties. 96% of land is public;
with only 4% under private ownership

ELEVATION —


Ranges from about 4800' to 11,400'

GOVERNMENT — Markleeville is the County Seat



Remarkable Alpine County awaits you, and so does the hospitality of quaint resorts and the refreshing beauty of unspoiled wilderness. Frolic in meadows, admire wildflowers, revitalize in hot springs, enjoy our rich history and bask in fresh air and sunshine.

*The population of Alpine County can fluctuate between summer and winter months.



AREA CHAMBERS/ VISITOR INFORMATION

Alpine County Visitors Center Markleeville, CA

(530) 694-2475 www.alpinecounty.com www.deathride.com

Amador County Chamber of Commerce Jackson, CA (209) 223-0350 www.amadorchamber.com

Calaveras County Chamber of Commerce San Andreas, CA (209) 754-5400 www.calaveras.org

Calaveras Visitors Bureau Angels Camp, CA (209) 736-0049 www.gocalaveras.com

Carson Valley Chamber of Commerce Gardnerville, NV (775) 782-8144 www.carsonvalleynv.org

Carson Valley Visitors Authority Gardnerville, NV (775) 782-8145 www.visitcarsonvalley.org

El Dorado County Chamber of Commerce Placerville, CA (530) 621-5885 www.eldoradocounty.org

Lake Tahoe South Shore Chamber of Commerce Stateline, NV (775) 588-1728 www.tahoechamber.org

Lake Tahoe Visitors Authority South Lake Tahoe, CA (775) 588-5900

www.ltva.org www.tahoesouth.com Visitor Center CA: (530) 541-5255 Visitor Center NV: (775) 588-4591

COUNTY SERVICES

Assessor/Recorder

www.alpinecountyca.gov

Administration (530) 694-2287

Alpine Christian Community Church Woodfords, CA (530) 694-1819

Auditor/Controller (530) 694-2284

Auditor/Controller (530) 694-2284

Community Development Building

and Planning Departments (530) 694-2140

County Clerk (530) 694-2281

County
Road Conditions (530) 694-2140 Cornice, The

Court Services (530) 694-2113

Department of Finance(530) 694-2286

Health Services (530) 694-2146

 Bear Valley
 (209) 753-6219

 Markleeville
 (530) 694-2120

Markleeville Public (530) 694-2924 Utility District

Markleeville Water (530) 694-2924 Company

Sheriff's Department
Bear Valley (209) 753-2321
Markleeville (530) 694-2231

Turtle Rock Park Campground Information (530) 694-2140

BLM (775) 885-6000

USFS - Carson Ranger District (775) 882-2766

Eastern AlpineVolunteer Fire Department
60 Diamond Valley Road
Woodfords, CA
(530) 694-2922

Kirkwood Volunteer Fire Department 33540 Loop Road Kirkwood, CA

Kirkwood, CA (209) 258-4444 www.kmpud.com

Lake Alpine Water Company, Inc. 3 Bear Valley Rd., Suite 109 Bear Valley, CA (209) 753-2409 www.lakealpinewater.com

U.S. Post Office P.O. Box 9998 Markleeville, CA (530) 694-2125

DINING & SHOPPING

7800 Bar & Grill 1511 Kirkwood Meadows Dr. Kirkwood, CA (209) 258-8880

Alps Haus Café 14841 Hwy 89 Markleeville, CA (530) 694-9494 www.alpshauscafe.com

Bear Valley Adventure Company 1 Bear Valley Rd.

Bear Valley, CA (209) 753-2834 www.bvadventures.com

> Carson Valley Inn 1627 US Highway 395 N Minden, NV (775) 782-9711

Cornice, The 1390 Kirkwood Meadows Dr. Kirkwood, CA (209) 258-7225 (seasonal) www.kirkwood.com J. Marklee Toll Station 14880 Hwy 89 Markleeville, CA (530) 694-2505

> Kirkwood General Store 1501 Kirkwood Meadows Dr. Kirkwood, CA (209) 258-7294 (call for hours) www.kirkwood.com

Kirkwood Inn Highway 88 Kirkwood, CA (209) 258-7304 (call for hours) www.kirkwood.com

> Kirkwood Mountain Sports 1377 Kirkwood Meadows Dr. Kirkwood, CA (209) 258-7240 (seasonal) www.kirkwood.com

Mad Dog Café and Market 290 A Old Pony Express Road Markleeville, CA (530) 694-2930

Markleeville General Store 14799 Hwy 89 Markleeville, CA (530) 694-2448 Find us on Facebook!

Schwan's Home Service Inc. Carson City, NV (775) 412-1908 www.schwans.com

Sorensen's Resort 14255 Hwy 88 Hope Valley, CA (530) 694-2271

> Stonefly 14821 Hwy 89 Markleeville, CA (530) 694-9999 www.stoneflyrestaurant.com

Timber Creek Rental
33611 Kirkwood Meadows Dr.
Kirkwood, CA
(209) 258-7405 (seasonal)
www.kirkwood.com

LODGING

Bear Valley Real Estate, Inc. & Vacation Rentals P.O.Box 5250 Bear Valley, CA (209) 753-2334 www.bearvalleyrealestate.com

Bear Valley Resort 2280 State Route 207 Bear Valley, CA (209) 753-2301 www.bearvalley.com

> Carson River Resort 12399 Hwy 89 Markleeville, CA (530) 694-2229 www.carsonriverresort.com

Carson Valley Inn 1627 US Highway 395 N Minden, NV (775) 782-9711

Creekside Lodge 14820 Hwy 89 Markleeville, CA (530) 694-2511

Kirkwood Lodging Kirkwood, CA (844) 471-3753 www.kirkwood.com

Kirkwood Mountain Resort P.O. Box 1 Kirkwood, CA (209) 258-6000 www.kirkwood.com

Markleeville Creek House
Markleeville, CA
(775) 291-6827
Listed on Airbnb and VRBO

Pyramid Peak Properties 1725 Grizzly Mountain Drive South Lake Tahoe, CA (530) 573-1888 www.pyramidpeakproperties.com

Sorensen's Resort 14255 Hwy 88 Hope Valley, CA (530) 694-2271

> South Lake Tahoe Timeshare Rentals South Lake Tahoe, CA (877) 815-4227 www.sellmytimesharenow.com/ timeshare/south+lake+tahoe/city/ buy-timeshare

The River House Markleeville, CA (775) 857-7777 Listed on Airbnb

REAL ESTATE & INSURANCE

Advanced Appraisal Services Markleeville, CA (530) 544-4665 www.karriebaker.com

Bear Valley Real Estate, Inc. & Vacation Rentals P.O.Box 5250 Bear Valley, CA (209) 753-2334 www.bearvalleyrealestate.com

Fromarc Insurance Agency Inc. 1156 Emerald Bay Road Suite A South Lake Tahoe, CA (530) 541-7797 www.fromarc.com

Intero Real Estate Services 14831 Hwy 89 Markleeville, CA (530) 694-2794

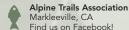
Markleeville Assets Holdings South Lake Tahoe, CA (775) 857-7777 sdobronte@gmail.com **Pyramid Peak Properties** 1725 Grizzly Mountain Drive South Lake Tahoe, CA (530) 573-1888 www.pyramidpeakproperties.com

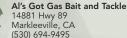
RECREATION & LEISURE

Alpine County Museum Markleeville, ČA (530) 694-2317 www.alpinecountymuseum.com



Alpine Massage 250 Old Pony Express Woodfords, CA (530) 320-0626





(530) 694-9495 www.alsgotgas.com

Alta Alpina Cycling Club Minden, NV (877) 845-2453 www.altaalpina.org

Arts of Bear Valley Arnold, CA www.aobv.org

Bear Valley Adventure Company 1 Bear Valley Rd. Bear Valley, CA (209) 753-2834

www.bvadventures.com Bear Valley Music Festival P.O. Box 5068

Bear Valley, CA (209) 813-0554 www.bearvalleymusicfestival.org

Bear Valley Resort 2280 State Route 207 Bear Valley, CA (209) 753-2301 www.bearvalley.com

> California Alps Cycling Markleeville, CA www.californiaalpscycling.bike/

Carson River Resort 12399 Hwy 89 Markleeville, CA (530) 694-2229 www.carsonriverresort.com

D James Giant Yard Games Markleeville, CA (530) 318-3716

Find us on Facebook! **Grover Hot Springs State Park** Markleeville, CA

(530) 694-2248 Pool: (530) 694-2249, call for hours

Kirkwood Cross Country & Snowshoe Center Kirkwood, CA (209) 258-7287 (seasonal) www.kirkwood.com

Kirkwood Mountain Resort

P.O. Box 1 Kirkwood, CA (209) 258-6000 www.kirkwood.com

Serene Wilderness Tours

Markleeville, CA (530) 694-1625 www.sacred-journeys.com

Sorensen's Resort 14255 Hwy 88 Hope Valley, CA (530) 694-2271

Tahoe Fly Fishing Outfitters 2705 Lake Tahoe Blvd. South Lake Tahoe, CA (530) 541-8208 www.tahoeflyfishing.com

TGFT Productions LLC/Bike the West Stateline, NV (800) 565-2704

www.bikethewest.com **BUSINESS SERVICES/**

ORGANIZATIONS

Alpine Biomass Collaborative

200 Hot Springs Rd. Markleeville, CA (530) 694-2359 alpinebiomasscommittee.wordpress.com

Alpine Children's Center/Alpine Kids 60 Sage Avenue Markleeville, CA (530) 694-2934

Alpine County Friends of the Library 270 Laramie St. Markleeville, CA

(530) 694-2120 www.alpinecountyca.gov/ index.aspx?NID=363

Alpine Fire Safe Council Markleeville, CA (530) 694-1879

> Alpine Mobile Diesel 130 Old Pony Express Way Woodfords, CA (530) 721-7722

Alpine Trails Association Markleeville, CA Find us on Facebook!

Alpine Watershed Group 50 Diamond Valley Road Markleeville, CA (530) 694-2327 www.alpinewatershedgroup.org

Alta Alpina Cycling Club Minden, NV (877) 845-2453

www.altaalpina.org

Bear Valley Business Association P.O. Box 5400 Bear Valley, CA (209) 753-2334 www.visitbearvalley.org

Bear Valley Music Festival P.O. Box 5068

Bear Valley, CA (209) 813-0554 www.bearvalleymusicfestival.org

C.G. Celio & Sons Woodfords, CA clint@cgcelio.com

Cut and Chiseled Markleeville, CA (951) 691-2727

www.cutandchiseled.com

Douglas Disposal Incorporated 1653 Lucerne Street Suite A Minden, NV (775) 782-5713 www.douglasdisposal.com

Ebbetts Pass Historical Association P.O. Box 5203 Bear Valley, CA (510) 593-5594

Ebbetts Pass Scenic Byway Association P.O. Box 2882 Arnold, CA (209) 728-8471 www.scenic4.org

Elizabeth Sears McIntosh Law Lodi, CA (510) 717-1512 www.elizabethsearslaw.com

Fishing the California Alps 19750 Hwy 89 #9 Woodfords, CA (530) 694-2966

Friends of Grover Hot Springs **Bodie Foundation** 3415 Hot Springs Road

Markleeville, CA (530) 694-9307 www.visitgroverhotsprings.org

Fromarc Insurance Agency Inc. 1156 Emerald Bay Road Suite A South Lake Tahoe, CA (530) 541-7797 www.fromarc.com

Heritage Tourism Committee P.O. Box 275 Markleeville, CA

Kirkwood Service Station (no attendant on duty) Kirkwood, CA www.kirkwood.com

Live Violence Free 100 Foothill Road #A Markleeville, CA (530) 694-1853 www.liveviolencefree.org

Magical Markleeville Christmas Faire Committee Markleeville, CA (530) 694-2714

Markleeville Enhancement Club Markleeville, CA

Radach Construction PO Box 68 Markleeville, CA (775) 782-0499

Rotary Club of Ukiah Ukiah, CA (707) 489-2191 www.ukiahrotary.org

SBDC-Small Business Devlopment Center 56 S. Lincoln Street Stockton, CA (209) 954-5089

TGFT Productions LLC/Bike the West Stateline, NV (800) 565-2704 www.bikethewest.com

Vivian Powers Photography Markleeville, CA (310) 266-6888 Find us on Facebook!

INDIVIDUAL MEMBERS

Brissenden, John and Patricia Hope Valley, CA

Burchiel, Richard Cambria, CA

Crawford, Beverly Markleeville, CA

Cressaty, John and Beth Markleeville, CA

Daniels, Margaret Gardnerville, NV

Gentry, Walter Markleeville, CA

Haller, Douglas and Christine Danville, CA

Harley Davidson of Glendale, Oliver Shokouh Markleeville, CA (818) 246-5618 www.glendaleharley.com

Hartman, William Walnut Creek, CA

Harvey, Richard A, MD Markleeville, CA

Leonard, Daniel Mill Valley, CA

McLaughlin, Mark and Karen Los Gatos, CA

Wilson, Jim Benicia, CA

BUSINESS COMMUNITIES

Markleeville/Woodfords

Bear Valley/Lake Alpine

Kirkwood/Hope Valley

See map 3 pages forward for community locations.

A

Ipine County includes portions of three National Forests: the Humboldt-Toiyabe, Eldorado, and Stanislaus National Forests, as well as two wilderness areas: the Carson-Iceberg and Mokelumne Wilderness. While National Forests emphasize resource preservation and the concept of "multiple use," wilderness areas are designated to retain the natural and untamed character of wild places. In the Carson-Iceberg and Mokelumne Wilderness areas, nature prevails and opportunities for solitude and serenity abound.

CARSON-ICEBERG WILDERNESS:

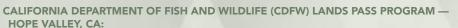
From the majestic heights of Sonora Peak and the Dardanelles to the clear cool waters of the Carson River, the Carson-Iceberg Wilderness offers 160,000 acres of ruggedly beautiful, unspoiled terrain to delight your senses. With elevations ranging between 6,500 feet and 11,462 feet, this wilderness offers a landscape of striking contrasts from windswept Alpine peaks and sparkling glacial lakes to densely forested stands and sunny open mountain meadows. Hiking, backpacking, fishing, trail running and horse back riding are favorite wilderness activities. This remote area straddles the crest of the Sierra Nevada Mountains between Ebbetts Pass and Sonora Pass, and may be accessed through the following trailheads: Wolf Creek, East Carson River Trail/High Trail, Noble Creek, Ebbetts Pass, Hermit Valley, Heiser Lake, Stanislaus Meadow, Silver Valley, Lake Alpine, (Hwy 4) Corral Valley Trail, Snodgrass Trail, (Hwy 395) and Sonora Pass (Hwy 108).

MOKELUMNE WILDERNESS:

The Mokelumne Wilderness offers stunning mountain scenery and outstanding year-round recreational opportunities. Winter envelops the Mokelumne in white shimmering tranquility. Snow covered forests and meadows beckon to winter sports enthusiasts. During spring and early summer, Raymond and Reynolds Peaks gaze down from their lofty stations upon wildflowers dancing in broad open meadows as day-hikers and backpackers stroll by. During the fall, golden Aspens stand in sharp relief against an azure blue sky inviting all to come and share in their splendor.

The Mokelumne is located south of Highway 88 and north of Highway 4. Access into the Mokelumne Wilderness may be gained through one of the following trailheads: Wet Meadows (which also serves the Pacific Crest Trail), Blue Lakes, Ebbetts Pass and Carson Pass. Required wilderness permits and information about the Mokelumne and Carson-Iceberg Wilderness may be obtained at the following locations or visit the National Forest Service website at www.fs.fed.us

Alpine Ranger Station Hwy 4 Bear Valley, CA (209) 753-2811 (Seasonal) Carson Pass Information Station Eldorado National Forest Hwy 88, Carson Pass (209) 258-8606 (Seasonal) Humboldt-Toiyabe National Forest Carson Ranger District 1536 S. Carson Street Carson City, NV 89701 (775) 882-2766 Stanislaus National Forest Calaveras Ranger Station Hwy 4 Hathaway Pines, CA 95233 (209) 795-1381



Lands passes are required for each visitor 16 or older, who is not carrying a valid hunting or fishing license in his or her own name. They are to be carried by the visitor while on the property. For more information, or to purchase a lands pass, visit www.wildlife.ca.gov/licensing/lands-pass.



CROSS COUNTY SKIING AND SNOWSHOEING INFORMATION:

Hope Valley Junction of Highway 88 and 89, west to Burnside Lake Road. Skiing opportunities for all skill levels. Favorite spots include Burnside Lake and Mokelumne Wilderness. Kit Carson Pass, Highway 88 above Red Lake Ski Trails into Meiss Meadows and Round Top Lake, and Kirkwood Cross Country & Snowshoe Center.

Sno-park permits required in some areas.

SNOWMOBILING INFORMATION:

Hope Valley off Hwy 88 at Blue Lakes Road. Blue Lakes Road is 4 miles west of the Hwy 88 and Hwy 89 junction. Sno-Park permit required. Permits available at Mad Dog Cafe and Markét (Woodfords, CA; Subject to change). California sno-park permits available online (charges apply) at ohv.parks.ca.gov/snoparks.

California Campfire permits available online and in person at the Alpine County Chamber of Commerce office. Please visit www.preventwildfireca.gov. for more information, or call (530) 694-2475.

Information provided under direction by the USFS and subject to change without notice.





BEAR VALLEY MUSIC FESTIVAL

The Bear Valley Music Festival is an annual summer festival held from late July through early August, presenting a wide variety of live concerts including classical, rock, country and jazz. The concerts are performed in a large tent erected near the Bear Valley Lodge, which serves as a concert hall with seating for 500 and a stage large enough to hold a full symphony orchestra led by internationally recognized conductor Michael Morgan.



CALIFORNIA STATE CAPITOL

Exhibits on each California county line the first-floor north/south hallway in the Capitol's east wing. Visit the Alpine County exhibit on your next trip to Sacramento, California. The displays are in alphabetical order and ours is next to the Governor's office.



EBBETTS PASS SCENIC BYWAYS

In October, 2005, The U.S. Department of Transportation designated a 61-mile stretch of California Highways 4 and 89, between the towns of Arnold in Calaveras County and Markleeville in Alpine County as Scenic Byways. This designation recognizes roads for the scenery, cultural or historic significance, or for access to recreational activities. This program is designed to help communities preserve and promote their roads. Ebbetts Pass joins an elite group of only 125 designated byways in the United States.

www.deathride.com



Each July, cyclists from across the nation come to Markleeville for the Tour of the California Alps – Death Ride[®]. Hosted by the Alpine County Chamber of Commerce, this year marks the 40th anniversary.

Originally founded by Wayne Martin, the one-day ride features 129 miles and 15,000+ vertical feet of endurance climbing. The ride starts and finishes at Turtle Rock Park just outside of Markleeville. Join us on July 11, 2020 to celebrate 40 years of this iconic event. Visit www.deathride.com or call (530) 694-2475 for more information.



Area Attraction Guide

Camping Location	Sites	Elev.	Season	Contact	USFS	Private	County	State	BLM	PG&E	
1. Wolf Creek		6400	All Year	877-444-6777	Х						
2. Carson River Resort	9	5300	May-Oct	877-694-2229		X					
3. Markleeville Creek	10	5500	May-Sep	877-444-6777	Χ						
4. Grover Hot Springs	76	5900	All Year	(530) 694-2248				Χ			
5. Turtle Rock Park	28	6100	May-Oct	(530) 694-2140			X				
6. Indian Creek Rec. Area	29	5600	Apr-Oct	(775) 885-6000					Χ		
7. Crystal Springs	22	6000	Apr-Oct	877-444-6777	Χ						
8. Snowshoe Springs	13	6600	CLOSED	877-444-6777	Χ						
9. Kit Carson	12	6900	May-Sep	877-444-6777	Χ						
10. Sorensen's	25	7000	Jun-Oct	800-423-9949		X					
11. Hope Valley	20	7300	Jun-Sep	877-444-6777	Χ						
12. Blue Lake	73	8100	Jun-Oct	916-386-5164						X	
13. Woods Lake	25	8200	Jul-Oct	(209) 296-8895	Χ						
14. Caples Lake	34	7800	Jun-Oct	(209) 296-8895	Χ						
15. Kirkwood	12	7600	Jun-Oct	(209) 296-8895	Χ						
16. Silvertip	23	7500	Jun-Oct	(209) 795-1381	Χ						
17. Lake Alpine	27	7400	Jun-Oct	(209) 795-1381	Χ						
18. Pine Marten	33	7400	Jun-Oct	(209) 795-1381	Χ						
19. Silver Valley	25	7400	Jun-Oct	(209) 795-1381	Χ						
20. Mosquito Lakes	9	8000	Jun-Oct	(209) 795-1381	Χ						
21. Pacific Valley	9	7600	Jun-Oct	(209) 795-1381	Χ						
22. Hermit Valley	3	7500	Jun-Oct	(209) 795-1381	Χ						
23. Bloomfield	20	8000	Jun-Oct	(209) 795-1381	Χ						
24. Highland Lakes	35	8600	Jun-Oct	(209) 795-1381	Χ						
25. Silver Creek	22	6800	May-Sep	877-444-6777	X						

Disclaimer: All campground opening and closing dates are dependent upon road and weather conditions. For additional USFS and BLM information, visit www.recreation.gov and www.reserveamerica.com. For campfire permits, visit www.preventwildfireca.org/campfire-permit.

Fishing Waters	Location	Access	Distance from Highway
A. Heenan Lake **Special Regulations: Sunrise to Sun-	Hwy 89 Monitor Pass set, Friday – Sunday Only from Friday before Labor Day to	Auto the last Sunday in C	.5 miles from Highway 89 October, Artificial Lures/Barbless Hook only, Zero limit
B. Carson River – East Fork	Hangman's Bridge to Wolf Creek	Auto	Accessible on Highway 89
C. Carson River – East Fork Open all year – zero limit, artificial l	Hangman's Bridge to NV Stateline ures with barbless hooks	Foot	Approx. 10 miles
D. Markleeville Creek Please respect private property sig	Markleeville by Library Bridge ns, Great area for kids	Auto	Accessible by Library Bridge
E. Carson River – West Fork Handicap Fishing Access – Provide	Highway 88 and Highway 89 d by the Alpine County Chamber of Commerce	Auto/Foot	Pickett's Junction
F. Blue Lakes	South of Highway 88 on Blue Lakes Road	Auto/foot	Accessible via paved/dirt road
G. Red Lake	East of Carson Pass on Highway 88	Auto	
H. Woods Lake	South of High 88/West of Carson Pass	Auto	Accessible on Wood Lake Road
I. Caples Lake	West of Carson Pass on Highway 88	Auto/Foot	
J. Lake Alpine	Highway 4	Auto	
K. Mosquito Lake	Highway 4	Auto	
L. Mokelumne River	Highway 4/Hermit Valley	Auto/Foot	
M. Kinney Lakes/Kinney Reservoir	Highway 4	Auto/Foot	Kinney Lakes accessible from Kinney Reservoir
N. Silver Creek	Highway 4	Auto	
O. Wolf Creek	Wolf Creek Meadows	Auto/Foot	Accessible from Wolf Creek Road

Helpful Hints: Before heading out to your favorite fishing spot be sure to stop by one of the local businesses and authorized fishing license agents to:
Book a fishing guide • Purchase CA fishing license (1 day, 2 day or season available) • Get the latest fishing report • Buy live bait and tackle • Buy sandwich, snack, drink, sundries and sunscreen
Fish limit per person per day (5) excludes Heenan Lake and Carson River - East Fork, Hangman's Bridge to NV Stateline. If you see a violation, please report it to 888-334-2258.

Fish Plants: Alpine County Fish and Game Commission and the Alpine County Chamber of Commerce work closely together to stock the waterways here in Alpine County.

Businesses around the County have donation boxes to fund additional fish plants. California Fish & Wildlife stocks rivers and lakes in Alpine County throughout fishing season.

There is no schedule set as it depends on water quality and water temperature. Check dfg.ca.gov and alpinecounty.com for more information. Alpine County is in North Central Region 2.





HOPE VALLEY

Enjoy magnificent groves of Quaking Aspen surrounding this beautifully meadowed alpine valley named by the Mormon Battalion in 1848. Try side trips to Blue Lakes and Burnside Lake.



WOODFORDS CANYON

Follow the tumbling Carson River's West Fork from Hope Valley to the historic community of Woodfords and enjoy impressive stands of Cottonwood and Aspen trees.



MONITOR PASS

Dense groves of Aspen are found along this scenic highway, as well as fine examples of gnarled Sierra Juniper and stunning scenic vistas of the Sierra Nevada and Nevada's Great Basin desert.



FAST FORK CARSON RIVER

Explore the winding Carson River East Fork with an abundance of red and yellow foliage. Take a great side trip to Wolf Creek Meadows as well.



EBBETTS PASS — HWY 4 SCENIC BYWAY DESIGNATION

Colorful Aspen and Juniper trees contrast nicely against the volcanic rocks of Ebbetts Pass country. Many beautiful scenic pullouts are found along this dramatic highway.



HERMIT VALLEY

Aspen groves are found all along Highway 4 west of Ebbetts Pass. A side trip to Highland Lakes offers pristine alpine lakes and majestic scenic views.



BEAR VALLEY/LAKE ALPINE

Great Fall foliage is found in and around Bear Valley and serene Lake Alpine, with many great day hikes nearby.



See map two pages previous for locations of where to see Northern California's BEST Fall Colors noted by leaf icon.



isc Golf, also called Frisbee Golf, is a flying disc sport in which players throw a disc at a target. It is played using rules similar to traditional golf.

BEAR VALLEY

Rick's Revenge Disc Golf is an 18-hole course situated in a beautiful mountain meadow in Bear Valley, California, at 7000 feet of elevation. Scorecards are available at the first tee and at the firehouse. Terrain is natural and uneven with plenty of trees. 1444 Creekside Drive, Bear Valley, CA. Not open in winter.

KIRKWOOD

The DiscWood disc golf course is located above the Timber Creek base area at Kirkwood Mountain Resort. One of the West Coast's most challenging courses, our 18-hole course weaves through the trees and over mountainous terrain at 7800 feet. The course has something for everyone with a wide variety of terrain and stance challenges. Pick up scorecards and maps at the General Store or Kirkwood Mountain Sports Bike Shop. Open July through October. Not open in winter. www.kirkwood.com

MARKLEEVILLE

Great setting with beautiful mountain views, plenty of trees with a good amount of elevations.

Many long, technical shots and a few birdie holes. Not open in winter. Purchase your Turtle Rock Park discs and t-shirts at the Alpine County Chamber of Commerce and Visitors Center, #3 Webster Street in Markleeville.

Discs can be purchased at the Alpine County Visitors Center.







amed the "Land of Fire and Ice" by a 19th century emigrant crossing this part of the Sierra Nevada, Alpine County offers miles of backpacking and hiking trails in two Federal Wilderness areas and three National Forests.

Remember:

Always carry drinking water

Prevent erosion — follow the trail and don't cut switchbacks

Protect plants and wildlife

Keep trails clean — pack out ALL paper and trash

Leave no trace

Dogs must be on a leash at all times

Additional hiking information and maps available for purchase at the Alpine County Chamber of Commerce and Visitors Center, #3 Webster Street, Markleeville.

See the Alpine Trails Association Facebook page for additional trails information.

CURTZ LAKE ENVIRONMENTAL STUDY AREA

A self-guided interpretive trail that is designed for leisurely walking. A full tour should take about an hour. Detailed information markers are placed along the trail to help you learn more about your environment.

GROVER'S FALLS HIKE

Grover's Hot Springs State Park, Markleeville, CA

This trail works well with children. The trail is well used. Trees provide shade and the river is nearby. There are several waterfalls along the way.

Trailhead:

From Markleeville, head towards Grover's Hot Springs State Park. Parking is available (day use fees may apply). This trailhead also leads to the longer and steeper Burnside Lake Trail and to Charity Valley.

INDIAN CREEK RECREATION AREA

Nearly eight miles of hiking trails offer visitors a chance to explore their natural surroundings. Popular destinations include Summit Lake, Curtz Lake and the East Fork of the Carson River. Paved access is provided by Airport Road off California State Route 89 midway between Woodfords and Markleeville, California. Managed by the U.S. Department of the Interior Bureau of Land Management.

MARKLEEVILLE CEMETERY

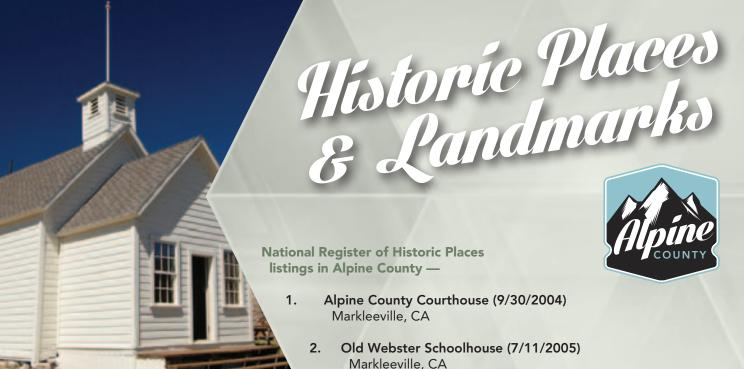
Markleeville's town cemetery likely began in 1863 when town founder Jacob Markley was shot dead outside his cabin – the unlucky victim of his own hot temper. To visit the Cemetery, go south across the Markleeville Creek bridge, then turn right on Laramie Street. Park at the pullout and walk up Cemetery Hill to the top. Information provided by Karen Dustman.

SILVER MOUNTAIN CITY

The ghost town of Silver Mountain City is located on Highway 4, approximately 10 miles south (a 15-minute drive) of Markleeville. Look for the brown Forest Service sign on your left marking the old jail site at Silver Mountain City.

SNOWSHOE THOMPSON HOMESITE

John "Snowshoe" Thompson was the legendary "Mailman of the Sierras" – and his homestead was in Alpine County! North from Markleeville, turn right on Diamond Valley Road and continue east for about 2.5 miles. Watch for the three commemorative plaques on your left. Information provided by Karen Dustman.



California Historical Landmarks in Alpine County —

- Office of Historic Preservation -California State Parks
- National Park Service
- U.S. Department of the Interior
- 1. Ebbetts Pass Route Highway 4
- 2. Kit Carson Marker Highway 88, Carson Pass
- Marklee's Cabin Site Alpine County Courthouse, Markleeville, CA
- **4. Memorial to Pioneer Odd Fellows** Kirkwood, CA
- 5. Old Emigrant Road Kirkwood, CA
- **6. Pony Express Remount Station** Woodfords, CA



Washoe Environment

WASHOE TRIBE OF NEVADA AND CALIFORNIA TRIBAL HEADQUARTERS

919 US Hwy 395 South Gardnerville, NV 89410 www.washoetribe.us

Excerpted from: WA SHE SHU: "The Washoe People" Past and Present

To understand the Washoe you need to understand the environment in which they live. Washoe have always been a part of the land and environment, so every aspect of their lives is influenced by the land. The Washoe believe the land, language and people are connected and are intrinsically intertwined.

The Washoe people in this immediate area lived mainly a peaceful life, hunting and fishing for food and in the autumn gathering pinenuts for use through the winter months.

The Washoe people are basket weavers and many of their creations are woven of willow and fern roots. Designs were skillfully woven in and the baskets were often covered with beads arranged in artistic patterns. Washoe basket weaving is, however, fast becoming a lost art.

The 80 acre Hung a lel ti "colony" was established in Woodfords, providing the Washoe with their first tribal land in Alpine County since the 19th century. This is now known as the Woodfords Community.

Words from the Washoe Indian Language (Hokan)



galiswinter

memdewi deer



acob J. Markley located a land claim on September 12, 1861 consisting of a 160 acre tract of land which is presently the town site of Markleeville. Markley was shot and killed in the spring of 1863 by H.W. Tuttle over a dispute as to who owned the tract of land. Tuttle was tried and found innocent by reason of self defense.

Alpine County was created on March 16, 1864 from portions of Amador, Tuolumne, El Dorado, Calaveras and Mono Counties. In April of that year plans failed to incorporate Markleeville, but in 1875 the Alpine County seat was moved to Markleeville where it remains today.

Visitors can explore the rich history our area has to offer. The Alpine County Museum and Historical Complex located in Markleeville and the Ebbetts Pass Historical Association located in Bear Valley, offers a fascinating account of our beginnings. Both organizations operate a museum, library and archives. They continually collect, preserve, study, interpret and exhibit significant materials relating to Alpine County.

The Washoe Community, whose ancestors 8,000 years ago blazed trails that exits today, were hunters and gatherers. They harvested thousands of plants and animals from the wild gardens of the sierra and used the long bow for hunting. The Hung-a-lel-ti members are the southern branch of the Washoe Community and reside in Alpine County today.

and rededication of three sites in Markleeville, California.

Charles W. Barrett Memorial Fountain erected in 1941 to honor the memory of Sheriff Barrett, who was elected sheriff in 1914 and served until his untimely death in 1935. Funding and donations for the refurbishment were received from: Alpine County, Alpine County Chamber of Commerce, Barrett/Bohlman families, Fifty Plus Club and the Friends of Markleeville. Community volunteers donated their time to the refurbishment.

Markleeville Heritage Park and Nature Area located adjacent to the historic Alpine County Courthouse, will feature major restoration of the creek floodplain, new interpretive nature site, and picnic area. The site restoration will be coordinated by the Alpine County Watershed Group. The "Snowshoe Thompson Chapter -E Clampus Vitus" will present a plague in honor of our founder, Jacob Markley.

Markleeville Cemetery - the historic cemetery was likely in use as early as the 1860's and restoration work has been done by the Alpine County Historical Society and Museum.



Stop by the Visitors Center for business information, maps, hiking trails and hot springs information.

We also offer a variety of books, postcards, t-shirts,

Death Ride merchandise, 150th commemorative gifts and a large selection of souvenirs. Don't forget your campfire permits — available at the Chamber or online at www.preventwildfireca.org/campfire-permit. Wilderness permits available on the porch.

WHAT TO PACK

Cool temperatures and chances of snow increase.

DEC - FEB

CLOTHING TO BRING:

Sweater, ski pants, jacket, hat, gloves, scarf, boots

GEAR TO BRING:

Skis, ice skates, snowmobile, goggles, camera, sunglasses, hand warmers, sunscreen



Visitors come to Alpine County throughout the year for its major special events, fall colors, winter recreation, camping and fishing just to name a few. Here's an outlook of what to expect when and some recommended items to bring for your visit.

Fluctuations in weather, so remember to plan before you pack.

MAR - MAY

CLOTHING TO BRING:

Sweater, long pants, t-shirt, umbrella, hat, tennis shoes, hiking boots

GEAR TO BRING:

Fishing pole, binoculars, camera, sunscreen, sunglasses, compass, first aid kit, flashlight



Characterized by warm days and mild nights.

JUN-AUG

CLOTHING TO BRING:

T-shirt, shorts, jacket, hiking boots, tennis shoes, swimsuit, hat

GEAR TO BRING:

Bicycle, paddleboard, tent, fishing pole, sleeping bag, camera, sunglasses, camp stove, sunscreen, first aid kit



Quite comfortable with sunny days and cool nights.

SEP-NOV

CLOTHING TO BRING:

Sweater, jacket, long pants, scarf, tennis shoes, hat, hiking boots

GEAR TO BRING:

Fishing pole, walking stick, binoculars, camera, sunglasses, tent, sleeping bag, sunscreen



CALTRANS ROAD CONDITIONS: Call 800-427-7623 or visit www.dot.ca.gov NEVADA ROAD CONDITIONS: Call 877-687-6237 or visit www.nvroads.com

DUMP STATION INFORMATION:

Carson Valley Inn/RV Park
1627 US 395, Minden, NV 89423 • (775) 782-9711
20 miles from Markleeville (one way via Hwy 89 to Hwy 88 to Hwy 395)
Gas Station - \$6.00, prices subject to change without notice

Topaz Lodge/RV Park
1979 US 395, Gardnerville, NV 89410 • (775) 266-3337
27 miles from Markleeville (one way via Hwy 89 Monitor Pass, subject to road closures)
39 Miles from Markleeville (one way via Hwy 89 to Hwy 88 to Hwy 395)
Gas Station - \$10.00, prices subject to change without notice

of Hope How

JUST WHERE IS ALPINE COUNTY LOCATED?

MILES TO MARKLEEVILLE (ONE WAY)*



	Alpine Lake	35	Meyers	25
	Angels Camp	83	Minden	21
	Bear Valley	36	Mojave	323
	Big Trees	56	Placerville	78
	Bishop	151	Reno	65
	Bridgeport	64	Sacramento	120
	Carson City	35	San Francisco	206
	Coleville	29	Silver Lake	34
	Echo Lake	27	Stockton	126
	Gardnerville	22	South Lake Tahoe	32
	Jackson	80	Tahoe City	55
	Kirkwood	28	Topaz	27
	Lone Pine	212	Virginia City	51
	Las Vegas	444	Woodfords	7
	Los Angeles	415	Yerington	67
1	Mammoth	118	Yosemite	149
	*Miles	an in an arrayimate	and subject to seesand read	alaauraa

*Mileage is approximate and subject to seasonal road closures.



ALPINE COUNTY CHAMBER OF COMMERCE AND VISITORS CENTER P.O. Box 265 • #3 Webster St. • Markleeville, CA 96120 (530) 694-2475 • (530) 694-2478 Fax www.alpinecounty.com • info@alpinecounty.com

HOME OF THE DEATH RIDE

Tour of the California Alps • www.deathride.com

Connect with us....

Member information may have changed at the time of final printing. The Alpine County Chamber of Commerce takes every precaution to ensure accuracy of the information contained throughout this Visitors Guide. We apologize for any errors that may have occurred.

Photo credit: Vivian Powers, Mark Schwartz, Irene Baldwin, Tim Bottomley, Todd Branscombe, Steve Cote, Ebbetts Pass Historical Association, Getty Images, Dick James, Kirkwood Mountain Resort, Karen O'Neill, Vince Piercey Photography, Kim Smith, Sorensen's Resort, Debbi Waldear, Westworld Images, and Charlene Vine