

Sweetwater Industrial Park







Total Acres:	128 AC	Water on Site:	Yes
Remaining Acres:	42 AC	Water Main Size:	8 IN
Largest Tract:	42 AC	Sewer on Site:	Yes
Sale or Lease:	Both	Sewer Main Size:	10 IN
Zoning:	Industrial	Gas on Site:	No
Former Use:	Undeveloped	Gas Main Size:	4 IN
GRAD Site:	Yes	Electric Provider:*	Satilla EMC

^{*} Customer will have choice of provider if load is above 900 kW



Source: Georgia Power Economic Development



Job Tax Credit: \$3,500/job **County Millage Rate:** 25.556

County Property Tax: \$10.22 per \$1000 FMV

Total Sales Tax:

County Freeport:1 1: 100% 2: 100% 3: 100% 4: 0%

Incentive Zones

Less Developed Census Tract New Market Tax Credit

Sources: Georgia Dept. of Revenue, Georgia Dept. of Community Affairs



International Airport: Interstate:

Rail Provider:

Savannah/Hilton Head International, 76.9 miles

I 16, 40.6 miles Norfolk Southern Port 1: Port of Brunswick, 72.2 miles

Port 2: Port of Savannah, 81.8 miles **Inland Port:** Inland Port Greer, 215 miles

Intermodal: Savannah, 78.4 miles

Sources: Georgia Dept. of Transportation, Georgia Ports Authority



Workforce data is based on drive times from property unless otherwise noted

Laborforce²

30 Minutes: 14,936 40.227 45 Minutes: 60 Minutes: 87,995

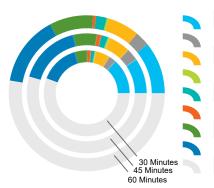
Unemployment Rate

Appling County: 3.3% Georgia: 2.8% US: 3.4%

Average Weekly Wage

Appling County:	\$1,119
Draw Area: ³	\$840
Georgia:	\$1,197
US:	\$1,300

Jobs by Industry



	30 Mins.	45 Mins.	60 Mins.
Manufacturing	2,105	3,712	10,152
Wholesale Trade	434	1,272	2,910
Transportation & Warehousing	851	2,235	6,136
Information	53	204	450
Professional, Scientific & Technical Services	227	722	2,108
Management of Companies & Enterprises	214	452	572
Health Care and Social Assistance	734	2,495	8,585
Government	2,355	6,555	13,748
Other *	8,748	21,130	49,587

^{*} Includes agriculture, mining, utilities, construction, retail trade, finance & insurance, real estate, admin & support services, educational services, arts & entertainment, accommodation & food services, other services, and unclassified industries

Sources: Georgia Dept. of Labor, EMSI



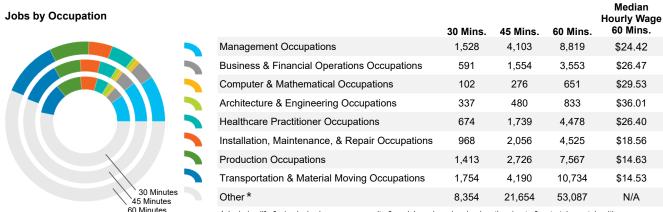
¹ Level I - Business inventory is exempt from state property taxes for the following categories - 1: raw materials, 2: finished goods, 3: finished goods awaiting shipment outside of GA, 4: fulfillment center stock in trade
² Based on county centroids within user defined area or drive time
³ Includes county and adjoining counties
This information is provided "as is" without warranty of any kind either express or implied.

Georgia Power Community & Economic Development | 75 Fifth Street NW, Suite 150 | Atlanta, GA 30308 | www.SelectGeorgia.com

Baxley, GA 31513, Appling County





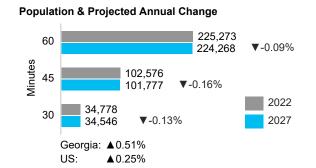


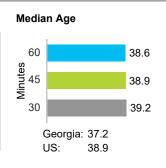
^{*} Includes life & physical sciences, community & social services, legal, educational, arts & entertainment, healthcare support, protective services, food services, buildings maintenance, personal care, sales, office support, farming, construction, military, and unclassified occupations

Source: EMSI



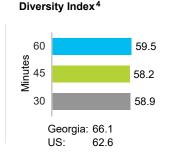
Demographic data is based on drive times from property





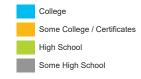
Population by Race 30 Minutes 45 Minutes 60 Minutes

	30 Mins.	45 Mins.	60 Mins.
White	68.9%	67.5%	65.2%
Black	18.6%	22.4%	24.4%
American Indian	0.5%	0.4%	0.4%
Asian	0.5%	0.5%	0.6%
Pacific Islander	0.0%	0.0%	0.0%
Multiracial	6.9%	4.9%	4.9%
Other	4.5%	4.2%	4.5%



Educational Attainment⁵





Source: ESRI 2022



Georgia Power Community & Economic Development 404-506-4054 jldewitt@southernco.com www.SelectGeorgia.com

⁴ Captures the racial and ethnic diversity of an area - the higher the number, the greater likelihood of meeting someone of a different race or ethnicity ⁵ Percent of population 25 and older

Baxley, GA 31513, Appling County

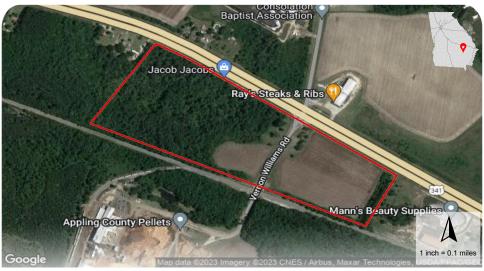




Location Map



Aerial Map



Environmental Map



Baxley, GA 31513, Appling County



30,45,60 Minutes Drive Time Area

