



### TABLE OF CONTENTS

Looking for some new hikes this season? Want to up your Instagram game? We've got you covered!

@sonomalandtrust staff gathered our five favorite — and Instaworthy — hikes around #sonomacounty in this trusty digital guide.



Tolay Lake
Regional Park

Sea to Sky
Trail

Sears Point at San
Pablo Bay National

Jack London State
Historic Park/Sonoma
Developmental Center

Taylor Mountain Regional Park

Wildlife Refuge



### TOLAY LAKE REGIONAL PARK



sonomalandtrust A place to bring your on on one and take some fun selfies? Yes, please! Having opened to the public in 2018, Tolay is Sonoma County's newest and largest regional park, and possibly one of the most accessible and recreation-friendly. It's also a cultural treasure, steeped in Native American and ranching histories. Springtime at Tolay has more power than a weekend at Coachella — that is to say, the wildflowers are insanely beautiful! If you visit in the fall, be sure to check out the Tolay Fall Festival — an Instagram-lover's dream!



Petaluma, CA

#### **DIFFICULTY LEVEL:**

Easy

#### **BEST TIME TO GO:**

Spring for the wildflowers & Fall for the Fall Festival

#### MOST INSTAGRAMMABLE:


Serpentine wildflowers on the West Ridge Trail

#### While you're there, check out:

- Water features: Tolay Lake (seasonal), Tolay Creek
- Agriculture: Cattle grazing
- Home to: Golden eagles, coyotes, burrowing owls and other birds of prey
- Conservation at work: Restoration of Tolay Creek

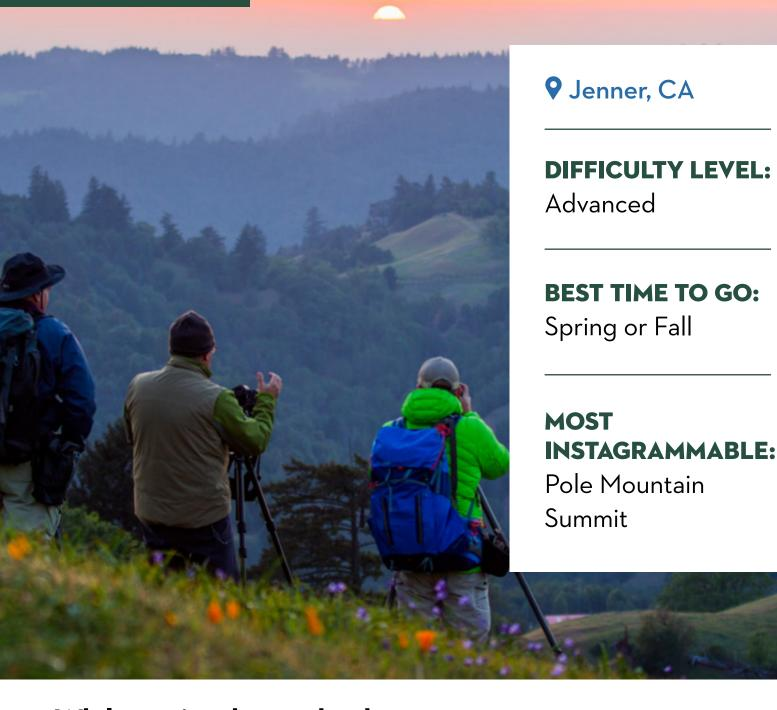
Protected by: @sonomalandtrust, @sonomacountyparks, @sonomaopenspace, Federated Indians of Graton Rancheria

## SEA TO SKY TRAIL



sonomalandtrust Looking to #humblebrag about your latest hiking feat? There's no better — and more Instaworthy — hike than the Sea to Sky Trail on the Sonoma Coast. After a strenuous 7.5-mile hike up to the 2,200-foot summit, you'll have earned bragging rights. ❤️ ♣️ But with 360-degree views — from the Pacific 🌊 in the west to ♥️ Country in the east, and as far as Mt. Tamalpais and Mt. Diablo — you won't regret a single step.

#jennerheadlandspreserve #hikeseatosky #polemountain



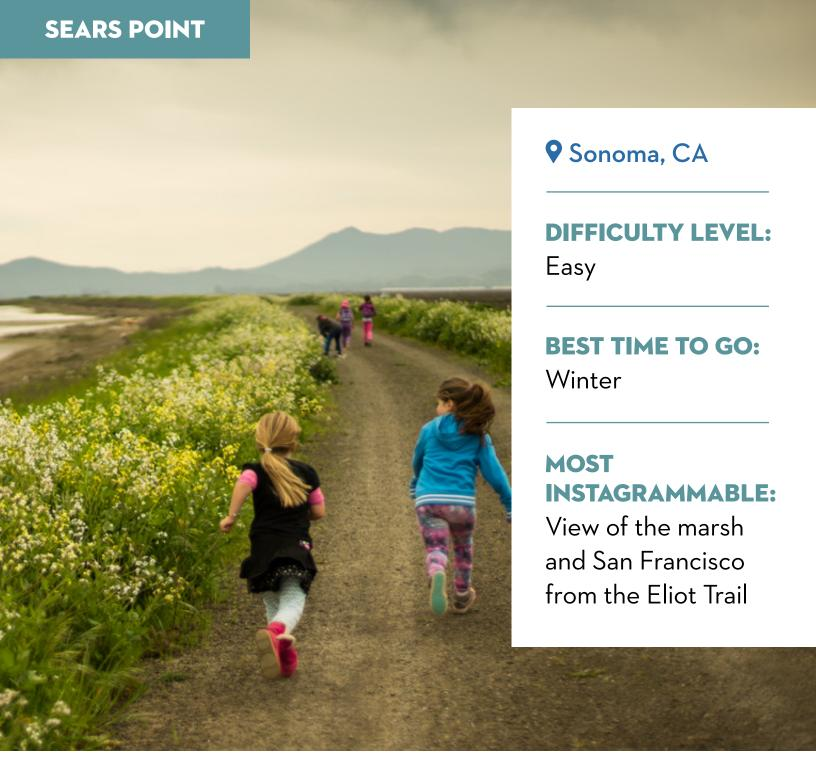
- Peaks to look for: Mt. Diablo, Mt. Tamalpais, Mount St. Helena, Cobb Mountain, Morhardt Ridge, Creighton Ridge, and the Cedars
- On a crystal-clear day: Look for the Farallon Islands off the tip of Pt. Reyes
- Home to: Golden eagles, coyotes, mountain lions and other birds of prey
- Unique flora: Oak hybrids such as the Chase Oak, a cross between the evergreen coast live and deciduous black oak

Protected by: @sonomalandtrust, @sonomaopenspace, @thewildlandsconservancy

# SEARS POINT AT SAN PABLO BAY NATIONAL WILDLIFE REFUGE



Instaworthy peaks and valleys in Sonoma County, there's perhaps no cooler place to capture conservation in action than at Sears Point at the San Pablo Bay National Wildlife Refuge along Highway 37 between Novato and Sonoma. In 2015, a 150-year-old levee was breached to restore this land to its original form — tidal marsh. Sitting at the edge of land and sea, the marsh at Sears Point offers amazing views of the bay — on a clear day, you can even see across the bay to San Francisco! It's one of Sonoma County's best kept secrets: Take an easy walk along the levee — or on the water! — and watch wildlife come home and nature restore itself.



- Home to: Waterfowl in the winter, shorebirds, the endangered Ridgway's Rail and salt marsh harvest mouse, pickleweed
- Water Features: San Pablo Bay
- Conservation at Work: Sears Point Wetland Restoration

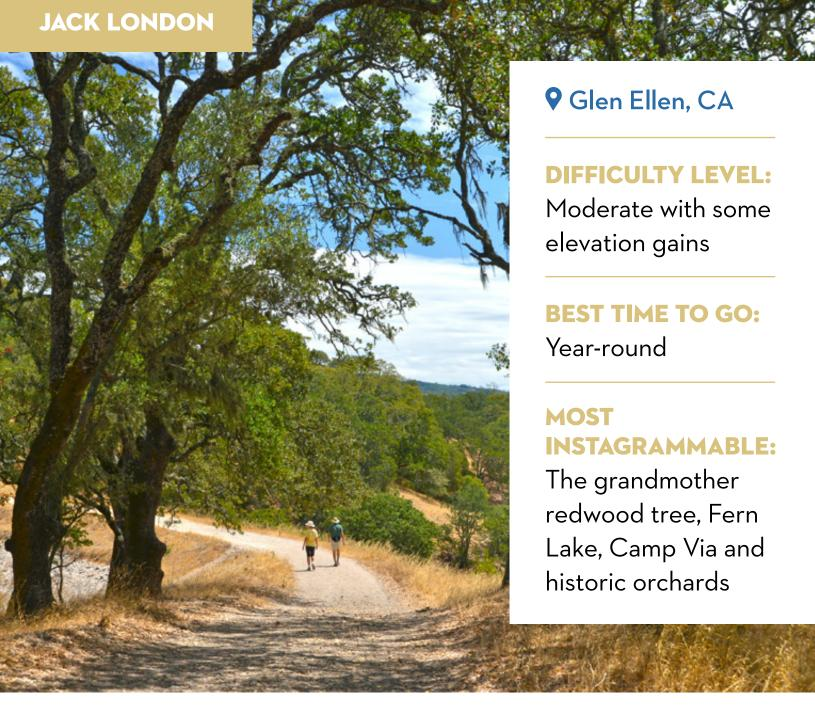
Protected and restored by: @sonomalandtrust,
San Pablo Bay National Wildlife Refuge,
@ducksunlimitedinc, Federated Indians of Graton
Rancheria

# JACK LONDON STATE HISTORIC PARK/SONOMA DEVELOPMENTAL CENTER



sonomalandtrust The perfect blend of history and the outdoors, Jack London State Historic Park is a beloved Sonoma Valley treasure where you can both learn about the prolific author at his former homestead and take in stunning views of the valley along the eastern slopes of Sonoma Mountain. There's a reason London waxed poetic about its rolling hills "red with autumn flame." ★ → Jack London is also connected to trails on a large — and unprotected — 900-acre property in the Sonoma Valley, the Sonoma Developmental Center (SDC). Situated near Glen Ellen, those who live nearby know and ♥ to hike SDC's open space lands, and they want to keep it wild, not only for their community, but for the animals who rely on this key part of the wildlife corridor.

#protectSDC #jacklondonstatepark




- Home to: Mountain lion, deer, coyotes, foxes and numerous
   species
- Historic buildings: The House of Happy Walls Museum, Wolf House, and more
- Conservation at work: Transform SDC

@sonomalandtrust is working with local partners and the state to transfer SDC's open space lands to Jack London State Historic Park and @sonomacountyparks. When you visit, share your hiking experience on Instagram and be sure to spread the word: We need to #protectSDC for recreational use, for wildlife and for the land.

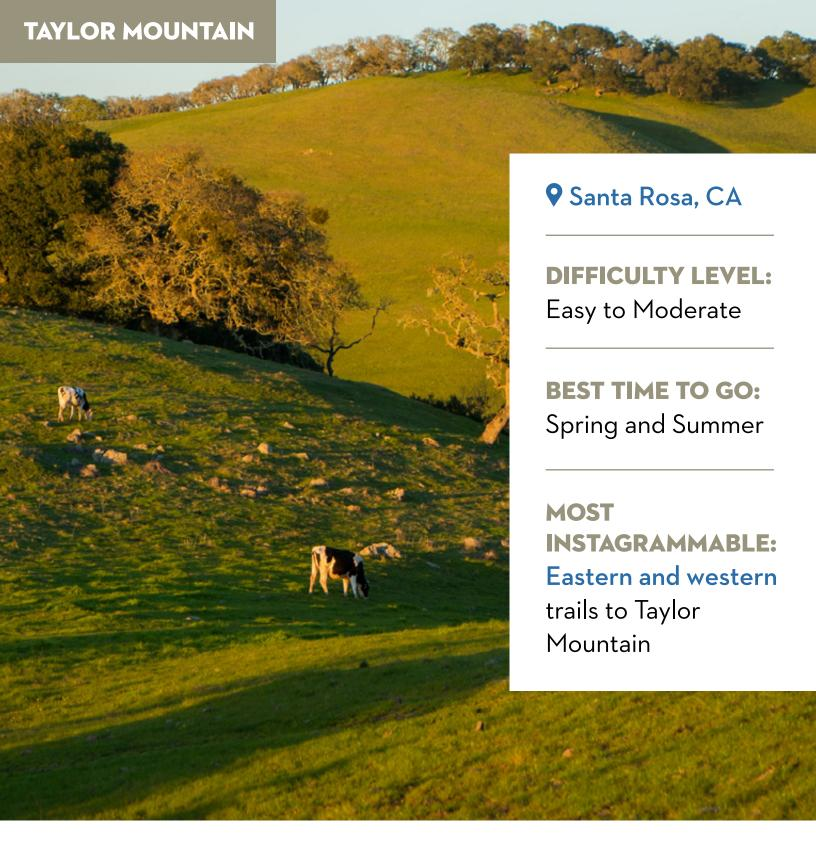
Protected by: Jack London Park Partners, @castateparks, @sonomalandtrust

## TAYLOR MOUNTAIN REGIONAL PARK



Sonomalandtrust One of the most popular Sonoma County parks, Taylor Mountain is beloved for its beauty, recreational opportunities and central, easy-to-access location. The panoramic views of the city along the trails are elevated by the surrounding emerald green hills in the spring — so be sure your is fully charged and ready to capture the stunning scenery.

#taylormountain



Agriculture: mggrazing

• Unique activities: 18-hole disc golf course

Protected by: @sonomaopenspace,

@sonomacountyparks, @sonomalandtrust 🙌



