FLOOD MITIGATION STORMWATER PRODUCTS 1-850-292-6705


www.projecthydrology.com

Holding Water Pre Installation

Stormwater Design Guide

SUMMER 2022







FLOOD-CON


Flood Mitigation Infrastructure To Increase Public Safety











EGRP Energy Passive Groundwater Recharge Product



Together, we will improve the World's Practice of Water Management

Surfacewater Management Infrastructure

Innovative Technologies for Increased Public Safety and Flood Mitigation

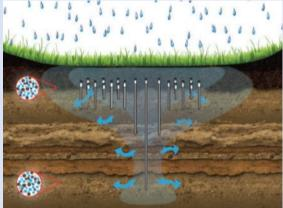
A guide for Public Safety Officials, Municipal Leaders, Risk Management, Floodplain, Stormwater Professionals, and Citizens Impacted by Flooding and Urban Sprawl

We Can Improve Our Stormwater Design

TABLE OF CONTENTS

1. EGRP Augmented Permeability

Revolutionary Technology for Drainage and Increased Infiltration of Soils, 2X+ Rate Increase, Guaranteed




2. FLOOD-CON AOS Automated Weir

Automated Outlet Structure controls Surface Water flows with passive and active management to Mitigate Flooding. Reduce retention/detention pond size with AOS passive release matching predevelopment hydrology



3. FocalPoint Compact Bio-Retention System

Store runoff in small confined spaces. Designs for municipal applications challanged by flooding, impervious surface, and water quality. The future of retention design.



Practical Solutions for Urban Design & Sustainable Development



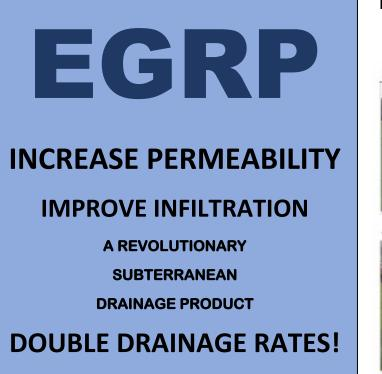
SURFACEWATER INFRASTRUCTURE

A Stormwater Professionals Source Specializing in Passive & Automated Watershed Management Products

Project Hydrology (PHI) markets innovative BMP products to advance and improve surface water management while promoting environmental stewardship. Included propriety system and performance claims, are made by manufacture. Manufacture images provided for marketing content. Catalog of BMP products provided by PHI INC. We represent BMP manufacture products for sales, distribution, and marketing in specific geographical regions including Alabama, Florida, Mississippi, Georgia, Louisiana. For advertising information, to place an order, to schedule a demostration, presentation, or distance learning, contact: PHI Corporate Office: ATTN: PHI Marketing: 7199 Kimbrell Lane Milton, Florida 32570 1-800-442-6709 1-850-292-6705 www.projecthydrology.com email: theprojecthydrology@gmail.com

SITE PRODUCTS FOR IMPROVED STORMWATER DESIGN

800-442-6709 850-292-6705 www.projecthydrology.com



Energy Passive Groundwater

Recharge Product

Before Parjana® EGRP® installation



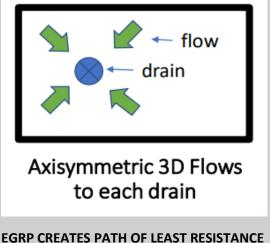
After Parjana® EGRP® installation



EGRP CONNECTS UNSATURATED ZONES FOR STORAGE!







Capillary action greater than gravity Wet Boundary Surface Area increases sorption into soils-Soil suction Pressure differential Gravity

EGRP Assists Water to Reach Unsaturated Zones for storage

HOW DOES IT WORK?

Drilling function penetrates "Impervious" layers "Swiss Cheese Effect" Creates continuity and connection within Soil Layers

> Unsaturated zone storage-Fillable Porosity Vertical Transmission Horizontal Permeability

Case Studies

Mettetal Airport Retention Pond



Facing northeast viewing high water level in Forebay. Outlet to Detention Pond is underwater and the staff gauge is in the middle (May 29, 2014).



lower left (May 29, 2014).

Pilot Study Report Mettetal Airport 8550 N Lilley Road, Canton, Michigan Photographs taken by Brent Ritchie, Adam Near, and Walter Bolt



Facing southwest viewing (through fence) dry Forebay, staff gauge and outlet to the Detention Pond can be seen to the right (October 22, 2014).




Facing southwest viewing (through fence) close-up of staff gauge and outlet to the Detention Pond (October 22, 2014).

Professor Edwin Hendrix 2014

The passive design of the EGRP® is unique, and much different than traditional drainage technologies. My examination of the system suggests that element operation is based on a complex set of physical processes operating on water in liquid and molecular forms, which Facing west viewing relatively low water to results in the distribution of water in the vadose zone. Each element facilitates the movement of tention Pond. Outlet from the Forebay is r liquid water from locations of higher concentration/density to areas of lower concentration/density. The actual physical processes involve diffusion of water molecules in the soil matrix that is governed by gravity, capillary action, osmotic forces, surface tension of the EGRP® and soil particles, and other mechanisms. These mechanisms take advantage of the EGRP® system to establish a connection between the near surface soils and the soil matrix along the full length of an element. When placed vertically in an area the unit facilitates the movement of water from the surface to the adjacent soil matrix. The mechanisms of this movement are passive depending on concentration/density differences and small scale forces acting on soil particles and water molecules. The overall infiltration of water is enhanced after EGRP® installation because the EGRP[®] elements provide a mechanism to change the way water is distributed in the soil matrix. The EGRP[®] element with open crescents uses the continuous surface of the element and close association with soil particles to facilitate water movement. It is the interaction between liquid water, and water molecules, with soil particles that is the foundation of EGRP® system operation. The result is that water can move more freely into the soil matrix, influencing soil surface conditions. The effect of the installation of the EGRP® system is a long-term change to surface soil saturation. The end result is that wet areas are "dried" and the capacity to address nuisance conditions is enhanced.

FAA, MDEQ, MDOT

EGRP Distributes Water Within Soil Matrix: Creates Communication of Soil Layers Moving Water to areas of Unsaturated Zones for Storage & Increased Permeability



Drilling function creates "SWISS CHEESE EFFECT"

20' EGRP DEVICE prior to installation

Retention Ponds, ERP Maintenance, Roadside Flooding, Public Works, Stormwater Management, Recharge, Agriculture, more

REDUCE RUNOFF BY 80%, REDUCE TN, TP, STABALIZE SOILS, I&I, A PARDIGM SHIFT FOR WATER MANAGEMENT

20 million gallons infiltrated annually since installation- 3 year study by City of Fresno, California



The Future of Sustainable Water Management

AN INNOVATIVE APPROACH TO GROUNDWATER RECHARGE

Fresno

California

9X

Infiltration

Increase!

EGRP

Infiltration

BMP

New Design

Solution

Stabilize Soil

Turf

Management

Reduce

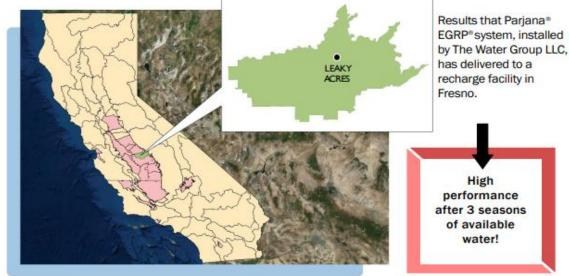
Runoff

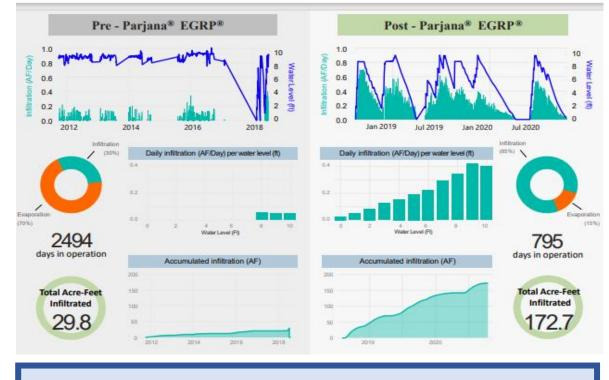
Maintenance

Free

300+ Projects

Guaranteed





EGRP= Engineering Soil Permeability Double Existing Rates

Post installation: EGRP Infiltration Rate Increase in 6 months = 6 years prior performance and decreased evaportation loss by 90%+

GROUNDWATER RECHARGE NO MAINTENANCE A PROVEN STORMWATER INFRACTRUCTURE

Belle Isle, Detroit MI / Shelter 5



Background

Belle Isle, a 985-acre island in the Detroit River near the mouth of Lake St. Clair, is considered one of the jewels of the city of Detroit. Having recently been leased to The State of Michigan for thirty years, the Department of Natural Resources (DNR) has primary authority over its management within the Michigan State Park system (Greene 2013). This demonstration project was made possible through a grant from the Michigan Economic Development Corporation (MEDC) and was intended to vastly mitigate the expense of managing stormwater by DWSD, that would result annually in \$1.5 million dollars.

Purpose

Determine if the EGRP® system could eliminate standing water on an approximately 23 acres parcel and decrease the volume of stormwater delivered to DWSD through the municipal combined sewer drain system thereby alleviating the cost associated with treatment.

A secondary goal was to explore the effect the EGRP® system has on groundwater.

Project Description

In summary, Environmental Consulting & Technology, Inc (ECT) monitored groundwater quality and elevation. precipitation, and stormwater flow in both the test site and the control site, located over 300-feet away from the test site. Tests were performed in three phases: before installation (Nov 2013 -June 2014), after installation but before acclimation (Jul-Mar 2015), and after EGRP® acclimation (Apr-Dec 2015).



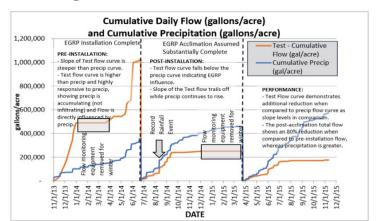


9

Surfacewater design has a new method to infiltrate, recharge, reduce runoff

Study Results

- EGRP Completely Eliminated Standing Water
- Surficial Water Table Elevation not Effected; Water Quality Unchanged
- Smaller Storms No Longer Contributed to Runoff Entering Sewer
- Discharge to Sanitary Sewer <u>Reduced</u> by 80%+ Annually; Representing a 7:1 Increase in Groundwater Infiltration



Flow Rate Pre - 3.1 MG Per hour Post - 580,000 Per hour 2,520,000 Gallons Infiltrated <u>in Place</u> (A football field about 8 feet high)



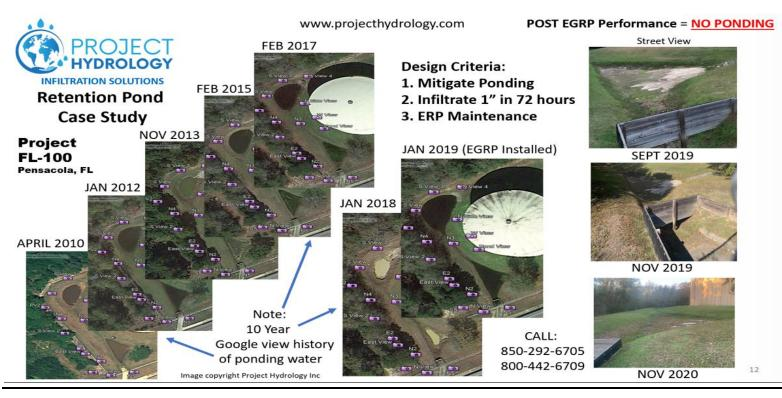




Post EGRP Public Funded, Third party study, since 2015saves \$400K annually in CSS processing fees

Infiltrate Locally Where Water Lands, Don't Convey, Infiltrate Stormwater in Place to Reduce Runoff Volume by 80%

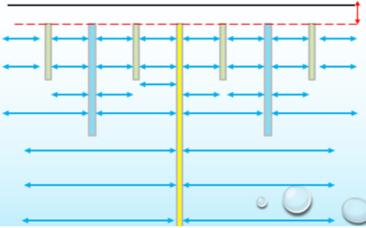
EGRP CASE STUDY: FL-100 EGRP Increased Infiltration in Pond to Mitigate Standing Water



Drilling Function Creates:



Allows Water to Drain Deeper into Soils:



Flux/Movement Post EGRP "CAPILARY TUBE"

Drilling function penetrates restrictive layers allowing water to drain/move down into the Earth



BEFORE





Performance Guaranteed

This 120 Acre Foot Basin has no outfall trapping stormwater once entering the pond. EGRP was funded in 2021 by the Escambia County Sheriff Office of Risk Management in collaboration with the Escambia County BOCC Engineering Staff as a Public Safety, Flood Mitigation project to mitigate historical flooding of nearby homes. Prefiltration rates were measured at 1.71" per hour, post installation data supports 3.65" inches per hour+. This project also outperformed its scope and infiltrated 88" of rainfall during 2021, that's 22" more than the historical 66" annually, as designed, and never once over flowed.

EGRP has a cost benefit of 1:5 when compared to traditional infrastructure designs saving capital improvement funds for citizens, reduced impacts to footprint, and environment.

Infiltrate don't convey! Put water in the ground where it lands with EGRP



Next Generation LID/GI Tecnologies- The Natural Approach & Stormwater Solution



EGRP LINE FIELD POST INSTALLATION AT POND 95



HURRICANE SALLY SEPT. 16, 2020, FLOODING AT POND 95

Stormwater Systems, Erosion Control, Drainage Solution for Residential, Commercial, Agriculture, Industrial Effluent Disposal, Reduced Runoff, Groundwater Recharge, 300+ Projects, Guaranteed!

MITIGATE FLOODING

INTRODUCING FLOOD-CON'S INNOVATIVE STORMWATER MANAGEMENT **TECHNOLOGY**



REDUCES STORMWATER STORAGE VOLUME BY 25-50%

100 % SOLAR POWERED Alerts for device health and exceeded

environmental parameters

NO-OBLIGATION DESIGN EVALUATION



management and flood control.



HOW DOES IT WORK?

Our AOS is a patented intelligent device that monitors rainfall and depth of pond then calculates how much water to allow to flow from the pond. It can mimic the natural runoff rate and volume and provides proper management of water quantity and guality. It sends storm event and vital information to our cloud via cellular connectivity. Flood-Con is the only company in the industry to provide a real solution to stormwater

HOW WILL THIS HELP ME?

MAXIMIZE LAND USE

Our system has the ability to reduce stormwater ponds up to 50%. For above ground ponds this gives the customer more flexibility developing the property. For sites with underground ponds it can save the customer substantial cost in underground detention.

\bigcirc

TOTAL COMPLIANCE

Our product meets or exceeds stormwater runoff and quality requirements Our system records event data in the cloud and provides customers the ability to prove regulatory compliance.

LOWER EXPENSES

~ Our product helps minimize system volume, uses less land area for ponds or underground detention. This saves money on land, construction costs, and time.

OFLOOD CON



ACTIVE AND PASSIVE - SOLAR POWERED - BATTERY BACKUP – MONITERING– DATA

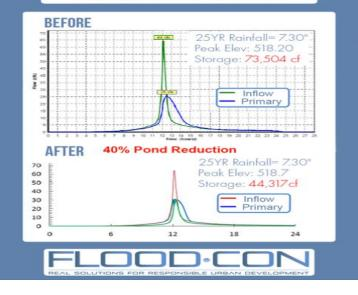
It mimics the natural runoff of the actual storm by utilizing real time data and control flows to prevent potential down stream flooding.







AOS VS CONVENTIONAL OS



FLOOD-CON LLC

209 OXMOOR CIRCLE, #710 BIRMINGHAM, AL 35209 PHONE: 1-205-807-1799 EMAIL: CONTACT@FLOOD-CON.COM



STORMWATER SYSTEMS FOR THE 21ST CENTURY

www.projecthydrology.com

FLOOD-CON - REAL WORLD EXAMPLES




ofor





What We Did: One Mile Parkway Madison, TN Removed 100 LF of 8FT high retaining wall. Decreased pond volume by 22,100 CU. FT. (-31%). Reduced pond footprint by 40%. Save sitework construction costs.



REDUCE STORMWATER POND SIZES UP TO 40% ALLOWING FOR INCREASED ROI & DEVELOPMENT



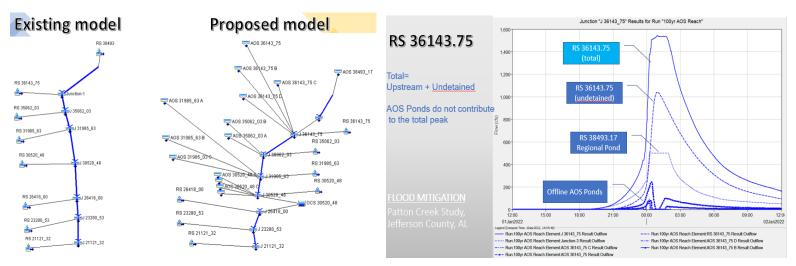
WE ALSO PROVIDE: **ACTIVE TREATMENT**





ENVIRONMENTAL MONITORING

AOS REMOVES DEVELOPMENT FROM FEMA FLOOD MAPPING & LOWERS BFE BY CONTROLING SURFACE FLOWS



• • •

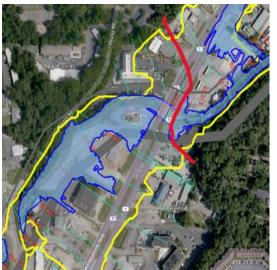
Ever Sia : 33307.

11

CASE STUDY: PATTEN CREEK BIRMINGHAM, ALABAMA



Loger



YELLOW LINE IS EXISTING FEMA MAPPING

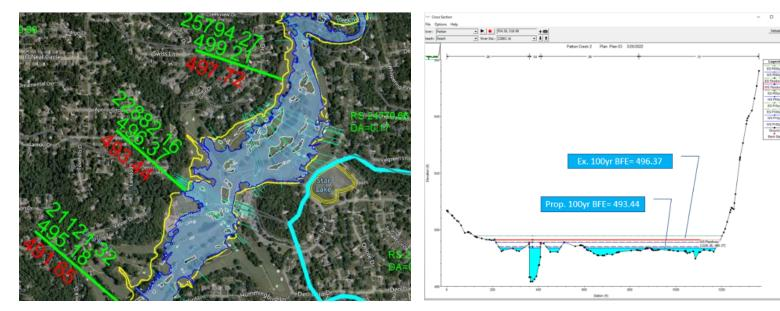
BLUE LINE POST AOS INSTALLATION

CL: 200 P DLC 202 PD D

RS 33707.50

FLOOD STAGE LOWERED 3 FEET POST AOS

ROADS, BRIDGES, COMMERCIAL & RESIDENTIAL DEVELOPMENT MITIGATED




AOS MODEL OF PATTEN CREEK FLOOD MITIGATION

100YR BFE LOWERED BY 3' REDUCING IMPACTS OF FLOODING


NEW DESIGN TOOL TO CONTROL SURFACE FLOWS IN URBAN SPACE TO REDUCE FLOODING IMPACTS

3. FocalPoint - <u>A Retention System Challenging Historical Designs</u>









----Performance media makes system 30 times smaller, per acre, resulting in a 50% cost saving per acre treated----



Performance Media Comparison

-Example: 112 Gallons per minute

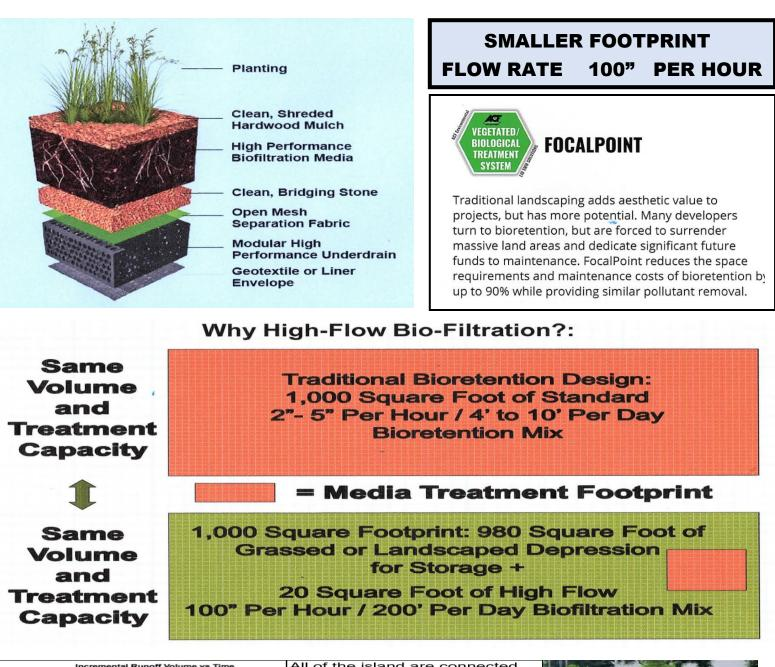
-FocalPoint 108 SF x \$175 = \$18,900

-Low Flow Media 2170 SF x \$20 = \$43,400

RETHINKING REUSE, HARVESTING RETENTION, DETENTION, WATER QUALITY IN CONFINED SPACE

FocalPoint BIORETENTION SYSTEM

THE RETENTION DESIGN & SOLUTION OF THE FUTURE





-----Confined Space Storage in Urban Areas = FocalPoint------

RETHINKING RETENTION/DETENTION/REUSE/RECHARGE IN CONFINED URBAN SPACE

Project Hydrology Offers a System Approach Infrastructure Design for Flood Mitigation, Improved Stormwater Management

- 1. **EGRP** = Reduce volume using infiltration, control erosion, mitigate flooding, reduced footprint, recharge, cost less
- 2. AOS = Control stormwater flows to mitigate flooding, reduce pond size, water quality, emergency management mode
- 3. Focal Point = Confined space stormwater storage in tight urban areas, bioretention, reuse, water quality, economy

IT'S A VALUE PROPOSITION MULTIFUNCTIONAL DESIGN FOR SAFER COMMUNITIES

FLOOD MITIGATION, RUNOFF REDUCTION, AUTOMATED STORMWATER CONTROL, PERFORMANCE VERIFIED, COST EFFECTIVE, LID/GREEN, RECHARGE GROUNDWATER

Remove communities, real estate and other development in your municipality from designated FEMA flood mapping areas with our products by reducing volume, controling flows, and storage. Improved drainage in your yard, stabalize soils, recharge rain water to prevent flooding.

AMERICAN DRILLING INC GEOTECHNICAL ENVIRONMENTAL WATER WELL

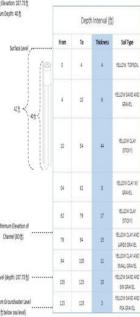
TEST BORINGS * LIMITED ACCESS DRILLING * WELL REHABILITATION

ANGLE DRILLING * MINIMAL DISTURBANCE DRILLING * GRAVEL DEPOSIT EXPLORATION

HAND PORTABLE TRIPOD DRILLING * MONITOR WELL INSTALLATION * UNDISTURBED SAMPLES

CONCRETE DIAMOND CORING * WELL ABANDONMENT * INDOOR DRILLING * LOW CLEARANCE DRILLING







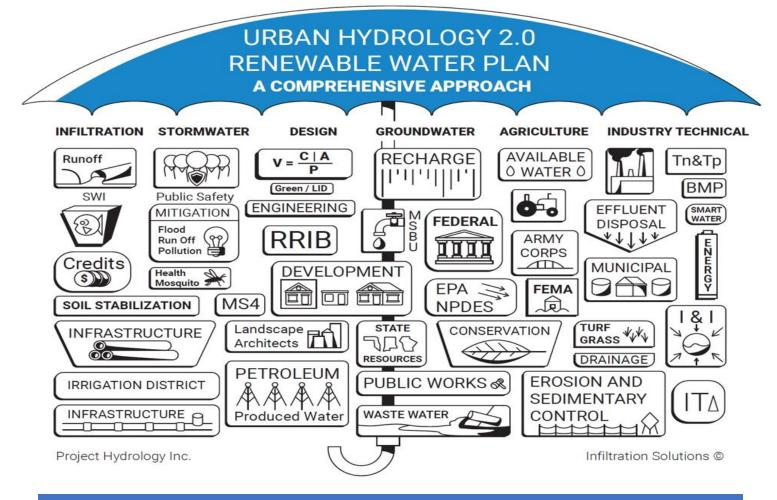




2373 Herman Ave Pensacola, Fl 32505 850 450 6011

WATER MANAGEMENT INFRASTRUCTURE DESIGN SOLUTIONS

Our Plan To Change The World



How will we, how will you apply and embrace a new design, new infrastructure, new tools for surfacewater management?

INFRASTRUCTURE THAT AFFECTS EVERY INDUSTRY, EVERY DESIGN, COST LESS, AND ARE A SUSTAINABLE SHIFT TO MANAGING SURFACEWATER. WATER GIVES US LIFE AND IS OUR MOST PRECIOUS RESOURCE. NOW, ADD A PASSIVE, AUTOMATED WAY TO RECHARGE, REUSE, AND MITIGATE TO A WORLD CHALLENGED BY AQUIFER DEPLETION, DROUGHT, NATURAL DISASTER, POLLUTION, RISK MANAGEMENT, AND GLOBAL WARMING TO SOLVE MULTIPLE CHALLENGES.



WATER MANAGEMENT SOLUTIONS FOR HISTORICAL CHALLENGES



ONE OF NATURES BMP SEEN NEAR BRISTOL, FL. ROADSIDE ALONG HWY 65, THE APALACHICOLA NATIONAL FORREST PITCHER STAND IS A MUST SEE. A HIDDEN TREASURE WITH FIELDS OF PITCHER BOGS THAT DOT WETLANDS IN THE PERESERVE ALONG A SERINE SCENIC BYWAY. SARRACENIA FLAVA SEEN HERE ARE INDIGENOUS TO THE EASTERN SEABOARD, CARNIVOROUS, AND ATTRACT PREY WITH EXTRAFLORAL NECTARIES.

Mission/Vision of the Company 2018

We took a Chance!

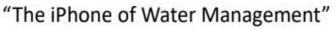
Together, we took a chance to explore an opportunity to develop a market of what we thought was the next disruptive technology. A revolutionary product that could change the concept of water management. Simply put, augmented permeability; made possible by the product EGRP, energy passive groundwater recharge product, by Parjana.


Too test market the concepts and benefits of infiltration and explore the science of this application within the water regime.

Too pursue adaption, gain regulatory review, and solicit acceptance within the public, state, federal, and private sector of the Southeast to promote a general awareness of EGRP, new 'BMP" (best management practice), a new science for surface water management.

We challenge historical designs and support policy with cutting edge solutions benefiting public safety and health, while promoting environmental stewardship.

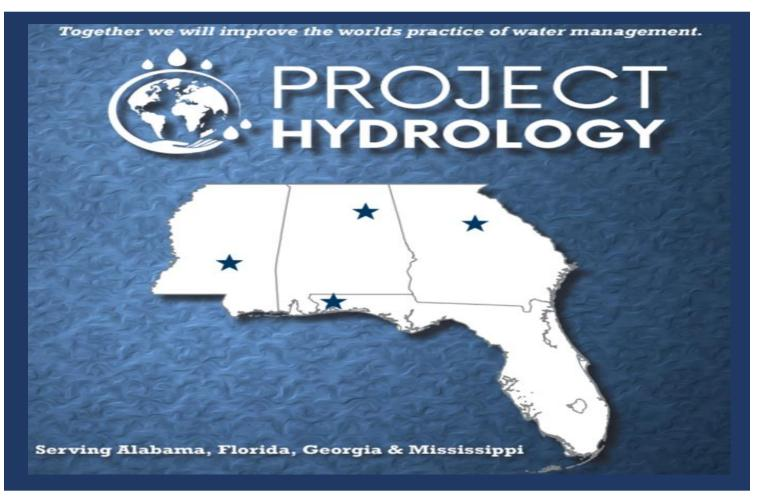






Project Hydrology, Inc. promotes innovative stormwater management and flood mitigation solutions through low impact green technologies, employing multidisciplinary products and strategies in achieving water management goals

IMPROVED DESIGN-INCREASED SAFETY-REDUCED IMPACTS



Call for Estimate, Consultation, Geo, Professional Engineering Services Including Hydraulic Evaluations by Flood-Con

PROJECT HYDROLOGY INC

CORPORATE OFFICE

7199 Kimbrell Lane

Milton, FL. 32570

POSTAGE

TO:

FLOOD MITIGATION SPECIALISTS

TO ORDER: PHONE, ONLINE, EMAIL, OR TO SCHEDULE A PRESENTATION

www.projecthydrology.com 800-442-6709 850-292-6705 theprojecthydrology@gmail.com

LID -Low Impact Development / GI -Green Infrastructure



We're growing...

Together, we will improve the Worlds Practice of Water Management

STORMWATER MANAGEMENT INFRASTRUCTURE SOURCE FOR FLOOD MITIGATION

SUMMER 2022

SERVING THE SOUTHEAST CALL TODAY STORMWATER TECHNOLOGIES

"Reversing the Effects of Urbanization on Runoff"