EXHIBIT D



COALITION TO MAKE I-45 BETTER – MEMBERSHIP AND OUTREACH

PARTICIPANTS

Air Alliance Houston

Avenue CDC

Bayou City Waterkeeper

Bayou Preservation Association

BikeHouston

Buffalo Bayou Partnership

East Bayou Civic Club

Eastwood Civic Association

First Ward

Freedmen's Town Preservation Committee

Friends of Woodland Park

Galveston Bay Foundation

Germantown Historic District

Greater Northside

Greater Heights Super Neighborhood 15

Heritage Society

Hermann Park Conservancy

Idyllwood Civic Assocation

Independence Heights Development Council

LINK Houston

Museum Park Super Neighborhood 66

Monte Beach Civic Club

Pierce Skypark

Preservation Houston

Scenic Houston

Trees for Houston

Woodland Heights Civic Association

White Oak Bayou Association

Washington Ave/Memorial Park Super Neighborhood 22

White Oak Bayou Association

Woodland Heights Civic Association

ELECTED AND PUBLIC OFFICIALS

Supporting DEIS Letters

Commissioner Rodney Ellis

Congresswoman Sheila Jackson-Lee

State Senator Sylvia Garcia

State Senator Borris Miles

Sate Representative Harold Dutton

Representative Jessica Farrar

State Representative Jarvis Johnson

Houston City Council Member Dwight

Boykins

Houston City Council Member Jack Christie
Houston City Council Member Ellen Cohen

COALITION ISSUES MEETINGS WITH TXDOT:

- PARKS
- CONNECTIVITY / PED-BIKE SAFETY
- WATER QUALITY AND FLOODING
- VISUAL IMPACT
- AIR QUALITY AND ENVIRONMENTAL JUSTICE


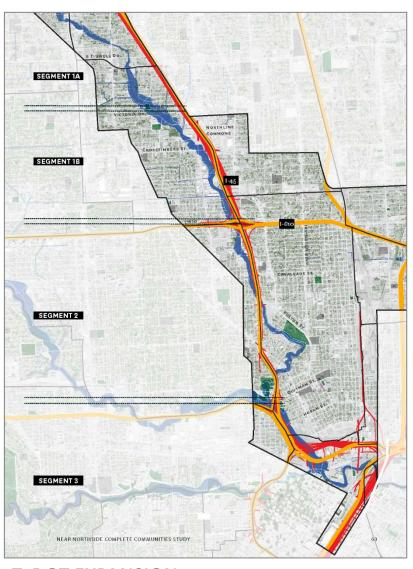


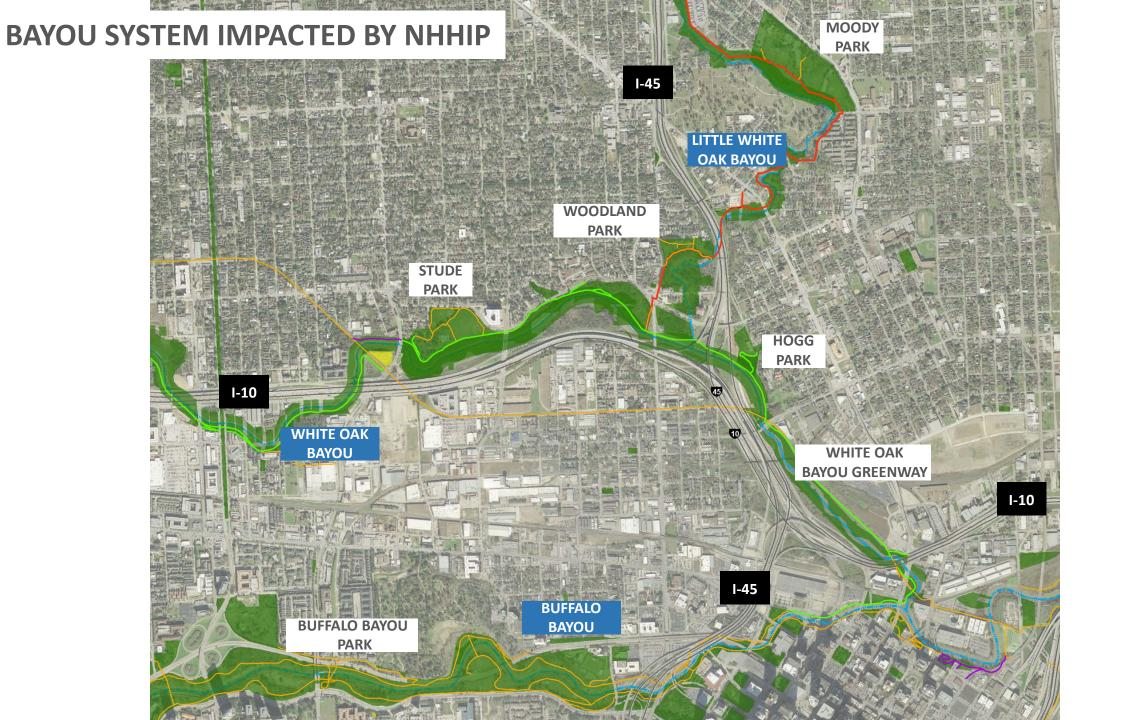
PHOTO: BRETT COOMER

I-45 EXPANSION



ACRES HOME E TIDWELL DR NORTHSIDE / SEGMI NORTHLINE INDEPENDENCE HEIGHTS CAVALCADE ST NEAR NORTHSIDE SEGMEN GREATER HEIGHTS

TXDOT EXPANSION



WHITE OAK BAYOU GREENWAY – TIGER 3 PROJECTS



WHITE OAK / BUFFALO CONNECTOR







LEONEL CASTILLO COMMUNITY CENTER

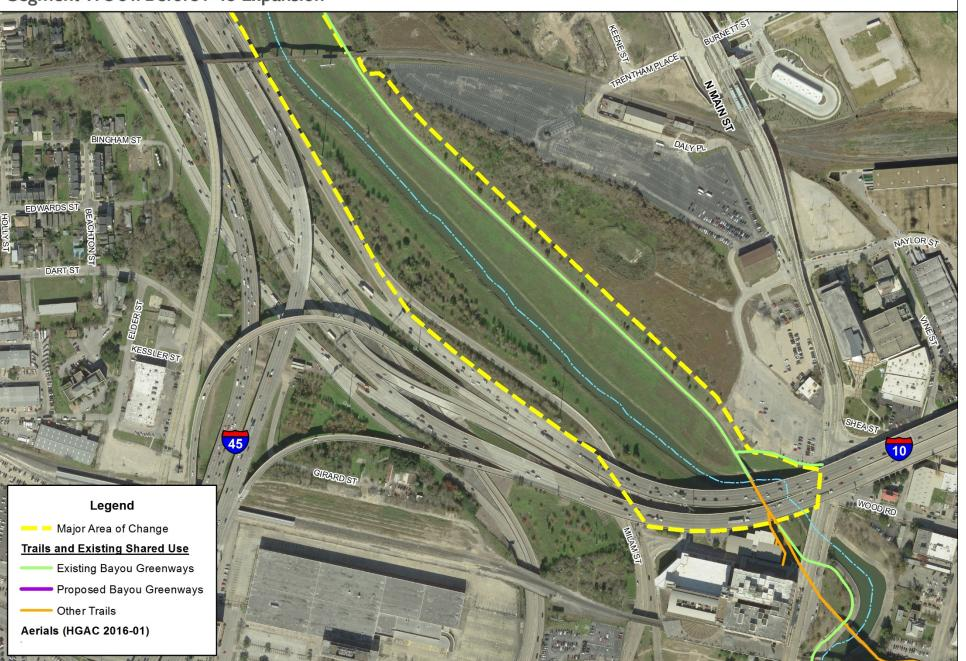


White Oak Bayou Greenway

Segment WOO1: Before I-45 Expansion



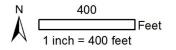
N 400 1 inch = 400 feet

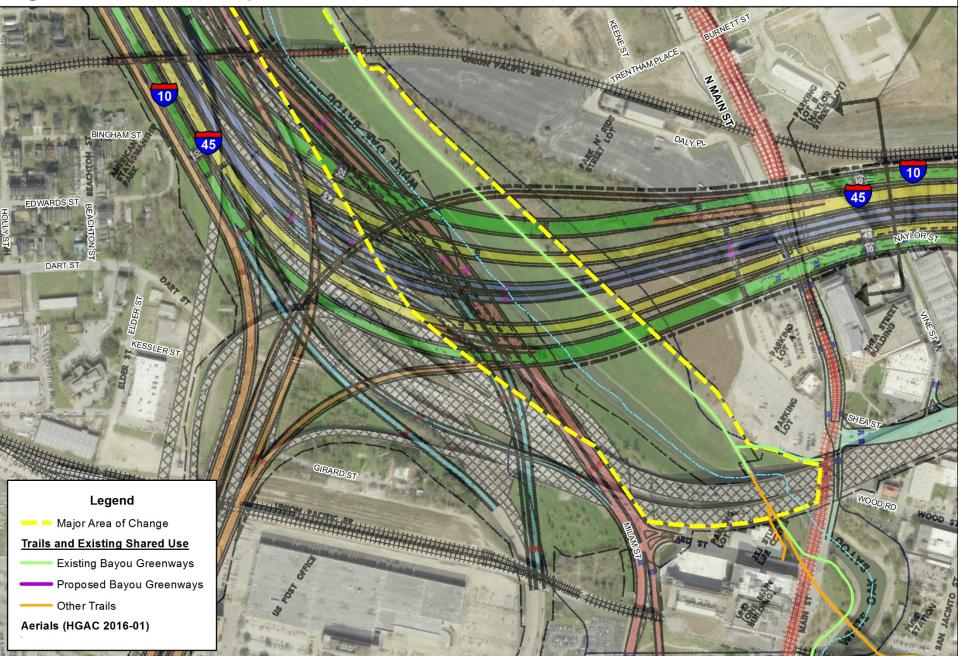


White Oak Bayou Greenway

Segment WOO1: After I-45 Expansion










WHITE OAK BAYOU GREENWAY LOOKING TOWARDS DOWNTOWN



WHITE OAK BAYOU GREENWAY LOOKING TOWARDS DOWNTOWN



WHITE OAK BAYOU GREENWAY LOOKING NORTHWEST TOWARDS HOGAN STREET FROM THE UNIVERSITY OF HOUSTON DOWNTOWN



WHITE OAK BAYOU GREENWAY LOOKING NORTHWEST TOWARDS HOGAN STREET FROM THE UNIVERSITY OF HOUSTON DOWNTOWN




ECOLOGY IMPACT - 81 SPECIES OF BIRDS IDENTIFIED WITHIN THE IMPACT ZONE



I-45 VISUAL IMPACTS





TWENTY LANES OF TRAFFIC THROUGH NEAR NORTHSIDE – SEGMENT 2

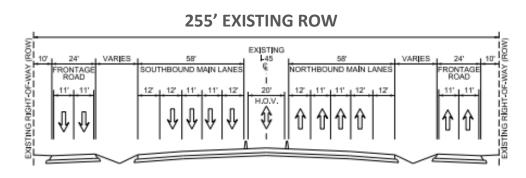


I-610 AND I-45 IMPACTS



CONNECTIVITY AND MOBILITY CONCERNS – AIRLINE TO SHEPHERD

- ROW BEING DOUBLED IN THIS AREA
- THREE LANE FEEDER CREATES
 SPEEDWAY THROUGH
 NEIGHBORHOOD TWO LANES
 PREFERRED
- PROPOSED 15' OUTER FEEDER TO ACCOMMODATE BICYCLES IS SAFETY CONCERN. SHARED-USE SIDEWALKS PREFERRED



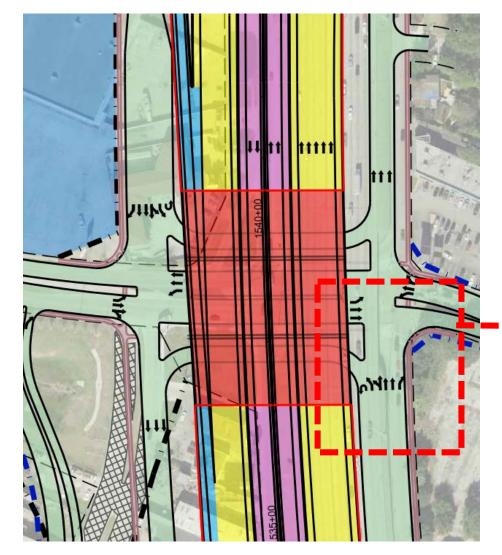
EXISTING TYPICAL SECTION
AIRLINE DRIVE TO SHEPHERD DRIVE

480' PROPOSED ROW 18 LANES OF TRAFFIC

225' ADDITIONAL ROW PROPOSED PROPOSED TYPICAL SECTION 255' EXISTING ROW PROPOSED TYPICAL SECTION PROPOSED TYPICAL SECTION

AIRLINE DRIVE TO SHEPHERD DRIVE

CONNECTIVITY AND MOBILITY CONCERNS



EXAMPLE OF PROPOSED INTERSECTION (I-10 AT BUNKER HILL)



PROPOSED PARKER ROAD INTERCHANGE – 20 LANE FREEWAY (14 MAIN LANES + 6 FRONTAGE LANES)
PEDESTRIANS HAVE TO CROSS 64' OF PAVEMENT (5 LANES OF TRAFFIC).

COMMUNITY IMPACTS - CHURCHES THREATENED BY I-45 EXPANSION

GREATER MT. OLIVE

GREATER MT. OLIVE MISSIONARY BAPTIST

130+ YEAR HISTORY

PHOTO: KAREN WARREN

- PREDOMINATELY AFRICAN-AMERICAN
- **REBUILT AFTER IKE, RE-OPENED IN 2016**



CENTRO CRISTIANO CHURCH


- 250 MEMBERS
- PREDOMINATELY SPANISH SPEAKING
- **PROVIDES CHILDCARE SERVICES**

OTHER COMMUNITY RESOURCE IMPACTS:

- **CULINARY INSTITUTE LENORTE**
- LEONEL CASTILLO COMMUNITY CENTER



COMMUNITY IMPACTS - HOMES



DELANEY STREET HOMES

M Lesp & Pay

N Loop E FWY

AIR QUALITY IMPACTS

Pollutant

ozone

diesel particulate matter*

benzene

1,3 butadiene

acetaldehyde

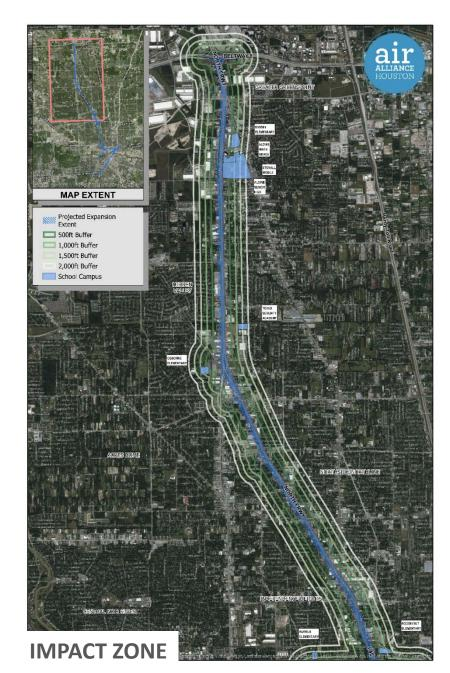
acrolein

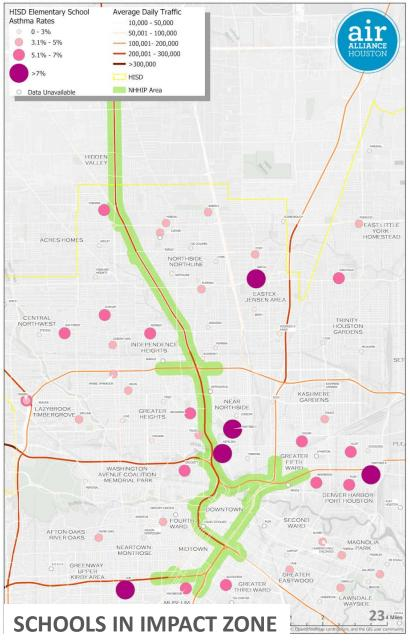
formaldehyde

naphthalene

polycyclic organic matter

ethyl benzene





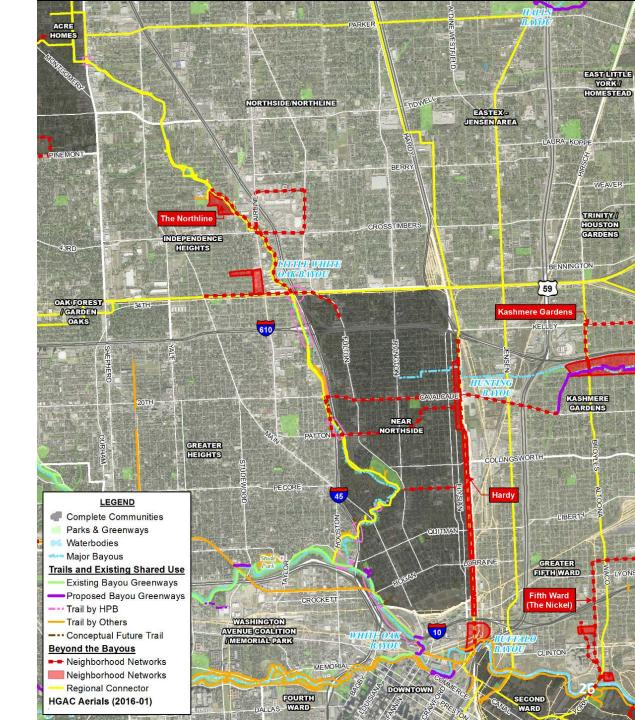




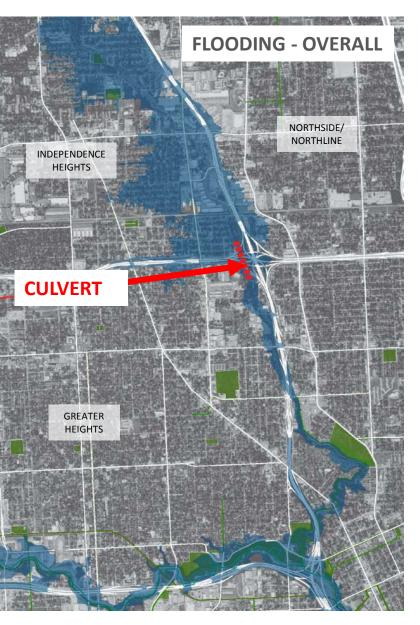
NEAR NORTHSIDE CONCEPT PLAN AND PARTNERSHIPS

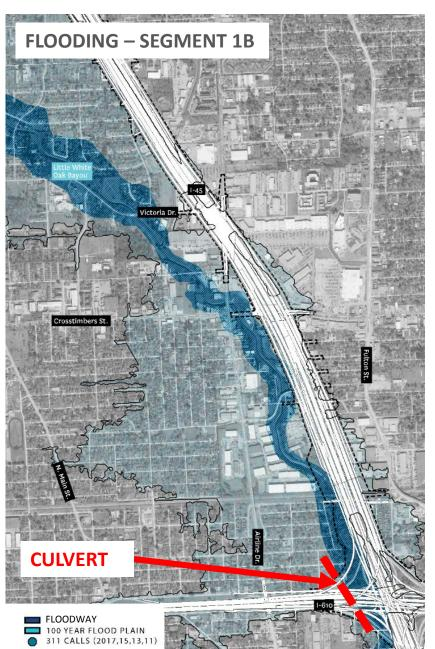






INDEPENDENCE HEIGHTS – I-45 FLOODING AND NOISE

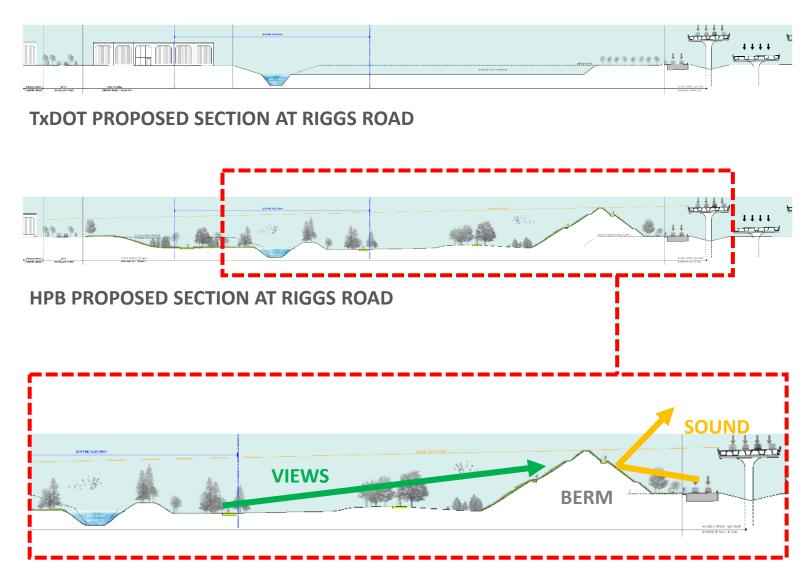






I-45 SECTION 1B CONCEPT PLAN AND SECTIONS



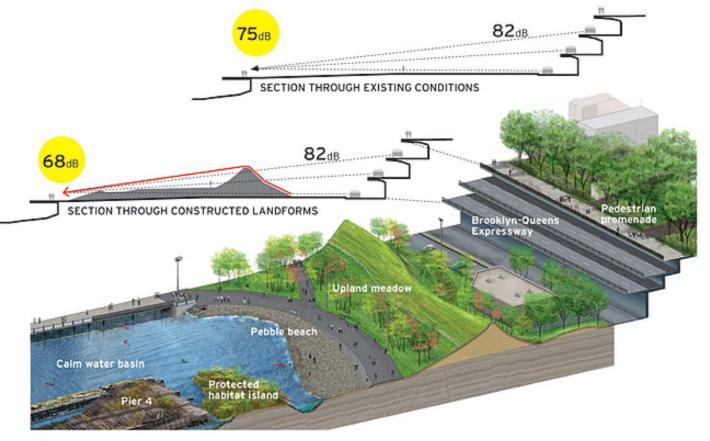








AIR QUALITY / NOISE / VISUAL IMPACT SOLUTIONS



SECTIONAL AXONOMETRIC

BROOKLYN BRIDGE PARK



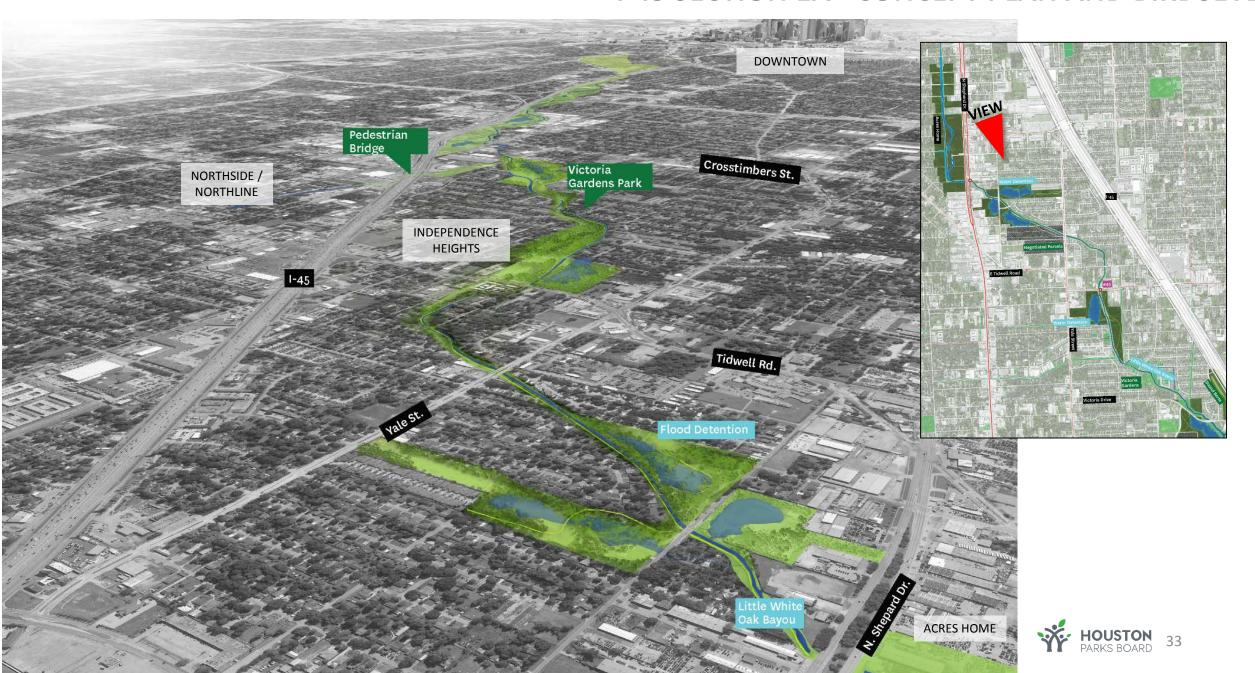
AIR QUALITY / NOISE / VISUAL IMPACT SOLUTIONS





ROSE WALL – 606 PARK CHICAGO

I-45 SECTION 1A - CONCEPT PLAN AND BIRDSEYE



I-45 SECTION 1B - CONCEPT PLAN AND BIRDSEYE



I-45 SECTION 2 - CONCEPT PLAN AND BIRDSEYE



I-45 SECTION 3 - CONCEPT PLAN AND BIRDSEYE

