Jurisdiction on Arizona Lands

Arizona Senate Federalism Committee

Arizona State Legislature

10Feb2025 - 1400hrs

Presented by Doyel Shamley

Member	Position
Hildy Angius	Vice-Chairman
Frank Carroll	Member
Eva Diaz	Member
Mark Finchem	Chairman
Analise Ortiz	Member
Kevin Payne	Member
Priya Sundareshan	Member

Federally Controlled Lands

Organic and Weeks Act

- •In the Organic Act of 1897 and the Weeks Forestry Act of 1911, Congress authorized the States to retain jurisdiction over National Forests.
- •16 U.S.C.
- •30 Stat. 36
- •30 Stat. 963

Weeks Forestry Act

THE WEEKS BILL

Sixty-first Congress, First Session, H. R. 11798

IN THE HOUSE OF REPRESENTATIVES

July 23, 1909

Mr. Weeks introduced the following bill; which was referred to the Committee on Agriculture and ordered to be printed

A Bill

To enable any state to cooperate with any other state or states, or with the United States for the protection of the watersheds of navigable streams, and to appoint a commission for the acquisition of lands for the purpose of conserving the navigability of navigable rivers.

Be it enacted by the Senate and House of Representatives of the United States of America in Congress assembled, That the consent of the Congress of the United States is hereby given to each of the several states of the Union to enter into any agreement or compact, not in conflict with any law of the United States, with any other state or states for the purpose of conserving the forests and the water supply of the states entering into such agreement or compact.

SEC. 2. That the sum of \$200,000 is hereby appropriated and made available until expended, out of any moneys in the National Treasury not otherwise appropriated, to enable the Secretary of Agriculture to cooperate with any state or group of states, when requested to do so, in the protection from fire of the forested watersheds of navigable streams; and the Secretary of Agriculture is hereby authorized, and on such conditions as he deems wise, to stipulate and agree with any state or group of states to cooperate in the organization and maintenance of a system of fire protection on any private or state forest lands within such state or states and situated upon the watershed of a navigable river: Provided, That no such stipulation or agreement shall be made with any state which has not provided by law for a system of forest-fire protection: Provided further, That in no case shall the amount expended in any state exceed in any fiscal year the amount appropriated by that state for the same purpose during the same fiscal year.

Weeks Forestry Act

The American Forestry Association Bulletin-No. 3

2

Sec. 3. That the Secretary of Agriculture, for the further protection of the watersheds of said navigable streams, may, in his discretion, and he is hereby authorized, on such conditions as he deems wise, to stipulate and agree to administer and protect for a definite term of years any private forest lands situated upon any such watershed whereon lands may be permanently reserved, held, and administered as National Forest lands; but such stipulation or agreement shall provide that the owner of such private lands shall cut and remove the timber thereon only under such rules and regulations, to be expressed in the stipulation or agreement, as will provide for the protection of the forest in the aid of navigation: Provided, That in no case shall the United States be liable for any damage resulting from fire or any other cause.

Sec. 4. That there is hereby appropriated, for the fiscal year ending June 30, 1910, the sum of \$1,000,000, and for each fiscal year thereafter a sum not to exceed \$2,000,000 for use in the examination, survey, and acquirement of lands located on the headwaters of navigable streams or those which are being or which may be developed for navigable purposes: *Provided*, That the provisions of this section shall expire by limitation on the 30th day of June,

1915.

SEC. 5. That a commission, to be known as the National Forest Reservation Commission, consisting of the Secretary of War, the Secretary of the Interior, the Secretary of Agriculture, and two members of the Senate, to be selected by the President of the Senate, and two members of the House of Representatives, to be selected by the Speaker, is hereby created and authorized to consider and pass upon such lands as may be recommended for purchase as provided in section six of this act, and to fix the price or prices at which such lands may be purchased, and no purchases shall be made of any lands until such lands have been duly approved for purchase by said commission: *Provided*, That the members of the commission herein created shall serve as such only during their incumbency in their respective official positions, and any vacancy on the commission shall be filled in the manner as the original appointment.

Sec. 6. That the commission hereby appointed shall, through its president, annually report to Congress, not later than the first Monday in December, the operations and expenditures of the com-

mission, in detail, during the preceding fiscal year.

Sec. 7. That the Secretary of Agriculture is hereby authorized and directed to examine, locate, and recommend for purchase such lands as in his judgment may be necessary to the regulation of the flow of navigable streams, and to report to the National Forest Reservation Commission the results of such examination: *Provided*, That before any lands are purchased by the National Forest Reservation Commission said lands shall be examined by the Geological

Survey and a report made to the Secretary of Agriculture, showing that the control of such lands will promote or protect the navigation of streams on whose watersheds they lie.

SEC. 8. That the Secretary of Agriculture is hereby authorized to purchase, in the name of the United States, such lands as have been approved for purchase by the National Forest Reservation Commission at the price or prices fixed by said Commission: *Provided*, That no deed or other instrument of conveyance shall be accepted or approved by the Secretary of Agriculture under this act until the legislature of the state in which the land lies shall have consented to the acquisition of such land by the United States for the purpose of preserving the navigability of navigable streams.

SEC. 9. That the Secretary of Agriculture may do all things necessary to secure the safe title in the United States to the lands to be acquired under this act, but no payment shall be made for any such lands until the title shall be satisfactory to the Attorney-General and shall be vested in the United States.

SEC. 10. That such acquisition may in any case be conditioned upon the exception and reservation to the owner from whom title passes to the United States of the minerals and of the merchantable timber, or either or any part of them, within or upon such lands at the date of the conveyance, but in every case such exception and reservation and the time within which such timber shall be removed and the rules and regulations under which the cutting and removal of such timber, and the mining and removal of such minerals shall be done shall be expressed in the written instrument of conveyance, and thereafter the mining, cutting, and removal of the minerals and timber so excepted and reserved shall be done only under and in obedience to the rules and regulations so expressed.

Sec. 11. That inasmuch as small areas of land chiefly valuable for agriculture may of necessity or by inadvertence be included in tracts acquired under this act, the Secretary of Agriculture may, in his discretion, and he is hereby authorized, upon application or otherwise, to examine and ascertain the location and extent of such areas as in his opinion may be occupied for agricultural purposes without injury to the forests or to stream flow and which are not needed for public purposes, and may list and describe the same by metes and bounds, or otherwise, and offer them for sale as homesteads at their true value, to be fixed by him, to actual settlers, in tracts not exceeding eighty acres in area, under such joint rules and regulations as the Secretary of Agriculture and the Secretary of the Interior may prescribe; and in case of such sale the jurisdiction over the lands sold shall, ipso facto, revert to the state in which the lands sold lie. And no right, title, interest, or claim in or to any lands acquired under this act, or the waters thereon, or the products, resources, or use thereof after such lands shall have been acquired, shall be initiated or perfected, except as in this section provided.

Sec. 12. That, subject to the provisions of the last preceding section, the lands acquired under this act shall be permanently reserved, held, and administered as national forest lands under the provisions of section twenty-four of the act approved March 3, 1891 (Vol. 26 Stat. at Large, p. 1103), and acts supplemental to and amendatory thereof. And the Secretary of Agriculture may from time to time divide the lands acquired under this act into such specific National Forests and so designate the same as he may deem best for administrative purposes.

Sec. 13. That the jurisdiction, both civil and criminal, over persons upon the lands acquired under this act shall not be affected or changed by their permanent reservation and administration as National Forest lands, except so far as the punishment of offenses against the United States is concerned, the intent and meaning of this section being that the state wherein such land is situated shall not, by reason of such reservation and administration, lose its jurisdiction nor the inhabitants thereof their rights and privileges as citizens or be absolved from their duties as citizens of the state.

SEC. 14. That five per centum of all moneys received during any fiscal year from each National Forest into which the lands acquired under this act may from time to time be divided shall be paid, at the end of such year, by the Secretary of the Treasury to the state in which such National Forest is situated, to be expended as the state legislature may prescribe for the benefit of the public schools and public roads of the county or counties in which such National Forest is situated: *Provided*, That when any National Forest is in more than one state or county the distributive share to each from the proceeds of such forest shall be proportional to its area therein: *Provided further*, That there shall not be paid to any state for any county an amount equal to more than forty per centum of the total income of such county from all other sources.

Sec. 15. That a sum sufficient to pay the necessary expenses of the commission and its members, not to exceed an annual expenditure of \$25,000, is hereby appropriated out of any money in the Treasury not otherwise appropriated. Said appropriation shall be immediately available, and shall be paid out on the audit and order of the president of the said commission, which audit and order shall be conclusive and binding upon all departments as to the correctness of the accounts of said commission.

Bulletin No. 1 (8 pp.) contains the argument by Hon. Curtis Guild, Jr., President of the American Forestry Association, on the Appalachian forests as a national question, and a summary of the case. Bulletin No. 2 (8 pp.) contains the record of vote on Weeks bill in the Sixtieth Congress. These bulletins can be obtained for 50 cents a hundred for four-page issues and 75 cents a hundred for eight-page issues.

AMERICAN FORESTRY ASSOCIATION 1410 H Street N. W., Washington, D. C.

Needful Buildings Clause

- "Needful Buildings" clause of Article 1, Sec. 8, Clause 17 of the Constitution for the United States does not include Forests and Parklands.
- Collins vs. Yosemite Park and Curry Co.

State Environmental Requirements

- Congress has made all federal property, including federal enclaves, subject to State environmental requirements and the power to enforce State environmental laws includes the power to enforce criminal provision of those laws.
- •• 133 Mil. L. Rev. 249, 278 (1991)

Federal Officer Jurisdiction

 A federal officer who is outside his jurisdiction loses his law enforcement authority and can make only a "citizens arrest".

 People vs. Crusilla, 77 Cal. App.4th 141, 91 (1999)

State Criminal Laws Authorized on Immigrant Stations

- •In 1952, Congress gave criminal jurisdiction to the States over "Immigrant Stations" to enable them to "Preserve the peace and make arrests for crimes under the laws of the States.
- People v. Materon, 107 A.D. 2d 408 N.Y.S.
 2d 334 (1985)


Retrocession of federally managed properties

• The Act of May 9, 1941, 55 Stat. 183, codified at 43 U.S.C. 931a, authorized the Attorney General to retrocede jurisdiction over roads across federal properties. The Act of October 23, 1962, 76 Stat. 1129, codified at 40 U.S.C. 319, extended this power to executive agency heads generally (Secretary level).

Retrocession of federally managed properties

- In 1970 Congress Authorized Federal Agencies again to retrocede jurisdiction over lands:
- In 1976 the Secretary of the Interior obtained retrocession authority with respect to National Parks.
- In 1978 the Secretary of Agriculture was added as well.

Federal Legislative Jurisdiction – U.D. DOJ



Federal Legislative Jurisdiction – U.D. DOJ

However, the great bulk of federally owned areas which constitute the lands of the public domain, including the great majority of such areas which have been reserved or withdrawn for various Federal purposes, continue to be held by the United States merely in a proprietorial status, with legislative jurisdiction remaining in the respective host States.

2. National forest lands. The other major area of the PLLR Commission's interest, lands of the national forests of the United States, also are in vast majority held by the United States merely in a proprietorial status, with legislative jurisdiction remaining in the respective host States. This is so because the earliest national forests were created by withdrawal of lands from the public domain, and the Weeks Forestry Act of 1911, which authorized acquisition of privately owned lands for national forest purposes, provided (16 U.S.C. 480):

The jurisdiction, both civil and criminal, over persons within national forests shall not be affected or changed by reason of their existence, except so far as the punishment of offenses against the United States is concerned; the intent and meaning of this provision being that the State wherein any such national forest is situated shall not, by reason of the establishment thereof, lose its jurisdiction, nor the inhabitants thereof their rights and privileges as citizens, or be absolved from their duties as citizens of the State.

United States Attorney Manual

- US Attorneys USAM Title 9 Sec. 665
- "Determining Federal Jurisdiction"
- "The United States has jurisdiction only if the land or building is within the special territorial jurisdiction of the United States."

United States Attorney Manual

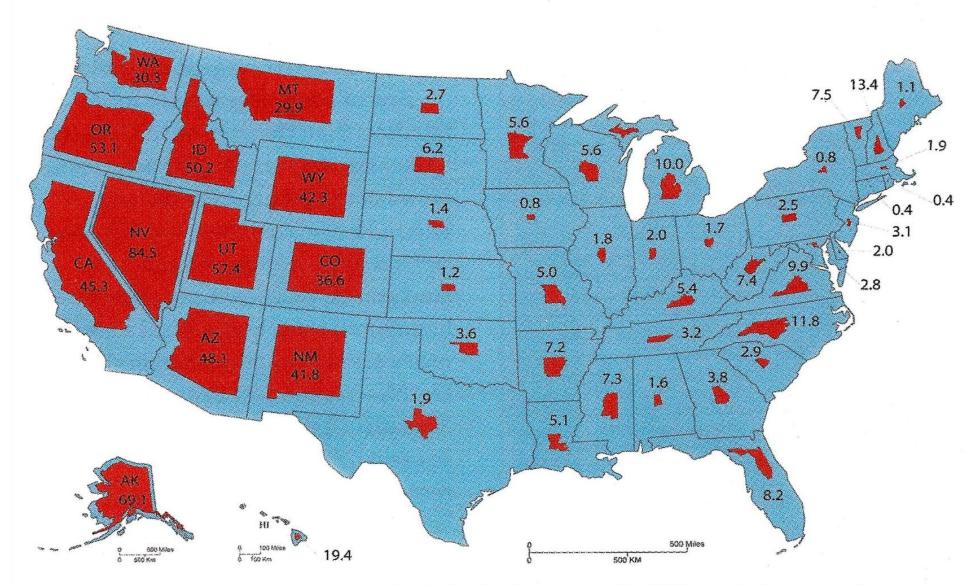
•"If the land is other than a military base, the regional counsel's office of the General Services Administration usually has the complete roster of all Federal lands and buildings in its region and can frequently provide a definitive answer to jurisdiction."

United States Attorney Manual

 "Each United States Attorney would be well advised to request from each agency within the district a report on the jurisdictional status claimed for each of its facilities and assurance that documentation is available."

WHO OWNS THE WEST?

Federal Land as a Percentage of Total State Land Area



Data source: U.S. General Services Administrataion, Federal Real Property Profile 2004, excludes trust properties.

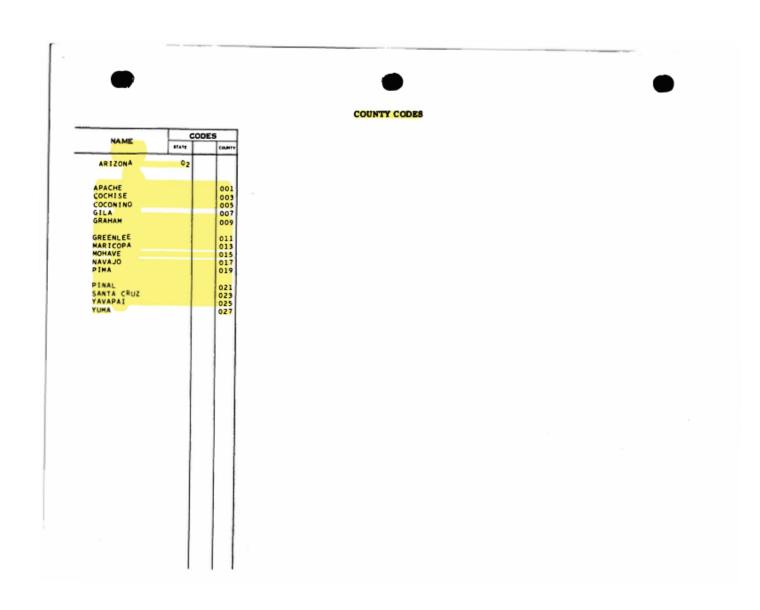
Proprietorial Interest Only

 Proprietorial Interest Only (Category 4) is the jurisdictional category approximately 97%+ of our federally managed lands in are held under. For instance, in Arizona the federal government manages 32,538,189 acres, Proprietorial Interest Only (Category 4) is **31,803,194 acres**.

LEGISLATIVE JURISDICTION OVER FEDERAL AREAS WITHIN THE STATES

CODES USED IN TYPE OF JURISDICTION AND CITATION TO LEGISLATIVE AUTHORITY COLUMNS

CODE	TYPE OF LEGISLATIVE JURISDICTION	CITATION TO LEGISLATIVE AUTHORITY
1	Exclusive Legislative Jurisdiction. This term is applied when the Federal Government possesses, by whichever method ac- quired, all of the authority of the State, and in which the State concerned has not reserved to itself the right to exercise any of the authority concurrently with the United	For land areas reported under "Exclusive," "Concurrent," or "Partial" legislative jurisdiction, a general or specific State statute or Federal law (Statutes-at-Law) is cited.
	States except the right to serve civil or criminal process in the area for activities which occurred outside the area.	State Statute. Citations to State laws are in terms of session statutes regardless of whether or not they have been codified.
2	Concurrent Legislative Jurisdiction. This term is applied in those instances wherein in granting to the United States authority which would otherwise amount to exclusive legislative jurisdiction over an area, the State concerned has reserved to itself the right to exercise, concurrently with the United	Each citation shows: (1) the year of enactment of the cited statute; (2) the page number of the volume of State laws; and (3) the chapter (or equivalent) number of the State law.
	States, all of the same authority.	Federal Law (Statutes-At-Large) Citations to Federal laws are shown in cases where
3	Partial Legislative Jurisdiction. This term is applied in those instances wherein the Federal Covernment has been granted for exercise by it over an area in a State certain of the State's authority, but where the State concerned has	legislative jurisdiction was obtained by a reservation in the enabling act authorizing Statehood. These citations show volumes and page numbers of the Statutes at Large.
	reserved to itself the right to exercise, by itself or concurrently with the United States, other authority constituting more than merely the right to serve civil or criminal process in the area (e.g., the right to tax private property).	Acceptance or Recordation Date. This date represents the month, day, and year on which the Federal Government accepted legislative jurisdiction. This date is called for in the case of any acquisition after January 31, 1940, (Section 355, Revised Statutes U.S.) as well as acquisitions prior thereto where
4	Proprietorial Interest Only. This term is applied to those instances wherein the Federal Government has acquired some right or title to an area in a State, but has not obtained any measure of the State's authority over the area. In applying this definition, recognition should be given to the fact that the United States, by virtue of its functions	recordation or other affirmative act was required by the applicable State Statute. ADDITIONAL INFORMATION FOUND IN THE DETAILED LISTING
	and authority under various provisions of the Constitution, has many powers and immunities not possessed by ordinary landholders with respect to areas in which it acquires an interest, and of the further fact that all its properties	N (negligible) An "N" shown in the Land Area columns indicates less than one tenth (0.1) of an acre. R (reference) An "R" shown in the State Statute columns
	and functions are held or performed in a governmental rather than a proprietary capacity.	indicates that additional unpublished data is on file in the Central Office of GSA. X An "X" shown in the Jurisdictional Code
5	<u>Unknown.</u> Land will be reported under this category when there is no data or record to guide the reporting holding agency.	columns and/or the Federal Law columns indicates that the propriety of the code and/or the law cited is considered doubtful
	EXPLANATION: The number (1 through 5) appearing in the Jurisdictional Code column indicates the legislative jurisdiction	by the reporting agency.
	of the acreage listed on the same line in the Land columns. For example, a number 1 indicates exclusive jurisdiction by the Federal Government over the area shown in the Land columns on the same line.	These listings have been carefully prepared and checked, but perfection cannot be assured. Users are asked to call to the attention of the Office of Finance and Administration, General Services Administration, Washington 25, D.C., necessary corrections as well as suggestions for alteration in the content or format of the list.



			10140	-		1	*****		tions when		8741	604 TB A		***	*****	_
H	#	1	1	1	*********	200			ACRES TO RESIDENT TRATE	-	*****	-		pi strono	,1110	-
12	13		ľ	ľ	AREZONA APACHE POST CFFECE	-				.max.	200	Ī	-	***	-	100
1800	01266	02	0470	001	BUREAU OF FACILITIES FORESTAYAFOST OFFICE SE CORNER MAIN & 2ND ST	1	1936		.•	1913		0017				
900	06139	02	9999	001	PEDERAL AVIATION ACENCY		1931		2.5						П	ı
6900	06148	02	9999	001	DEEP LAKE BCH		1931		40.0							1
900	12585	0.2	6460	001	NAV FAC VORTAG		1957		162.0							ı
					,				201.90							ŀ
1417	07112	02	0121	003	COCMISE INTERIOR MATIONAL PARK SERVICE CHIRICANUA NAT PON		1924	1411	10,480.4							
			l	J.,			1952		2,745.3						Ш	ı
					CORONADO MAT PER STAR ROUTE HEREFORD ARI POST OFFICE SUREAU OF FACILITIES											
1000	01250	02	0130	003	PEST CIPICE S E CORNER LOTH E F ST DEPENSÉ ARMY	1	1912		•	1912	0428					
2100	20279	03	9191	003	NG FAC DOLGLAS		1915		640.0						П	
7706	11362	62	0130	003	FEDERAL COMM COM MONITORING STATEON GENERAL SERVICES ADMIN		1936		11.3							
+709	01178	02	0130	003	RECIGN 89 SAN PRANCISCO BORDER STATION MAILROAD AVE & PIRST ST	1	1931		2.5	1913		6017				l
709	01266	02	6325	003	BORDER STATION EL PASO 6 D STS	1	1935	1939	.5	1913		0017				١
	,				10				13,680.9*							
					COCCRENO INTERIOR NATIONAL PARK SERVICE				14							
1417	07047	0.5	0223	005	GRAND CANYON NAT PARK	٠	1908	1960	673.203.3							ı
				1	GRAND CANYON HAT SON	٠	1932	1944	193,040.0							ı
	1	1			SUNSET CRATER NAT HON		1930	1954	3.640.0						Н	ı
			1000	1	MALHUT CANYON NAT HON	•	1915	1938	1,641.6						Ш	ı
1417	07138	62	0170	cas	TUBA STAR ROUTE	•	1924	1945	34,400.0						П	ı
	00804	0.2	2020	000	BUR OF RECLAPATION CENTRAL ARIZONA PROJ		1952		4,324.1							1
			1			ř	10000		68888888							
423	10726	02	4200	Des	COLO R STOR PROJ		1957	1	92,053.5							1

					JURISDICTIONA	u :	STATU	S OF	FEDERAL LAND ARI	EAS							
	**		und area			-			L-40 ATES		0.711	00 10 1.5	E 184, 4 Tr				_
:	1	:	÷	1	00000			١			*****	74	PLEASE BY				vz.
11	13	i	5	į		į	Ľ.			:27.50	72.55	***	=	****	-	841	****
1423	12477	03	9999	005	MARBLE CANYON PROJ	•	1958		10,141.8						l		
					DEFERSE												
					MANY												
1700	23853	0.2	0170	005	COSERV FLAGSTAFF STA	•	1957		160.0								
					DEFENSE												
					ARRY								Н				
5100	20635	02	0037	005	MAVAJO ORĐ DEPOT	1	1942	1944	2.657.6	1913		0017			04	31	1943 1945 1944
2100	20635	02	6637	005		٠	1942	1950	25,668.0	1913		0017			04	27	1944
					GEMERAL SERVICES ADMIN												
					REGION #9 SAN FRANCISCO												
4709	01259	02	0170	005	PEDERAL CFFICE BUILDING NORTH SAN PRANCISCO ST	1	1935		.3	1913		0017					
					DEPENSE												
5700	24735	0.7	0170	005	AIR FORCE MENSION AFS	١,	1958		21.0								
	.,,,,,		21.0	ļ''',	473	1	.,,,,,		21.0						1		
	12				17				1,040,496.8+								
					CELA												
					INTEREDR												
	07130		c216		MATIONAL PARK SERVICE SW ARCHECLOSICAL CTR	١.	1952		22.9								
417	07133	0.5	0395	007	TONTO NAT HON	٠	1907	1956	1,120.0								
					POST EFFICE						ĺ						
					BUREAU OF PACELETIES												
1800	01240	a 3	0216	007	POST OFFICE COURT HOUSE NY CORNER HILLESYCAPCRE	,	1911		.4	1912	0428						
	,				•				1.143.3*								
				-						İ							
					GRAHAF JUSTICE												
					BUREAU OF PRISONS												
1519	13033	02	0410	009	FEDERAL PRISEN CAMP	4	1958		160.0								
					POST OFFICE												
					BUREAU DF FACILITIES												
1800	01265	02	0410	009	POST OFFICE 504 FIFTH AVENUE	1	1938		.5	1913		0017					
					DEFENSE												
	2074				ARRY	١.											
100	20782	02	9999	005	NG FAC SAFFORD	١,	1927		400.0								
	,								560.5*								
					[
					RARICCPA												
					AGRICULTURE												
. 205	07320		0.250		AGR RESEARCH SERVICE	١.	1921	1933	20.0	1	1				1		
. 249	~1320	42	2500	ľ",	SH POSETRY EXPT STA SR27 'N BETHANY HORE RC	١.	1721	1.499	N., C								
1205	13097	c2	0370	013	SW MATER CON LAB		1958		5.0	1					1		
48		1		1	SW MATER CON LAS	, 1			-				' '				

1000		L				li	04788				****	** ** .*	****		-	-	_
::	it	ŀ		1						.~	i man	***	-135	io cas,	-10	wo	eve.
i	15	į	î	į		į		"	ACRES - TO RESIDENT TRATE	.w.s.	w	****	****	***	-	•••	
					AZGO E BRCADMAY INTERIOR BUR CF INGIAN AFFAIRS		1091		104.3								
		l			PHOEMIX INDIAN SCHOOL 4100 RHODES CIRCLE BUR OF LAND MANAGEMENT			1424									
11	13086	02	9599	013	RADIO BASE SHELTER	١.	1848		.5						П		
411	14701	02	1911	013	WHITNEY PASS LOOKGUT FISH AND WILDLIFE SER.	١.	1848		1.0								
35	10756	0.5	acea	013	GILA R WATERFOWL AREA DEFENSE	•	1954		6-096.1								
700	23112	0.2	0263	013	MANY AIR FACILITY BUMEPS POST CFFICE	١.	1944	1956	ecs.c								
eac	01595	0.2	0290	013	DUREAU OF FACILITIES POST OFFICE 26 N MACOCHALO ST	,	1936		.,	. 1913		0017					
100	20129	02	9999	013	DEFENSE ARRY NG FAC BUCKEYE		1910		1.321.0								
6ac	07309	03	0370	013	VETERANS ADMINISTRATION V A HESPITAL 7TH SI 6 INDIAN SCH RD	١.	1891		23.6								
		ı			GENERAL SERVICES ADMIN REGIGN #9 SAN FRANCISCO FEDERAL BUILDING 230 MERTH FIRST AVE		1909	1959	2.5								
•	01504	02	0370	013	POST OFFICE & FOR FILMORE ST & CEMT AVE DEFEMSE AIR FORCE	1	1931		1.0	1913		0017					
3700	24101	02	0595	013	MILLIAMS AFB	١.	1941		2.694.0						П		
700	24133 24133	02 02	0274 0274	013 013	LUKE AFO	;	1941	1943	53.6 2.338.4	1913		0017			04	19	194
700	24134	02	0635	013	LUKE RRG	١	1942		10.0						П		
5700	24136	02	0615	013	LURE CI AMP	١	1952	1953	400.0						П		
5700	24138	02	0666	013	LUKE CL ARF	١	1950	1953	200.0						П		
5700	24139	02	0189	013	GILA BENG AAF	٠	1942	1944	1.005.0								
760	24514	02	0169	013	LUKE WILLIAMS RGE	١,	1942		2,559,141.0								
					AIRSCH MFC CC AFP		1953		10.0								
700	24889	05	0263	G13	LUKE SWG FEDERAL AVIATION AGENCY	•	1941		42.0								
					BUCKEYE BCN	٠	1940		160.0								
900	06136	02	\$999	C13	MAY FAC VER	٠	1951		160.0					-			
1900	06143	05	9699	013	MAY FAC LFR	٠	1938		40.0				:				
900	06151	cz	****	613	NAV FAC VCR		1953		20.0						-		

Second Column Second Colum						JURISDICTION	AL :	STATU	IS OF	FEDERAL LAND ARI	EAS							
### ### ### ### ### ### ### ### ### ##	_	85. ne	Ľ	und a re	-		í		*****			6-7-67	e- 70 s					
### ### ### ### ### ### ### ### ### ##	33	##	:	;	:	04101-1-04	13	****		M	_			_	_	-	_	,
PUBLIC MEALTH SERVICE 1911 11479 02 0370 013 PUBLIC MEALTH SERVICE 1911 11470 02 0370 013 PUBLIC MEALTH SERVICE 1911 11474 02 0370 013 PUBLIC MEAST SCENOL NO 1911 11474 02 0370 013 CCC FIRLS STATION 1011 11474 02 0370 013 CCC FIRLS STATION 1011 11475 02 0370 013 CCC FIRLS STATION 1011 11476 02 0370 013 CCC FIRLS STATION 1011 07181 02 0379 013 CLAND PARAMOGRAPT 1011 1270 02 020 013 CLAND PARAMOGRAPT 1011 1270 02 02 0390 013 CLAND PARAMOGRAPT 1012 07182 02 0313 013 PIPE SPRING AND PORT 1012 0808 02 0399 013 CLAND PARAMOGRAPT 1012 0808 02 0399 013 CLAND PROSE SERVICE 1018 0810 0810 02 0399 013 CLAND PROSE SERVICE 1018 0810 0810 02 0399 013 CLAND PROSE SERVICE 1018 0810 0810 02 0399 013 CLAND PROSE SERVICE 1018 0810 0810 02 0399 013 CLAND PROSE SERVICE 1018 0810 0810 02 0399 013 CLAND PROSE SERVICE 1018 0810 0810 02 0399 013 CLAND PROSE SERVICE 1019 0810 0810 02 0399 013 CLAND PROSE SERVICE 1019 0810 0810 02 0399 013 CLAND PROSE SERVICE 1019 0810 0810 02 0399 013 CLAND PROSE SERVICE 1019 0810 0810 02 0399 013 CLAND PROSE SERVICE 1019 0810 0810 02 0399 013 CLAND PROSE SERVICE 1019 0810 0810 0810 0810 0810 0810 0810	11	13	٤	٠.	5		į		_		JULE.	22"		7.5		-	•••	****
PUBLIC MEALTH SERVICE 1911 11479 02 0370 013 PUBLIC MEALTH SERVICE 1911 11470 02 0370 013 PUBLIC MEALTH SERVICE 1911 11474 02 0370 013 PUBLIC MEAST SCENOL NO 1911 11474 02 0370 013 CCC FIRLS STATION 1011 11474 02 0370 013 CCC FIRLS STATION 1011 11475 02 0370 013 CCC FIRLS STATION 1011 11476 02 0370 013 CCC FIRLS STATION 1011 07181 02 0379 013 CLAND PARAMOGRAPT 1011 1270 02 020 013 CLAND PARAMOGRAPT 1011 1270 02 02 0390 013 CLAND PARAMOGRAPT 1012 07182 02 0313 013 PIPE SPRING AND PORT 1012 0808 02 0399 013 CLAND PARAMOGRAPT 1012 0808 02 0399 013 CLAND PROSE SERVICE 1018 0810 0810 02 0399 013 CLAND PROSE SERVICE 1018 0810 0810 02 0399 013 CLAND PROSE SERVICE 1018 0810 0810 02 0399 013 CLAND PROSE SERVICE 1018 0810 0810 02 0399 013 CLAND PROSE SERVICE 1018 0810 0810 02 0399 013 CLAND PROSE SERVICE 1018 0810 0810 02 0399 013 CLAND PROSE SERVICE 1019 0810 0810 02 0399 013 CLAND PROSE SERVICE 1019 0810 0810 02 0399 013 CLAND PROSE SERVICE 1019 0810 0810 02 0399 013 CLAND PROSE SERVICE 1019 0810 0810 02 0399 013 CLAND PROSE SERVICE 1019 0810 0810 02 0399 013 CLAND PROSE SERVICE 1019 0810 0810 0810 0810 0810 0810 0810			П										ĺ					
7911 11474 02 0370 033 PMS 1001AM MCSPITAL			П														L	
TILL A LICE A LETT ST ALIC ALIC MACKET SCHOOL AC ALIC ACCUMENTS AND ACCUMENT	7511	11473	.,	0370			١.,		1								L	
1711 12074 02 0370 033 CDC STELE STATION 1 1071 1.7 1912 0428 0001 02 09 1942 28			1			411C K 167H ST	١.,		1	***	1312	0428	0081				L	
1731 12074 02 0370 033 CDC FIELE STATION 1 1091 1.7 1912 0428 0001 02 09 1942 28	7511	11474	02	0370	013	PHS INCIAN HESPITAL	١.	1891									ı	
### ### ### ### ### ### ### ### ### ##			1 1														ı	
### ### ### ### ### ### ### ### ### ##	7511	12674	62	0370	013	COC FIELD STATION		1891		1.7	1912	0428	0001			02	05	1942
ACHAPE INTERIOR UN OF LAND PARKGERENT 1021 07281 02 9999 055 ELACK ROCK REPEATER STA 4 1848			Н						1								ı	
INTERIOR BUS OF LAND PARAMETERNY 1411 07181 02 9599 015 SELECK ROCK REPEATER STA 11411 13000 02 9999 015 INDIAN HIEROSLYPHIC ENC 1417 07126 02 0315 015 PETE SPRING NAT FOR 1417 07126 02 0315 015 PETE SPRING NAT FOR 1417 07126 02 0315 015 PETE SPRING NAT FOR 1417 07126 02 0315 015 PETE SPRING NAT FOR 1417 07126 02 0315 015 PETE SPRING NAT FOR 1418 07 SECLAPATION 1419 08865 02 0999 015 ROULER CANYON PROJ 1423 08865 02 0999 015 ROULER CANYON PROJ 1423 08865 02 0999 015 ROULER CANYON PROJ 1424 08865 02 0399 015 ROULER CANYON PROJ 1425 08865 02 0200 015 PETEC 1426 08865 02 0399 015 ROULER CANYON PROJ 1427 08865 02 0200 015 PETEC 1428 08865 02 0200 015 ROULER CANYON PROJ 1429 08865 02 0200 015 ROULER SITS 1430 08865 02 0200 015 ROULER SITS 1430 08865 02 0200 015 ROULER SITS 1430 08868 02 0200 015 ROULER SITS 1441 07124 02 0999 015		20	П			34				2,576,365,40							ı	
INTERIOR BUS OF LAND PARAMETERNY 1411 07181 02 9599 015 SELECK ROCK REPEATER STA 11411 13000 02 9999 015 INDIAN HIEROSLYPHIC ENC 1417 07126 02 0315 015 PETE SPRING NAT FOR 1417 07126 02 0315 015 PETE SPRING NAT FOR 1417 07126 02 0315 015 PETE SPRING NAT FOR 1417 07126 02 0315 015 PETE SPRING NAT FOR 1417 07126 02 0315 015 PETE SPRING NAT FOR 1418 07 SECLAPATION 1419 08865 02 0999 015 ROULER CANYON PROJ 1423 08865 02 0999 015 ROULER CANYON PROJ 1423 08865 02 0999 015 ROULER CANYON PROJ 1424 08865 02 0399 015 ROULER CANYON PROJ 1425 08865 02 0200 015 PETEC 1426 08865 02 0399 015 ROULER CANYON PROJ 1427 08865 02 0200 015 PETEC 1428 08865 02 0200 015 ROULER CANYON PROJ 1429 08865 02 0200 015 ROULER SITS 1430 08865 02 0200 015 ROULER SITS 1430 08865 02 0200 015 ROULER SITS 1430 08868 02 0200 015 ROULER SITS 1441 07124 02 0999 015			П														L	
BUR OF LAND PARAGERENT 1411 07181 02 9999 015 BLACK ROCK REPEATER STA 1411 13000 02 9999 015 RADIO RASE SMELTER 1411 13000 02 9999 015 INDIAN HIEROGLYPHIC ENC 1417 07122 02 0919 015 BINDIAN HIEROGLYPHIC ENC 1417 07122 02 0919 015 BULDER SERVICE 1417 07122 02 0919 015 BULDER CANYON PROJ 1423 04863 02 9999 015 BULDER CANYON PROJ 1423 04865 02 9999 015 BULDER CANYON PROJ 1423 04865 02 0909 015 BULDER CANYON PROJ 1424 04865 02 0909 015 BULDER CANYON PROJ 1425 04865 02 0200 015 FOOLER CANYON PROJ 1426 01261 02 0200 015 FOOLER CANYON PROJ 1427 07102 24050 02 0200 015 FOOLER CANYON PROJ 1428 0406 01261 02 0200 015 FOOLER CANYON PROJ 1429 0406 01300 02 0200 015 FOOLER CANYON PROJ 1420 04161 02 0200 015 FOOLER CANYON PROJ 1420 04161 02 0200 015 FOOLER CANYON PROJ 1430 04161 02 0200 015 FOOLER CANYON PROJ 1447 07124 02 0909 015 CANT WAS UNF A G COM 1447 07124 02 0909 017 WANAGE REPUISE 1448 1400 07 RECLAMATION 1443 04870 02 0480 017 WANAGE REPUISE 1449 01267 02 0480 017 WANAGE REPUISE 1449 01267 02 0480 017 WANAGE REPUISE 1449 01267 02 0480 017 WANAGE REPUISE 1440 01267 02 0480 017 WANAGE REPUISE 1441 07124 02 0490			Н														ı	
1411 07181 02 0000 015 NADIO RASE SMELTER STA 1040 1.0 40.0 1411 13000 02 0000 015 NADIO RASE SMELTER 1040 .5 1411 13000 02 0000 015 NADIO RASE SMELTER 1040 .5 1411 14762 02 0000 015 NADIO RASE SMELTER 1040 .5 1417 07126 02 0715 015 PIPE SPRING NAT MON 1023 1025 1																		
1411 13300 02 9999 015 RADIO BASE SMELTER 4 1848				9555														
1411 13000 02 9999 015 RADIO RASE SMELTER 4 1048 1.0 1417 07124 02 0999 015 INDIAN HIEROSLYPHIC ENC 4 1648 1.0 HATIONAL PARK SERVICE 4 1923 40.0 HIR OF RECLAPATION 4 1933 1935 455.641.7 1423 06463 02 9999 015 RECUER CANYON PROJ 4 1933 1935 455.641.7 HAZZ 06463 02 9999 015 RECUER CANYON PROJ 4 1933 1935 455.641.7 POST OFFICE 9UREAU OF PACILITIES 600 01261 G2 0260 015 POST OFFICE FOURTH & DAK STS 1 1934 282.124.C POST OFFICE 9UREAU OF FACILITIES 600 01261 G2 0260 015 POST OFFICE FOURTH & DAK STS 1 1934 282.124.C POST OFFICE 9UREAU OF FACILITIES 1 1934 30.0 NAV FAC VICITAE 4 1955 10.0 POST OFFICE 9UREAU OF FACILITIES 1 1934 30.0 NAVAJC 11310041 PARK SERVICE 4 1940 1912 300.0 NAVAJC 11310041 PARK SERVICE 4 1940 3.218.7 POST OFFICE 9UREAU OF FACILITIES 1 1934 3.3 1913 3017 283 HILLIAMSEN 1 1934 3.3 1913 3017			ш				١,	1048		1.0								
1411 14762 C2 9999 015 INDIAN HEROGLYPHIC ENC 4 1448 1.0 1.0 1.1 14762 C2 9999 015 INDIAN HEROGLYPHIC ENC 4 1488 1.0 1.0 1.0 1.0 1.0 1.0 1.0 1.0 1.0 1.0	1411	07184	02	0260	015	RINGHAN ACH SITE	٠	1848		40.0								
1411 14762 C2 9999 015 INDIAN MIEROSLYPHIC ENC 4 1848 1.0 ANTIONAL PARK SERVICE 4 1923 40.0 BIR OF RECLAPATION 4 1923 40.0 BIR OF RECLAPATION 5 1935 1935 40.0 BIR OF RECLAPATION 5 1935 1935 40.0 BIR OF RECLAPATION 6 1935 1935 455.841.7 ALEX ORAS 02 9999 015 BRIDGE CANVER PROJ 4 1933 282.124.C POST CFFICE FOURTH & OAK STS OEFENSE ALEX FORCE 6 1935 005 FFICE FOURTH & OAK STS OEFENSE ALEX FORCE 4 1955 10.0 FEOGRAL AVIATION AGENCY 5 10.0 FEOGRAL AVIATION AGENCY 4 1952 30.0 SOCO 06137 02 9999 015 NAV FAC VICTAC 4 1950 30.0 122 1939 015 CATR WAS UNF AN FAC VICTAC 5 1946 10.0 NAVAJC INTERIOR NATIONAL PARK SERVICE 1330 1912 700.0 NAVAJC INTERIOR NAVAJC NAT FAC WARAJC NAT FAC NAVAJC NAVA	1411	13000	02	9999	015	RADIO BASE SMELTER	١.	1040		.5								
NATIONAL PARK SERVICE (ALT 07126 02 0315 017 FFFE SPRING NAT MEN 4 1923 40.0 BUR OF RECLARATION BUR OF RECLARATION BUR OF RECLARATION BUR OF RECLARATION A 1933 1935 455.641.7 282.124.C POST OFFICE BUREAU OF PACILITIES DOFERSE AIR FORCE AIR F	1411	14702	.,	2696	015	INDIAN HISROSLYPHIC FAC	١.	1.040								П	ı	
1423 04463 02 9999 015 001 PIPE SPRING NAT NON 4 1923 40.0 1423 04463 02 9999 015 0010 COLLER CANYON PROJ 4 1933 1935 455.641.7 1423 04463 02 9999 015 0010 COLLER CANYON PROJ 4 1933 1935 455.641.7 POST CFF.ICE AUGUST C			, .	-,,,	1		١,			1.0						П	ı	
AUR OF RECLAPATION AUR OF RECLAPATION AUR OF RECLAPATION A 1933 1935 455,641.7 ADDRESS OF 9999 015 BEOURER CANYON PROJ 4 1933 282,124.C POST CFFICE AURENU OF FACILITIES 1000 01261 C2 0240 015 POST OFFICE AIR FORCE AIR FORCE AIR FORCE AUR FACILITIES 1000 01261 02 02990 015 NAV FAC VCRTAC 1000 01361 02 9990 015 NAV FAC VCRTAC 1000 013630 02 9999 015 Chir Weff WHF A G COM 4 1990 10.0 12 13 737,529,40 NAVAJC INTERIOR MATIONAL PARK SERVICE AUR OTILOAL PARK SERVICE AUR OTILOAL PARK SERVICE MANUALC INTERIOR MATIONAL PARK SERVICE AUR OTILOAL PARK SERVICE MUREAU OF RECLAPATION MUREAU OF RECLAPATION MUREAU OF RECLAPATION MUREAU OF FACILITIES 1 234 .3 1935 .3 1931 2007			Ш													П	ı	
1922 0888 02 0999 015 SECURER CANTON PROJ. 4 1933 435 455,441,7 1923 0888 02 0999 015 SECURER FACILITIES SURFACE OF FACILITIES OF FOURTH & OME SITS OF FOUR ALL FORCE	1417	07126	02	0315	015	PIPE SPRING NAT NON	١.	1923		40.0						П	ı	
1423 04865 02 9999 015 SRIGGE CANYCH PRGJ 4 1933 282.124.C POST CFFICE BUREAU OF FACILITIES 1800 01261 C2 0260 015 POST OFFICE AIR FORCE AIR FORC			П			1				,						П	ı	
POST CFFICE SUREAU OF FACILITIES SUREAU AIR FORCE AI	1423	06863	05	9999	015	BOULDER CANYON PROJ	١٠	1933	1935	455,641.7						П	ı	
STOC 2458 02 0240 015 POST OFFICE AIR FORCE AI	1423	06865	05	9599	015	BRIDGE CANYON PRGJ	١.	1933		282.124.0						П	ı	
STOC 2458 02 0240 015 POST OFFICE AIR FORCE AI			П			ensy essues										П	ı	
1800 01261 C2 0240 015 POST OFFICE 1 1934 .2 1913 0017 DEFENSE AIR FORCE AIR OFFICE AIR OFFI AI			П		1		1									П	L	
OFFENSE AIR FORCE AIR FORC	1800	01561	C5	0360	015	POST OFFICE	١,	1934		.2	1913		0017			П	ı	
AIR FORCE AIR FORCE AIR FORCE AIR FORCE FOODRAL AVIATION AGENCY AIR FORCE AIR FORCE FOODRAL AVIATION AGENCY F			П			POURTH E DAK STS									i	П	ı	
3700 24658 02 0240 013 KIMPAH AFS 4 1955 10.0 FEORRAL AVIATION AGENCY 5000 06147 02 9999 015 NAW FAC VICTAC 4 1952 30.0 5000 06153 02 9999 015 NCM FOWER SITE 4 1946 10.0 1000 13630 02 9999 015 Chir was laft a CCM 4 1940 20.0 12 13 737.524.44 NAVAJC INTERIOR NATIONAL PARK SERVICE NATIONAL PARK SERVICE 4 1940 1912 200.0 1423 06876 02 9999 017 NAVAJC NAT MCH 4 1940 5.210.7 MOST OFFICE NUMEAU OF RECLAMATION 4 1946 5.210.7 MOST OFFICE NUMEAU OF FACILITIES 1 2934 .3 1913 2017 293 HILLIAMSCH 1 1934 .3 1913 2017																П	ı	
FECURAL AVIATION AGENCY 1900 06157 02 9999 015 NAW FAC VICTAC 4 1992 30.0 1900 06150 02 9999 015 NCM FOWER SITE 4 1996 10.0 1900 13830 02 9999 015 CHTR WEF WHF A G CCM 4 1980 20.0 12 13 737.529.40 NAVAJO INTERIOR HATIONAL PARK SERVICE 4 1900 1912 200.0 HATIONAL PARK SERVICE 4 1909 017 NAVAJOR NAT MCR 4 1900 1912 200.0 HATIONAL PARK SERVICE 4 1900 1912 200.0 HATIONAL PARK SERVICE 4 1900 1912 200.0 HATIONAL PARK SERVICE 4 1900 1912 200.0 HATIONAL OF FACILITIES 1 1934 3.218.7 FOST CFFICE NUKGAU OF FACILITIES 223 NICLIAMSCM 1 1934 3.3 1913 2017					١		١.									П	ı	
1900 06187 02 9999 015 NAV FAC VENTAC 4 1992 30.0 1900 06183 02 9999 015 NCM FOMEN SITE 4 1996 10.0 1900 13830 02 9999 015 CHTR WEF GHF A G COM 4 1980 26.0 12 13 737,929,40 NAVAJC INTERIOR NATIONAL PARK SERVICE 4 1990 1912 300.0 NAVAJC NAVAJC NAT MCR 4 1909 1912 300.0 NAVAJC NAVAJC NAT MCR 5 NAVAJC NAT MCR 5 NAVAJC	570C	24658	02	0260	015	RINGMAN AFS	١,	1955		16.0						П	ı	
1900 13830 02 9999 015 RCM POWER SITE 4 1946 10.0 20.0 1000 13830 02 9999 015 CRIR WAF LAF A G COM 4 1980 20.0 120 120 130 130 130 130 130 130 130 130 130 13		l															l.	
130 02 9999 015 CRTR WAS CHEF A G COM 4 1980 20.0 12 13 737,529,44 NAVAJC INTERIOR HATIONAL PARK SERVICE 417 07124 C2 9999 017 NAVAJC NAT MCN 4 1909 1912 260.0 NUMEAU OF RECLAMATION 423 06876 02 9999 017 COLORGO PECCAMATION 425 06876 02 9999 017 POST OFFICE NUMEAU OF FACILITIES 800 01287 02 0610 017 POST OFFICE 273 HILLIAMSCN 1 1934 .3 1713 2017	890C	06147	0.2	9999	015	NAV FAC VERTAG	١.	1952		30.0								
13 737.524.4+ NAVAJC INTERIOR HATIONAL PARK SERVICE 417 D7124 C2 9999 D17 NAVAJC NAT PCR HAREAU OF RECLAMATION 1423 D4876 D2 9999 D17 PCLUERCOK PROLATION 1424 D51 D7104 C1 9999 D17 PCLUERCOK PROLATION 1426 D1840 UF FACILITIES 1400 D1247 D2 D610 D17 PCD1 CFFICE 273 HILLIAMSCN 1 2434 .3 1713 D017	900	06155	0.5	9999	615	BCM POWER SITE	١	1946		10.0						1		
13 737.524.4+ NAVAJC INTERIOR HATIONAL PARK SERVICE 417 D7124 C2 9999 D17 NAVAJC NAT PCR HAREAU OF RECLAMATION 1423 D4876 D2 9999 D17 PCLUERCOK PROLATION 1424 D51 D7104 C1 9999 D17 PCLUERCOK PROLATION 1426 D1840 UF FACILITIES 1400 D1247 D2 D610 D17 PCD1 CFFICE 273 HILLIAMSCN 1 2434 .3 1713 D017	900	13630	.,	9592	015	CHTR WAS LINE A G COM	ı.	1960		30.0								
NAVAJC INTERIOR NATIONAL PARK SERVICE ALT 07124 CZ 9999 017 NAVAJC NAT MCH MUREAU OF RECLAMATION 1423 DAR76 DZ N999 017 NOLRECOK PRO LIT COLO 4 1916 3.210.7 POST OFFICE MUREAU OF FACILITIES 1800 01267 DZ 0610 017 POST OFFICE SURFAU OF FACILITIES 223 NICLIANSCN 1 1934 .3 1913 2017					[ľ											
INTERIOR **********************************		12				13				737.524.44								
INTERIOR **********************************																		
#ATTOMAL PARK SERVICE							1											
A17 D7124 02 9999 017 NAVAJO NAT MCR 4 1909 1912 360.0 BUREAU OF RECLAMATION 1023 05876 02 9999 017 POLSECOE PRO LIT COLO 4 1916 5.218.7 POST CFFICE BUREAU OF FACILITIES 1000 01267 02 0610 017 POST CFFICE 223 NICLIANSCN 1 2934 .3 1913 2017																		
BUREAU OF RECLAMATION 1423 DEB76 DZ 9999 DI7 MOLBROCK PROJ.LIT COLO 4 1416 5,218.7 POST CFFICE NURRAU OF FACILITIES 800 DI267 DZ DE10 DI7 POST CFFICE 1 2536 .3 1713 2017	417	07124	Ĺ,	9092	017		l.	1900	1912	140.0							٠,	
423 De876 DZ 9999 DI7 **OLORCOK FROJ LIT COLO 4 1916 . 5,218.7 FOST CIFICE BUREAU OF FACILITIES 800 DI267 DZ D610 DI7 **POST OFFICE 1 1934 .3 1913 2017 223 MILLIANSCN 1 1934 .3 1913	''''	[]	ſ	[""	ı		ľ	[2000								
POST CFFICE NUMEAU OF FACILITIES 800 01247 02 0610 017 POST CFFICE 1 2934 .3 1713 0017 273 MILLIANSCN 1 2934 .3	l		L.				١.											
BUREAU OF FACILITIES 800 01247 02 0610 017 POST OFFICE 1 1934 .3 1913 2017 223 MILLIANSCN 1	*23	D6876	P.	····	117	POTRIKCOK MICH FILL COTO	١,	1716		5,210.7								
900 DI267 DZ 0610 017 POST OFFICE 1 2934 .3 1713 DO17 27 MINISTRUMENTAL POST OFFICE 1 2934 .3 1713 DO17																		
	L.,	l	Ĺ.	L	l		١.						L					
	400	207	1	J	ľ	223 MILLIAMSEN	ľ	1934		.3	1913		0017					
	S 0		1			(

Contra				-		i.		0.00		-		6+ 10 L	-	_	-	_	-
¥.	1	244.00	1	1	CASES FT/SH	-				1144 9"			100				
1911		02	0610		MEALTH SO AND VELFARE PUBLIC HEALTH SERVICE ENDEAN MEALTH HOSPITAL		1931		20.0 5.599.0a	1912	0428						
1235	07448	cs	0530	019	PINA AGRICULTURE SOIL CONSERVATION SER TUCSON NURSERY 3261 NURSERY 3261 NURSERY COMMERCE	•	1943	1944	\$5.9								
1307	05028	as	0530	019	COMMERCE COAST AND GEODETIC SURV MAGNETIC OBSERVATORY RT 2 DOX 682	ı	1909		173.0	1913	3	0017					
1415	04805	as	0590	014	ENTERIOR BUREAU OF MINES HETALLURGY RESEARCH LAG 1724 NORTH VINE AVENUE	٠	2946	1952	1.4								
1417	07125	02	0010	019	MATIONAL PARK SERVICE ORGAN PIPE CACTUS N P	٠	1997	1957	328,691.0								
1417	07129	02	0530	G19	SAGUARO NAT MEN JUSTICE INNEGRATION AND NAT SER	•	1933	1961	41,488.9								
1515	05128	aş	0530	014	BORDER PATROL HOUS 45G NO CRANDE AVE	•	1952		1.5								
3400	10342	02	0530	019	SOUTH STATH AVENUE	1	1924		117.0	1913		0017					
. 709	01199	cs	C275	019	GENERAL SERVICES ADREM REGION BY SAN FRANCISCO BORDER STATION GILA 6 SALV R HERIDIAN	•	1939		5.8								
4709	01206	cz	0418	019	SORGER STATION N W INTL ST & PINA M MY	ì	1934		.5	1913		0017					
•709	01208	αž	6530	019	POST OFFICE COURTHOUSE E BROADWAY C SO SCOTT	١	1914			1913		0017					
**00	12454	03	0530	01*	NAT SCIENCE FOUNDATION RITT PEAK NAT OBSERV 95G NORTH CHERRY AVEHUE DEFENSE	•	1959		2.4								
5700	24051	02	e530	019	ASR FORCE DAVES MONTHAN FHE		1947		22.0								
5700	24054	03	0440	014	SAMUARETA 4GE	•	1948		44.0								
5700 5700	24055 24055	05	0530 C530	019	DAVES MONTHAN APR	1	1927	1940	5.744.3	1913		0017			07	31	194
5700	24629	0.2	0530	019	4F FLANT 44 4FF		1951		2.313.0		1						
5700	26136	62	9530	019	DAVES MONTHAN OR	•	1958		1.0								
	16				22				399+103-2+						1		

000	MA 40.	\perp	LOCATION NAMED IN	•		í		1000	L 010 APE S		erran.	ma 10 t.						
ij	黄	1	ŝ	į	049047096	ì		70	10 HEALT TENTH	_	-22			****				
•		Н		Ė	PINKE	1		1						-	-	-		
	ì				INTERSOR MATIONAL PARK SERVICE	1												
1417	07109	03	0110	021	CASA GRANDE NAT NON	١.	1692	1940	472.5			,	-					
							ľ											
		П			JUSTICE BUREAU OF PRISONS													
1519	13065	02	0180	031	FEDERAL PRISON CAMP	٠,	1646	1	454.5		ì							
					DEFENSE			Ĺ										
					ARRY													
2100	20154	02	9999	031	NG FAC CASA GRANDE	٠	1933		600.0									
2100	20336	02	9999	021	NG FAC FLORENCE	٠,	1912		5.709.0				,					
					DEFERSE													
					AIR PORCE											Ľ	ΙI	
5700	24103	02	0160	021	RETTEMHOUSE AAF	٠	1942	1954	537.0									
					DEFERSE													
					CORPS OF EMS -CIVIL-						10							
9400	13529	03	9999	021	WHITLOW MANCH RESERVOIR	•	1959	1960	2+673.0									
	١.								10.646.0	١,								
					SANTA CRUZ													
		П			INTERIOR NATIONAL PARK SERVICE													
1417	07134	92	0330	023	TURACACORI NAT MEN	١,	1908	1956	10.2									
		П			POST OFFICE													
					BUREAU OF FACILITIES											L.		
1600	01563	02	0330	053	POST OFF ICEACUSTOR HSE SEL BORLEY AVENUE	1	1922			1913		0017				Г		
		Н			BUREAU OF CUSTOMS													
2005	07632	02	0330	023	CUSTORS AGENCY BUILDING	٠,	1940		1.3									
					711 HORLEY AVENUE													
		П			GENERAL SERVICES ADMIN													
4704	01202	.,	0 330	023	MEGION P9 SAN FRANCISCO		1934		.0	1913		0017						
					U S BORDER STATION INTL ST C TERRACE AVE	ľ				"								
	١.								12.7*									
					TEVAPAL													
					INTERIOR MATIONAL PARK SERVICE													
1417	07122	0.2	0065	025	MONTE JURA CASTLE NH	١.	1906	1947	763.1									
		ш			TUZIGODE NAT MON		1939		42.7							ĺ		
/			2070			١,												
					POST OFFICE BUREAU OF FACILITIES											1		
1800	01264	02	0390	025		,	1915		.4	1913		0017						
					DEFENSE													
		П			MG FAC WHIPPLE BKS	ı			1,680.0	1912						1	Li	

	W	-															
11	24 15		ŧ	17.64		þ			*****				-	10.00	_		W 45
12	13	ŀ.	Ľ	5		ţ	_	_		.147.5.	.75.	0017	1	.00	-0.	847	***
1600	10351	02	0563		VETERANS ADMINISTRATION VA CENTER DEFENSE		1869		243.5	1913		0017			,		
700	25795	02	9999	025	AIR FORCE HILLSIDE GAP	٠	1960		1.0								
	٠				10				2.770.70								
1423	04861	02	1101	027	YUMA INTERIOR BUREAU OF RECLAMATION ALL AMERICAN CAMAL		1902	1951	34,577.8								
		١.,		627	GILA PROJ		1940	1941	103,787.3							l	
		1		1	TURA PROJ	٠	1912		11,973.4								
1423	11768	62	9999	027	PALO VERDE DIV PROJ	٠	1956		16.2							l	
1423	12481	02	9599	027	TURA AUXILIARY PROJ	٠	1956		13.3								
1435	69370	03	C420	027	FISH AND WILDLIFE SERV ROFA GAME RANGE DEFENSE MANY	•	1939	1951	660,641,0								
1700 1700	24291 24291	02	0620 0620	027 027	MARCOR AUX AIR STATION	:	1904 1950	1962	1.687.8 390.2	1913	0428						
1800	01268	02	0620	027	POST OFFICE BUREAU OF FACILITIES POST OFFICE 350 FAIM STREET	1	1933		.,	1913		0017					
1915	10776	02	9999	027	STATE COMMU.S.E MEX. MORELOS DAM DEFENSE	•	1949		27.1								
2100	20030	.,	2000	027	ARMY MG FAC ARIZOMA		1910	,	1,280.0								
					YUMA TEST STATION		1952		891,286.0								
					GENERAL SERVICES ADM REGION 09 SAN FRANCISCO BORDER STATION FILMORE ST 6 CENT AVE	•	1929		5.0								,
6900	06154	03	9999	027	FEDERAL AVIATION AGENCY	•	1941		480.0								
6900	10630	az	1919	027	LA CHOLLA BCM	٠	1941		140.0								
9600	14736	02	1991	027	DEFENSE CORPS OF ENG -CIVIL- PAINTED MR MADIO STA 333 INDIAN SCHOOL RD		1958		10.7								
		1	1	1	1		l l		I		1			1	1	1	1

					JURISDICTIONA	L :	STATU	S OF	FEDERAL LAND ARE	AS.					_		
	W			_	1				1,440,444				_		_	_	
ii ii	#		i	i		ĮŽ.	***	re	*CME# . TO WENTERT TRATE					1100			
12	12	ŀ,	Ľ.	1	MILTI-COUNTY DESIGNAL	£	_	-		LEGIST.	***	THE REAL PROPERTY.	10.	22"	-		****
		П			AGRICUL TURE												
		ı			FOREST SERVICE				l								
223	07545	02	9999	999	COROMADO MATE FOREST	١,	1908	1950	1.775.300.0								
223	07546	02	1999	999	COMONINO MATE FOREST	٠	1908	1961	1,800,786.0								
223	07549	02	9599	999	APACHE MATIONAL FOREST	١,	1908	1960	1,190,067.9								
,,,	07554	0.2	9009		KAIBAB MATICHAL FOREST	١.	1908	1847	1,718,803.0								
	l	ш															
223	07555	02	9999	999	PRESCOTT MATE FOREST	١,	1898	1962	1.247.593.0								
223	07557	02	9999	999	SITGREAVES NATL FOREST	٠	1908	1961	771,094.9								
223	07558	c s	9999	999	TONTO NATIONAL FOREST	4	1905	1953	2,894,278.0								
					INTERICR												
					BUR OF INDIAN AFFAIRS												
409	09068	C 2	9999	999	COLORADO RIVER AGENCY	٠	1898	1900	788.0								
469	09076	02	9999	191	PAPAGO AGENCY		1887	1917	30.0								
		П			PIMA AGENCY			1945	30.3								
								1945	30.3								
109	09078	C S	9599	999	SAM CARLOS AGENCY	٠	1929		22,415.0								
409	09079	02	9999	999	SAN CARLES IRRIG PROJ	٠	1926	1939	67.014.6								
109	09161	02	9999	259	MAVAJO AGENCY		1924	1956	124.0								
		П			SUREAU OF LAND MGT												
11	07224	c2	5999	999	PUBLIC DOMAIN		1848	1941	13.000.230.0								
		П			MATIGMAL PARK SERVICE												
17	07127	62	****	999	PETRIFIEC FOREST NA MON	١.	1891	1961	92,991.7								
23	06867	62	****	999	COLO RIVER STOR PROJ	١.	1923	1962	17-541-6								
		ш			PARKER DAVIS PROJ		1930	1934	145,256.1								
423	06875	c s	9999	199	HASSAYAPPA PROJ	٠	1941		32,588.6								
423	06877	02	9999	999	SALT RIVER PROJ	٠	1902	1960	159.417.4								
423	12476	02	9199	999	MIDDLE GILA RIVER PROJ	4	1957		28,172.9								
					FISH AND BILOLIFE SERV												
435	09369	0.5	9999	999	CABEZA PRIETA GAME RGE	,	1939		679,480.0	1951	0226	0096					
435	09369	0.2	9999	999		٠	1939 1939	1951	679,680.0 180,360.3		1					Į.	
		П			CEFENSE												
		L			NAVY RESERVE TRAINING CENTER	l.										١.	
700	23176	62	****	***		١.	1460		8.0								
		П			DEFEASE												
100	20434	.,	0900	989	ARRT HUACHUGA FORT	١,	1952	1955	48,177.0	1951		0056			93	ge.	1956
	20434						1956		23,646.0	1956	- 1	0006			[ľ	
		ш			MUNCHUCA FT WILCOX AREA		1943		27,553.0								
		Ш															
106	22514	CZ	9699	909	HUACHUCA PT GILA BEND	٠	1960		640.0								
					CEFENSE												
		١.,		950	CORPS OF ENGINEERS ALANG RESERVOIR		1948		19,403.0								
	12999	-02		759	MUMMU MESERVOIR	•	1.448		19,403.0							-	

		,		_	, –		MICISO	CIO	-		2 01	FEDERAL LAND AR	EW?		en 14 15	 		-	=
-	100, up	-	1.84 1.74	_	-				į.		T .	,		14 87 879					
ij	100	i	ě	i		***	(*****		***************************************	****	"								
4666	13523	0.2	9999	999	333	INDIAN INDIAN	SCHOOL SCHOOL	RO RO		1959	1961	11.325.0							
	27							3	2			26+ 943+ 335-5+							
	147							18	7			32,538,189.40							
																	П		
					,														

	OMAL STATUS OF FEDERAL LAND AREAS AMAZIFLE COUNTY LISTINGS
	ARIZGHA
	FOREST SERVICE
V223 07545 02 9	1999 499 CORDNADD MATL FOREST
	999 -99 _CORDWADD NATL FOREXT 001 COLT COLT COLT COLT COLT COLT COLT COLT
	019 PIMA
	G.ZI PINEL GZS SANTA CRUZ
1223 07546 02 9	000 000 CONDINO NATE FOREST 005 COCUNING 007 GILA 025 YAMAFALI
	OUT GILA
	O25 YAYAFAI
1223 07549 02 9	1999 999 APACHE NATIONAL FO. BST
	1999 998 APACHE NATIONAL FO. BST OOI AFACHE DII. FORT NICE
1223 07334 02 1	905 C 000MIND
	999 999 KAIBAS NATÍONAL FOREST 885. CODMING 915 NONAVE 927 TARFAL
	1999 999 PRESCOTT HATL FOREST
1223 07555 02 1	005 COCONING DOS CONTROL FOREST
	G25 TAVAPAI
2222 07557 92 S	2009 999 SITGREAVES NATH FOREST 001 APACHE
	001 APACHE 005.COCOMINO 017 NAVAJO
	017 HAVAJO
1223 07558 02 1	999 999 TONTO NATIONAL FOREST 007 SILA
	OOT GILA GIS MARICOPA GIL PINAL
	GZI PINAL GZS TAYAPAI
	INTERIOR
-	BUS OF INDIAN AFFAIRS
	,
1409 09068 02 1	999 990 COLORADO RIVER AGENCY SIS_MOMAYE. GEF YUMA
	OZ7 TURA
1409 09074 02 1	9999 999 PAPAGO AGENCY OIS MARICOPA
	013 MARICOPA 019 2184 021 PINAL
	GZE PENAL
1409 09077 02 1	1900 939 PINA AGENCY
	1999 939 PINA AGENEY 013 MARICOPA 023 PINAL
1409 09078 02 1	999 SAN CARLOS AGENCY
	OOF GELA OOF GRANIN GEL PIMAL
1409 09079 02	9999 999 SAN CARLOS TRRIG PROJ
	OZE PINAL
1409 09101 07	999 999 NAVAJO AGENCY
1404 04101 02	GOI APACHE
	9999 999 NAYAJO AGENCY 903 APACHE 905 COC DILING 917 NAYAJO
	BUR OF LAND MANAGEMENT
1411 07724 07 1	9999 PUBLIC DOMAIN
	9393 993 PURLIC DOMAIN OIL ARACH 101 AGAIN 56 005 CONCINTO 009 GENERAL 001 ARACCOP 011 ARACCOP 013 ARACCOP 013 ARACCOP 013 ARACCOP
	005 COCCMINO
	039 GRAHAM
	013 MARICOPA
	017 NAVAJO
	OZI PINAL
	017 NRVAJO 017 PINA 021 PINA 071 SADTA CRUZ 025 TAVPRA
	_02T_3UM



JURISDICTIONAL STATUS OF FEDERAL LANDS IN THE UNITED STATES AND TOTAL ACREAGE OF EACH STATE

TABLE 2. JUNISDICTIONAL STATUS OF FEDERAL LANDS IN THE UNITED STATES AND TOTAL ACREAGE OF EACH STATE.

ALABAMA ALASAA AALASAA AARAWSAS CALIFORNIA COLORAGO COMHECTICUT OSCAMBRE FLORIDA GEORGIA HAMANI IDAHD ILLINOIS INDIA EUVIA ELAINOIS INDIA RENTUCKY LOUISIANA RAINE RAINE RAINE RAINE RAINESSIAA RICHIGAM RISSISSIPPI	NO. DF INSTALL 167 160 147 147 670 153 132 73 284	45.563.1 0 734.995.1 87.615.5 208.453.4 143.151.1	23,909,236.5	98,843.7 2.068.614.9	938,264.4	UNICROWN		OF STATE
ALASKA AREZONA AREZONA AREZONA AREZONA AREZONA COLORADO CONNECTECUT DELAMARE FLORIDA GOORGIA HANAII IDOHO ILLENDIS INDIANA ELOVISIANA RAIMÉ RARYLAND RAIMÉ RASSACHUSETTS RICHIGAN RISSOLRI RINNESDIA RISSOLRI RIS	147 147 670 153 132 73 264	734,995.1 87,615.5 208,453.4	23,909,238.5	2.064.614.9				
AR LZOMA ARRANCIAS CAL 1 FORM LA COL ORADO COMMECTICUT DEL ANAME PLORIDA GEORGIA HAMANI ILLIMOIS INDIA ELLIMOIS INDIA ELMICAY LOUIS IAMA MANIAS RANCIAY LOUIS IAMA MAIME MARYLAND HISSOLAM MISSELSSIPPI MISSOLAM HISSOLAM HISBASEA	147 147 670 153 132 73 264	734,995.1 87,617.5 208,453.4	.0			.0	1,082,671.2	
ARRANSAS CALIFORNIA COLORADO CONNECTICUT DELANARE FLORIDA GORCIA HAMAII BOHD ELLEMOIS HOUSELAMA RANGAS KENTUCKY LOUISLAMA RASACHUSETTS RICHIGAN RICHIGAN RISSOLRI	147 670 153 132 73 264	87,615.5 208,453.4				.0	365,072,222.7	345.481.600
CAL FORM LA COL DRADO CONNECT LOUT DEL AMARÉ PLORIDA GEORGÍA FLORIDA GEORGÍA RILL INDES IN	670 153 132 73 284	208,453.4			31.803.194.7	.0	32.538.189.8	72.688.000
COLORADO COMMECTICUT DELAMARE FLORIDA SCORCIA HAMAII SOAHD ELLEMOIS HAMA ELMOIS HOUS HOUS HAMA HOWA RAMASAS KENTUCKY LOUISLAMA MAIHE MARYLAND MASSACHUSETTS MICHIGAN MISSOLRI HISSOLRI HISBOLRI	153 132 73 264			145.798.0	2.791.875.5	.0	3,025,289.0	
COMMECT SCUT DELAMASE FLORIDA GOORGIA HAMA II IDAND ILLIMOIS IMDIAMA INDIAMA INSISSIAPI INDIAMA	132 73 264	1934191-1	**.0	2.353.112.7	42,043,017.9		23.913.630.0	
DELAMARE FLORIDA GEORGIA HAMAII IDAHO ILLINGIS HAGIS H	73 264	1,159.4		.0	3,553.0	2.0	6,715,2	3,135,360
PLONIDA GEORGIA HAMAII IDAHO ILLINGIS INGIAMA INGIAMA EANTUCKY EANTUCKY IDAISIANA MAINE MARYLAND MASSACHUSETIS MICHIGAN MISSISSIPPI MISSIS	264	3+395-4			28,122.7	44.1	31,562.2	1.265,920
CODECIA HAMAII IDAHO ILLIMOIS HOCIS HOCIS HOCIS HOCIS COM A AAAAAA CAMAAA AAAAAA AAAAA AAAAAA AAAAAA AAAAAAA	222	157,700.9	.0	1.250.361.0	1.667.293.4	.0	3,243,355.3	
IDAMO ILLIMOIS INDIAMA IDVA AAASAS CENTUCEY DUISIANA MARYLAND MASSACHUSETIS MICHIGAM MINHESOTA MISSISSIPPI MISSOSSIPPI MISSOSS	225	110,621.5	.0	438,230.8	1,477,208.1	.0	2,034,060.4	
LL INGS ING AM IDNA IDNA IDNA IDNA IDNA IDNA IDNA IDNA	ra .		34,803.5	196.040.1	2.307.5	.0	233,151.1	4,105,600
INDI AMA IDWA AAMSAS EENTUCKY LOUISIANA MARYLAND AASSACHUSETIS HICHIGAM MINNESOIA HISSISSIPPI HISSOIRI HISSOIRI HISSOIRI HISSOIRI HISSOIRI HISSOIRI HISSOIRI HISSOIRI	118	75,700.4	.0	303.4	34,119,291.9	.0	34,195,296.1	
IDNA AMAGAS CENTUCKY LOUISIAMA MAIHÉ MARYLAND MASSACHUSETTS MICHIGAM MISSISSIPPI MISSISSIPPI MISSISSIPPI MISSORA MISSISSIPPI MISSORA MISSISSIPPI MISSORA MISSORA	365	81,849.3	.0	1.445.2	354,416.7	.0	457,711.2	
EAMSAS EENTUCKY LDUISIANA MARYLAND MASSACHUSETIS MICHIGAM MINNESDIA MISSISSIPPI MISSISSIPPI MISSOSI MONTANA MEBALSKA	167	140,478.5	.0	62,755.9	143,999.3	.0	347,233.7	
ENTUCKY LOUISIAMA MAIHÉ MARYLAND MASSACHUSETTS MICHIGAN MINGESDIA MISSISSIPPI MISSOURE MONTANA MERASEA	105	1,130,7	572.7	123.414.0	303,103.9	.0	428,221.3	52,510,720
LOUISTAMA MAINE MASSACHUSETTS MICHIGAM MICHIGAM MICHIGAM MISSISSIPPI MISSISSIP	188	194.496.9	0.	50,507.4	822,372.0		1.067.376.5	
MAINE MARYLAND MASSACHUSETIS MICHIGAM MINNESOTA MISSISSIPPI MISSOURI PONTANA MERANSEA	164	148.360.5		82,502.0	817,786.8		1,048,649.3	
MASSACHUSETTS MICHIGAM MISSISSIPPI MISSISSIPPI MISSOURI M	208	22,730.0	2,987.0	2.141.1	101,999.2	.0	129.865.3	19.847.480
RICHIGAN RIMESOTA RISSISSIPPI RISSOURI RONTANA REBRASKA	180	124,123.7	10,663.2	103.6	47,162.1	.0	102,052.6	
NI MNESDIA NI SSISSIPPI NI SSOURI NEMTAHA NE BRASEA	320	23,094.7	.0		35,218.0	0	50,320.0	
RISSISSIPPI RISSOURI RONTANA REBRASEA	356	20,614.1	3,061.1	539.339.4	2,605,259.6	42.4	3,240,316.6	
RI SSOUR I RONTANA NE BRASKA	100	7.204.0		119.0	3.333.757.9	•	3,341,080.9	
RONT AMA NE BRASEA	149	758.8	1.402.8	20.471.3 70.191.3	1,480,869.9	213.4	1.511.872.4	30.222.720
MERRASKA	289	147,015,2	:0	1.012.550.4	26.510.504.9	8,303.6	27,678,382.1	
	137	71,150.5		34,405,6	595,923.9	.0	701.488.0	
	90	14.1	.0	145,396.9	59,901,578.8	323.7	60,047,313.5	
NEW HAMPSHIRE	63	114.7	.0	27.0	703,537.5	.0	703,679.2	5,768,960
NEW JERSEY	236	70,350.3	.0	1,366.0	26,773.6	42.3	100,532.2	4,013,440
NEW MEXICO	161	107,284.5	740.5	171.029.3	26.671.017.4	14.0	27,150,085.7	77,766,400
NEW YORK	642	30.457.5	0	51-2	192,883.4	16.6	223.808.7	
NORTH CAROLINA	223	237,942.1	9.6	344.330.9	2,005,970.1	169.8	2,006,336.5	31.402.880
OHIO DAKOTA	390	50,257.9		1.0	159.744.3	.0	210,004.9	26.222.000
DELAHORA	175	84,639,0		51.259.7	1,070,355.1	950.4	1,207,204.2	44.087.680
DREGON	340	76+313-6		160,484.1	31.731.962.0	,,,,,,	31,968,760.7	41.598.720
PENNSYLVANIA	414	4,490.2	2,425.3	35,940.1	516,665.7	.0	559,721.3	28,804,480
RHODE ISLAND	69	6.602.2	.0	.0	1.043.7	.0	7,645.9	677,120
SOUTH CAROLINA	127	88.834.1	8,502.4	50,580.3	979.405.1	.0	1.127.321.9	19.374.080
SOUTH DAKOTA	113	55.035.7	10.7		3.335.581.1	.0	3,390,627.5	48.881.920
TENNESSEE	513	4.764.4	::	327.652.4 926.201.1	1.216.195.9		1,550,812.9	26.727.680
TAH	141	118.834.5	3.690.0	1.292.9	35,966,085,6	*:	2,735,538.7 36,024,193.1	
VERMONT	69	12,540,5	2,000.0	11272.7	242,033,3		254,573.6	5,936,640
VIRGINIA	267	85+857-4	130.001.6	229.800.3	1.676,740,6		2,133,279.9	
ASHENGTON	494	78,955.8	55,080.5	1.136,738.5	11,313,934.0	.0	12,504,700.0	
SEST VIRGINIA	134	664.5	3,407.7		944,433.2	.0	953,105.8	15,410,540
WISCONSIN	223	60,824.0	.0		1.721.584.1		1.782.408.3	35.011.200
PAGMINE	112	2,102,917.9	.0	8,090.2	27,960,613.0	1,499.1	30,073,320.2	62,403,840
U-S-TOTAL	11.232	5,922,581.0	24,175,674.0		728.135.837.5			2,271,345,120

AR I Z ONA							
CIVIL		 				 	
AGRICULTURE AGRICULTURAL RESEARCH SERVICE	2	.0	.0	۰.0	25.0	.0	25.0
FOREST SERVICE SOIL CONSERVATION SERVICE	7	.0	-0	.0	11,397,922.8	.0	11,397,922.6
TOTAL	10	.0	.0	.0	11,397,993.7	.0	11,397,993.7
				<u></u>			11,377,473.7
COMMERCE COAST AND GEDDETIC SURVEY.	1	173.0		.0	0	.0	173.0
HEALTH EDUCATION AND WELFARE PUBLIC HEALTH SERVICE	,	49.1	.0	.0	.8	.0	49.9

INTERIOR INDIAN AFFAIRS, BUR OF	,	.0	.0	.0	90,507.0	.0	90,507.0
LAND MANAGEMENT, BUR OF	7	.0	-0	.0	13,088,274.0	.0	13,088,274.0
MINES BUREAU OF National Park Service	1 18	.0	.0	.0	1.404.854.9	.0	1.404.854.9
RECLAMATION, BUREAU OF	16			.0	1,382,893.2		1.382.893.2
COMM FISHERIES, BUR OF	3	679,680.0	.0	•0	847,297.4	-0	1,526,977.4
TOTAL	52	679,680.0	.0	.0	16,813,827.9	.0	17,493,507.9
JUSTICE	Ι.		1	_			
IMMIGRATION AND NAT SERVICE Prisons, Bureau of	2	.0	.0		1.5 616.5	0	1.5 616.5
TOTAL	3	.0	.0	.0	618.0	.0	618.0
POST OFFICE	10	4.4	•0	-0	.0	.0	4.4
STATE INTER WATER COMM US MEX	1	.0	.0	.0	27.1	-0	27.1
TREASURY CUSTOMS, BUREAU OF	1	•0	.0	.0	1.3	.0	1.3
GENERAL SERVICES ADMINISTRA	10	7.0	.0	.0	13.3	-0	20.3
VETERANS ADMINISTRATION	3	380.5	.0	0	23.6	.0	404.1
OTHER CIVIL AGENCIES FEDERAL AVIATION AGENCY	12	.0	.0	•0	1,284.5	-0	1,284.5
FEDERAL COMMUNICAT COMM	1	-0	-0	-0	11.3	.0	11.3
NATIONAL SCIENCE FOUNDA	1	.0	.0	.0	2.6		2.6
TOTAL OTHER AGENCIES	14	0	.0	.0	1,298.4		1,298.4
TOTAL CIVIL AGENCIES	109	680,294.0	.0	.0	28,213,804.1	.0	28,894,098.1
DEFENSE							7 H. 25 / 19 19 11 12 12 12 12 12 12 12 12 12 12 12 12
MILITARY FUNCTIONS ARMY	12	52,514.0	.0	.0	978,983.0	.0	1,031,497.0
AIR FORCE	18	499.3	.0	.0	2,575,424.7	-0	2,575,924.0
NAVY	۱ 4	1,687.8	.0	-0	1,363.2	-0	3,051.0
TOTAL MILITARY	34	54,701.1	.0	.0	3,555,770.9	.0	3,610,472.0
CIVIL FUNCTIONS CORPS OF ENGINEERS		-0	-0	.0	33,619.7	.0	33,619.7
TOTAL DEFENSE	38	54,701.1	.0	.0	3,589,390.6	.0	3,644,091.7
TOTAL ALL AGENCIES	147	734,995.1	.0	.0	31,803,194.7	.0	32,538,189.8
	1	·	1	1	I	:	I

TABLE 1.	MIRESDICTIONAL.	STATUS OF FEDERAL	LAMDS I	N THE UNITED	STATES,	BY AGENCY	AND BUREAU
----------	-----------------	-------------------	---------	--------------	---------	-----------	------------

	NO. OF				S OIN ACRESO		
AGENCY AND BUREAU	INSTALL	EXCLUSIVE	CONCURRENT	PARTIAL	PROPRIETORIAL	UNKNOWN	TOTAL
ETVIE AGRICULTURE					9.0	.0	
AGRICULTURAL MARKETING SERVICE AGRICULTURAL RESEARCH SERVICE	93	15,950.7	:0	39.7	364,869.6	-0	400,860.
COMMODITY CHEDIT CORPORATION	22	9.9	.0	.0	53.0	.0	62.
FARMERS HOME ADMINISTRATION	- 1	.0	.0		1.668.5	.0	1,668.
FOREST SERVICE	227	58.113.0	-0	411,226.0			20.607.
TOTAL	363	94,073.4	.0	411,245,7	184,070,180.0	.8	20,607. 186,375,319.
COMMERCE					573.6		790.
HARTTIME ADMINISTRATION	13	214.5 696.4	.0	2.3	3,664.1 2,573.0	.0	4.540.
MATIONAL BUREAU OF STANDARDS		-1	.0	.0	2.573.0	.0	1,072.
OFFICE OF THE SECRETARY	* 1	12.6	.0	.0	1,000.0	.0	6-
OFFICE OF THE SECRETARY	- 1	5.0	:: 1			-0	439.
TOTAL	52	928.6	.0	2.3	0,511.0	-0	9,442.
HEALTH EQUIATION AND WELFARE PUBLIC HEALTH SERVICE	**	3,251.9	7.0	70.1	1,700.0		5,029.
INTERIOR							
SONNEYTLLE POWER ADMIN	249	-0	-0	-0	8,598.2	:8	36,645.
ALASKA RAIL ROAD	1 3	.0	:0	-0	68.1	.0	68.
GEOLOGICAL SURVEY		45,004.2		.0	4,613,107.1	11,112.0	4,669,226.
INDIAN AFFAIRS, BUR OF LAND MANAGEMENT, BUR OF HENCS BUREAU OF MATIDNAL PARK SERVICE	151	5.2	23,000,000.0	.0	466,424,621.2	.0	489,424,626.
MENES BUREAU OF	24	365.6	17.9	9,715,570.8	25,228.6	.0	25,612.
MATIONAL PARK SERVICE	193	2,333,332.9	19.131.3	67,467.0	9, 102, 706.4	.0	9,190,584.
RECLAMATION, BUREAU OF SALINE WATER, OFFICE OF SOUTHWESTERN POWER ADM	100	.0	.0	.0	77.7	.0	17.
SOUTHWESTERN POWER ADM		.0			136.0	0	136.
COMM FISHERIES, BUR OF	1,306	3,088,470,0	23.020.357.6	9,807,778.6	26,543,769.6 517,050,292.1	11,436.5	27,259,789, 552,978,734.
austice						-0	105
PRISONS, BUREAU OF	29 26	21.068.4 21.092.3	.0	521.0	4,405.9	.0	25.995.
TOTAL	552_	21,092.5	.0	571.6		.5	
POST OFFICE	3.023	1,232,0	76.3	190.9	175.3	.0	1,474.
STATE INTER WATER COMM US MEX		5,260.7	.0	-0	69,122.6		74,383.
TREASURY							
CUSTOMS, BUREAU OF	19	7.6	.0	-0	25.4	3.7	34.
MINT. BUREAU OF COAST GUARD	1,271	82.3	******	689.2	10.783.0		
COAST GUARD TOTAL	1:265	10,633.5	50,655.9	484.2	10,808.8	142.6	73,023
GENERAL SERVICES ADMINISTRA	712	4.731.9	132, 4	252.4	7,400.0	40.5	12,645.
HOUSING AND HOME FINANCE AG			1				
OFFICE OF THE ADMINISTA	٠.			.0	28-1	.0	20.
PUBLIC HOUSING ADMINIS		-0	.0		258.0	:8	250
TOTAL	13	.0	0.	0	280.1		
VETERANS ASMINISTRATION	184	21.710.6	1,277,5	1,703.5	1,953.0	.9	24.471
OTHER CIVIL AGENCIES				479.9			2,104,324
ATOMIC ENERGY COMMISSION CENTRAL INTELLIGENCE AGENCY	34	12,294.3	98.9 138.2	677.0	585.9	1 .0	
FEDERAL AVIATION AGENCY	247	714-1	10,900.1		100.688.3	.0	112,302
FEDERAL COMMUNICAT COMM	17	443.0	5.3	-0	2.011.2		2.659
MATE AFRO AND SPACE ADM	3	872.4	2.654.3	:0	21,517.1	1 :8	22,389
NATIONAL SCIENCE FOUNDA SAINT LAMRENCE SEAMAY	i	.0	.0	1 .0	3.269.0	.0	3,269
TENN VALLEY AUTHORITY SMITHSONIAN INSTITUTION	114	2,993.5		.0	695,029,1	.0	696,022
SMITHSONIAN INSTITUTION U.S. INFORMATION AGENCY	1 :	21.0	.0	::		.0	8,197
TOTAL OTHER AGENCIES	438	17,538.5	13,796.8	679.9		.0	
				10 222 154 6	706,149,550.9	11,629,5	242,740,078
TOTAL CIVIL AGENCIES	7,533	3,269,043,8	23,086,699,9	10,723,154,8	100/101/13074	11,00%	- Anglandore
DEFENSE MILITARY FUNCTIONS	l		1			l	1
ARMY	1,147	1.767.371.4	872,770.6	1,401,954.9	5,816,645.9	-0	9.050.762
AIR FORCE	1.223	425.913.0	158,008.4	201,522.4	8,222,452.0	.0	9,007,896
MAYY	473	444,609.2	57,540.4	662,569.1			
TOTAL HILITARY	2,843	2,637,893.6	1,008,319,4	2,266,046.6	16,344,405.2		22,334,444
CEVIL FUNCTIONS							3,459,371
CORPS OF ENGINEERS	85a.	1245245	654.7	191.5		ASSESSMENT OF THE OWNER, THE OWNE	-
	3.699	2,453,537.2	1.088.974.1	2,240,238.5	21,986,286.6	.0	27,993,034
TOTAL DEFENSE	-	11477177111					

State of Arizona Senate Thirty-fourth Legislature Second Regular Session 1980 Senate Bill 1012

State of Arizona Senate Thirty-fourth Legislature Second Regular Session

12 13

14

15 16

17

18

20

CHAPTER 38

SENATE BILL 1012

AN ACT

RELATING TO PUBLIC LANDS; PROVIDING FOR STATE CONTROL OF CERTAIN LANDS WITHIN STATE BOUNDARIES: PRESCRIBING DEFINITIONS: PRESCRIBING PUBLIC POLICY FOR USE OF PUBLIC LANDS; PRESCRIBING POWERS AND DUTIES OF STATE LAND DEPARTMENT AND STATE LAND COMMISSIONER; ESTABLISHING A PUBLIC LANDS BOARD OF REVIEW AND PRESCRIBING MEMBERS AND POWERS AND DUTIES; PROVIDING FOR APPEAL OF COMMISSIONER'S DECISIONS ON PUBLIC LANDS; PROVIDING FOR DISPOSAL OF PUBLIC LANDS; PROVIDING FOR TAXATION OF CERTAIN PUBLIC LANDS; PRESCRIBING POWERS AND DUTIES OF ATTORNEY GENERAL; PROVIDING FOR REIMBURSEMENT BY THIS STATE OF CERTAIN FEDERAL PAYMENTS TO COUNTIES IF STATE ACTION REDUCES THE FEDERAL PAYMENTS; PRESCRIBING PROCEDURES AND EFFECTIVE DATE FOR STATE REIMBURSEMENT TO COUNTIES; AMENDING TITLE 37, ARIZONA REVISED STATUTES, BY ADDING CHAPTER 5, AND MAKING AN APPROPRIATION.

Be it enacted by the Legislature of the State of Arizona: Section 1. Legislative intent
The legislature finds that:

1. On February 14, 1912, Arizona was admitted to statehood on the condition that it forever disclaim all right and title to unappropriated public land within its boundaries.

2. The State of Arizona has strong moral, historical, economic and legal claims upon the public land retained by the federal government within

3. The fact that Arizona and other states, especially western states and others admitted to statehood in recent times, were forced to renounce any claim to the unappropriated lands within their boundaries violates the "equal footing" doctrine because Arizona and the other states were denied admission to the Union on an equal footing with the original

4. The doctrine of admission to statehood on an equal footing with the other states is based on the very character and purpose of the Union of the states as established by the Constitution of the United States and is supported by very early case law precedent and other governmental actions.

19 5. The exercise by this state of control over the public lands within its boundaries would greatly benefit the public because the tax

13 14

15

25

31 32

33

45

47

burden on state residents could be lessened. State administration of the public lands would result in a more coordinated and fair management of public lands. The availability of additional land is absolutely essential to accommodate the rapidly growing population of this state and would enhance the lifestyle of all state residents. 6. The states of this Union and their citizens are at least as wellequipped as the federal government to make the often difficult policy decisions that are necessary with respect to the appropriate uses to which the lands within the states should be put. Sec. 2. Title 37, Arizona Revised Statutes, is amended by adding chapter 5, to read: CHAPTER 5 STATE CLAIMS TO PUBLIC LANDS ARTICLE 1. GENERAL PROVISIONS IN THIS CHAPTER, UNLESS THE CONTEXT OTHERWISE REQUIRES: 1. "BOARD" MEANS THE PUBLIC LANDS BOARD OF REVIEW. 2. "PUBLIC LANDS" MEANS ALL LANDS WITHIN THE EXTERIOR BOUNDARIES OF THIS STATE EXCEPT LANDS: (a) TO WHICH TITLE IS HELD BY ANY NATURAL PERSON, CORPORATION, COMPANY, PARTNERSHIP, FIRM, ASSOCIATION, SOCIETY OR ANY OTHER ENTITY. (b) WHICH ARE OWNED OR HELD IN TRUST BY THIS STATE OR ANY POLITICAL SUBDIVISION OF THIS STATE, INCLUDING LEASED SCHOOL OR UNIVERSITY LAND. (c) LANDS WHICH ARE LOCATED WITHIN AND MEET THE STANDARDS AND PURPOSES OF CONGRESSIONALLY AUTHORIZED NATIONAL PARKS, MONUMENTS, NATIONAL FORESTS AND WILDLIFE REFUGES AND SUCH OTHER LANDS ACQUIRED BY PURCHASE, EXCHANGE, GIFT OR EMINENT DOMAIN CONSENTED TO BY THE LEGISLATURE. (d) WHICH ARE CONTROLLED BY THE UNITED STATES DEPARTMENT OF DEFENSE, DEPARTMENT OF ENERGY OR BUREAU OF RECLAMATION AND WHICH WERE ACQUIRED BY CONSENT OF THE LEGISLATURE AND WHICH MEET THE STANDARDS AND PURPOSES FOR WHICH CONTROL WAS AUTHORIZED. (e) WHICH ARE HELD IN TRUST FOR INDIAN PURPOSES OR WHICH ARE INDIAN RESERVATIONS. 37-902. Public lands; public policy; state land department A. THE DEPARTMENT SHALL HOLD THE PUBLIC LANDS OF THIS STATE IN TRUST FOR THE BENEFIT OF THE PEOPLE OF THIS STATE AND SHALL MANAGE THEM IN AN ORDERLY AND BENEFICIAL MANNER CONSISTENT WITH THE PUBLIC POLICY DECLARED B. THE DEPARTMENT SHALL ADMINISTER THE PUBLIC LANDS OF THIS STATE IN SUCH A MANNER AS TO CONSERVE AND PRESERVE NATURAL RESOURCES, WILDLIFE HABITAT, WILDERNESS AREAS AND HISTORICAL SITES AND ARTIFACTS AND TO PERMIT THE DEVELOPMENT OF COMPATIBLE PUBLIC USES FOR RECREATION, AGRICULTURE, RANCHING, MINING AND TIMBER PRODUCTION AND THE DEVELOPMENT, PRODUCTION AND TRANSMISSION OF ENERGY AND OTHER PUBLIC UTILITY SERVICES UNDER PRINCIPLES OF MULTIPLE USE WHICH PROVIDE THE GREATEST BENEFIT TO THE PEOPLE OF THIS C. SUBJECT TO EXISTING RIGHTS, ALL PUBLIC LAND IN THIS STATE AND ALL

OF THIS STATE AND SUBJECT TO ITS JURISDICTION AND CONTROL.

S.B. 1012

24 25

28 29

30

31

32 33

34

35

36 37

D. ANY PUBLIC LANDS WITHIN THIS STATE ADMINISTERED BY THE UNITED STATES UNDER TREATIES OR INTERSTATE COMPACTS SHALL CONTINUE TO BE ADMINISTERED BY THIS STATE IN CONFORMANCE WITH THE TREATIES OR COMPACTS. E. UNTIL EQUIVALENT MEASURES ARE ENACTED BY THIS STATE, THE RIGHTS AND PRIVILEGES OF THE PEOPLE OF THIS STATE UNDER THE NATIONAL FOREST RESERVE TRANSFER ACT, 16 U.S.C. SEC. 471 ET SEQ., THE GENERAL MINING LAWS, 30 U.S.C. SEC. 21 ET SEQ., THE TAYLOR GRAZING ACT, 43 U.S.C. SEC. 315 ET SEQ., THE DESERT LAND ACT, 43 U.S.C. SEC. 321 ET SEQ., THE CAREY ACT, 43 U.S.C. SEC. 321 ET SEQ., THE CAREY ACT, 43 U.S.C. SEC. 641 ET SEQ., THE PUBLIC RANGELANDS IMPROVEMENT ACT, 43 U.S.C. SEC. 1901 ET SEQ. AND ALL RIGHTS-OF-WAY AND EASEMENTS FOR PUBLIC UTILITIES ARE PRESERVED UNDER THE ADMINISTRATION OF THIS STATE. 37-903. State land commissioner; powers; duties A. THE COMMISSIONER MAY: 1. WITH THE APPROVAL OF THE BOARD, PROMULGATE RULES AND REGULATIONS DEEMED NECESSARY TO MANAGE THE PUBLIC LANDS IN AN ORDERLY AND BENEFICIAL MANNER ACCORDING TO THIS CHAPTER. 2. CONTRACT FOR OR EMPLOY PROFESSIONAL AND CLERICAL PERSONNEL DEEMED NECESSARY TO CARRY OUT HIS FUNCTIONS UNDER THIS CHAPTER. ANY CONTRACT FOR PROFESSIONAL SERVICES MUST BE APPROVED AND ANY MONEY NECESSARY TO COMPENSATE THOSE PERSONS MUST BE APPROVED FOR EXPENDITURE BY THE JOINT LEGISLATIVE BUDGET COMMITTEE. 3. CONVEY, LEASE OR PERMIT THE USE OF PUBLIC LANDS TO THE SAME EXTENT OR IN THE SAME MANNER AS THE PUBLIC LANDS ARE CONVEYED, LEASED, LICENSED OR PERMITTED TO BE USED BY THE FEDERAL GOVERNMENT OR ANY OF ITS B. THE COMMISSIONER SHALL DEPOSIT ALL FEES, RENTS, ROYALTIES OR OTHER MONIES PAID TO THIS STATE FOR PURPOSES OF PUBLIC LANDS, EXCEPT FOR STATE TRUST LANDS, WITH THE STATE TREASURER FOR CREDIT TO THE GENERAL FUND. 37-904. Public lands board of review; members; powers and duties; administrative staff and offices; service of process

A. THERE IS ESTABLISHED A PUBLIC LANDS BOARD OF REVIEW CONSISTING OF THE FOLLOWING MEMBERS: STATE LAND COMMISSIONER. 2. DIRECTOR OF THE DEPARTMENT OF HEALTH SERVICES DIVISION OF AIR AND WATER QUALITY. 3. DIRECTOR OF THE DEPARTMENT OF MINERAL RESOURCES.

9. AS PROVIDED IN SUBSECTION F, THE CHAIRMAN OF THE BOARD OF

10. ONE COUNTY SUPERVISOR, APPOINTED BY THE GOVERNOR TO SERVE AT THE

4. DIRECTOR OF THE ARIZONA STATE PARKS BOARD.
5. DIRECTOR OF THE DEPARTMENT OF TRANSPORTATION.

7. CHAIRMAN OF THE ARIZONA WATER COMMISSION. 8. DIRECTOR OF THE ARIZONA GAME AND FISH DEPARTMENT.

SUPERVISORS OF A COUNTY IN WHICH PUBLIC LANDS ARE LOCATED.

DEPUTY STATE FORESTER.

PLEASURE OF THE GOVERNOR.

State of Arizona Senate Thirty-fourth Legislature Second Regular Session 1980

13 14

15

CHAPTER 38

SENATE BILL 1012

AN ACT

RELATING TO PUBLIC LANDS; PROVIDING FOR STATE CONTROL OF CERTAIN LANDS WITHIN STATE BOUNDARIES; PRESCRIBING DEFINITIONS; PRESCRIBING PUBLIC POLICY FOR USE OF PUBLIC LANDS; PRESCRIBING POWERS AND DUTIES OF STATE LAND DEPARTMENT AND STATE LAND COMMISSIONER; ESTABLISHING A PUBLIC LANDS BOARD OF REVIEW AND PRESCRIBING MEMBERS AND POWERS AND DUTIES; PROVIDING FOR APPEAL OF COMMISSIONER; S DECISIONS ON PUBLIC LANDS; PROVIDING FOR DISPOSAL OF PUBLIC LANDS; PROVIDING FOR TAXATION OF CERTAIN PUBLIC LANDS; PRESCRIBING POWERS AND DUTIES OF ATTORNEY GENERAL; PROVIDING FOR REIMBURSEMENT BY THIS STATE OF CERTAIN FEDERAL PAYMENTS; PROSCEDURES AND EFFECTIVE DATE FOR STATE REIMBURSEMENT TO COUNTIES; AMENDING THE STATE ACTION REDUCES THE FEDERAL PAYMENTS; PRESCRIBING PROCEDURES AND EFFECTIVE DATE FOR STATE REIMBURSEMENT TO COUNTIES; AMENDING TITLE 37, ARIZONA REVISED STATUTES, BY ADDING CHAPTER 5, AND MAKING AN APPROPRIATION.

Be it enacted by the Legislature of the State of Arizona: Section 1. Legislative intent

The legislature finds that:

1. On February 14, 1912, Arizona was admitted to statehood on the condition that it forever disclaim all right and title to unappropriated

public land within its boundaries.
2. The State of Arizona has strong moral, historical, economic and legal claims upon the public land retained by the federal government within

3. The fact that Arizona and other states, especially western states and others admitted to statehood in recent times, were forced to renounce any claim to the unappropriated lands within their boundaries violates the "equal footing" doctrine because Arizona and the other states were denied admission to the Union on an equal footing with the original

4. The doctrine of admission to statehood on an equal footing with the other states is based on the very character and purpose of the Union of the states as established by the Constitution of the United States and is supported by very early case law precedent and other governmental actions.

The exercise by this state of control over the public lands within its boundaries would greatly benefit the public because the tax

S.B. 1012

14

15

24

25

33

35

37

42

43

45 46

47

48

A. AFTER JANUARY 1, 1980 NO SALE, CONVEYANCE OR OTHER DISPOSAL OF PUBLIC LANDS MAY BE AUTHORIZED BY THE COMMISSIONER UNLESS SPECIFICALLY AUTHORIZED BY LAW BY THE LEGISLATURE.

B. EXCEPT AS AUTHORIZED BY THIS CHAPTER OR BY THE COMMISSIONER PURSUANT TO LAW, ANY SALE, LEASE, EXCHANGE, ENCUMBRANCE OR OTHER DISPOSAL OF ANY PARCEL OF OR INTEREST IN THE PUBLIC LANDS IS VOID.

C. ANY PERSON WHO INTENDS TO PERFORM OR CARRY OUT ANY ACT WITH RESPECT TO THE USE, MANAGEMENT OR DISPOSAL OF ANY PUBLIC LANDS UNDER ANY STATUTE, ORDINANCE, REGULATION, CUSTOM OR USAGE OF THE UNITED STATES OR OTHERWISE SHALL OBTAIN WRITTEN AUTHORIZATION FROM THE COMMISSIONER SHALL OBTAIN WRITTEN AUTHORIZATION FROM THE COMMISSIONER SHALL GIVE THE WRITTEN AUTHORIZATION ONLY AS PERMITTED UNDER THIS CHAPTER.

D. ANY PERSON WHO DOES NOT OBTAIN WRITTEN AUTHORIZATION AS REQUIRED UNDER SUSSECTION C MAY BE ENJOINED IN AN ACTION BROUGHT BY THE ATTORNEY

GENERAL FROM PERFORMING OR CONTINUING TO CARRY OUT ANY ACT RESPECTING THE USE, MANAGEMENT OR DISPOSAL OF ANY PUBLIC LANDS.

E. ANY PERSON WHO RECEIVES ANY MONEY OR OTHER CONSIDERATION FOR ANY PURPORTED SALE OR OTHER DISPOSITION OF ANY PUBLIC LANDS WHICH WAS MADE IN VIOLATION OF THIS CHAPTER IS LIABLE TO THIS STATE FOR THAT MONEY OR THE VALUE OF ANY OTHER CONSIDERATION. THE MONEY OR VALUE OF ANY OTHER CONSIDERATION MAY BE RECOVERED FOR THIS STATE IN AN ACTION BROUGHT BY THE

ATTORNEY GENERAL.

37-907. Federal lands acquired without legislative consent; placement on tax rolls

ALL FEDERAL LANDS ACQUIRED BEFORE THE EFFECTIVE DATE OF THIS SECTION WITHOUT CONSENT OF THE LEGISLATURE THROUGH GIFT, PURCHASE, EXCHANGE OR EMINENT DOMAIN SHALL BE PLACED ON THE GENERAL TAX ROLLS OF THE COUNTIES OF THIS STATE IN THE NAME OF THE GRANTOR OF THE RESPECTIVE TRANSACTIONS. SUCH PROPERTY IS SUBJECT TO TAXATION IN THE SAME MANNER AS LIKE PROPERTY FROM AND AFTER JANUARY 1, 1981 UNLESS PRIOR TO JANUARY 1, 1981 THE LEGISLATURE SPECIFICALLY APPROVES AND CONSENTS TO FEDERAL OWNERSHIP OF THE LANDS.

37-908. Powers and duties of attorney general THE ATTORNEY GENERAL MAY INITIATE OR DEFEND AN ACTION COMMENCED IN ANY COURT TO CARRY OUT OR ENFORCE THIS CHAPTER OR SEEK ANY APPROPRIATE JUDICIAL RELIEF TO PROTECT THE INTERESTS OF THIS STATE. ENFORCEMENT OF

THIS CHAPTER RESTS EXCLUSIVELY WITH THE ATTORNEY GENERAL.

37-909. State payments to counties

A. A COUNTY RECEIVING PAYMENTS FROM THE FEDERAL GOVERNMENT OR ANY FEDERAL AGENCY UNDER 31 UNITED STATES CODE SECTION 1601 ET SEQ., WHOSE PAYMENTS ARE REDUCED DUE TO ACTION TAKEN BY THIS STATE UNDER THIS ARTICLE SHALL BE REIMBURSED BY THE STATE TREASURER FROM THE STATE GENERAL FUND IN THE TOTAL AMOUNT OF THE REDUCED REVENUES.

B. PRIOR TO RECEIVING ANY AMOUNT FROM THE STATE TREASURER, THE BOARD OF SUPERVISORS OF AN AFFECTED COUNTY SHALL SUBMIT TO THE STATE TREASURER, ON A FORM PROVIDED BY THE STATE TREASURER, THE FOLLOWING INFORMATION:

1. THE ACREAGE AND LOCATION OF THE LAND INVOLVED.

2. THE TOTAL AMOUNT OF REVENUE RECEIVED FROM THE FEDERAL GOVERNMENT UNDER 31 UNITED STATES CODE SECTION 1601 ET SEQ., FOR THE PRIOR FISCAL YEAR.

22 25

THE TOTAL AMOUNT OF REVENUE RECEIVED FROM THE FEDERAL GOVERNMENT UNDER 31 UNITED STATES CODE SECTION 1601 ET SEQ., FOR THE CURRENT FISCAL

4. THE TOTAL AMOUNT OF REVENUE LOST BY THE COUNTY DURING THE CURRENT FISCAL YEAR DUE TO ACTION TAKEN UNDER THIS ARTICLE. C. THE STATE TREASURER, AFTER VERIFYING THE INFORMATION SUBMITTED.

SHALL DRAW A WARRANT ON THE STATE GENERAL FUND AND SEND THE WARRANT TO THE COUNTY WHICH SUBMITTED THE INFORMATION UNDER SUBSECTION B.

D. A COUNTY SHALL NOT RECEIVE AN AMOUNT FROM THE STATE TREASURER THAT, WHEN COMBINED WITH THE AMOUNT RECEIVED FROM THE FEDERAL GOVERNMENT, EXCEEDS THE TOTAL AMOUNT THE COUNTY WOULD HAVE BEEN ELIGIBLE FOR UNDER 31 UNITED STATES CODE SECTION 1601 ET SEQ., DURING THE SAME PERIOD OF TIME.

Sec. 3. Appropriation; lapsing
A. There is appropriated to the department of law from the general fund the sum of sixty thousand dollars for purposes of implementing sections 37-908 and 37-906, subsection D, Arizona Revised Statutes, as added by this act.

B. The appropriation made in this section is exempt from section 35-190, Arizona Revised Statutes, relating to lapsing of appropriations.

Sec. 4. Intent regarding termination

Notwithstanding the provisions of this act, the legislature intends that if the provisions of title 41, chapter 20, Arizona Revised Statutes, operate to terminate an agency, any provisions regarding powers, duties, functions or personnel added or amended by this act terminate on the date of termination of the particular agency.

Sec. 5. Conditional enactment Arizona Revised Statutes section 37-909, as added by section 2 of this act becomes effective only after a final judicial adjudication determines that this act is constitutional.

Vetoed by the Governor - April 12, 1980

Passed the House and Senate overriding the Governor's veto by the following vote:

Passed the Senate - April 14, 1980: 21 Ayes, 8 Nays, 1 Not Voting

Passed the House - April 15, 1980: 46 Ayes, 8 Nays, 6 Not Voting

Passed the Senate March 31 , 1980	Passed the House april 1, 1980
by the following vote: 20 Ayes,	by the following vote: 47 Ayes
O Nays, O Not Voting.	
Las linket	Frank XOlle Speaker of the House
Gresident of the Senate	speaker of the house
Shirley S. Wheaton	L. Jane Richards Chief Clerk of the House
EXECUTIVE DEPARTMENT OFFICE OF THE GO	
This Bill was received by the Governor	Vote 1 30
this and day of Opril, 1980	APPROVED THIS DAY OF
at 11'.50 c'clock A.M.	ame , 180
	at /2 o'clock P M.
Secretary to the Governor	For Endland Governor of Arizona
\	
EXECUTIVE DEPARTMENT OFFICE OF SECRETARY	
This Bill was received by	the Secretary of
State this day	of,
19, at o'clock	M.
~	
8	
Sec	retary of State

Passed the Senate Opril 14, 1980	Passed the House april 15, 1980
OVERRIDING THE GOVERNOR'S VETO	OVERRIDING THE GOVERNOR'S VETO
by the following vote: Ayes,	by the following vote:
Not Voting.	8 Nays, 6 Not Votin
Les Conhet	Frank Kelley Speaker/of the Hous
President of the Senate	Speaker/of the Hous
Shirley L. When ton	L. Jane Richards Chief Clerk of the Hou

This Bill was received by the Secretary of