



# Advancing Equity and Excellence in District 15 Through Rezoning and Admissions

Office of District Planning

June 20, 2019

### **Agenda**

- 1. Presentation
  - Purpose and Goals
  - Process and Timeline
  - Potential Approaches
- 2. Question and Answer
- 3. Break-Out Discussions
- 4. Closing



### **Purpose and Goals**



#### Goals

The following goals reflect community feedback received to date:

- 1. Plan for the new addition opening at P.S. 32 in September 2020
- 2. Reduce overcrowding and waitlists at affected schools
- 3. Address demographic disparities across schools, specifically Students in Temporary Housing (STH), Multilingual Learners (MLLs), and students who are income-eligible for Free and Reduced-Price Lunch (FRL)



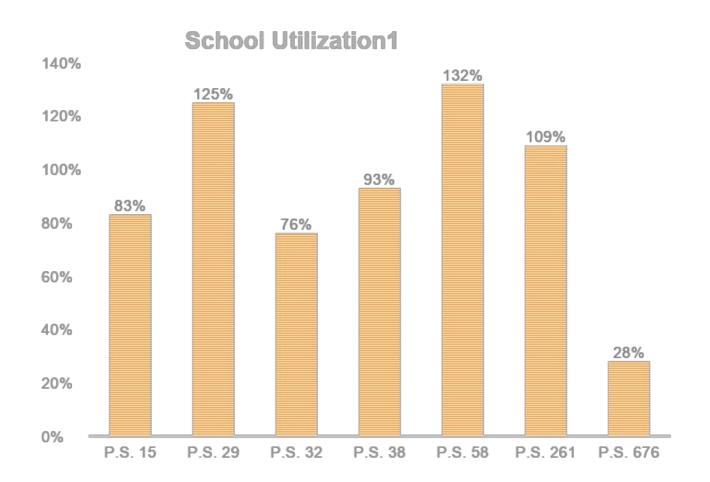
### Goal: Plan for the new addition opening at P.S. 32



- 436 new seats
- Designed early childhood and special education classrooms
- New cafeteria and library
- Rooftop playground



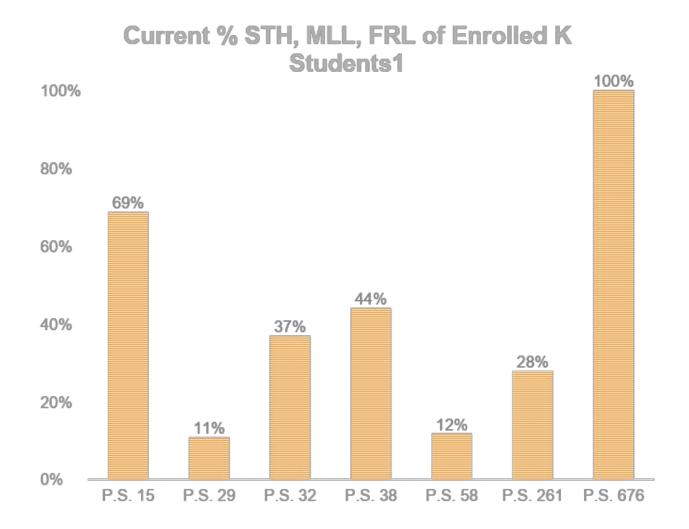
#### Goal: Reduce overcrowding and waitlists at affected schools



(1) Current school (org) utilization based on 2018-19 Audited Register and 2017-18 Blue Book Capacity.



#### Goal: Address demographic disparities across schools







### **Process and Timeline**



### **Rezoning Process and Timeline**

(1) Need is Identified

(2) Community **Empowerment** 

(3) Data
Analysis and
Scenarios

(4) Proposal Presentations

(5) CEC Votes

- The need to rezone can be raised by the DOE, the CEC, schools, or the broader community.
- Conversations with the CEC, school principals and communities, elected officials, and other stakeholders.
- Community conversations continue throughout the rezoning process.
- Feedback informs new zone lines.

- DOE analyzes enrollment trends, demographics, school capacity, student residential and housing stock data.
- A proposal for zone line changes is presented publicly to the CEC by the Office of District Planning and the Superintendent.
- There are opportunities for public feedback and Q&A.

• CEC votes within 45 days after a proposal is submitted.

**Winter 2019** 

Spring/Summer 2019

Spring/Summer 2019

Fall 2019

Fall 2019



### **Community Empowerment**

- We have received feedback to date through several avenues, including:
  - Multiple public CEC meetings
  - Planning discussions with principals, SLT representatives, CEC members, elected officials, families and community members at-large
  - Public feedback by email
- In an effort to ensure robust representation and participation by all stakeholders, outreach was conducted to local pre-schools (including day cares and private pre-schools), community organizations and businesses, and elected officials in addition to the impacted school communities and CEC contact list



### **Potential Approaches**



### **Potential Approaches**

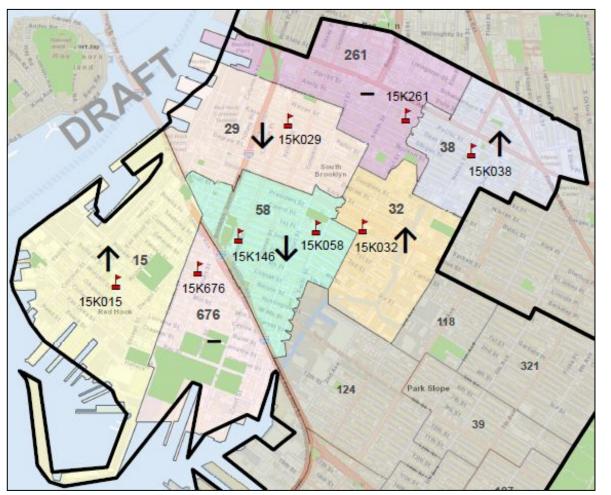
- The DOE is currently presenting two potential approaches for community input
- Both approaches include changes to zone lines and admissions priorities for STH, MLLs, and students income-eligible for FRL
- The following schools are included in the plans currently under consideration:
  - P.S. 15
  - P.S. 29
  - P.S. 32
  - P.S. 38
  - P.S. 58
  - P.S. 261
  - P.S. 676

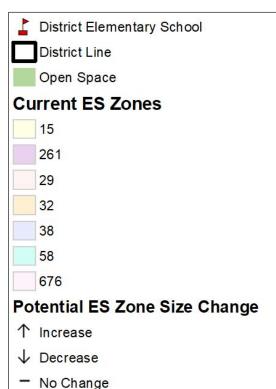


### **Approach 1: Individual Zones**

- Schools continue to have individual geographic zones
- At each school, approximately 25-35%<sup>1</sup> of seats would be prioritized for STH, MLLs and students income-eligible for FRL
- For some schools, zones would be drawn such that the school could accommodate out-of-zone STH, MLLs, and students income-eligible for FRL in addition to zoned students

### **Approach 1: Impact to Current Elementary School Zone Sizes**







### **Approach 1: Impact on K Zone Size**

School Name	Current K Zone Size <sup>1</sup>	Estimated Target K Zone Size	Change
P.S. 15	69	105-115	Increase
P.S. 29	153	90-100	Decrease
P.S. 32	59	135-145	Increase
P.S. 38	88	105-115	Increase
P.S. 58	193	100-110	Decrease
P.S. 261	122	120-130	No Change
P.S. 676	70	65-75	No Change

<sup>(1)</sup> Current zone size represents the number of kindergarten students zoned to a school, and is based on 2018-2019 Audited Register.

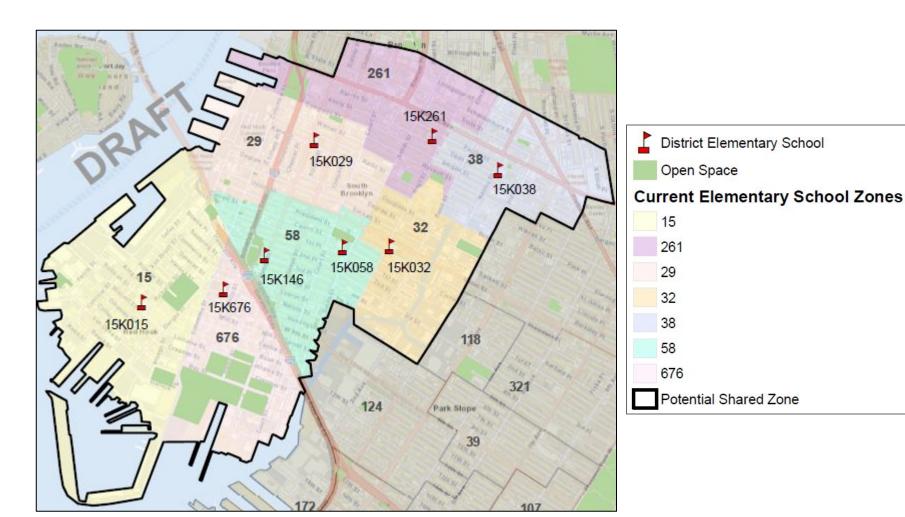


### **Approach 2: Shared Zone**

- Current zone lines between the impacted schools would be removed and a shared zone would be created across the seven schools in the area
- Schools would admit students through a choice admissions process that would include a priority for STH, MLLs and students income-eligible for FRL for approximately 25-35% of available seats at each school
- Students residing in the shared zone would have a zoned entitlement to a seat at one of the seven schools, but not at any one individual school within the zone



### **Approach 2: Potential Shared Zone**





### **Comparison of Approaches**

Approach 1

**Both** 

Approach 2

- Families have a zoned entitlement to one zoned school
- Some families have a new zoned school
- Increases access to more schools for STH/MLLs/students qualifying for FRL
- More certainty around access to specific zoned option

- Address demographic disparities by implementing admissions priorities
- Reduce overcrowding
- Plan for addition at P.S. 32
  - Standard rezoning policies apply

- Families have a zoned entitlement to a seat at one of the seven schools, not to a specific school
- Increases access to more schools for all students in impacted zones
- Less certainty for families



### **Next Steps**

- The DOE will convene additional community discussions and provide further opportunities for feedback during the summer
- The DOE will aim to present an initial draft proposal in early fall of 2019



#### For Feedback and More Information

Community Education Council 15

CEC15@schools.nyc.gov

Anita Skop,
District 15
Community
Superintendent

• askop@schools.nyc.gov

Office of District Planning

- BrooklynZoning@schools.nyc.gov
- https://www.schools.nyc.gov/about-us/scho ol-planning/district-planning



### **Questions?**



### **Break-Out Discussions**



#### **Break-Out Discussions**

- Small group discussions will take place in the gym
- Each table will have 1-2 facilitators from the CEC and/or DOE who will lead a discussion
- Following the discussions, facilitators will briefly share out key points from their conversations to the larger group
- Comment forms are available at each table to submit any additional feedback



### Closing



### **Appendix A: Current Kindergarten Enrollment**

DBN	School Name	Current K Enrollment <sup>1</sup>
15K015	P.S. 15	67
15K029	P.S. 29	147
15K032	P.S. 32	65
15K038	P.S. 38	84
15K058	P.S. 58	177
15K261	P.S. 261	143
15K676	Red Hook Neighborhood School	14

<sup>(1)</sup> Current enrollment based 2018-2019 Audited Register.



### **Appendix B:** 2018-2019 Elementary School Section Counts

School Name	PK	K <sup>1</sup>	Grades 1-5 <sup>1</sup>	Self-Contained
P.S. 15	5	3	12	6
P.S. 29	2	6	28	0
P.S. 32	2	5	21	0
P.S. 38	6	4	17	4
P.S. 58	3	7	29	1
P.S. 261	2	6	25	1
Red Hook Neighborhood School	1	1	5	1

(1) Includes GE/ICT only.



### **Appendix C:** 2018-2019 Average Class Sizes

School Name	PK	K <sup>1</sup>	Grades 1-5 <sup>1</sup>	Self-Containe d
P.S. 15	16	20	23	11
P.S. 29	19	25	27	N/A
P.S. 32	17	22	26	N/A
P.S. 38	16	21	23	9
P.S. 58	18	25	27	10
P.S. 261	18	24	25	6
Red Hook Neighborhood School	10	14	18	8

(1) Includes GE/ICT only.



### Appendix D: Kindergarten Zone Demand

School Name	Current Zone Retention <sup>1</sup>	Current Zone Enrollment <sup>2</sup>
P.S. 15	63%	58%
P.S. 29	83%	94%
P.S. 32	45%	45%
P.S. 38	33%	34%
P.S. 58	88%	95%
P.S. 261	67%	53%
Red Hook Neighborhood School	17%	60%

<sup>(2)</sup> Current zone enrollment based on a three-year 2016-2018 average.



<sup>(1)</sup> Current zone retention based on a three-year 2016-2018 average.

## Appendix E: Kindergarten Zone and School Demographics - Multilingual Learners (MLLs)

School Name	Current % (School) <sup>1</sup>	Current % (Zone)¹
P.S. 15	4%	6%
P.S. 29	1%	2%
P.S. 32	9%	5%
P.S. 38	6%	5%
P.S. 58	2%	5%
P.S. 261	3%	5%
Red Hook Neighborhood School	14%	8%

<sup>(2)</sup> Current zone % MLLs based on a three-year 2016-2018 average.



<sup>(1)</sup> Current school % MLLs based on 2018-2019.

### **Appendix F: Kindergarten (School) Demographics - Current Ethnicity**<sup>1</sup>

School Name	Asian	Black	Hispanic	White	Other
P.S. 15	1%	31%	43%	21%	3%
P.S. 29	6%	2%	11%	72%	9%
P.S. 32	17%	17%	18%	42%	6%
P.S. 38	11%	27%	24%	25%	13%
P.S. 58	4%	1%	10%	75%	10%
P.S. 261	6%	11%	16%	60%	7%
Red Hook Neighborhood School	-	57%	43%	-	-

<sup>(1)</sup> Current Kindergarten (school) ethnicity based on 2018-2019.



### **Appendix G: Kindergarten (Zone) Demographics - Current Ethnicity**<sup>1</sup>

School Name	Asian	Black	Hispanic	White	Other
P.S. 15	3%	36%	35%	21%	6%
P.S. 29	3%	2%	10%	75%	9%
P.S. 32	8%	23%	25%	40%	4%
P.S. 38	9%	29%	25%	30%	7%
P.S. 58	4%	2%	11%	72%	11%
P.S. 261	10%	7%	16%	59%	9%
Red Hook Neighborhood School	1%	45%	49%	2%	3%

<sup>(1)</sup> Current ethnicity (zone) based on a three-year 2016-2018 average.



## Appendix H: Kindergarten Zone and School Demographics - Students in Temporary Housing (STH)

School Name	Current % (School) <sup>1</sup>	Current % (Zone) <sup>1</sup>
P.S. 15	6%	5%
P.S. 29	-	-
P.S. 32	6%	5%
P.S. 38	-	3%
P.S. 58	-	-
P.S. 261	3%	2%
Red Hook Neighborhood School	-	6%

<sup>(2)</sup> Current zone % STH based on a three-year 2016-2018 average.



<sup>(1)</sup> Current school % STH based on 2018-2019.

## Appendix I: Kindergarten Zone and School Demographics - Students with Disabilities

School Name	Current % (School) <sup>1</sup>	Current % (Zone) <sup>2</sup>
P.S. 15	27%	17%
P.S. 29	13%	9%
P.S. 32	22%	17%
P.S. 38	8%	13%
P.S. 58	6%	9%
P.S. 261	10%	11%
Red Hook Neighborhood School	36%	23%

<sup>(2)</sup> Zone current % students with disabilities based on a three-year 2016-2018 average.



<sup>(1)</sup> Current Kindergarten (school) % students with disabilities based on 2018-2019.

## Appendix J: Kindergarten Demographics - Income-Eligible for Free and Reduced-Priced Lunch (FRL)

School Name	Current % (School) <sup>1</sup>	Current % (Zone)²
P.S. 15	69%	71%
P.S. 29	10%	7%
P.S. 32	32%	49%
P.S. 38	42%	47%
P.S. 58	10%	9%
P.S. 261	28%	26%
Red Hook Neighborhood School	100%	87%

<sup>(1)</sup> Current Kindergarten (school) % FRL or HRA Eligible based on 2018-2019

<sup>(2)</sup> Current % FRL or HRA Eligible based on a three-year 2016-2018 average



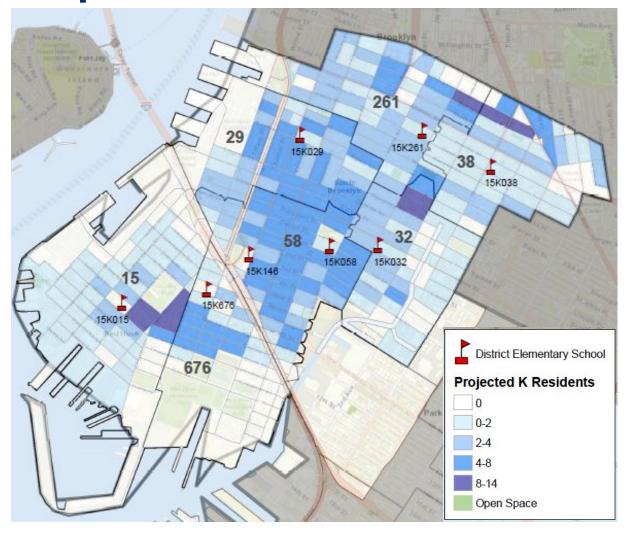
### Appendix K: Current Capacity & Utilization Rates

DBN	School Name	Current Total Enrollment <sup>1</sup>	Org Capacity <sup>2</sup>	Current Org Utilization <sup>3</sup>
15K015	P.S. 15	485	587	83%
15K029	P.S. 29	950	761	125%
15K032	P.S. 32	480	634	76%
15K038	P.S. 38	613	659	93%
15K058	P.S. 58	1,009	765 <sup>3</sup>	132%
15K261	P.S. 261	794	726	109%
15K676	Red Hook Neighborhood School	121	433	28%

- (1) Current total enrollment based on 2018-2019 Audited Register and includes Pre-Kindergarten.
- (2) Org Capacity based on 2017-2018 Blue Book.
- (3) Utilization based on 2018-2019 Audited Register and 2017-2018 Blue Book Capacity.
- (4) Does not include capacity of Building K751



### **Appendix L: Current ES Zone Lines – Density Map**





### **Appendix M: Transportation Eligibility**

General education transportation eligibility is based on a student's grade level and the walking distance between home and school. Based on a distance calculation, students eligible for full fare transportation may receive either stop to school transportation or a Student MetroCard.

For more information, visit: <a href="https://www.schools.nyc.gov/school-life/transportation">https://www.schools.nyc.gov/school-life/transportation</a>

Grade Level	Less than 0.5 mile	0.5 mile or more, but less than 1 mile	1 mile or more
K-2	Half-Fare Metrocard	School Bus or Full-Fare Metrocard	School Bus or Full-Fare Metrocard
3-5	Not Eligible	Half-Fare Metrocard	School Bus or Full-Fare Metrocard



### Appendix N1: Rezoning Policies and Impacts

#### When would a rezoning be implemented?

 Pending submission of rezoning proposal for approval by the CEC in 2019, proposed changes would take effect for the 2020-2021 academic year.

#### Which students would be impacted by a rezoning?

 Proposed changes would primarily impact incoming pre-kindergarten, kindergarten, or new students to the system in 2020-2021.

#### Sibling Grandfathering

 When applying to a school impacted by a rezoning, children entering pre-kindergarten and kindergarten who live where a zone is changing can retain their zoned sibling priority if they have a sibling attending that school.



### **Appendix N2: Developing Proposed Zone Lines**

#### Steps:

- 1. Determine the target kindergarten zone size for each school
- 2. Project future kindergarten residents
- 3. Draw new zone line scenarios



### Appendix N3: Developing Proposed Zone Lines

#### Factors we take into consideration

- New residential construction
- Geographic barriers
- Travel distance

#### We draw zone lines in a way that:

- Contains appropriate number of residents for a school's size, based on recent public school enrollment trends.
- Promotes diversity across schools.
- Keeps each school geographically within the zone boundaries.

