PUBLIC AUCTION

HAY & PASTURE LAND LEASES

Auction Date: May 16 (Tuesday), 2023

Auction Time: 1:00 CDT

Auction Location: Shippy Realty & Auction

on the Parking Lot at 439 E 2nd Street, Winner, SD

3 UNITS:

Greenwood Twp: Acres: 766.73 (+/-)

Description: Pastureland

Legal: W1/2E1/2 & W1/2 of 17-102N-77W

NE1/4SW1/4; E1/2NE1/4 & SE1/4 of 18-102N-77W

Jordan Twp: Acres: 830 (+/-)

Description: Hay land (including 222.5 Acres alfalfa mix)

Legal: NW1/4 of 4-99N-78W (78.92 acres) less buildings and non-farmland

SE1/4 of 4-99N-78W (159.45 acres) All of 9-99N-78W (590.7 acres)

Witten Twp: Acres: 95.68 (+/-)

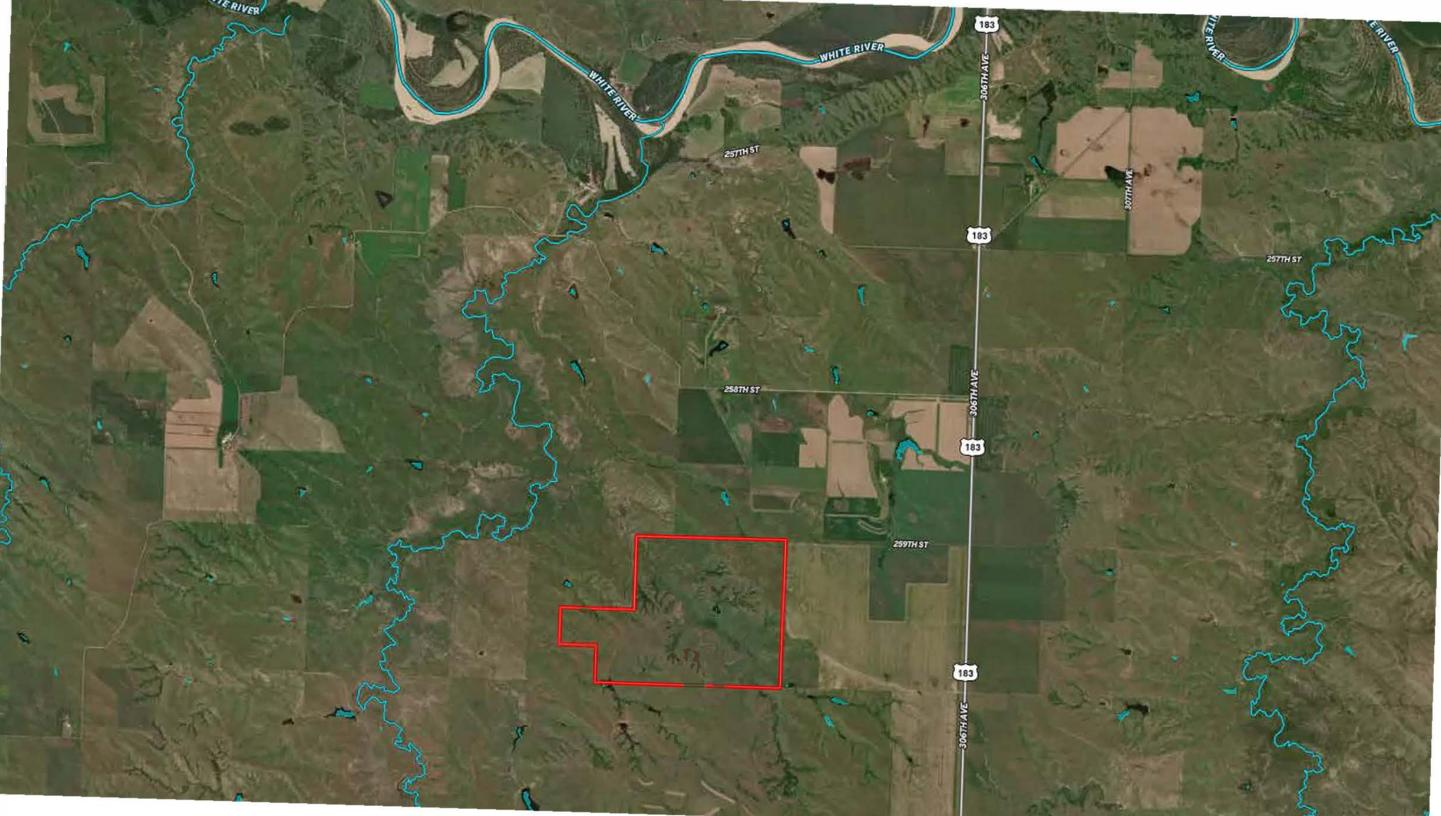
Description: Hay land

Legal: S1/2SE1/4; S1/2S1/2N1/2SE1/4 of 30-100N-78W

Lease runs May 16th, 2023 until December 31st, 2023
No ground to be broken (hayland & alfalfa)
Their are no hunting rights with any of these properties
All leases must be approved by the seller no later than 5:00PM, May 16th, 2023
Rent is due and payable no later than Tuesday, May 16th at 5:00PM
Lease contracts allow no subleasing


Gran Auction Service Shippy Realty & Auction Greenwood Twp.







Tripp County, South Dakota



Common Land Unit

Non-Cropland Tract Boundary

Wetland Determination Identifiers

Restricted Use

Limited Restrictions

Exempt from Conservation Compliance Provisions

PLSS

Unless otherwise noted, crops listed below are: Non-irrigated Intended for Grain Corn = Yellow Soybeans = Common Wheat - HRS or HRW Sunflowers = Oil or Non

Producer initial

2023 Program Year

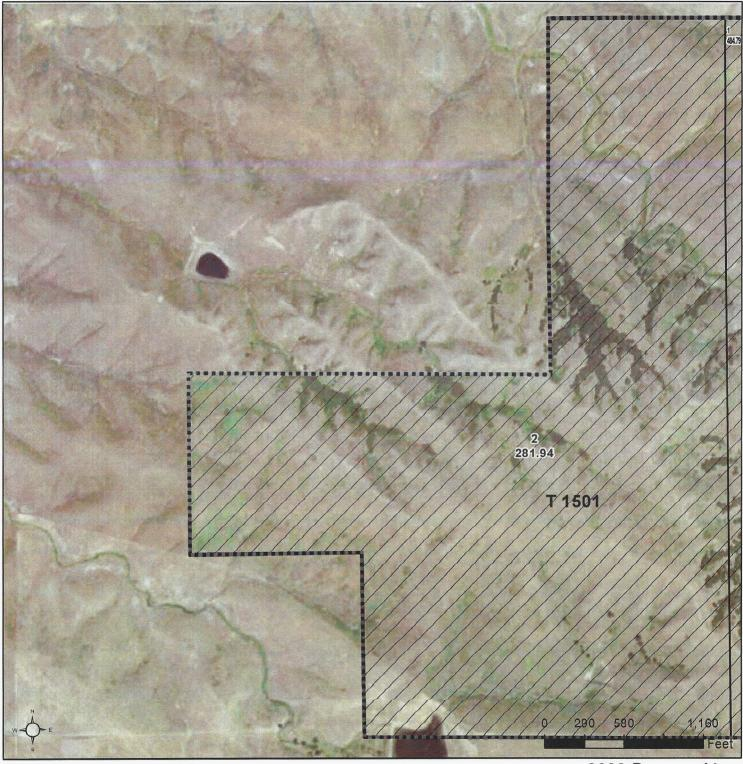
Map Created April 19, 2023

Farm 3464

17 -102N -77W

United States Department of Agriculture (USDA) Fam Service Agency (FSA) maps are for FSA Program administration only. This map does not represent a legal survey or reflect actual ownership; rather it depicts the information provided directly from the producer and/or National Agricultural Imagery Program (NAIP) imagery. The producer accepts the data 'as is' and assumes all risks associated with its use. USDA-FSA assumes no responsibility for actual or consequential damage incurred as a result of any user's reliance on this data outside FSA Programs. Wetland identifiers do not represent the size, shape, or specific determination of the area. Refer to your original determination (CPA-026 and attached maps) for exact boundaries and determinations or contact USDA Natural Resources Conservation Service (NRCS).

Tripp County, South Dakota



Common Land Unit

A

Non-Cropland Tract Boundary

Wetland Determination Identifiers

Restricted Use

Z Limited Restrictions

Exempt from Conservation Compliance Provisions

PLSS

Unless otherwise noted, crops listed below are:
Non-irrigated
Intended for Grain
Corn = Yellow
Soybeans = Common
Wheat - HRS or HRW
Sunflowers = Oil or Non

Producer initial __ Date ____ 2023 Program Year
Map Created April 19, 2023

Farm 3464

18 -102N -77W

United States Department of Agriculture (USDA) Farm Service Agency (FSA) maps are for FSA Program administration only. This map does not represent a legal survey or reflect actual ownership; rather it depicts the information provided directly from the producer and/or National Agricultural Imagery Program (NAIP) imagery. The producer accepts the data 'as is' and assumes all risks associated with its use. USDA-FSA assumes no responsibility for actual or consequential damage incurred as a result of any user's reliance on this data outside FSA Programs. Wetland identifiers do not represent the size, shape, or specific determination of the area. Refer to your original determination (CPA-026 and attached maps) for exact boundaries and determinations or contact USDA Natural Resources Conservation Service (NRCS).





Soil Report

Acres Capabilities				WAPI			
Code	Description	Acres	%	СРІ	NCCPI	CAP	
	Okaton-Lakoma silty clays, 15 to 40 percent slopes	307,67	40,35%	14	9	7e ?	
SmE	Schamber-Murdo complex, 35 to 40 percent slopes	222.9	29.23%	7	7	7e ?	
\$502E	Sansarc-Opal clays, 9 to 25 percent slopes	84.68	11.1%	22	13	7e ?	
RaC	Ree loam, 6 to 9 percent slopes	69.24	9.08%	73	52	3e ?	
CbD	Canning-Murdo loams, 6 to 15 percent slopes	53.24	6.98%	28	22	6e ?	
WeE	Westover loam, 9 to 25 percent slopes	10.05	1.32%	20	32	6e ?	
LoD	Lakoma-Okaton silty clays, 6 to 15 percent slopes	9.37	1.23%	34	20	4e ?	
RaB	Ree loam, 3 to 6 percent slopes	4.08	0.54%	79	53	2e ?	
w	Water	1.34	0.18%	:+:	90	в 🥎	
Totals 782.57 a	19.82 CPI Average		14.33 NCCPI Average			6.49 Cap. Average	

