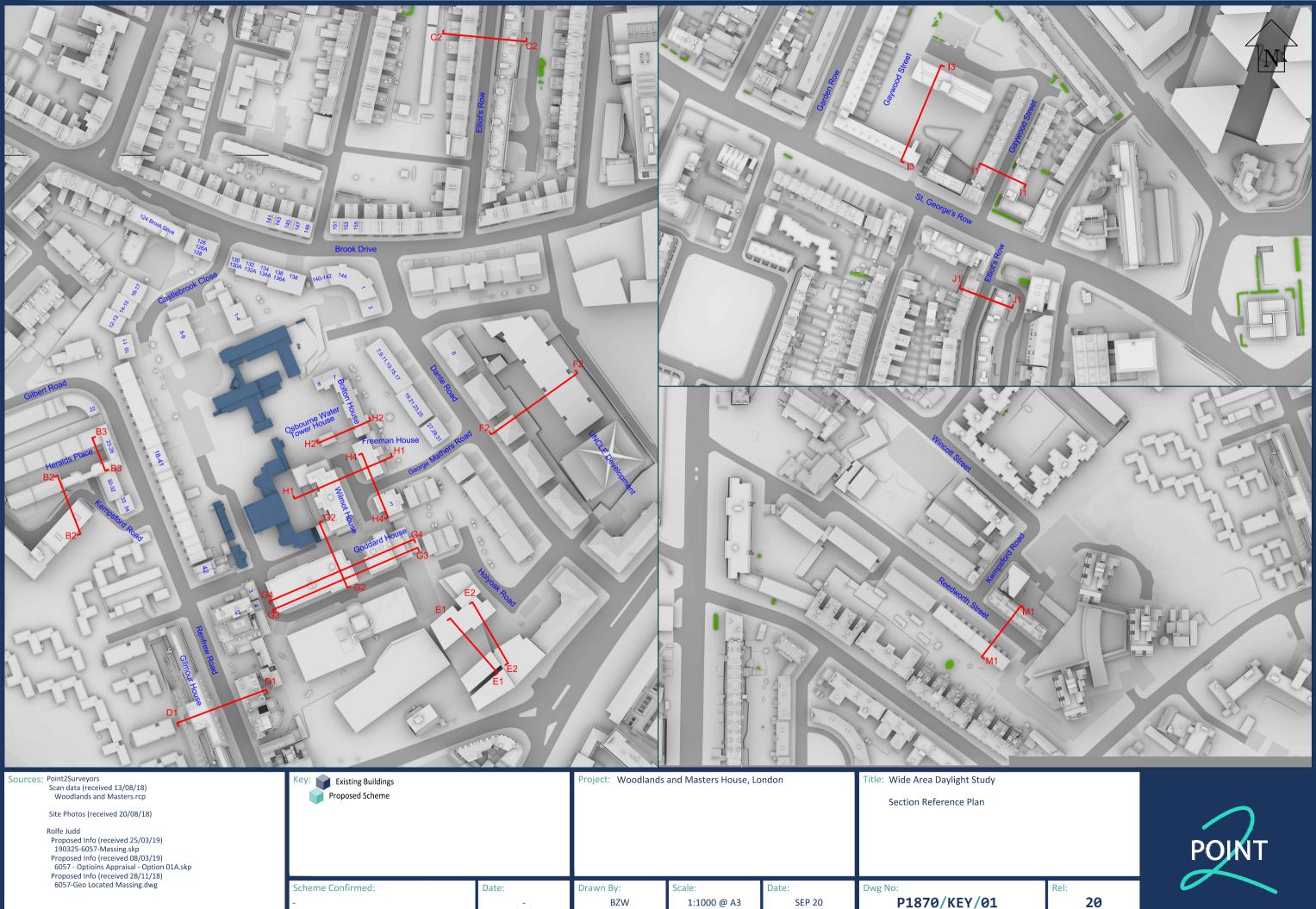
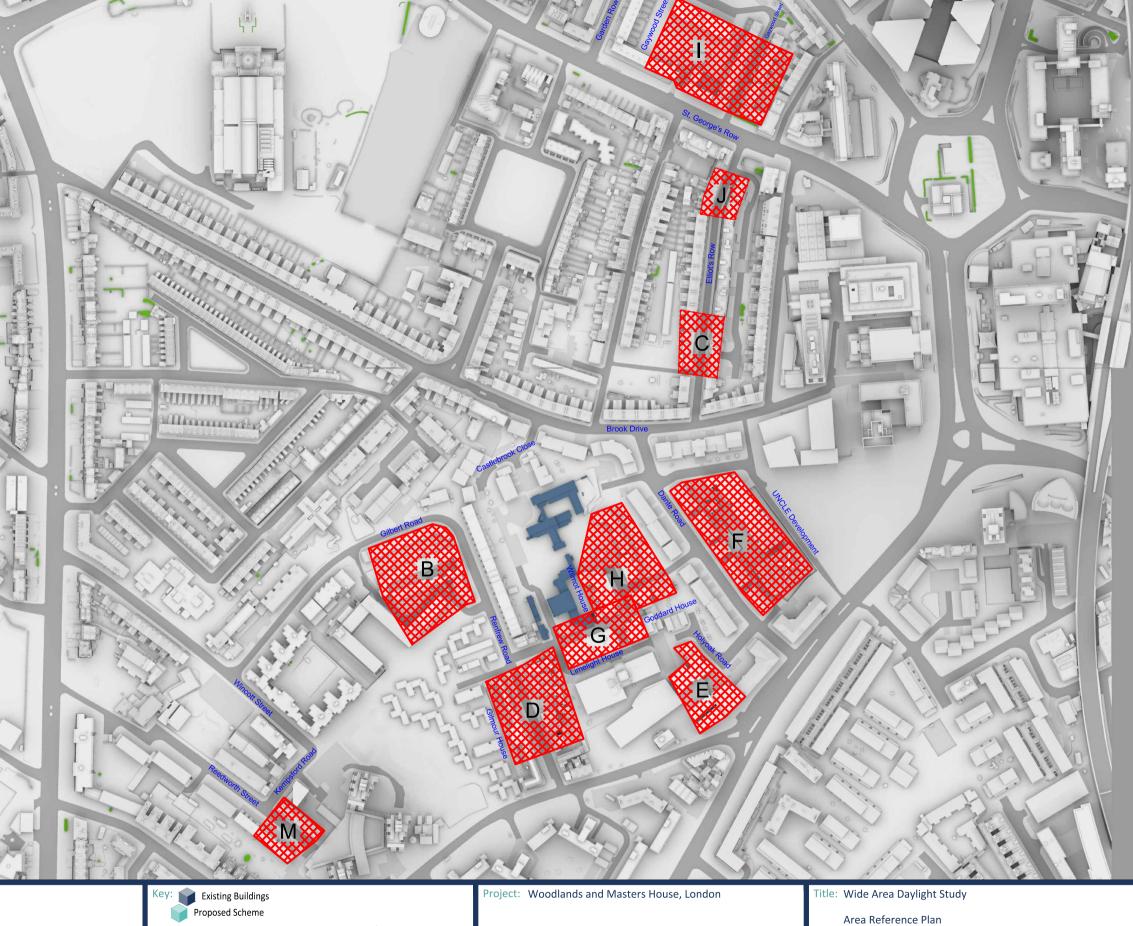
Appendix 5 – Context Analysis and The Sections A3 size September 2020



Point 2 Surveyors Limited, 17 Slingsby Place, London, WC2E 9AB | 0207 836 5828 | point2.co.uk





Sources: Point2Surveyors Scan data (received 13/08/18) Woodlands and Masters.rcp

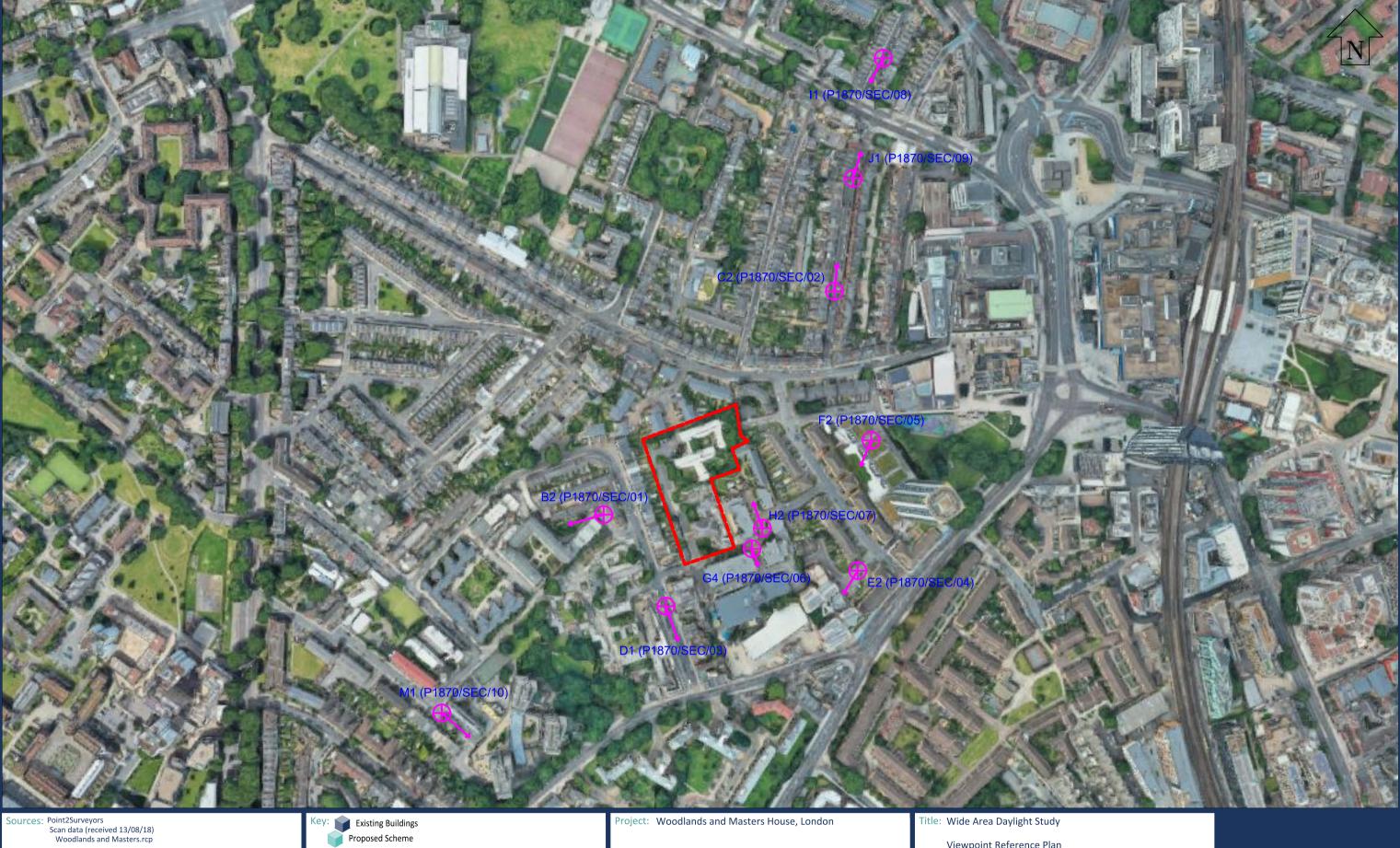
Site Photos (received 20/08/18)

Rolfe Judd Proposed Info (received 25/03/19) 190325-6057-Massing.skp Proposed Info (received 08/03/19) 6057 - Optioins Appraisal - Option 01A.skp Proposed Info (received 28/11/18) 6057-Geo Located Massing.dwg

Area Reference Hatched in Red 🚫 M Scheme Confirmed: Date:

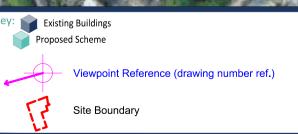
20

Drawn By:



Site Photos (received 20/08/18)

Rolfe Judd
Proposed Info (received 25/03/19)
190325-6057-Massing.skp
Proposed Info (received 08/03/19)
6057 - Optioins Appraisal - Option 01A.skp
Proposed Info (received 28/11/18)
6057-Geo Located Massing.dwg



Viewpoint Reference Plan



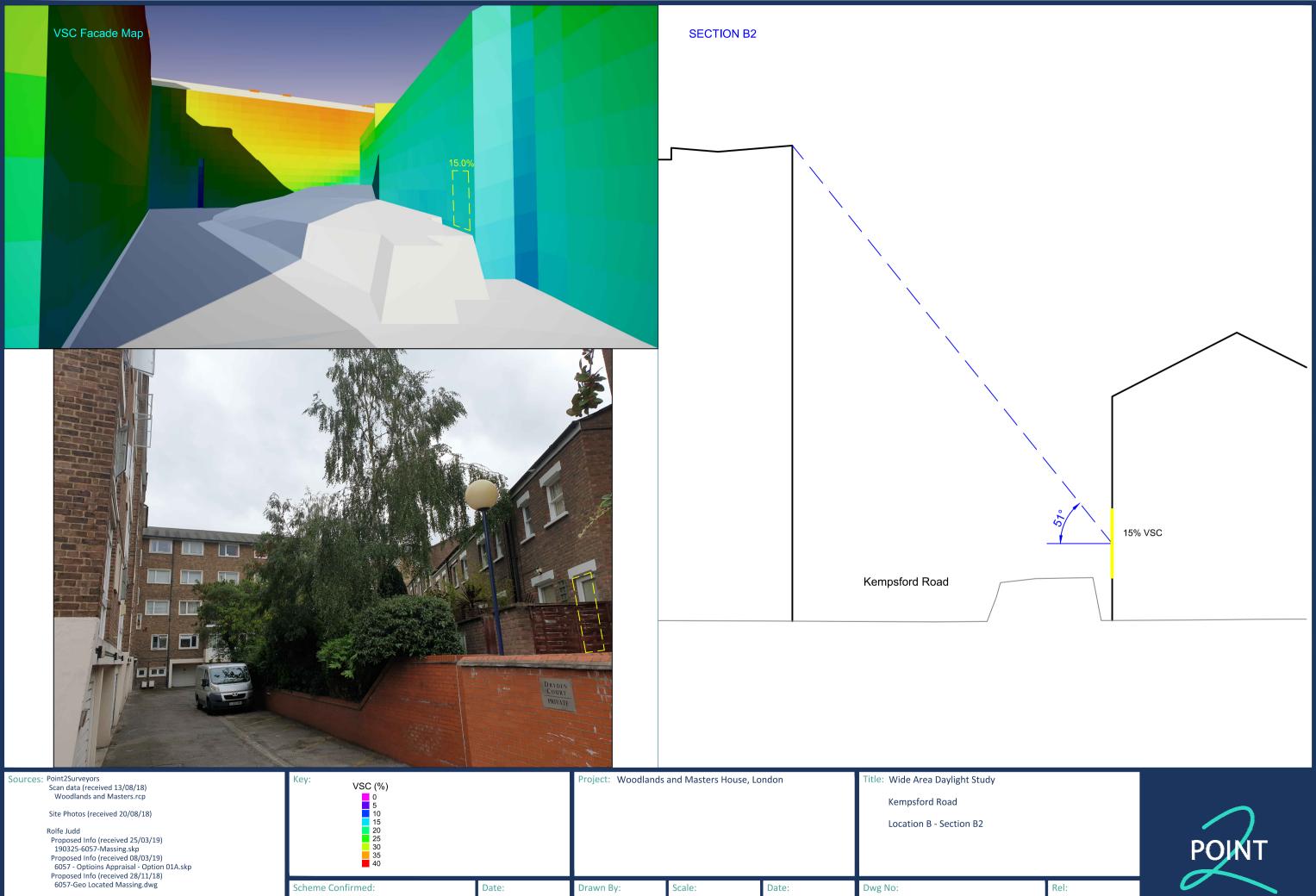
Scheme Confirmed:

Drawn By: BZW 1:3000 @ A3

SEP 20

P1870/KEY/03

20



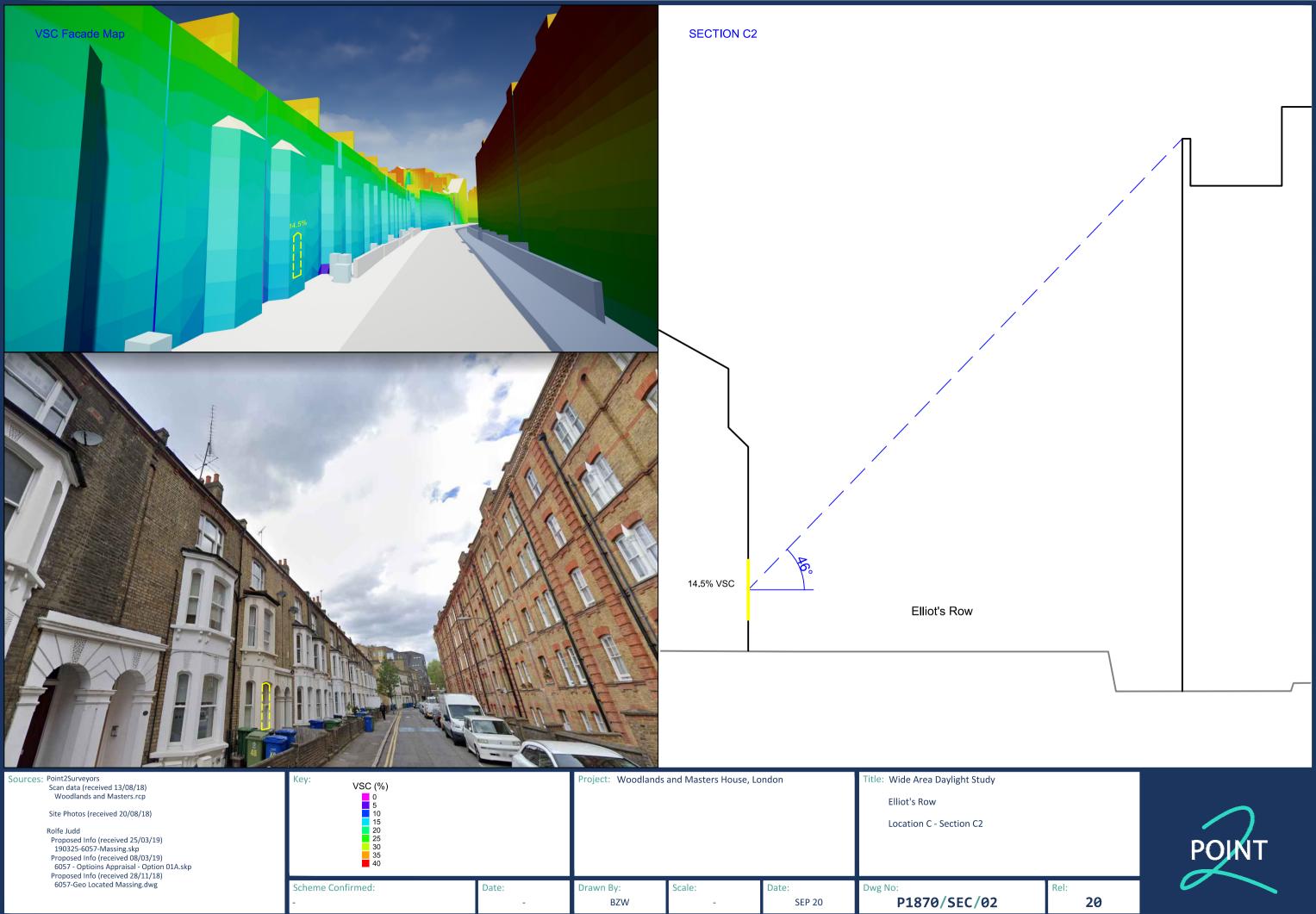
BZW

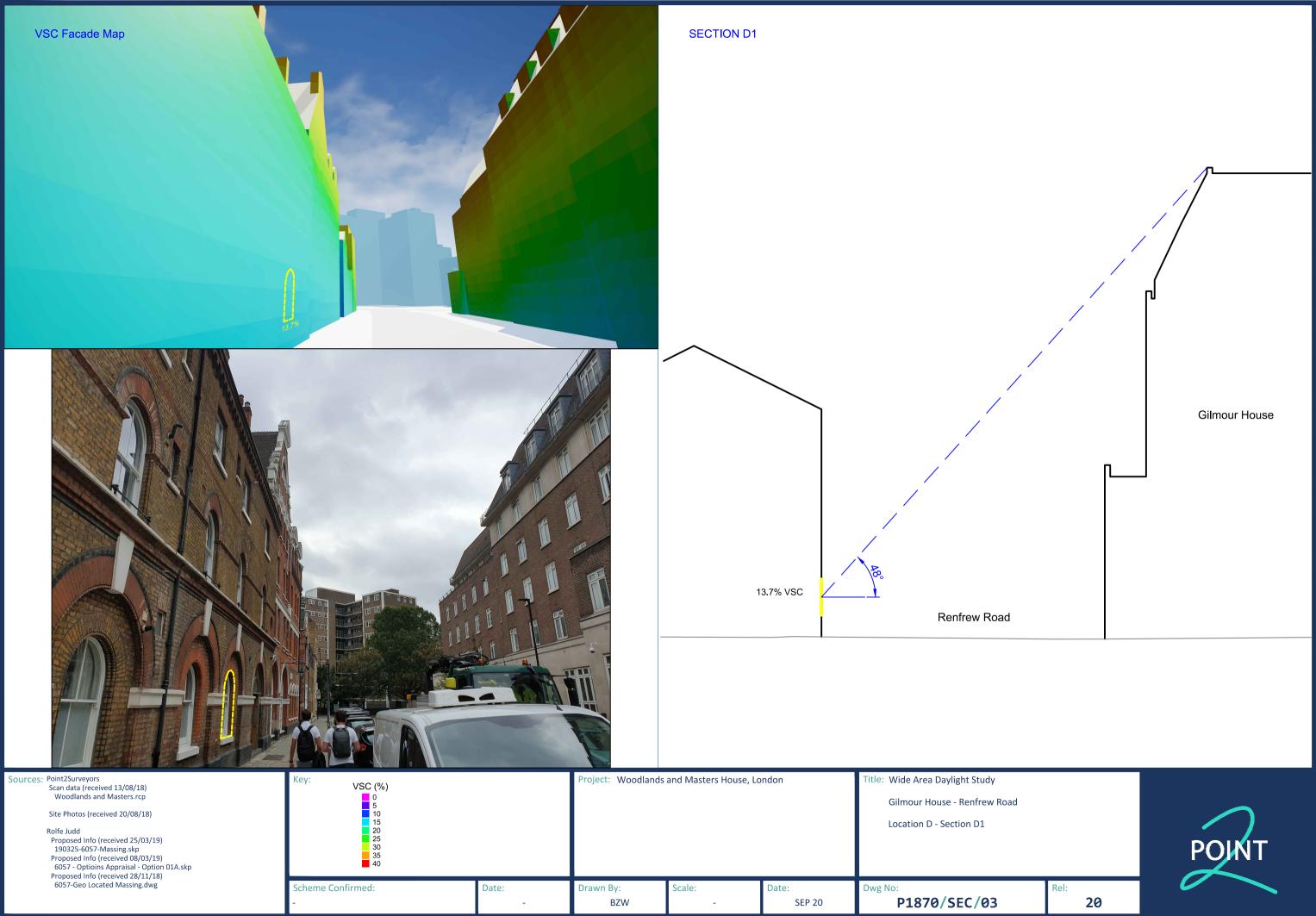
Point 2 Surveyors Limited, 17 Slingsby Place, London, WC2E 9AB | 0207 836 5828 | point2.co.uk

SEP 20

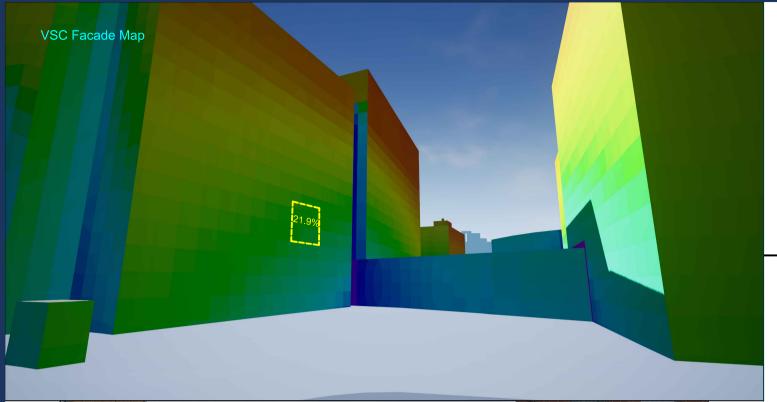
P1870/SEC/01

20












Scheme Confirmed:

21.9% VSC

Sources: Point2Surveyors Scan data (received 13/08/18) Woodlands and Masters.rcp

Site Photos (received 20/08/18)

Rolfe Judd
Proposed Info (received 25/03/19)
190325-6057-Massing.skp
Proposed Info (received 08/03/19)
6057 - Optioins Appraisal - Option 01A.skp
Proposed Info (received 28/11/18)
6057-Geo Located Massing.dwg



Project: Woodlands and Masters House, London

Title: Wide Area Daylight Study Holyoak Road Location E - Section E2

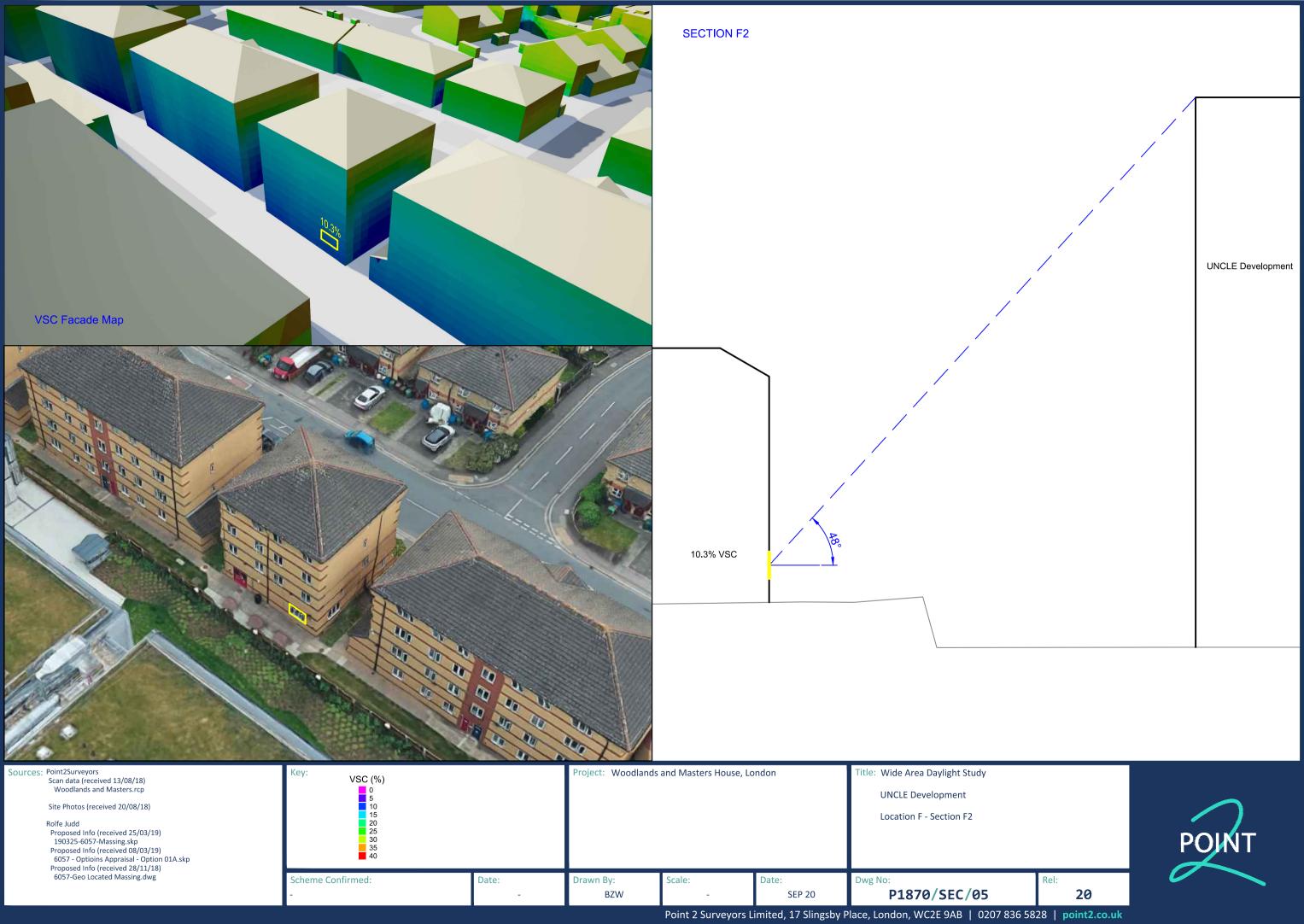
20




Date: Drawn By: Date: BZW SEP 20

P1870/SEC/04

Dwg No:









Scheme Confirmed:

Goddard House

Limelight House

11.6% VSC

Duggard Way

Sources: Point2Surveyors Scan data (received 13/08/18) Woodlands and Masters.rcp

Site Photos (received 20/08/18)

Rolfe Judd
Proposed Info (received 25/03/19)
190325-6057-Massing.skp
Proposed Info (received 08/03/19)
6057 - Optioins Appraisal - Option 01A.skp
Proposed Info (received 28/11/18)
6057-Geo Located Massing.dwg

Key: VSC (%)

0
5
10
15
20
25
30
35
40

Date:

Project: Woodlands and Masters House, London

Drawn By:

BZW

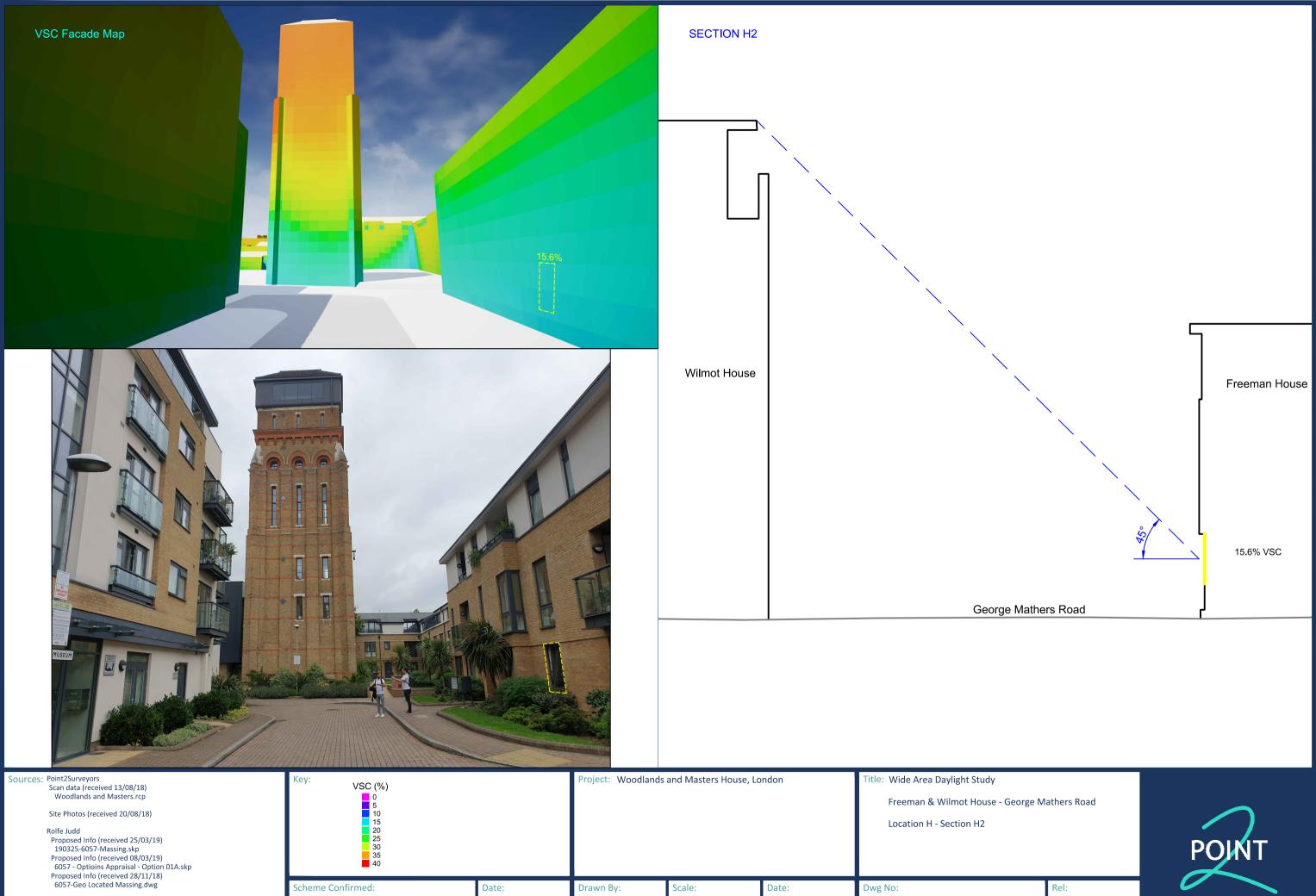
Title: Wide Area Daylight Study

Goddard & Limelight House - Duggard Way

Location G - Section G4

Scale: Date: Dwg No: Rel: - SEP 20 P1870/SEC/06 20



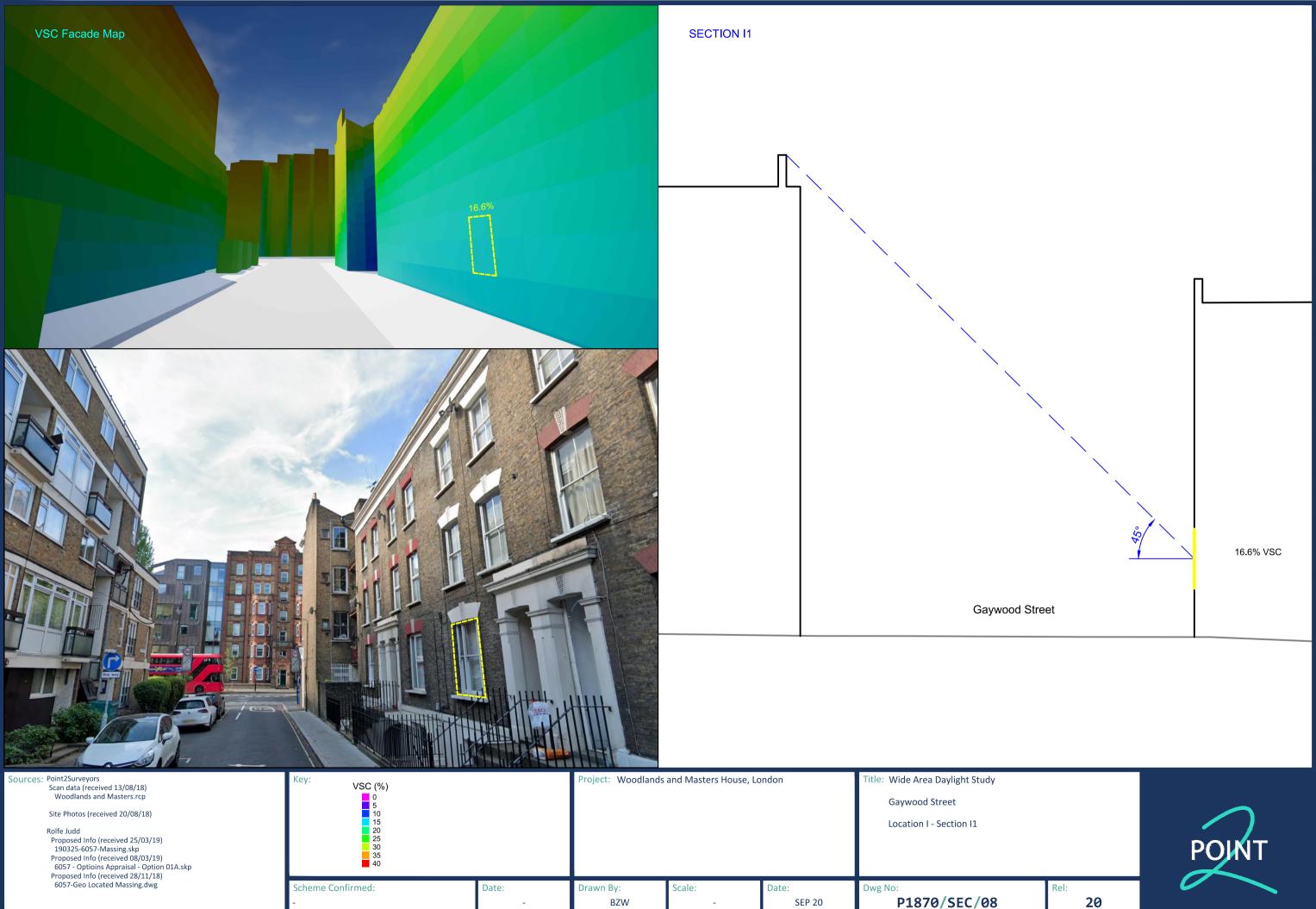


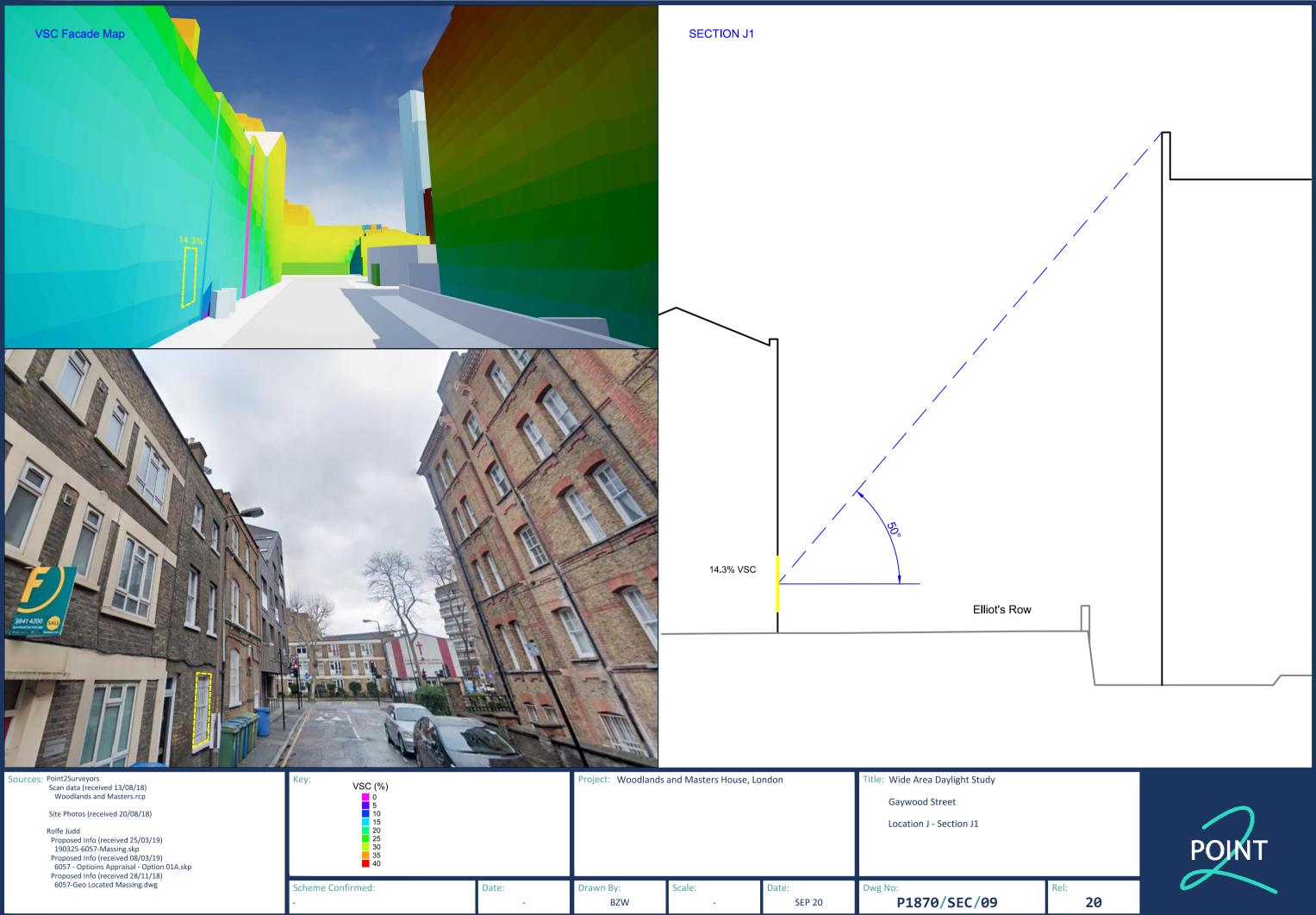
BZW


SEP 20

P1870/SEC/07

20








Sources: Point2Surveyors Scan data (received 13/08/18) Woodlands and Masters.rcp

Site Photos (received 20/08/18)

Rolfe Judd
Proposed Info (received 25/03/19)
190325-6057-Massing.skp
Proposed Info (received 08/03/19)
6057 - Optioins Appraisal - Option 01A.skp
Proposed Info (received 28/11/18)
6057-Geo Located Massing.dwg



Date:

Scheme Confirmed:

Reedworth Street Location M - Section M1

20



P1870/SEC/10 BZW SEP 20

Date:

Drawn By:

Dwg No: