



#### Copyright of Turley

This drawing is for illustrative purposes only and should no construction or estimation purposes. To be scaled for plar purposes only. No liability or responsibility is accepted aris on the information contained within this drawing

ns reproduced by permission of Ordnance Survey on behalf of Th 4er Majesty's Stationery Office. © Crown Copyright and database ights reserved. Ordnance Survey Licence number [100020449



V

Site Boundary

500m study area

**Proposed Viewpoint Location** 

CLIENT:

#### Anthology Limited

#### **PROJECT:**

Woodlands Nursing Home & The Master's House, Dugard Way, London Borough of Lambeth

#### DRAWING:

**Viewpoint Locations** 

#### PROJECT NUMBER

#### ANTH3004 DRAWING NUMBER: 08 REVISION 00

DATE:

August 2018

CHECKED BY Initial

STATUS:

Final

SCALE:

NTS@A3



### Appendix 7: AVR Methodology (AVR London)

To be Printed at A3

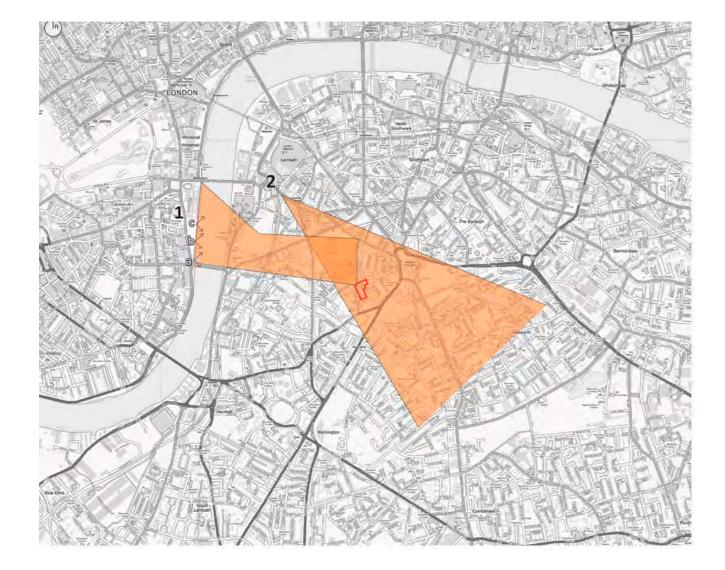
# 

## LONDON

Verified VIews Kennington Stage

May 2019 Lambeth





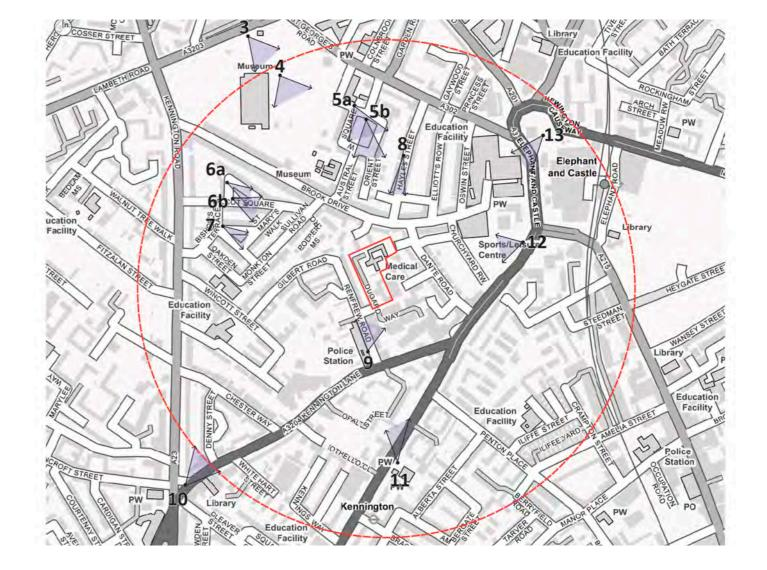
≷ I D

ш

Σ

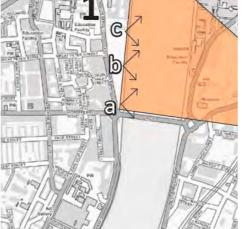
 $\mathbf{\Sigma}$ 











AVR01A - Lambeth Palace from Westminster WHS and Victoria Tower Gardens

EXIS --N G





Preliminary Alignment

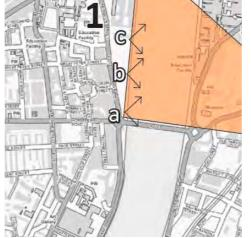
1.6 m above ground

τ ד 0 υ 0 S ш 

AVR01A - Lambeth Palace from Westminster WHS and Victoria Tower Gardens







© MR LONDON

Preliminary Alignment

1.6 m above ground 14:27 01 April 2019

AVR01B - Lambeth Palace from Westminster WHS and Victoria Tower Gardens



EXIS

-

Z G

-



C .WY LONDON

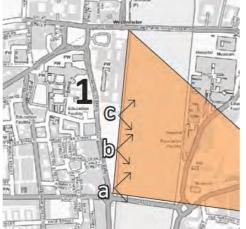
Preliminary Alignment

1.6 m above ground 14:27 01 April 2019

AVR01B - Lambeth Palace from Westminster WHS and Victoria Tower Gardens







© .WY LONDON

Preliminary Alignment

14:15 01 April 2019

AVR01C - Lambeth Palace from Westminster WHS and Victoria Tower Gardens

т×

\_ S

-

I N G





C .NR LONDON

Preliminary Alignment

1.6 m above ground

AVR01C - Lambeth Palace from Westminster WHS and Victoria Tower Gardens





EXIS

-

I N G



AVR02 - View SE and SSE along Westminster Bridge Road to Lincoln Tower

10





© .WR LONDON

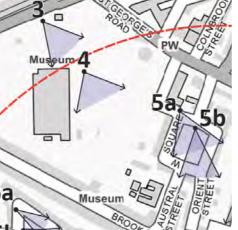
Preliminary Alignment

AVR02 - View SE and SSE along Westminster Bridge Road to Lincoln Tower





EXISTING



AVR03 - Imperial War Museum Entrance

12





© .WR LONDON

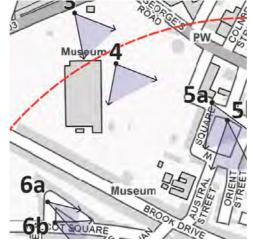
Preliminary Alignment

1.6 m above ground 16:21 01 April 2019

AVR03 - Imperial War Museum Entrance







LONDON

AVR04 - Imperial War Museum Gardens

14

EXIS

-

Ζ

G



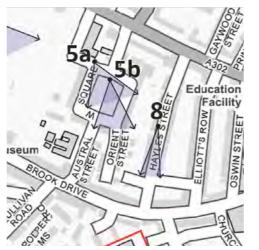


PROPOSED

AVR04 - Imperial War Museum Gardens







AVR05A - West Square (north west corner)

Preliminary Alignment

16

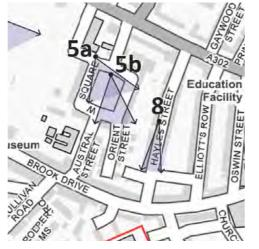
EXIS -I N G











© MY LONDON

Preliminary Alignment

1.6 m above ground 16:49 01 April 2019

©,

AVR05B - West Square (northern garden entrance)

EXIS

-

I N G





C .NY LONDON

Preliminary Alignment

1.6 m above ground 16:49 01 April 2019

PROPOSED

AVR05B - West Square (northern garden entrance)









EXIS

-

\_

Z G

AVR06A - Walcott Square (north west corner)

20



© MY LONDON

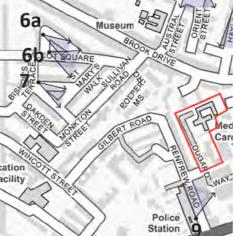
Preliminary Alignment

1.6 m above ground 13:58 01 April 2019

AVR06A - Walcott Square (north west corner)







EXIS

-

\_

Z G

©.

AVR06B - Walcott Square (southern central pavement)





© MY LONDON

Preliminary Alignment

1.6 m above ground 14:18 01 April 2019

AVR06B - Walcott Square (southern central pavement)